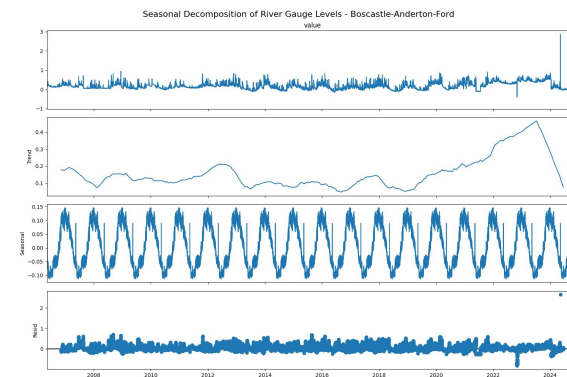
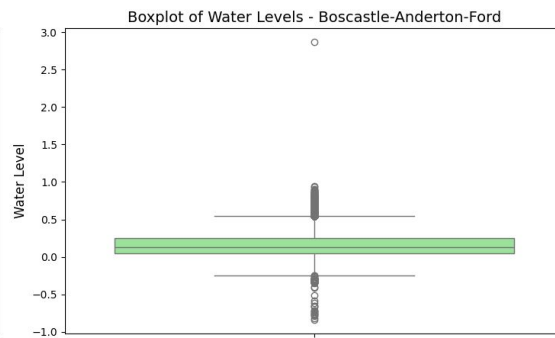
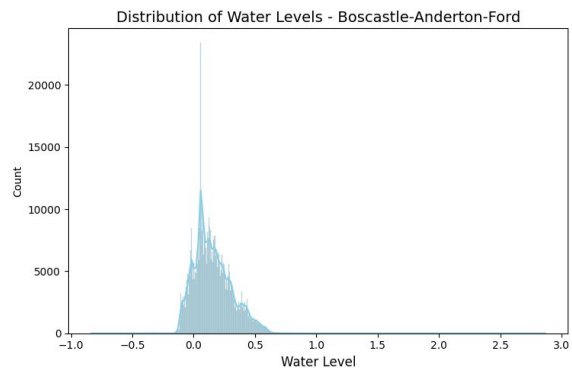
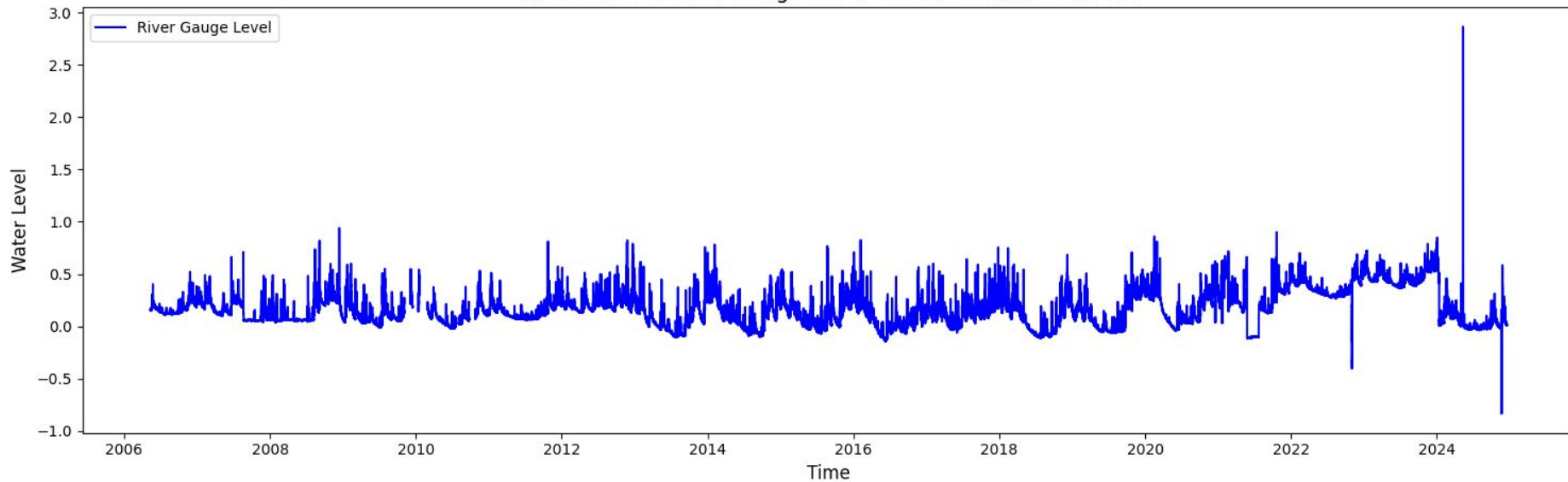
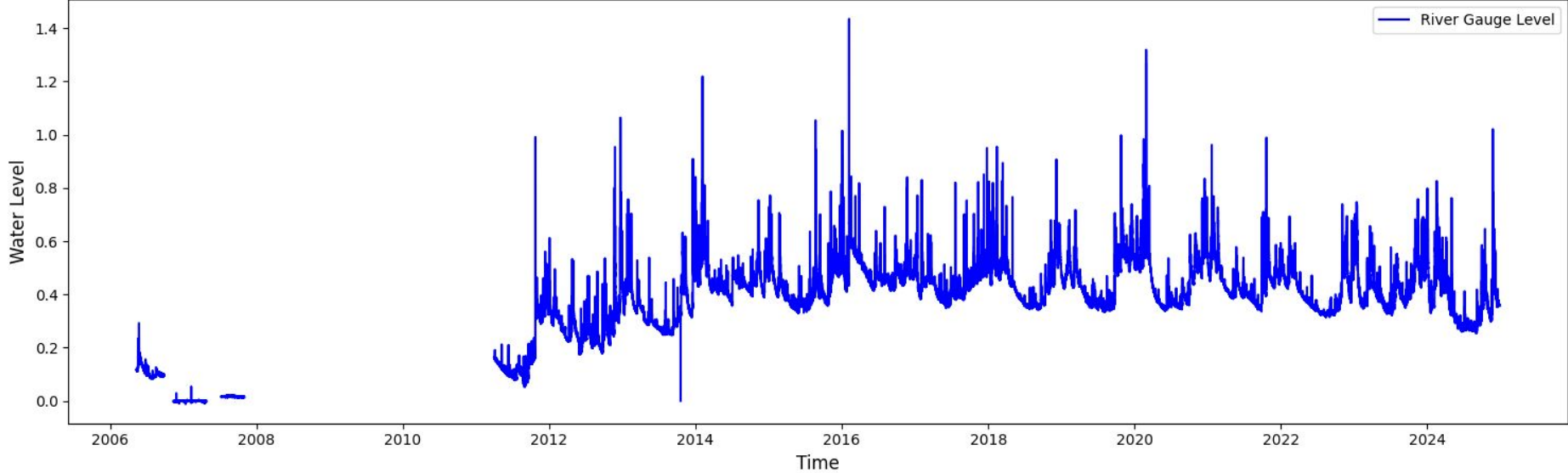


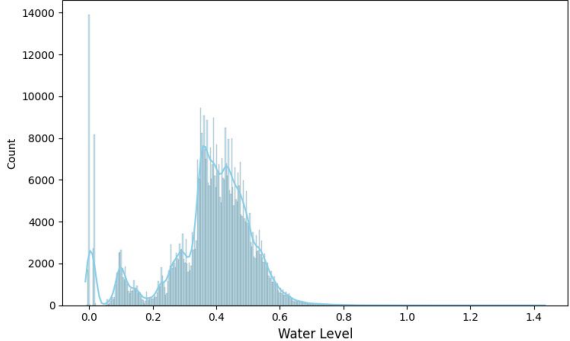
Time Series of River Gauge Level - Boscastle-Anderton-Ford



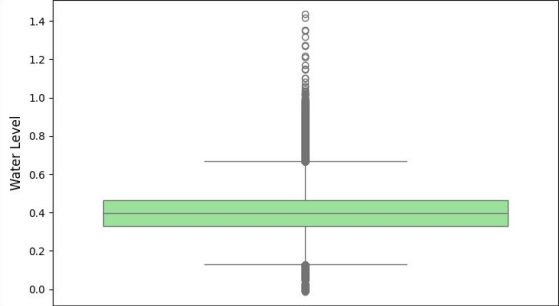
Time Series of River Gauge Level - Boscastle County Bridge



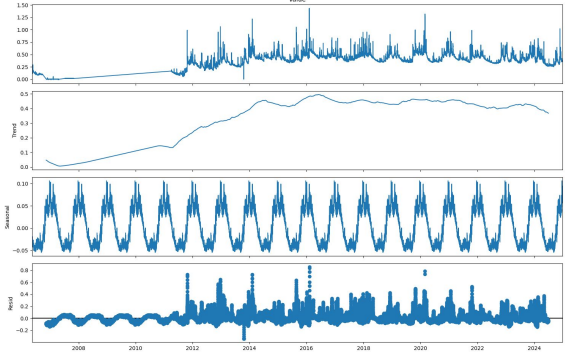
Distribution of Water Levels - Boscastle County Bridge



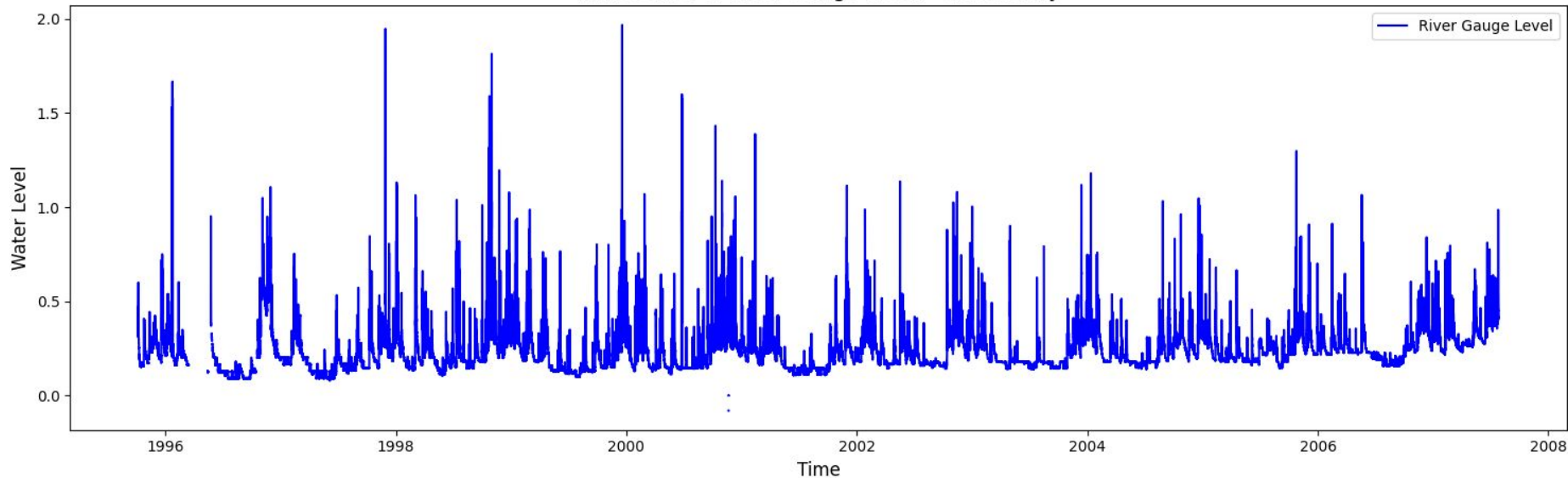
Boxplot of Water Levels - Boscastle County Bridge



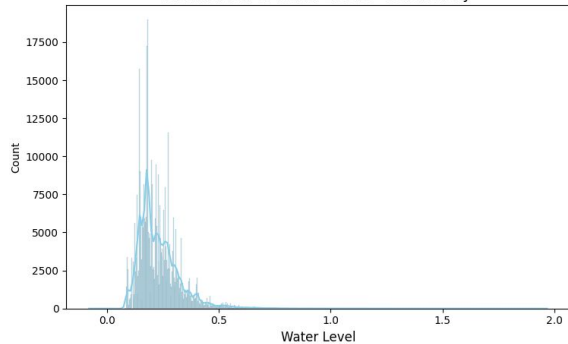
Seasonal Decomposition of River Gauge Levels - Boscastle County Bridge



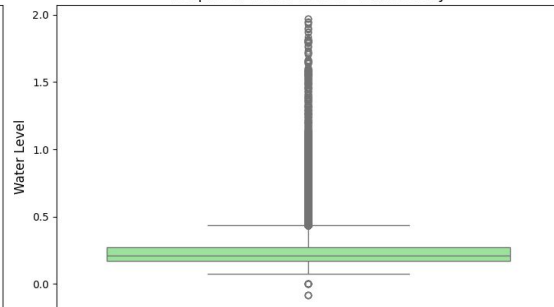
Time Series of River Gauge Level - Bradworthy



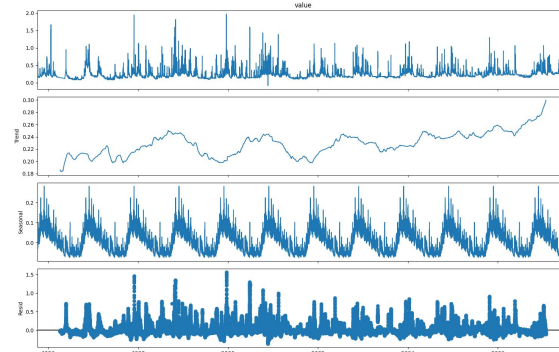
Distribution of Water Levels - Bradworthy



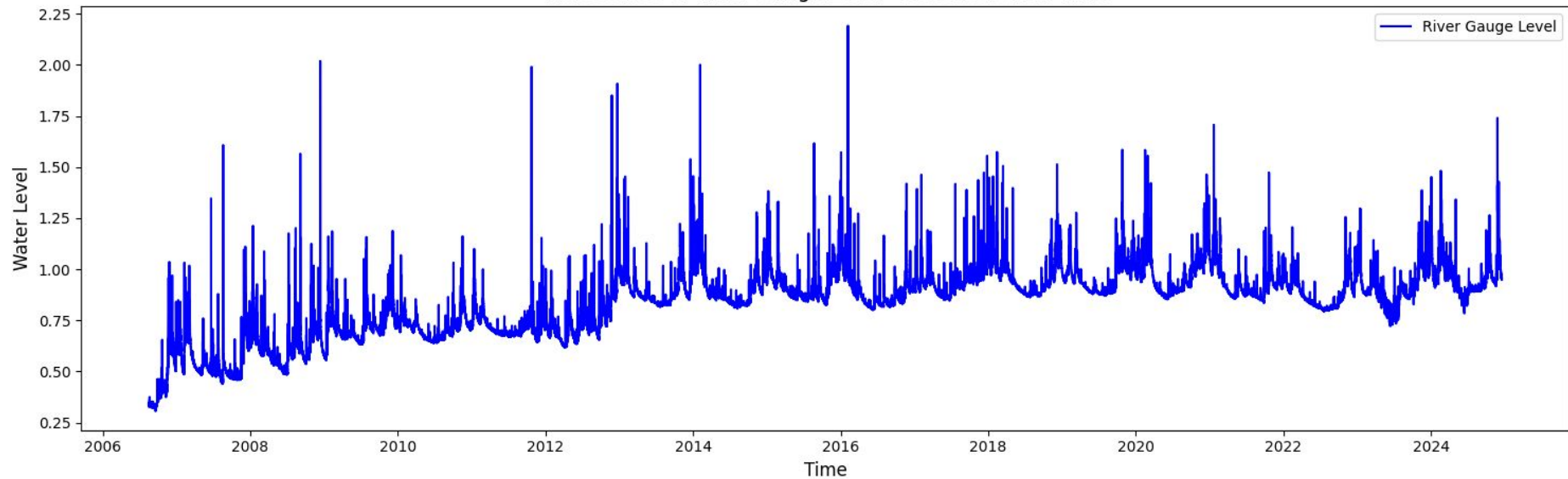
Boxplot of Water Levels - Bradworthy



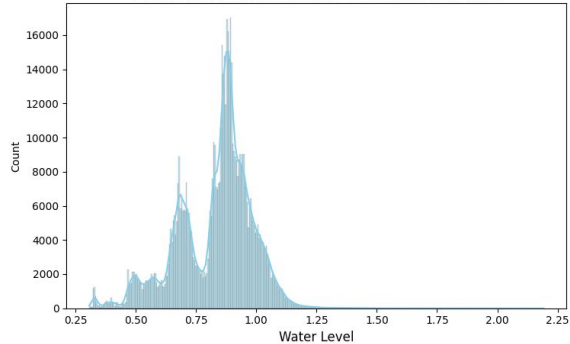
Seasonal Decomposition of River Gauge Levels - Bradworthy



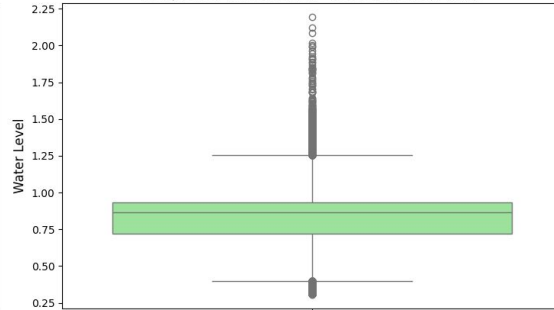
Time Series of River Gauge Level - Boscastle New Mills



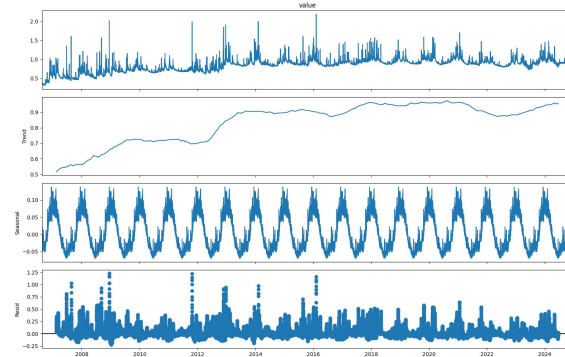
Distribution of Water Levels - Boscastle New Mills



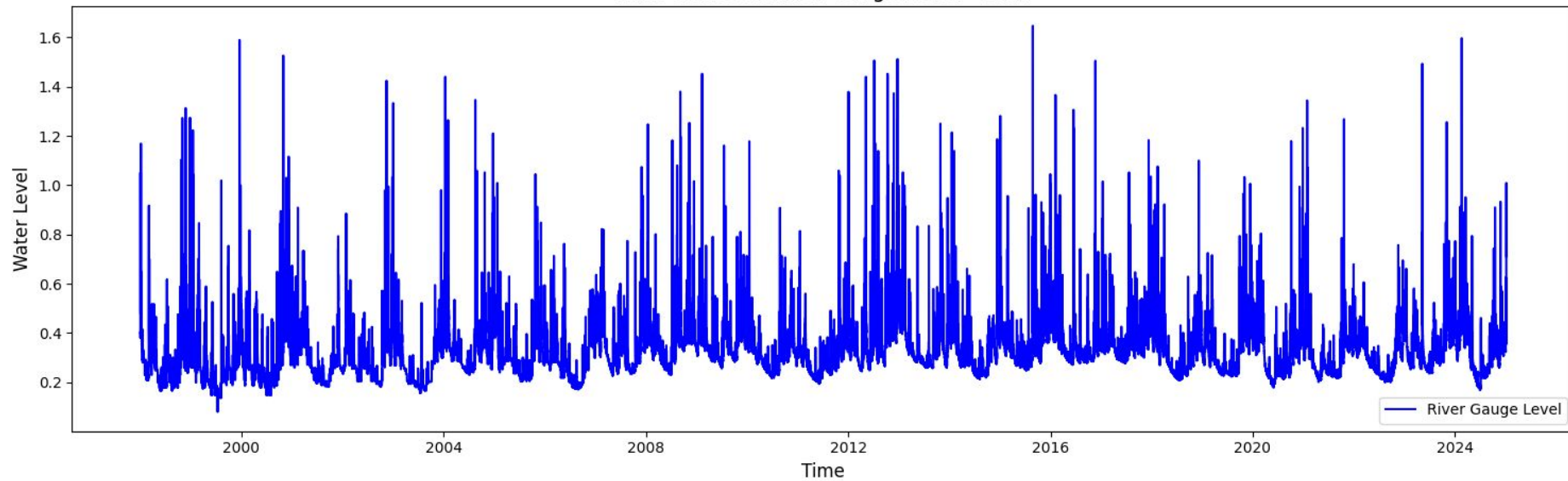
Boxplot of Water Levels - Boscastle New Mills



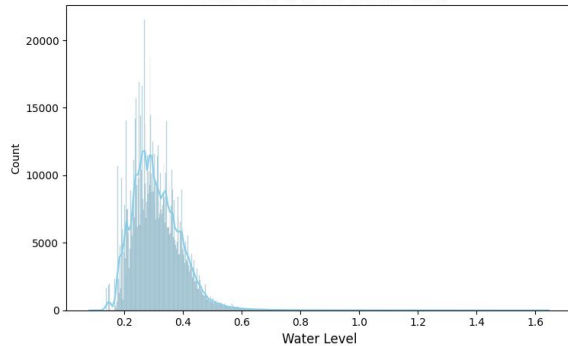
Seasonal Decomposition of River Gauge Levels - Boscastle New Mills



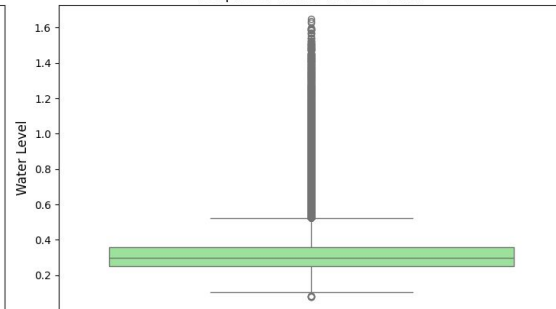
Time Series of River Gauge Level - Bush



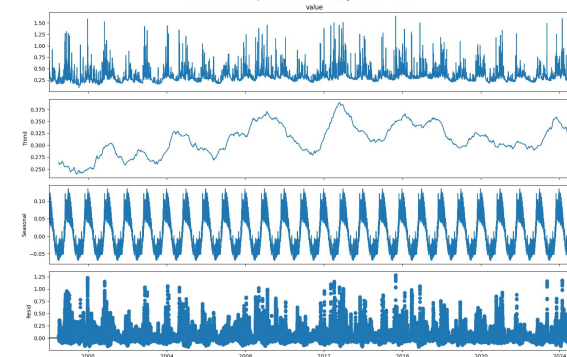
Distribution of Water Levels - Bush



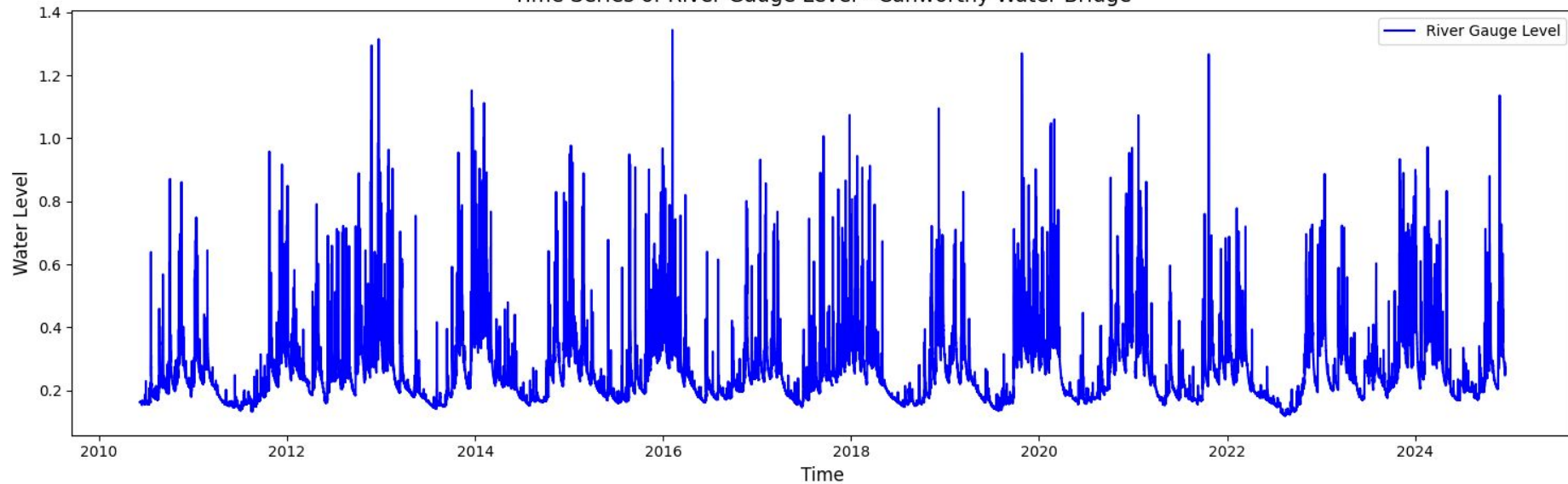
Boxplot of Water Levels - Bush



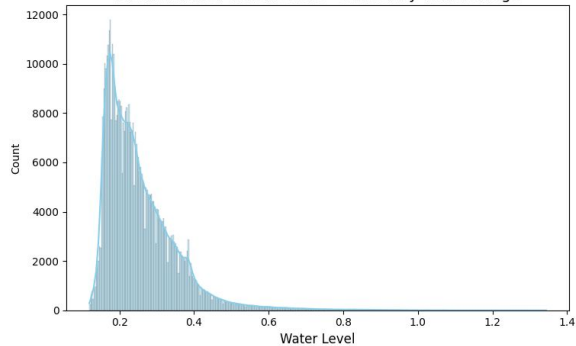
Seasonal Decomposition of River Gauge Levels - Bush



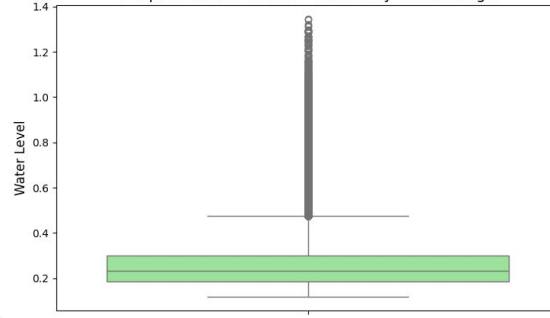
Time Series of River Gauge Level - Canworthy Water Bridge



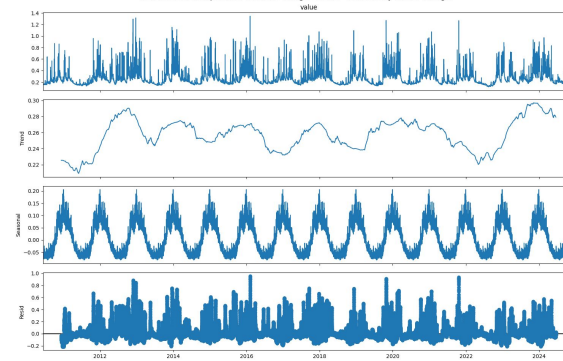
Distribution of Water Levels - Canworthy Water Bridge



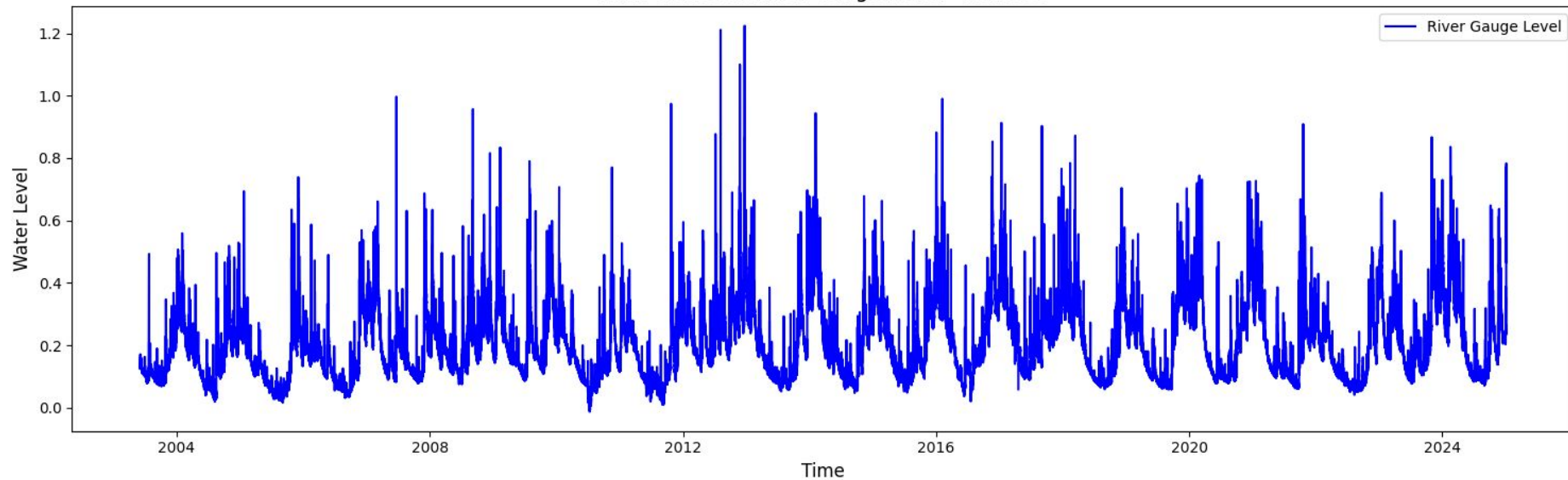
Boxplot of Water Levels - Canworthy Water Bridge



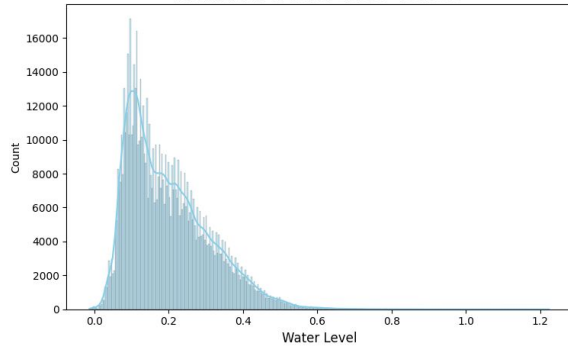
Seasonal Decomposition of River Gauge Levels - Canworthy Water Bridge



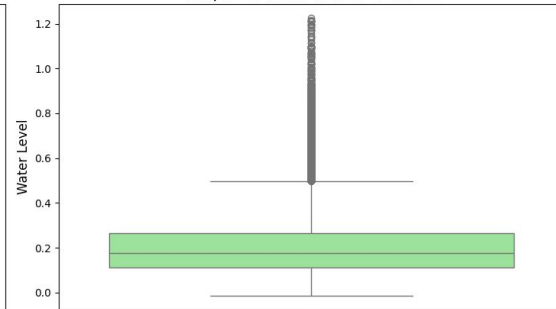
Time Series of River Gauge Level - Penvose



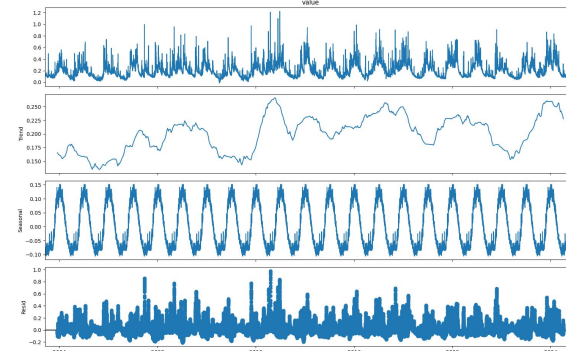
Distribution of Water Levels - Penvose



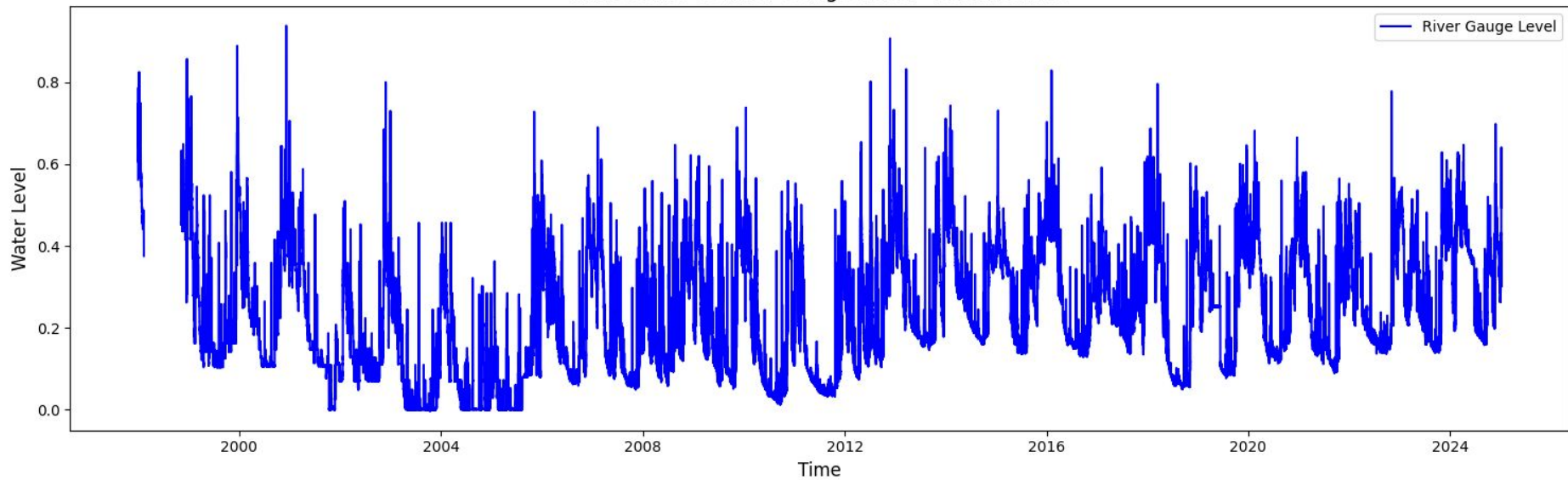
Boxplot of Water Levels - Penvose



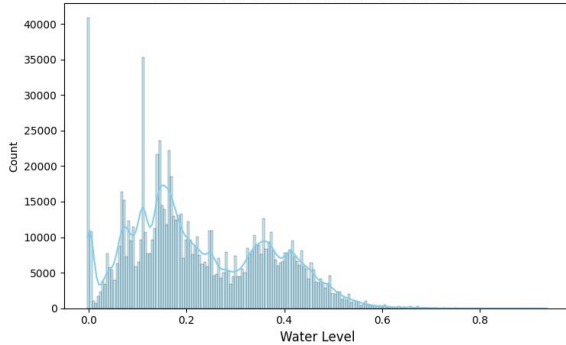
Seasonal Decomposition of River Gauge Levels - Penvose



Time Series of River Gauge Level - Perrancombe



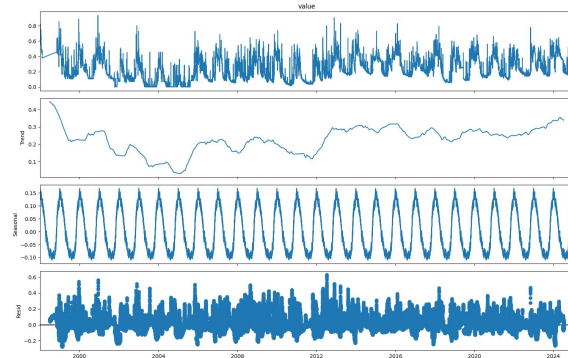
Distribution of Water Levels - Perrancombe



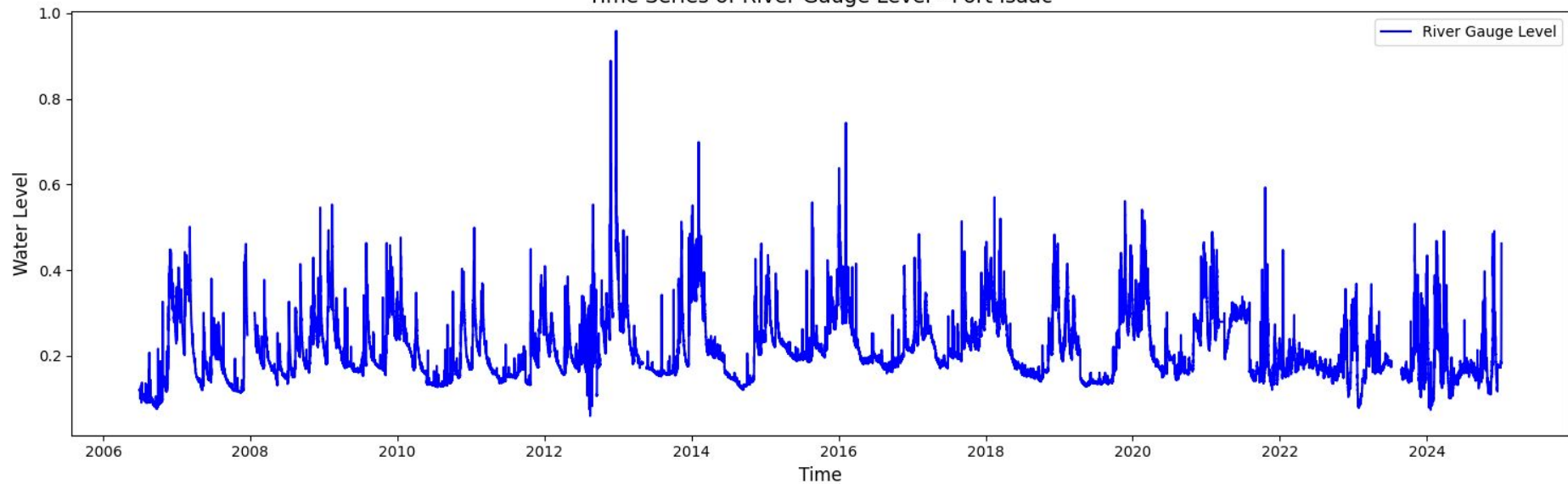
Boxplot of Water Levels - Perrancombe



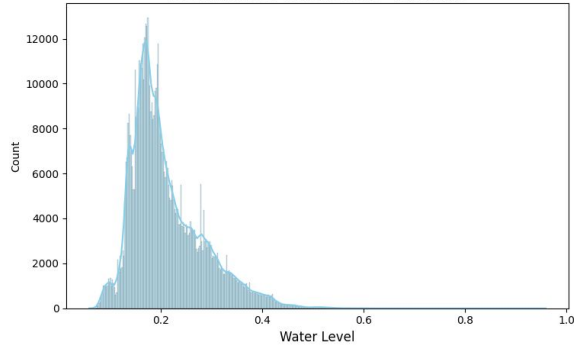
Seasonal Decomposition of River Gauge Levels - Perrancombe



Time Series of River Gauge Level - Port Isaac



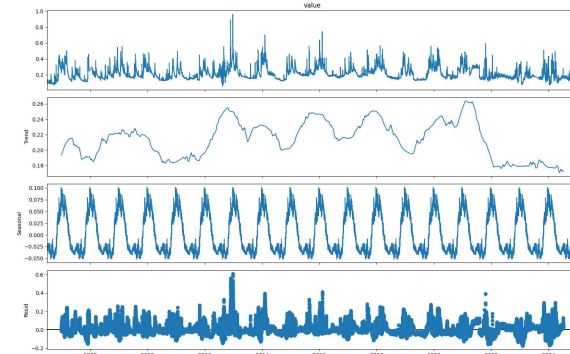
Distribution of Water Levels - Port Isaac



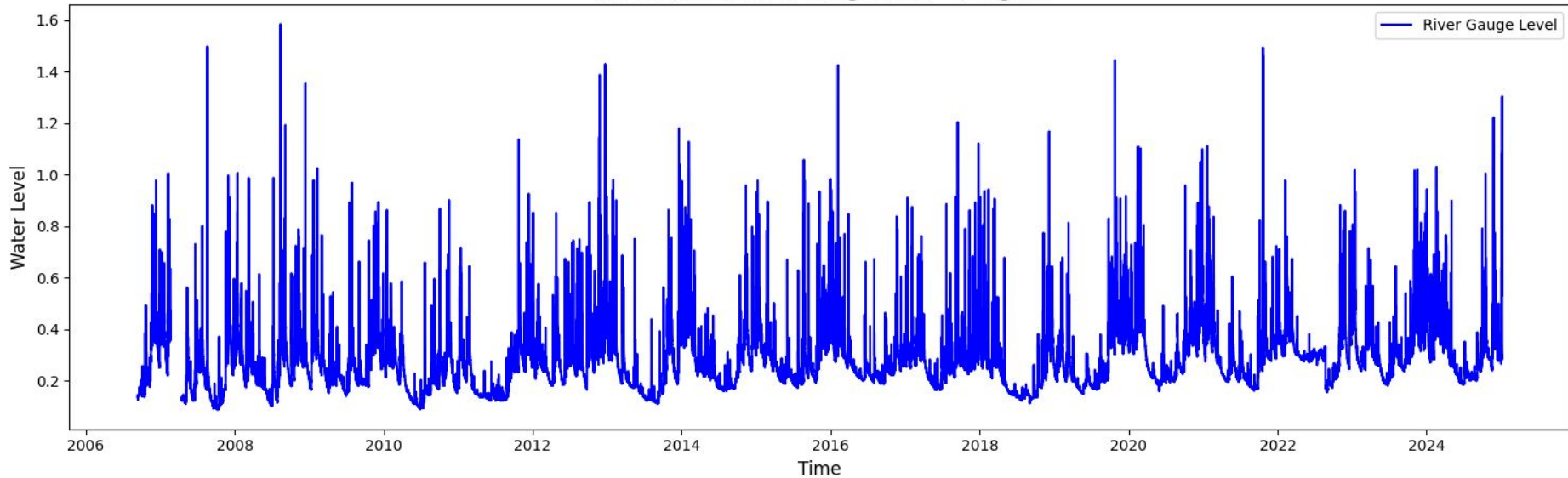
Boxplot of Water Levels - Port Isaac



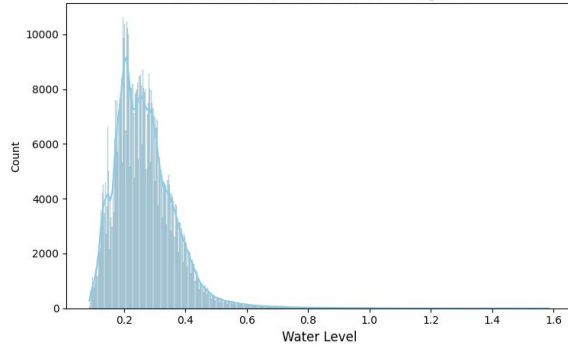
Seasonal Decomposition of River Gauge Levels - Port Isaac



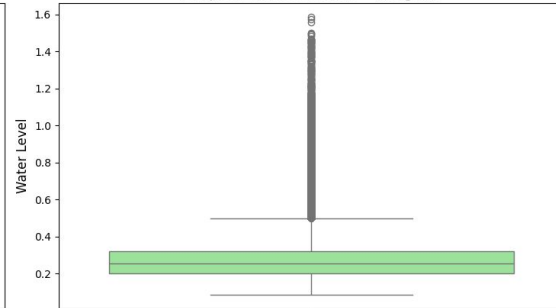
Time Series of River Gauge Level - Trengune



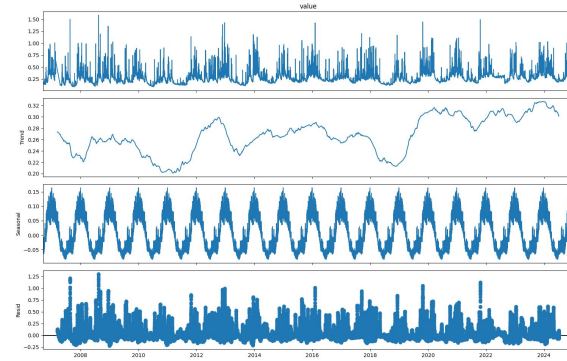
Distribution of Water Levels - Trengune



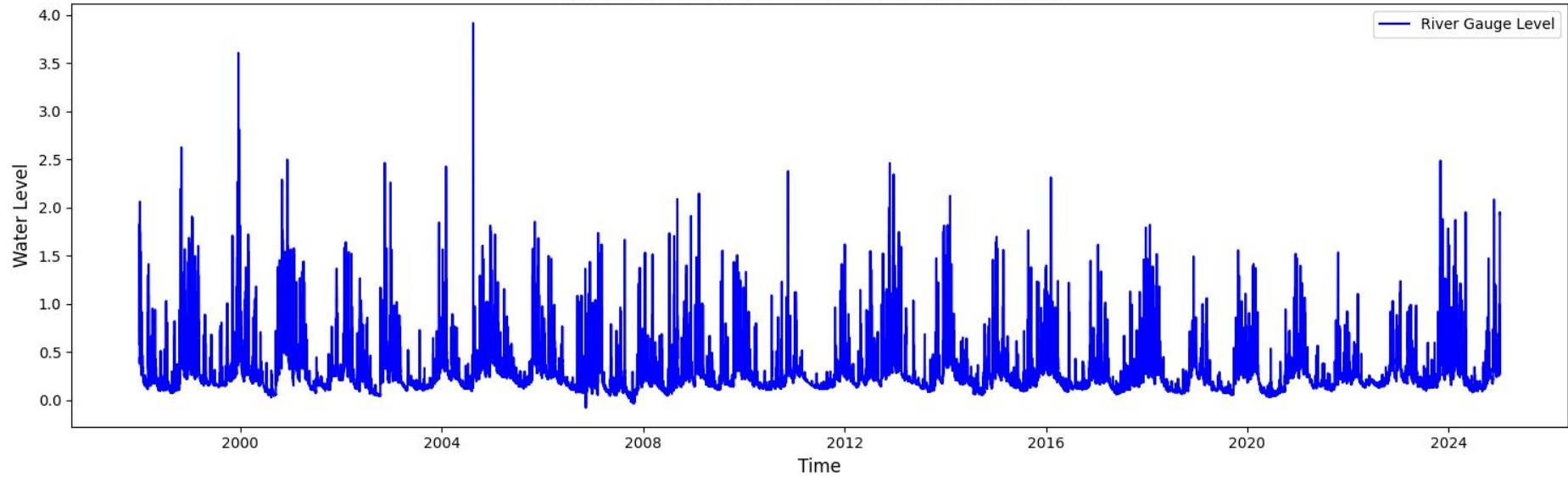
Boxplot of Water Levels - Trengune



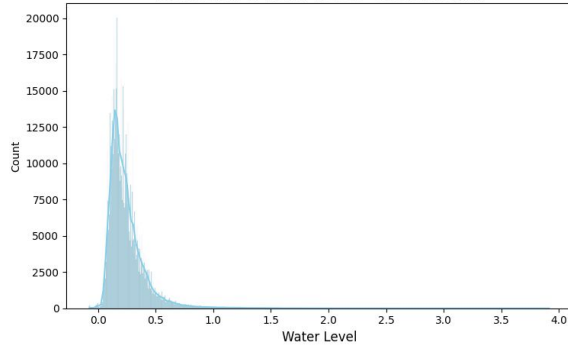
Seasonal Decomposition of River Gauge Levels - Trengune



Time Series of River Gauge Level - Woolstone Mill



Distribution of Water Levels - Woolstone Mill



Boxplot of Water Levels - Woolstone Mill



Seasonal Decomposition of River Gauge Levels - Woolstone Mill

