

NAANMUDHALVAN SCHEME

UNLOCKING INSIGHTS INTO THE GLOBAL AIR
TRANSPORTATION NETWORK WITH TABLEAU.

Team Id:NM2023TMID16141

Team lead

ID:05097438B130E6CAF0E498B6F5E6542E

TEAM MEMBERS ID

7D5A30B7BF9B11D8A3E4A2E51CCBF

38AC1D35D6E4991BE5E4378463726328

EB5DE0DAF74A72098A0496D3C0B03DE0

05097438B130E6CAF0E498B6F5E6542E

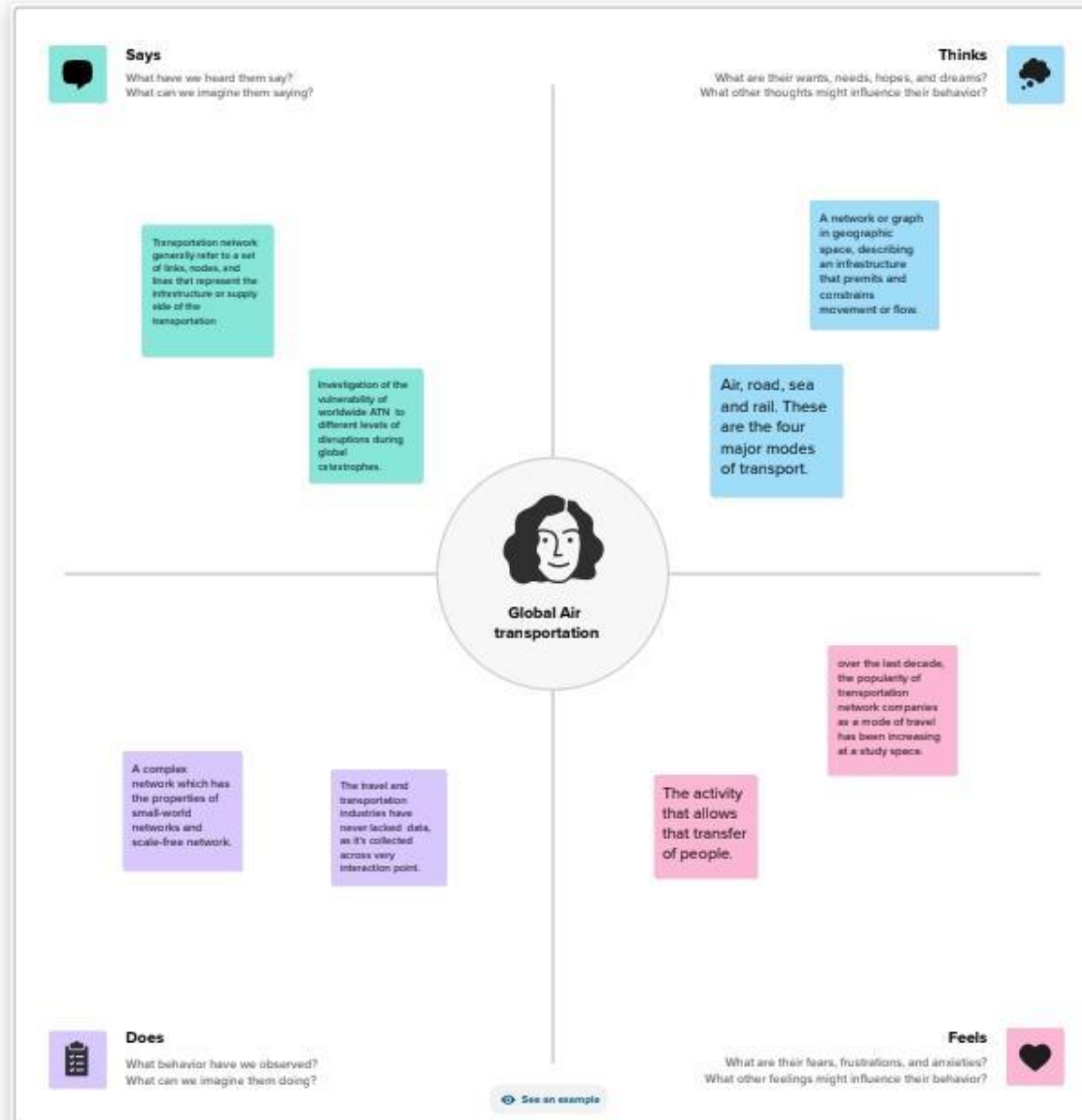
INTRODUCTION:

Unlocking Insights Into The Global Air Transportation Network With Tableau.

This Global Air Transportation Network dataset is a comprehensive collection of information on airports, airlines and their routes. It contains information such as names, cities, countries, codes (IATA and ICAO) longitudes, latitudes and altitudes of airports across the world with detailed time zone and daylight saving time data. Additionally, this includes information about airlines including their IDs, name aliases, IATA and ICAO codes, callsigns country of origin and active/inactive status. Similarly, it also covers route details such as airline sources to destination airports along with essential details like codeshare stakeholder if any stops required during this journey along with the type of aircraft being used for that particular journey. This dataset has been compiled through meticulous labor by researchers all over the world to give you a comprehensive detail into air transportation networks from around the globe.

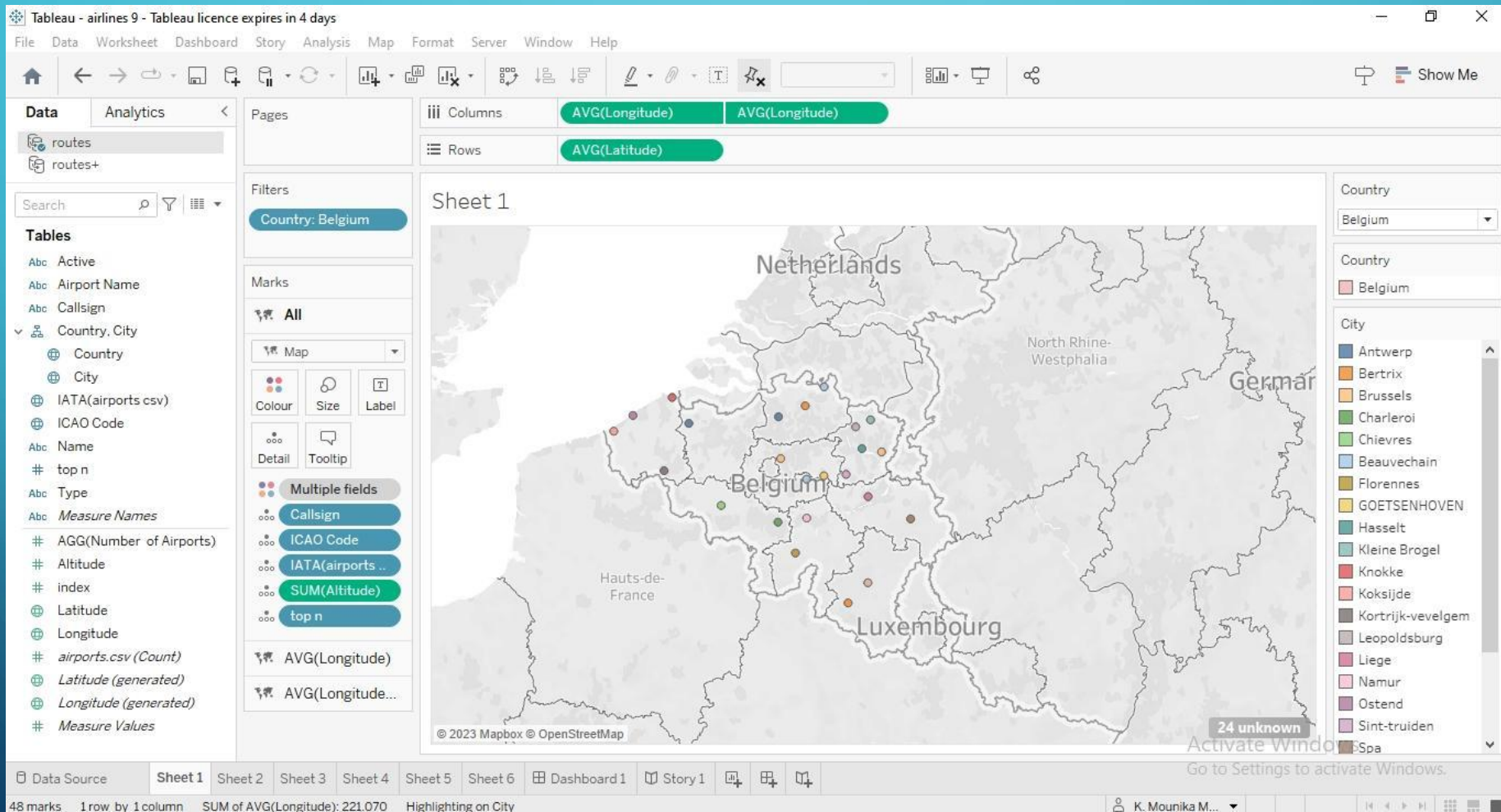
The background is a blue gradient. In the corners, there are decorative white line art elements resembling circuit boards or neural networks, with lines and small circles.

EMPATHY MAP AND BRAINSTORMING MAP

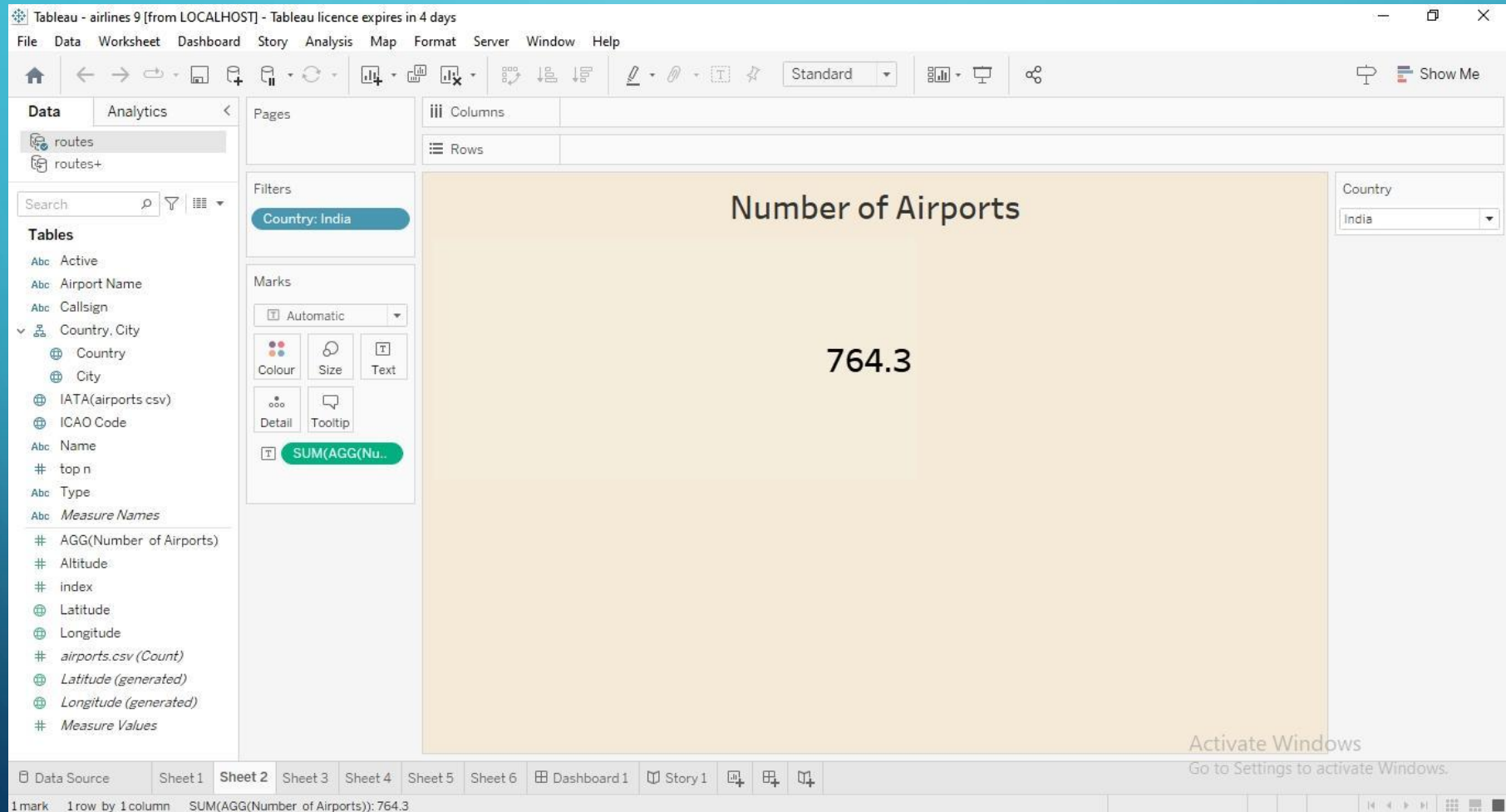




SHEET 1



SHEET 2



SHEET 3

Tableau - airlines 9 [from LOCALHOST] - Tableau licence expires in 4 days

File Data Worksheet Dashboard Story Analysis Map Format Server Window Help

Home Navigation Tools Standard Show Me

Data Analytics <

routes routes+

Search

Tables

- Active
- Airport Name
- Callsign
- Country, City
 - Country
 - City
- IATA(airports.csv)
- ICAO Code
- Name
- top n
- Type
- Measure Names
 - AGG(Number of Airports)
 - Altitude
 - index
 - Latitude
 - Longitude
 - airports.csv (Count)
 - Latitude (generated)
 - Longitude (generated)
 - Measure Values

Filters

Country: Afghanistan

top n

Marks

Automatic

Colour Size Text

Detail Tooltip

SUM(Altitude)

Columns

Rows

Name Airport Name City ICAO Code

Airports at higher altitude within a country

Country: Afghanistan

Name	Airpor..	City	ICAO Code	
N	OurAirports	Bamyan	OABN	8,367
		Camp Bastion	OAZI	2,943
		Farah	OAFR	3,083
		Ghazni	OAGN	7,150
		Khost	OAKS	3,756
		Shank	OASH	6,890
		Sharona	OASA	7,340
U	OurAirports	Chaghcharan	OACC	7,383
		Faizabad	OAFZ	3,872
		Herat	OAHR	3,206
		Jalalabad	OAJL	1,814
		Kabul	OAIK	4,895
			OAKB	5,877
		Kandahar	OAKN	3,337
		Kunduz	OAUZ	1,457
		Lashkar Gah	OABT	2,464
		Maimama	OAMN	2,743
		Mazar-i-sharif	OAMS	1,284
		Sheberghan	OASG	1,053
		Shindand	OASD	3,773
		Tarin Kowt	OATN	4,429
		Zaranj	OAZJ	1,572

Activate Windows
Go to Settings to activate Windows.

SHEET 4

Tableau - airlines 9 [from LOCALHOST] - Tableau licence expires in 4 days

File Data Worksheet Dashboard Story Analysis Map Format Server Window Help

Standard

Show Me

Data Analytics

routes routes+

Search

Tables

- Active
- Airport Name
- Callsign
- Country, City
- Country
- City
- IATA(airports.csv)
- ICAO Code
- Name
- top n
- Type
- Measure Names
- AGG(Number of Airports)
- Altitude
- index
- Latitude
- Longitude
- airports.csv (Count)
- Latitude (generated)
- Longitude (generated)
- Measure Values

Filters

ICAO Code

Marks

Automatic

Colour Size Text

Detail Tooltip

SUM(Altitude)

Columns

Rows

Airport Name City ICAO Code

Sheet 4

Airport Na..	City	ICAO Code	
OurAirports	Daocheng	ZUDC	14,472
	Bangda	ZUBD	14,219
	Kangding	ZUKD	14,042
	Shiquanhe	ZUAL	14,022
	La Paz	SLLP	13,355
	Potosi	SLPO	12,913
	Yushu	ZYLS	12,816
	Copacabana	SLCC	12,591
	Juliaca	SPJL	12,552
	Golog	ZLGL	12,426

Activate Windows

Go to Settings to activate Windows.

Data Source Sheet 1 Sheet 2 Sheet 3 Sheet 4 Sheet 5 Sheet 6 Dashboard 1 Story 1

10 marks 10 rows by 1 column SUM(Altitude):133,408

SHEET 5

Tableau - airlines 9 [from LOCALHOST] - Tableau licence expires in 4 days

File Data Worksheet Dashboard Story Analysis Map Format Server Window Help

Home Navigation Tools Standard View Share Show Me

Data Analytics

routes routes+

Search

Tables

- Active
- Airport Name
- Callsign
- Country, City
 - Country
 - City
- IATA(airports.csv)
- ICAO Code
- Name
- top n
- Type
- Measure Names
 - AGG(Number of Airports)
 - Altitude
 - index
 - Latitude
 - Longitude
 - airports.csv (Count)
 - Latitude (generated)
 - Longitude (generated)
 - Measure Values

Filters

Country: Belgium

Active

Marks

Automatic

Colour Size Label

Detail Tooltip

Active

Columns

Rows

Callsign Name ICAO Code Callsign

Sheet 5

Callsign	Name	ICAO Code	Callsign
Antwerp International Air..	E	EBAW	Antwerp International Air..
Beauvechain Air Base	E	EBBE	Beauvechain Air Base
Brussels Airport	E	EBBR	Brussels Airport
Brussels South Charleroi..	E	EBCL	Brussels South Charleroi..
Brustem Airfield Sint Trui..	E	EBST	Brustem Airfield Sint Trui..
Chièvres Air Base	E	EBCV	Chièvres Air Base
Florennes Air Base	E	EBFS	Florennes Air Base
Goetsenhoven Air Base	E	EBTN	Goetsenhoven Air Base
Jehonville Air Base	E	EBBX	Jehonville Air Base
Kiewit Airfield Hasselt	E	EBZH	Kiewit Airfield Hasselt
Kleine Brogel Air Base	E	EBBL	Kleine Brogel Air Base
Koksijde Air Base	E	EBFN	Koksijde Air Base
Leopoldsborg Airfield	E	EBLE	Leopoldsborg Airfield
Liège Airport	E	EBLG	Liège Airport
Namur-Suarlée Airfield	E	EBNM	Namur-Suarlée Airfield
Ostend-Bruges Internatio..	E	EBOS	Ostend-Bruges Internatio..
Saint Hubert Air Base	E	EBSU	Saint Hubert Air Base
Spa (la Sauvenière) Airfield	E	EBSP	Spa (la Sauvenière) Airfield
Ursel Air Base	E	EBUL	Ursel Air Base
Weelde Air Base	E	EBWE	Weelde Air Base
Westkapelle heliport	U	EBKW	Westkapelle heliport
Wevelgem Airport	E	EBKT	Wevelgem Airport
Zweersel (Oostmalle) Airfie..	E	EBZD	Zweersel (Oostmalle) Airfie..

Active

(All)

\N

Europe/Brussels

Country

Belgium

Active

\N

Europe/Brussels

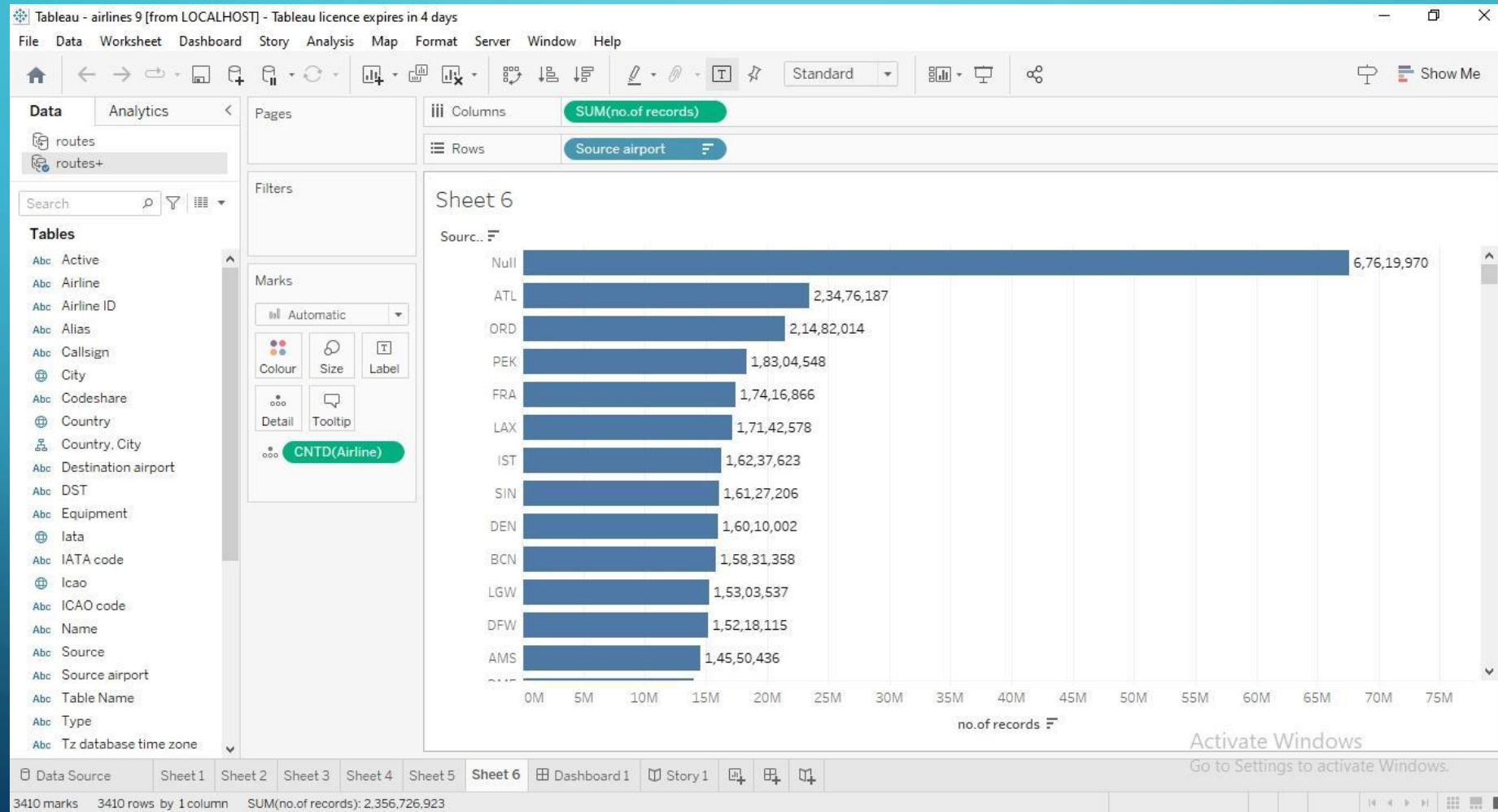
Activate Windows

Go to Settings to activate Windows.

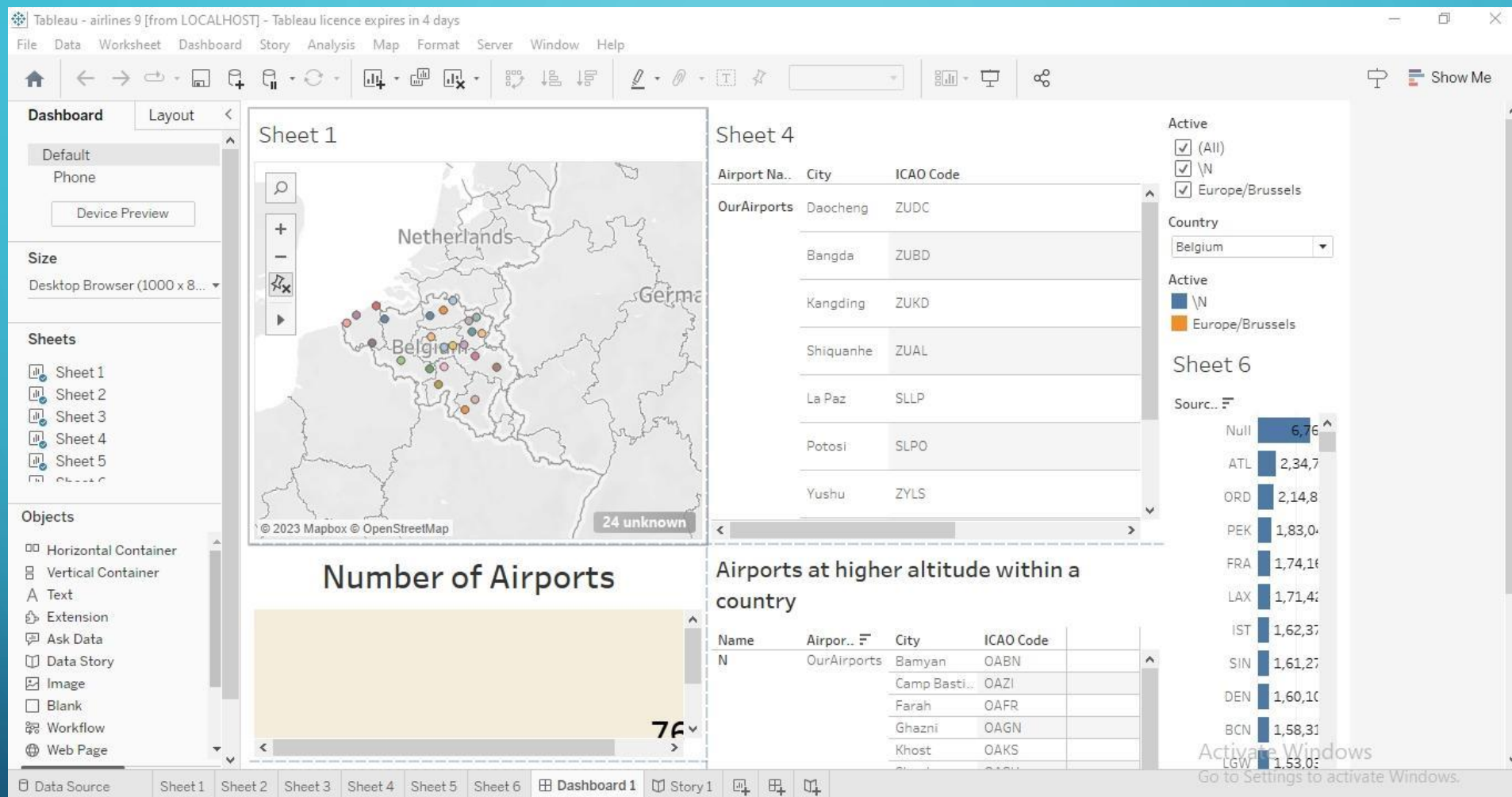
Data Source Sheet1 Sheet2 Sheet3 Sheet4 Sheet5 Sheet6 Dashboard1 Story1

24 marks 24 rows by 1 column

SHEET 6

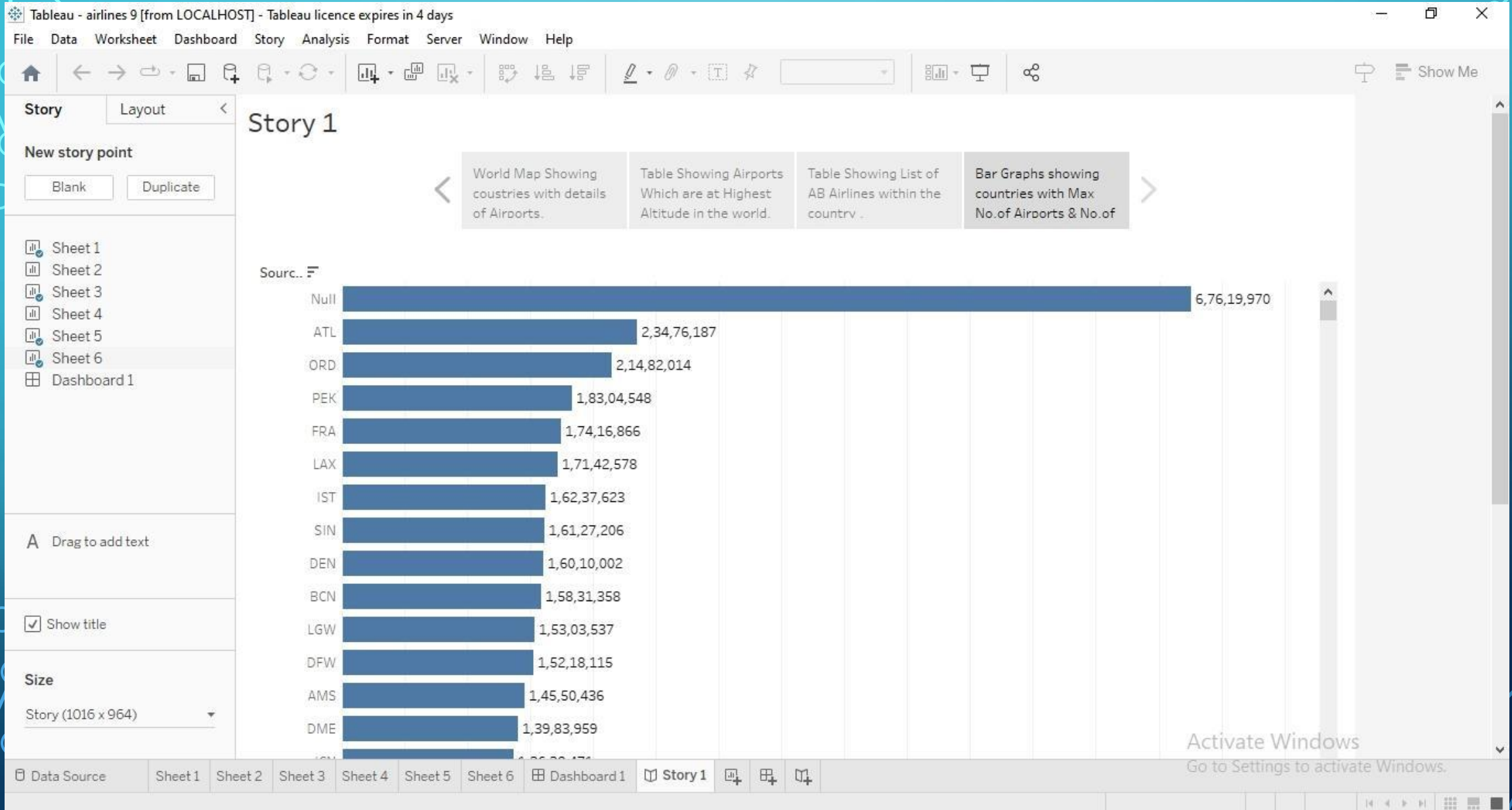


DASHBOARD



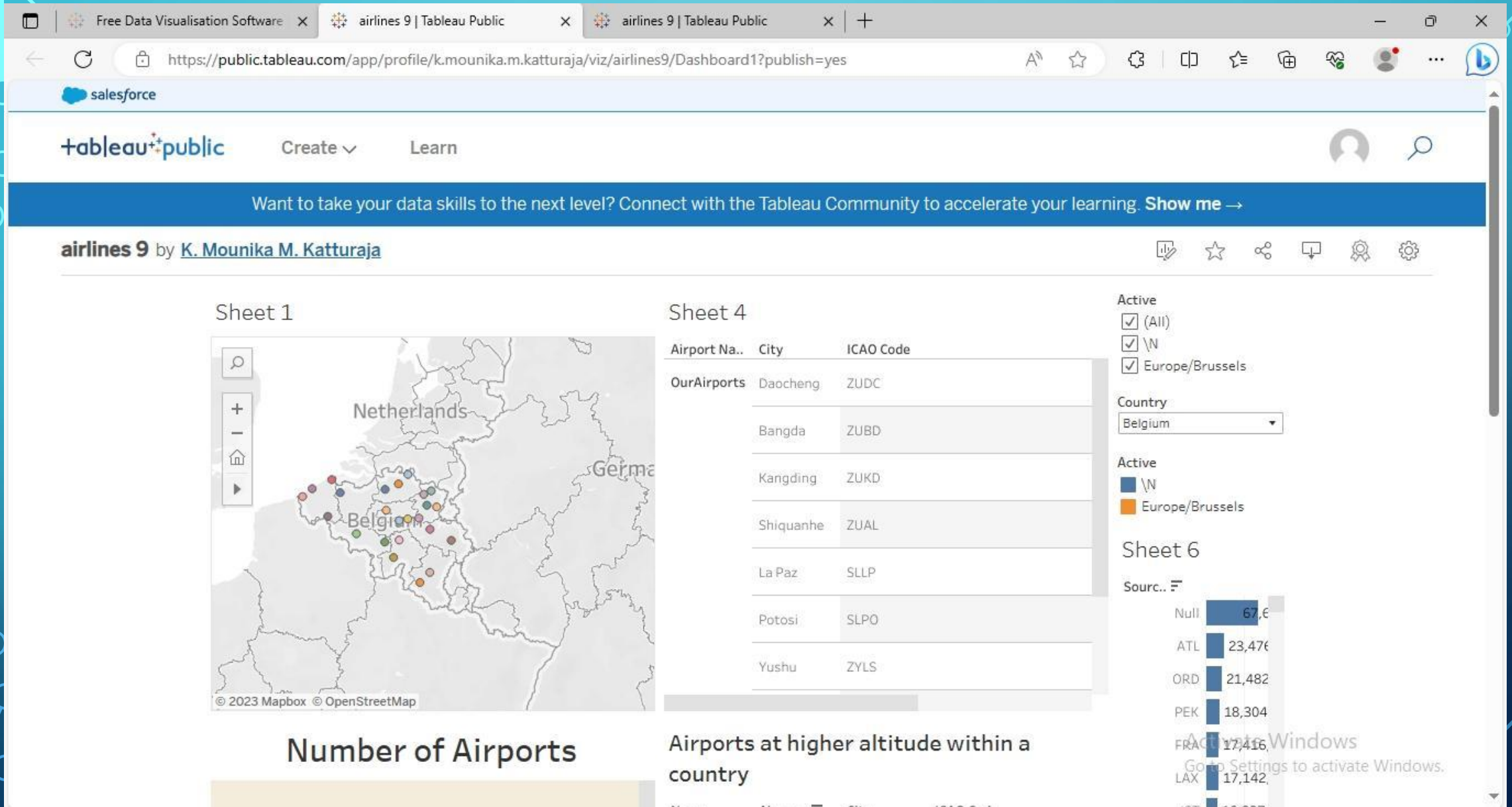


STORY



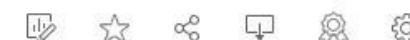
The background is a blue gradient with decorative white circuit-like lines in the corners. The word "PUBLISHING" is centered in a large, bold, white sans-serif font.

PUBLISHING



Want to take your data skills to the next level? Connect with the Tableau Community to accelerate your learning. [Show me](#)

airlines 9 by [K. Mounika M. Katturaja](#)



Story 1

- <
- World Map Showing countries with details of Airports.
- Table Showing Airports Which are at Highest Altitude in the
- Table Showing List of AB Airlines within the country.
- Bar Graphs showing countries with Max No.of Airports & No.of
- >

Sourc..



Activate Windows
Go to Settings to activate Windows.

The background is a blue gradient. In the corners, there are white line-art illustrations of circuit boards or neural networks, with lines and small circles representing nodes.

THANK YOU