

Backpacking Weather

Engineering Project



Route Example

El Capitan Hike:

- Min: Camp 4, 4000ft
- Max: El Capitan, 7573ft

Current Weather Camp 4: 41F

Current Weather El Capitan: 26F

Weather varies by altitude

Weather Predictions Change

Problem Statement

Multiple locations +
changing forecasts +
busy planning =
Potential Danger



Solution

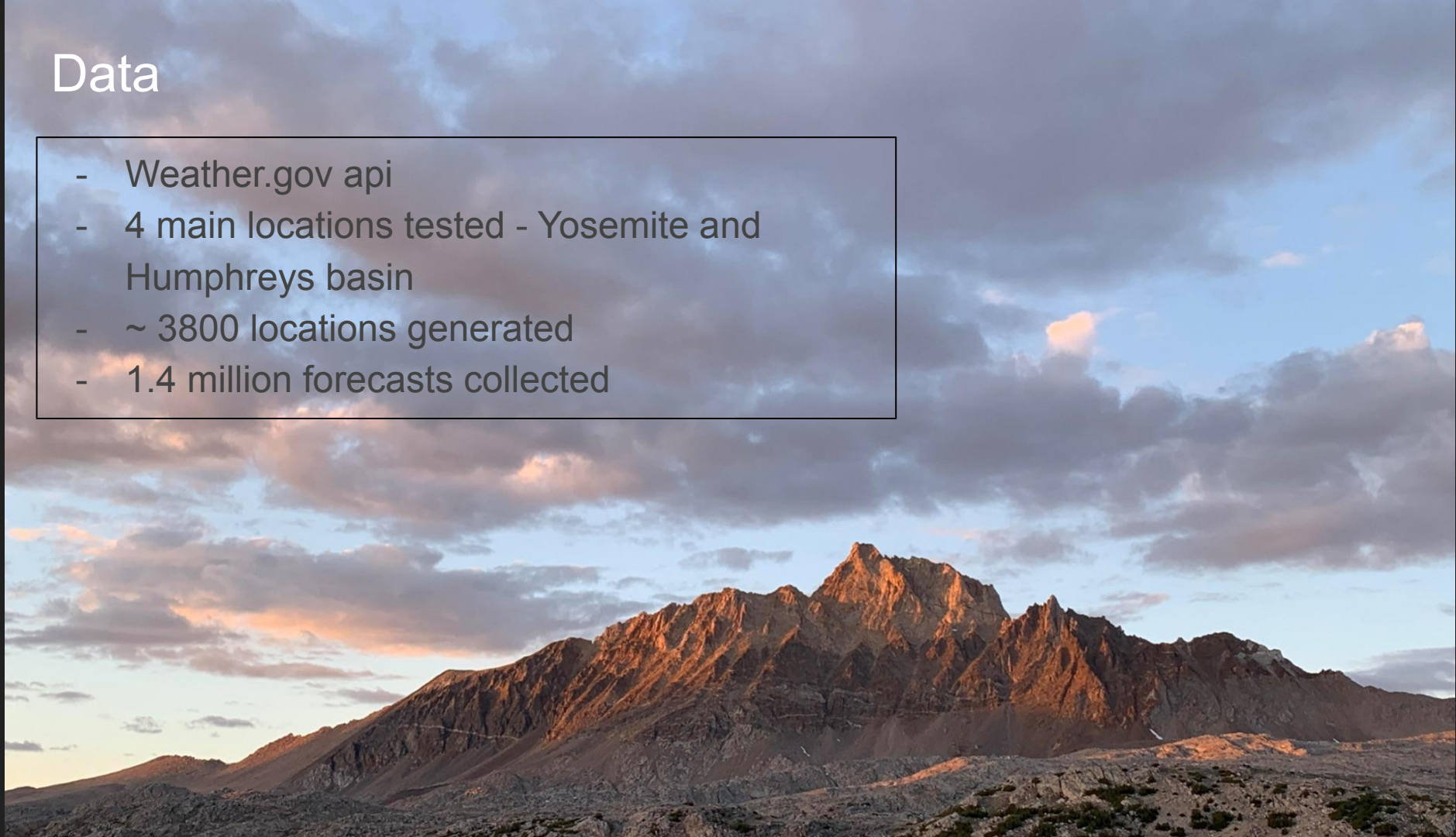
Monitor weather along route

- Enter Main Location(s)
- Generate points around main location
- Scrape and Display latest available forecasts

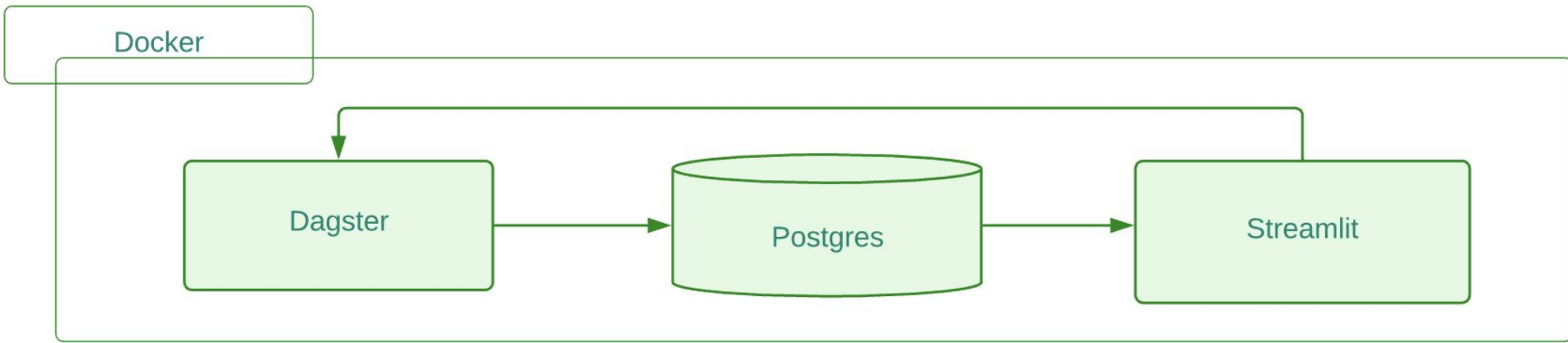


Data

- Weather.gov api
- 4 main locations tested - Yosemite and Humphreys basin
- ~ 3800 locations generated
- 1.4 million forecasts collected



Job Structure



Handles collection & DB tasks

Locations table
Details table
Forecasts table

Presents Information to user

Dagster

Controls Scheduled Events

Locations generator

Daily or on trigger

Regenerates locations around
user inputted locations

New details job

Runs every hour OR on trigger

Grabs details for location,
including forecast link

Forecasts job

Gets forecasts for all available
locations

Runs once an hour on schedule

Unscheduled Jobs

Base set up

Check state



A P P

Backpacking Weather



Current Locations

	_id	name	lat	lon
0	https://api.weather.gov/point...	Humphreys Basin	37.2652	-118.7065
1	https://api.weather.gov/point...	Yosemite Falls	37.7567	-119.5968
2	https://api.weather.gov/point...	Yosemite	37.8651	-119.5383

Add New Location

Enter Location Name

Lat (4 decimal points)

Lon (4 decimal points)

Insert into Database

Delete Locations

Please Add Any Locations you would like to remove

Choose an option

You selected:

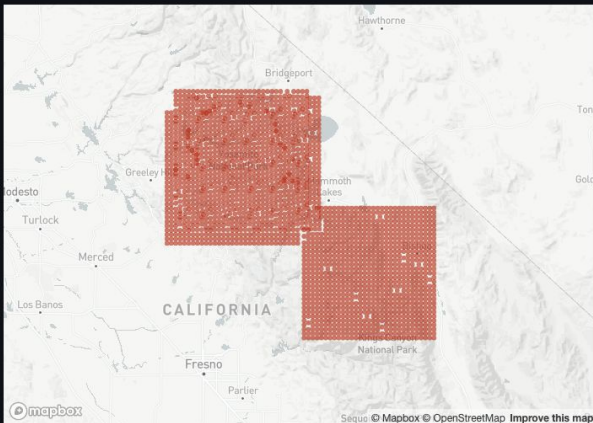
▶ □

Confirm Delete

Backpacking Weather



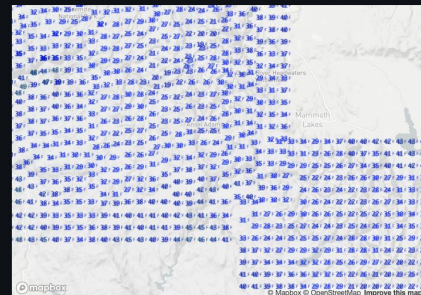
	name	lat	lon
0	Humphreys Basin	37.2652	-118.7065
1	Yosemite	37.8651	-119.5383
2	Yosemite Falls	37.7567	-119.5968



Backpacking Weather



Latest Average Predicted Temp next 10 Days



Latest Prediction for Day

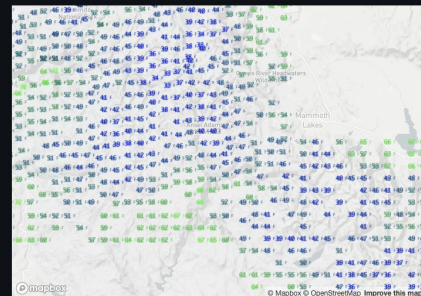
When you start?

04/26/22

12/28/21

04/26/22

Predicted Day: 2022-04-26



Details

Latest Prediction for Day

When do you start?

12/28/21

04/18/22

04/26/22

Predicted Day: 2022-04-18



Delete Locations

Please Add Any Locations you would like to remove

Choose an option

Humphreys Basin

Yosemite Falls

Yosemite

App Navigation

Latest Forecast

General

Latest Forecast

Manage Locations

(Optional) Select Location to Center On

all

all

Humphreys Basin

Yosemite Falls

Yosemite

Future Work

- Remove DB from container
- Pre-compute info displayed on a schedule
- Caching for Streamlit
- Historic vs current trip handling
- User error and map handling

State

Latest Average Predicted Temp next 10 Days

Better prepared people
in pretty places



Fewer weather related
mishaps