

































































| Wikiloc - Dos Hermanas - Utrera   |   |  |                           |
|---|---|--|---------------------------|
| <div> <div>26</div> <div>Kilometers</div> </div> <div> <div>44</div> <div>Waypoints</div> </div> <div> <div>19</div> <div>Fuel Range</div> </div> | Type Roadbook Stage Info Here   |  |                           |
| <div>START</div> <div>37°16.654'N</div> <div>5°56.071'W</div>   |   | <div>FINISH</div> <div>37°09.935'N</div> <div>5°48.245'W</div> |                           |
| 0,00  |         |  |                           |
| 0,00 ↓ 1  |   | 226°   | 37°16.654'N<br>5°56.071'W |
| 0,15  |         |  |                           |
| 0,15 ↓ 2  |   | 217°   | 37°16.600'N<br>5°56.147'W |
| 0,43  |     |  |                           |
| 0,28 3  |   | 261°   | 37°16.477'N<br>5°56.248'W |
| 1,48  |     |  |                           |
| 1,05 4  |   | 146°   | 37°15.930'N<br>5°56.119'W |
| 1,83  |     |  |                           |
| 0,35 5  |   | 214°   | 37°15.766'N<br>5°56.149'W |
| 2,41  |     |  |                           |
| 0,58 6  |   | 237°   | 37°15.593'N<br>5°56.471'W |
| 2,92  |     |  |                           |
| 0,51 7  |   | 223°   | 37°15.416'N<br>5°56.718'W |
| 3,30  |     |  |                           |
| 0,38 8  |   | 133°   | 37°15.349'N<br>5°56.489'W |
| 3,39  |     |  |                           |
| 0,09 9  |   | 185°   | 37°15.306'N<br>5°56.512'W |
| 3,57  |     |  |                           |
| 0,18 10   |   | 123°   | 37°15.210'N<br>5°56.496'W |
| 4,39  |     |  |                           |
| 0,82 11   |   | 129°   | 37°15.161'N<br>5°55.990'W |
| 6,48  |     |  |                           |
| 2,09 12   |   | 185°   | 37°14.117'N<br>5°55.679'W |
| 6,88  |     |  |                           |
| 0,40 13   |   | 153°   | 37°13.917'N<br>5°55.609'W |
| 6,96  |     |  |                           |
| 0,08 14   |   | 166°   | 37°13.876'N<br>5°55.584'W |
| 7,38  |     |  |                           |
| 0,42 15   |   | 160°   | 37°13.660'N<br>5°55.517'W |
| 8,33  |     |  |                           |
| 0,95 16   |   | 152°   | 37°13.184'N<br>5°55.280'W |
| 8,41  |     |  |                           |
| 0,08 17   |   | 141°   | 37°13.149'N<br>5°55.297'W |
| 9,55  |     |  |                           |
| 1,14 18   |   | 89°  | 37°13.438'N<br>5°54.631'W |
| 9,61  |     |  |                           |
| 0,06 19   |   | 41°  | 37°13.446'N<br>5°54.596'W |
| 9,71  |     |  |                           |
| 0,10 20   |   | 17°  | 37°13.500'N<br>5°54.597'W |
| 10,78   |     |  |                           |
| 1,07 21   |   | 110°   | 37°13.809'N<br>5°54.094'W |
| 12,44   |     |  |                           |
| 1,66 22   |   | 110°   | 37°13.172'N<br>5°53.372'W |
| 12,62   |     |  |                           |
| 0,18 23   |   | 119°   | 37°13.140'N<br>5°53.258'W |
| 13,61   |     |  |                           |
| 0,99 24   |   | 110°   | 37°12.704'N<br>5°52.919'W |
| 14,63   |     |  |                           |
| 1,02 25   |   | 79°  | 37°12.716'N<br>5°52.278'W |
| 15,67   |     |  |                           |
| 1,04 26   |   | 61°  | 37°13.228'N<br>5°52.065'W |
| 16,33   |     |  |                           |
| 0,66 27   |   | 127°   | 37°12.949'N<br>5°51.820'W |
| 16,39   |     |  |                           |
| 0,06 28   |   | 111°   | 37°12.940'N<br>5°51.784'W |
| 16,94   |     |  |                           |
| 0,55 29   |   | 108°   | 37°12.683'N<br>5°51.641'W |
| 17,68   |     |  |                           |
| 0,74 30   |   | 196°   | 37°12.457'N<br>5°51.314'W |
| 17,85   |     |  |                           |
| 0,17 31   |   | 110°   | 37°12.375'N<br>5°51.271'W |
| 18,16   |     |  |                           |
| 0,31 32   |   | 57°  | 37°12.408'N<br>5°51.067'W |
| 18,91   |     |  |                           |
| 0,75 33   |   | 193°   | 37°12.317'N<br>5°50.719'W |
| 19,21   |     |  |                           |
| 0,30 34   |   | 143°   | 37°12.174'N<br>5°50.739'W |
| 19,68   |     |  |                           |
| 0,47 35   |   | 90°  | 37°11.950'N<br>5°50.618'W |
| 20,34   |     |  |                           |
| 0,66 36   |   | 120°   | 37°11.823'N<br>5°50.215'W |
| 20,84   |     |  |                           |
| 0,50 37   |   | 133°   | 37°11.755'N<br>5°49.888'W |
| 21,07   |   |  |                           |
| 0,23 38   |   | 150°   | 37°11.661'N<br>5°49.795'W |
| 22,67   |   |  |                           |
| 1,60 39   |   | 168°   | 37°10.806'N<br>5°49.705'W |
| 22,78   |   |  |                           |
| 0,11 40   |   | 131°   | 37°10.790'N<br>5°49.639'W |
| 23,93   |   |  |                           |
| 1,15 41   |   | 134°   | 37°10.264'N<br>5°49.428'W |
| 25,17   |   |  |                           |
| 1,24 42   |   | 102°   | 37°10.412'N<br>5°48.631'W |
| 26,09   |   |  |                           |
| 0,92 43   |   | 126°   | 37°10.004'N<br>5°48.290'W |
| 26,23   |   |  |                           |
| 0,14 44   |   | 180°   | 37°09.935'N<br>5°48.245'W |