

Kansas City Missouri Public Works
414 East 12th Street
Kansas City, Mo. 64106

MADISON AV AND W 43RD ST
WEATHER: CLEAR ROAD: DRY
COUNTED BY: DG / CH / AP
3 YEAR COUNT PROGRAM

File Name : MADISON43
Site Code : 30005624
Start Date : 2/26/2009
Page No : 1

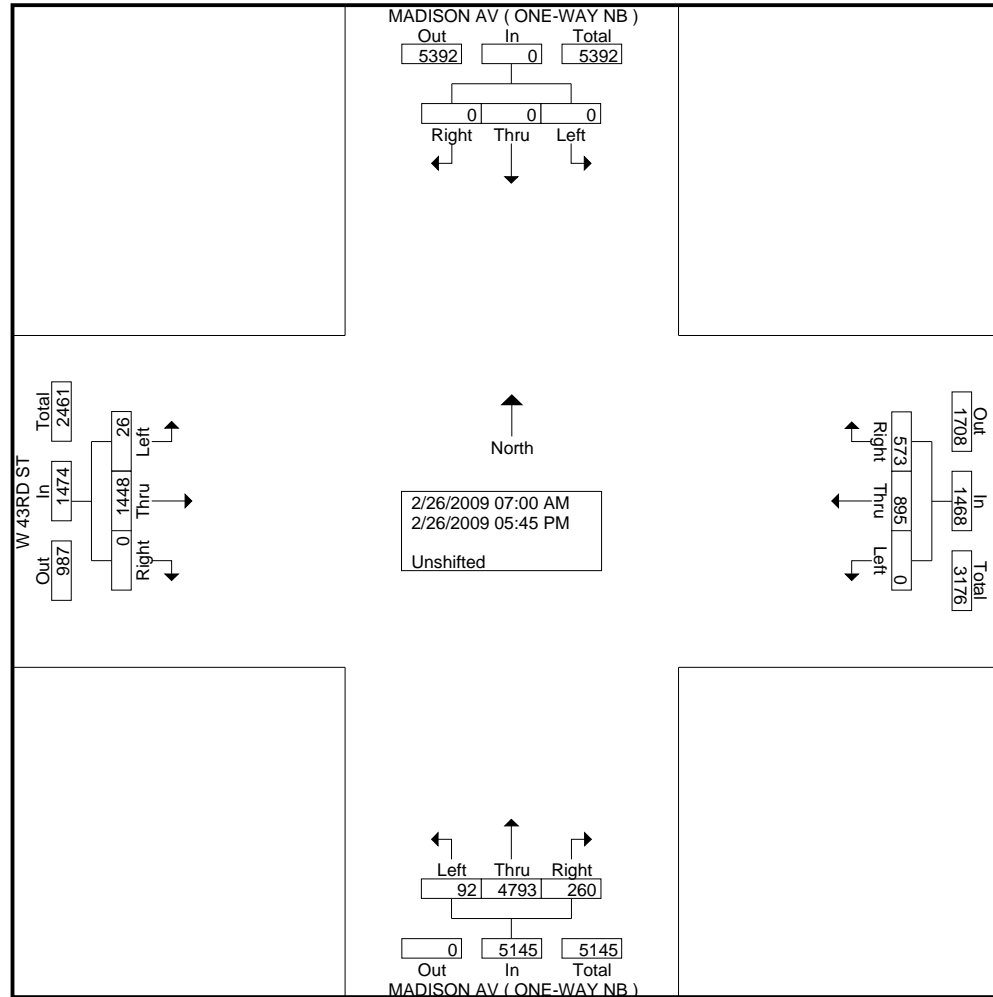
Groups Printed- Unshifted

	MADISON AV (ONE-WAY NB) Southbound					W 43RD ST Westbound					MADISON AV (ONE-WAY NB) Northbound					W 43RD ST Eastbound					Exclu. Total	Inclu. Total	Int. Total
Start Time	Right	Thru	Left	Peds	App. Total	Right	Thru	Left	Peds	App. Total	Right	Thru	Left	Peds	App. Total	Right	Thru	Left	Peds	App. Total			
07:00 AM	0	0	0	0	0	13	21	0	0	34	10	201	3	0	214	0	89	0	0	89	0	337	337
07:15 AM	0	0	0	0	0	33	39	0	0	72	8	242	5	0	255	0	99	1	0	100	0	427	427
07:30 AM	0	0	0	0	0	22	42	0	0	64	5	316	6	2	327	0	118	0	0	118	2	509	511
07:45 AM	0	0	0	0	0	16	35	0	0	51	19	405	4	2	428	0	134	1	0	135	2	614	616
Total	0	0	0	0	0	84	137	0	0	221	42	1164	18	4	1224	0	440	2	0	442	4	1887	1891
08:00 AM	0	0	0	0	0	16	28	0	1	44	18	338	4	3	360	0	95	0	0	95	4	499	503
08:15 AM	0	0	0	0	0	23	31	0	0	54	17	352	4	0	373	0	109	1	0	110	0	537	537
08:30 AM	0	0	0	0	0	14	31	0	0	45	5	306	4	0	315	0	114	1	0	115	0	475	475
08:45 AM	0	0	0	0	0	9	26	0	1	35	9	290	4	0	303	0	87	3	0	90	1	428	429
Total	0	0	0	0	0	62	116	0	2	178	49	1286	16	3	1351	0	405	5	0	410	5	1939	1944
*** BREAK ***																							
03:00 PM	0	0	0	0	0	25	56	0	2	81	10	165	8	1	183	0	54	4	0	58	3	322	325
03:15 PM	0	0	0	0	0	36	47	0	0	83	15	170	3	1	188	0	46	3	0	49	1	320	321
03:30 PM	0	0	0	2	0	44	54	0	1	98	9	157	3	0	169	0	59	5	1	64	4	331	335
03:45 PM	0	0	0	0	0	41	52	0	2	93	10	166	9	2	185	0	47	3	0	50	4	328	332
Total	0	0	0	2	0	146	209	0	5	355	44	658	23	4	725	0	206	15	1	221	12	1301	1313
04:00 PM	0	0	0	2	0	33	61	0	1	94	17	194	3	0	214	0	36	0	0	36	3	344	347
04:15 PM	0	0	0	1	0	31	54	0	0	85	8	182	1	1	191	0	40	0	0	40	2	316	318
04:30 PM	0	0	0	0	0	35	61	0	0	96	26	207	1	1	234	0	48	0	1	48	2	378	380
04:45 PM	0	0	0	1	0	41	56	0	0	97	15	189	5	0	209	0	69	0	0	69	1	375	376
Total	0	0	0	4	0	140	232	0	1	372	66	772	10	2	848	0	193	0	1	193	8	1413	1421
05:00 PM	0	0	0	0	0	39	61	0	0	100	22	260	4	1	286	0	45	1	1	46	2	432	434
05:15 PM	0	0	0	0	0	29	47	0	0	76	17	235	9	0	261	0	52	0	0	52	0	389	389
05:30 PM	0	0	0	0	0	31	45	0	1	76	15	216	4	1	235	0	65	0	1	65	3	376	379
05:45 PM	0	0	0	0	0	42	48	0	0	90	5	202	8	0	215	0	42	3	0	45	0	350	350
Total	0	0	0	0	0	141	201	0	1	342	59	913	25	2	997	0	204	4	2	208	5	1547	1552
Grand Total	0	0	0	6	0	573	895	0	9	1468	260	4793	92	15	5145	0	1448	26	4	1474	34	8087	8121
Apprch %	0	0	0			39	61	0			5.1	93.2	1.8			0	98.2	1.8					
Total %	0	0	0		0	7.1	11.1	0		18.2	3.2	59.3	1.1		63.6	0	17.9	0.3		18.2	0.4	99.6	

Kansas City Missouri Public Works
414 East 12th Street
Kansas City, Mo. 64106

MADISON AV AND W 43RD ST
WEATHER: CLEAR ROAD: DRY
COUNTED BY: DG / CH / AP
3 YEAR COUNT PROGRAM

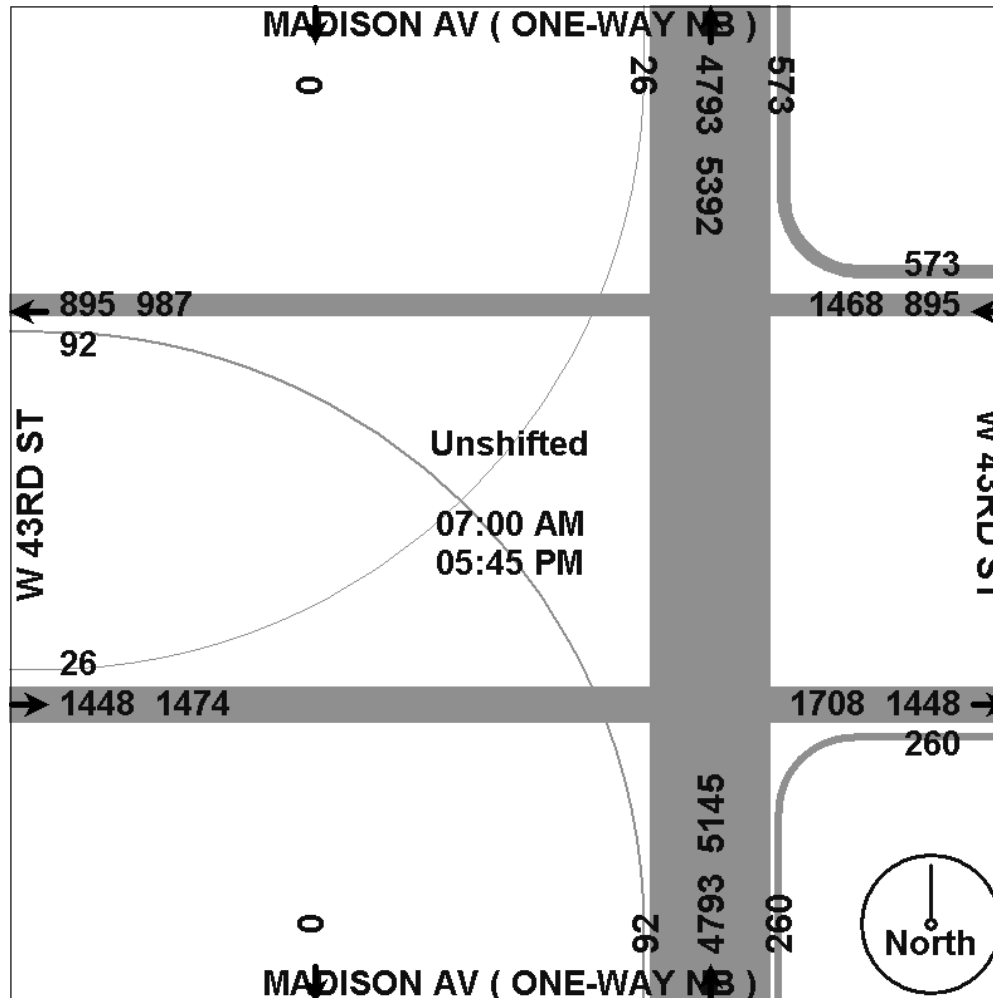
File Name : MADISON43
Site Code : 30005624
Start Date : 2/26/2009
Page No : 2



Kansas City Missouri Public Works
414 East 12th Street
Kansas City, Mo. 64106

MADISON AV AND W 43RD ST
WEATHER: CLEAR ROAD: DRY
COUNTED BY: DG / CH / AP
3 YEAR COUNT PROGRAM

File Name : MADISON43
Site Code : 30005624
Start Date : 2/26/2009
Page No : 3



Kansas City Missouri Public Works
414 East 12th Street
Kansas City, Mo. 64106

MADISON AV AND W 43RD ST
WEATHER: CLEAR ROAD: DRY
COUNTED BY: DG / CH / AP
3 YEAR COUNT PROGRAM

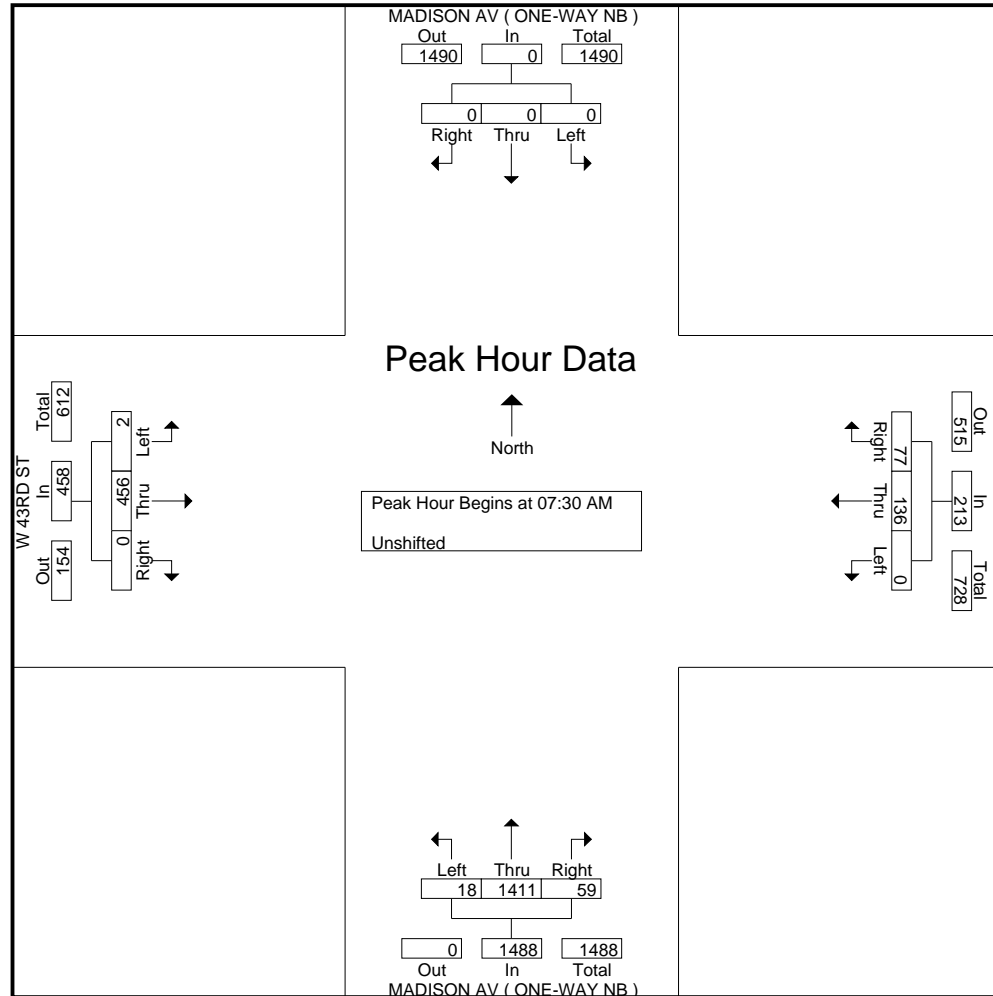
File Name : MADISON43
Site Code : 30005624
Start Date : 2/26/2009
Page No : 4

	MADISON AV (ONE-WAY NB) Southbound				W 43RD ST Westbound				MADISON AV (ONE-WAY NB) Northbound				W 43RD ST Eastbound				
Start Time	Right	Thru	Left	App. Total	Right	Thru	Left	App. Total	Right	Thru	Left	App. Total	Right	Thru	Left	App. Total	Int. Total
Peak Hour Analysis From 07:00 AM to 12:30 PM - Peak 1 of 1																	
Peak Hour for Entire Intersection Begins at 07:30 AM																	
07:30 AM	0	0	0	0	22	42	0	64	5	316	6	327	0	118	0	118	509
07:45 AM	0	0	0	0	16	35	0	51	19	405	4	428	0	134	1	135	614
08:00 AM	0	0	0	0	16	28	0	44	18	338	4	360	0	95	0	95	499
08:15 AM	0	0	0	0	23	31	0	54	17	352	4	373	0	109	1	110	537
Total Volume	0	0	0	0	77	136	0	213	59	1411	18	1488	0	456	2	458	2159
% App. Total	0	0	0		36.2	63.8	0		4	94.8	1.2		0	99.6	0.4		
PHF	.000	.000	.000	.000	.837	.810	.000	.832	.776	.871	.750	.869	.000	.851	.500	.848	.879

Kansas City Missouri Public Works
414 East 12th Street
Kansas City, Mo. 64106

MADISON AV AND W 43RD ST
WEATHER: CLEAR ROAD: DRY
COUNTED BY: DG / CH / AP
3 YEAR COUNT PROGRAM

File Name : MADISON43
Site Code : 30005624
Start Date : 2/26/2009
Page No : 5



Kansas City Missouri Public Works
414 East 12th Street
Kansas City, Mo. 64106

MADISON AV AND W 43RD ST
WEATHER: CLEAR ROAD: DRY
COUNTED BY: DG / CH / AP
3 YEAR COUNT PROGRAM

File Name : MADISON43
Site Code : 30005624
Start Date : 2/26/2009
Page No : 6

	MADISON AV (ONE-WAY NB) Southbound				W 43RD ST Westbound				MADISON AV (ONE-WAY NB) Northbound				W 43RD ST Eastbound				
Start Time	Right	Thru	Left	App. Total	Right	Thru	Left	App. Total	Right	Thru	Left	App. Total	Right	Thru	Left	App. Total	Int. Total
Peak Hour Analysis From 12:45 PM to 05:45 PM - Peak 1 of 1																	
Peak Hour for Entire Intersection Begins at 04:30 PM																	
04:30 PM	0	0	0	0	35	61	0	96	26	207	1	234	0	48	0	48	378
04:45 PM	0	0	0	0	41	56	0	97	15	189	5	209	0	69	0	69	375
05:00 PM	0	0	0	0	39	61	0	100	22	260	4	286	0	45	1	46	432
05:15 PM	0	0	0	0	29	47	0	76	17	235	9	261	0	52	0	52	389
Total Volume	0	0	0	0	144	225	0	369	80	891	19	990	0	214	1	215	1574
% App. Total	0	0	0		39	61	0		8.1	90	1.9		0	99.5	0.5		
PHF	.000	.000	.000	.000	.878	.922	.000	.923	.769	.857	.528	.865	.000	.775	.250	.779	.911

Kansas City Missouri Public Works
414 East 12th Street
Kansas City, Mo. 64106

MADISON AV AND W 43RD ST
WEATHER: CLEAR ROAD: DRY
COUNTED BY: DG / CH / AP
3 YEAR COUNT PROGRAM

File Name : MADISON43
Site Code : 30005624
Start Date : 2/26/2009
Page No : 7

