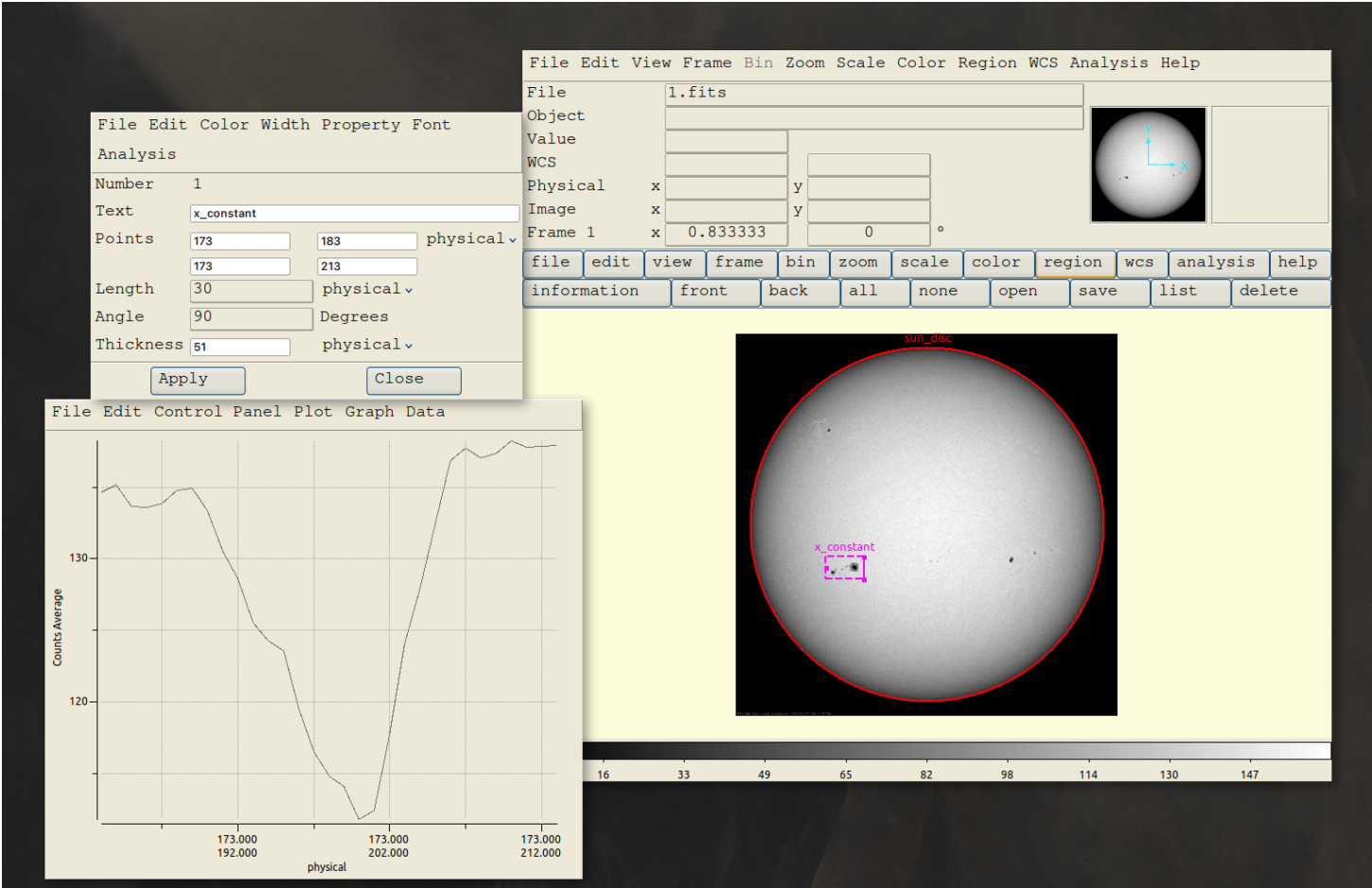
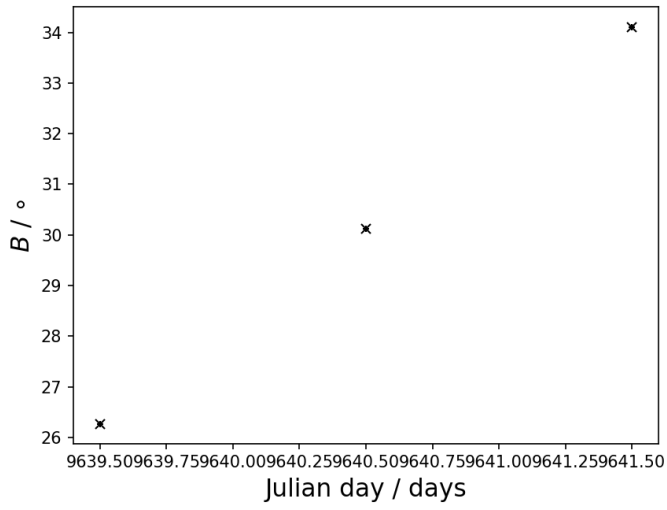


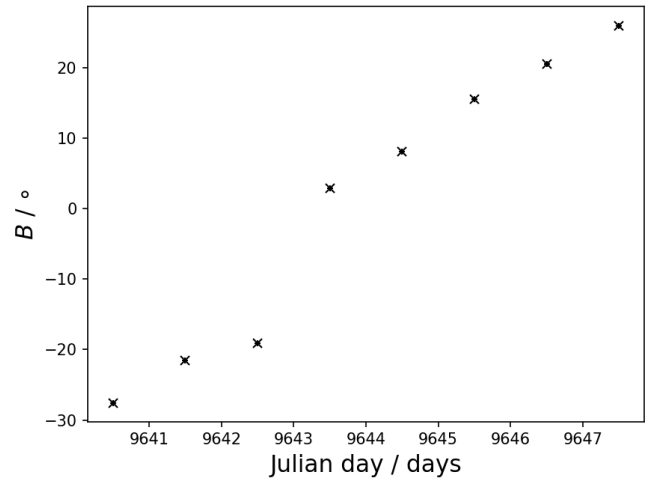
P1 24.866645489520494 0.10559911883304707
C1 25.523050850574077 0.000303583271317717
P8 24.11680722868499 7.264200413814592e-05
C8 28.032993147384843 0
P9 25.37581867350127 0.20596422422844335
C9 27.13127668447225 0.0037226795035127844
P10 24.603185473050004 0.12583952914842314
C10 35.46804775946648 0.4970236959637236
P11 25.33047798645932 0.30141961830537367
C11 24.774303697165575 0.16674561949513458



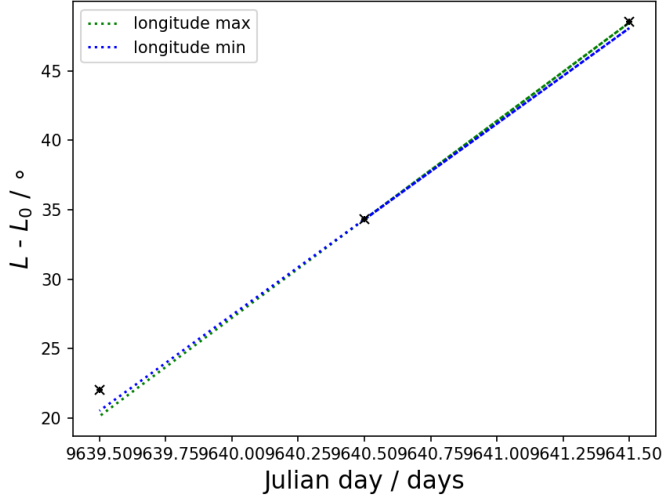
Latitude of feature 9 over time



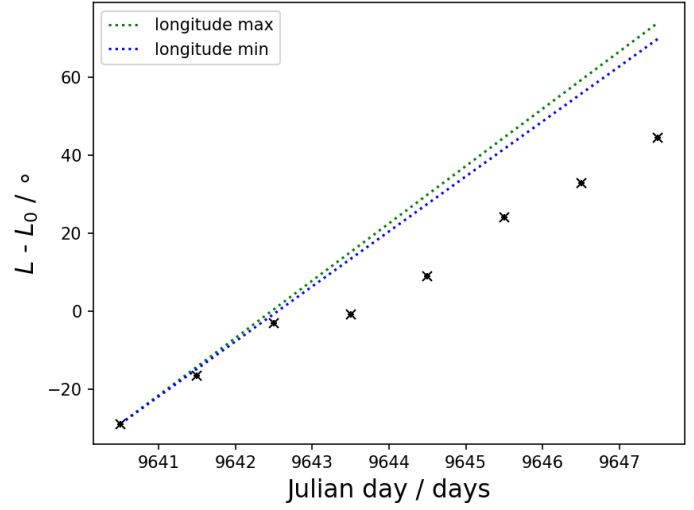
Latitude of feature 10 over time



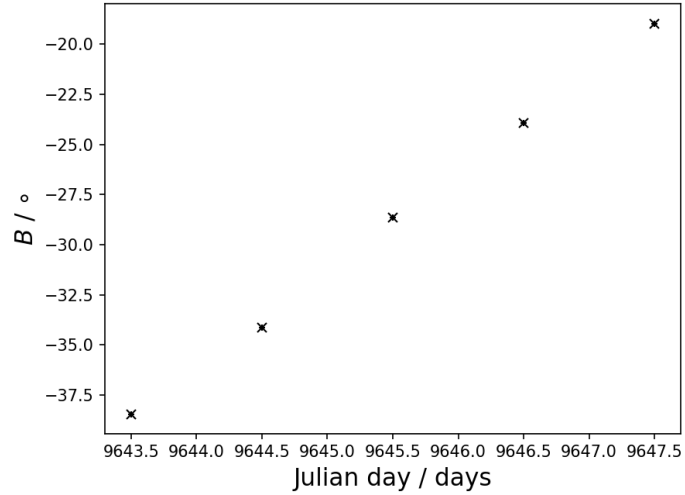
Displacement of feature 9 due to solar rotation



Displacement of feature 10 due to solar rotation



Latitude of feature 11 over time



Displacement of feature 11 due to solar rotation

