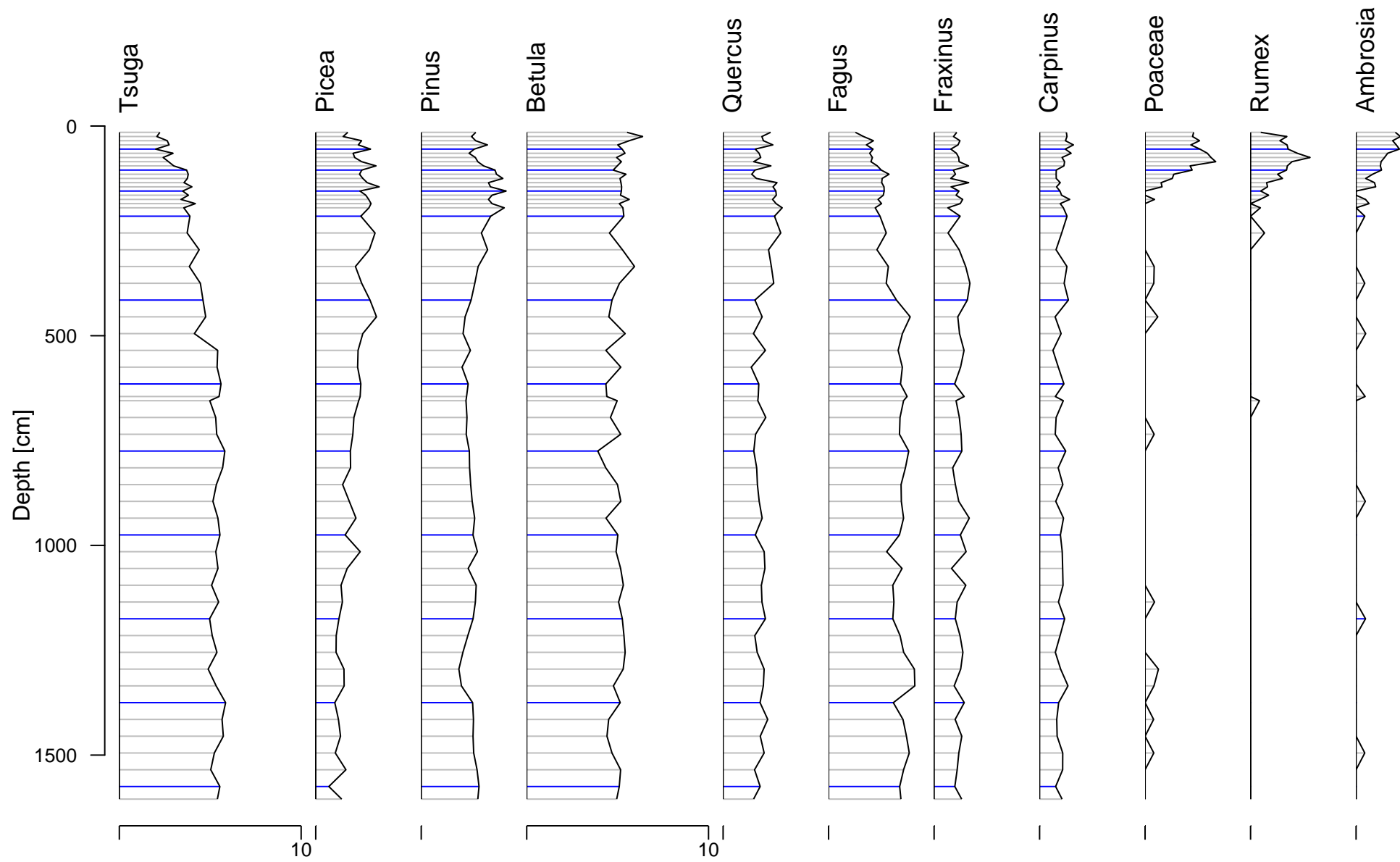
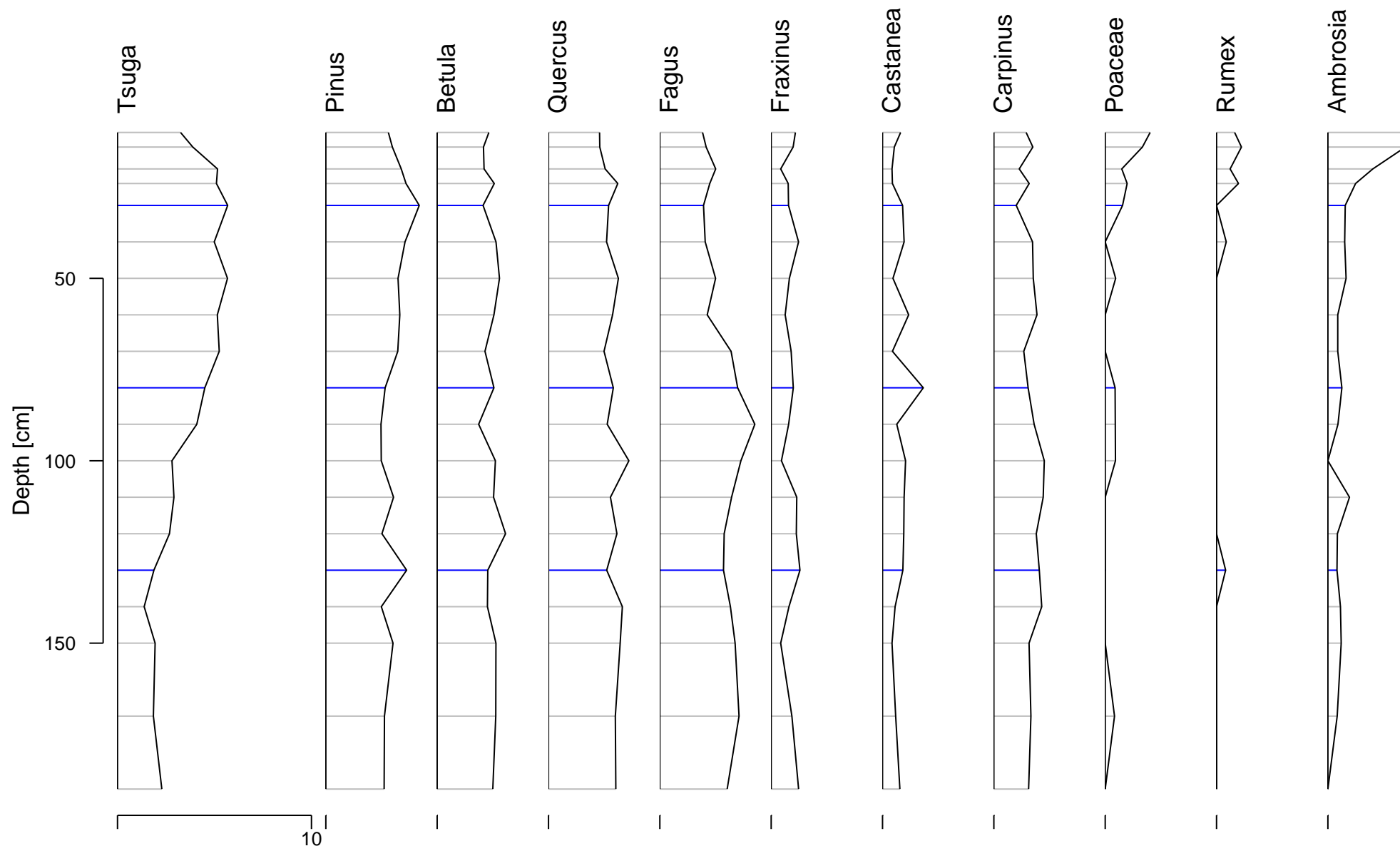


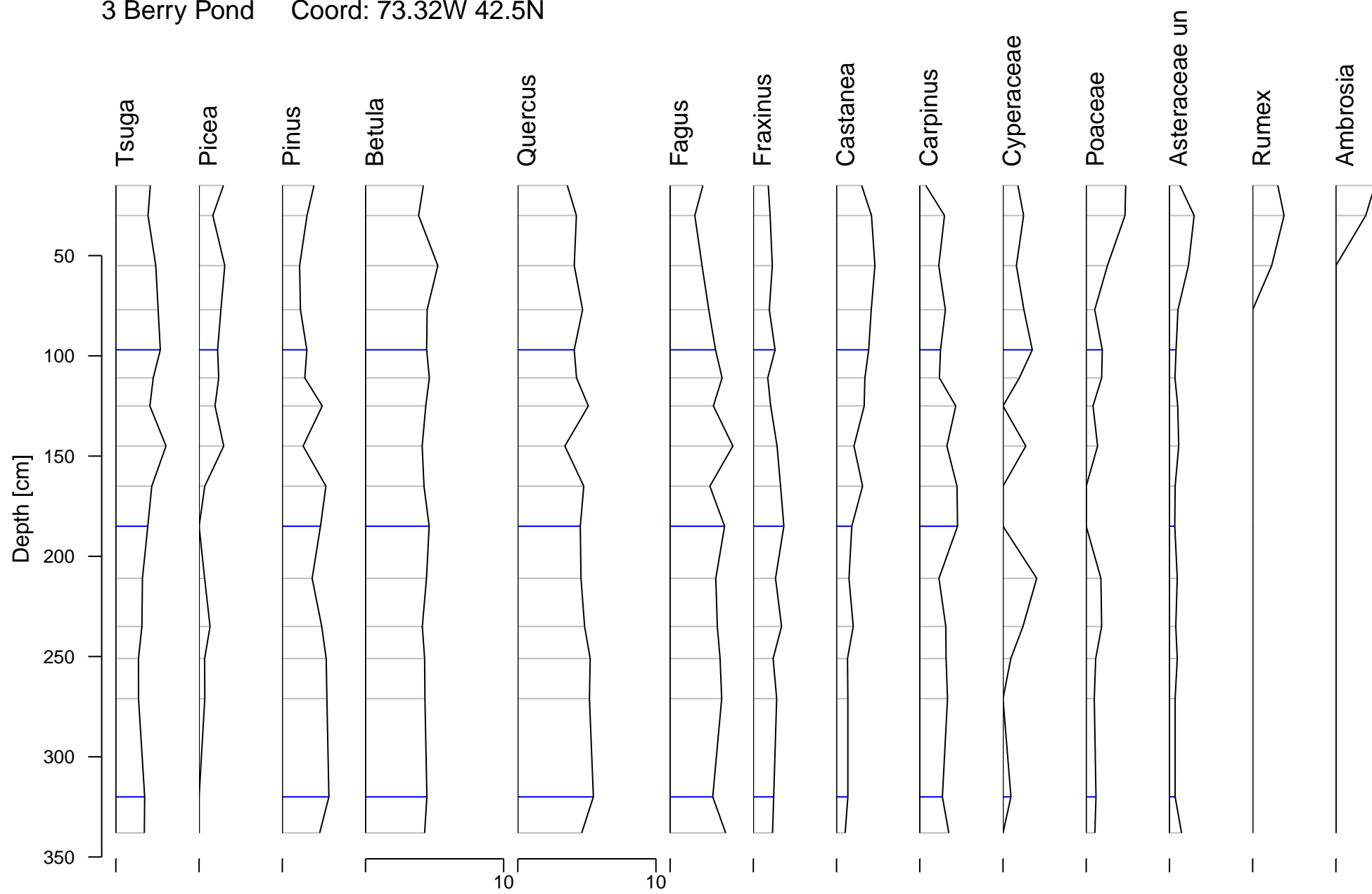
1 Basin Pond    Coord: 70.05W 44.47N



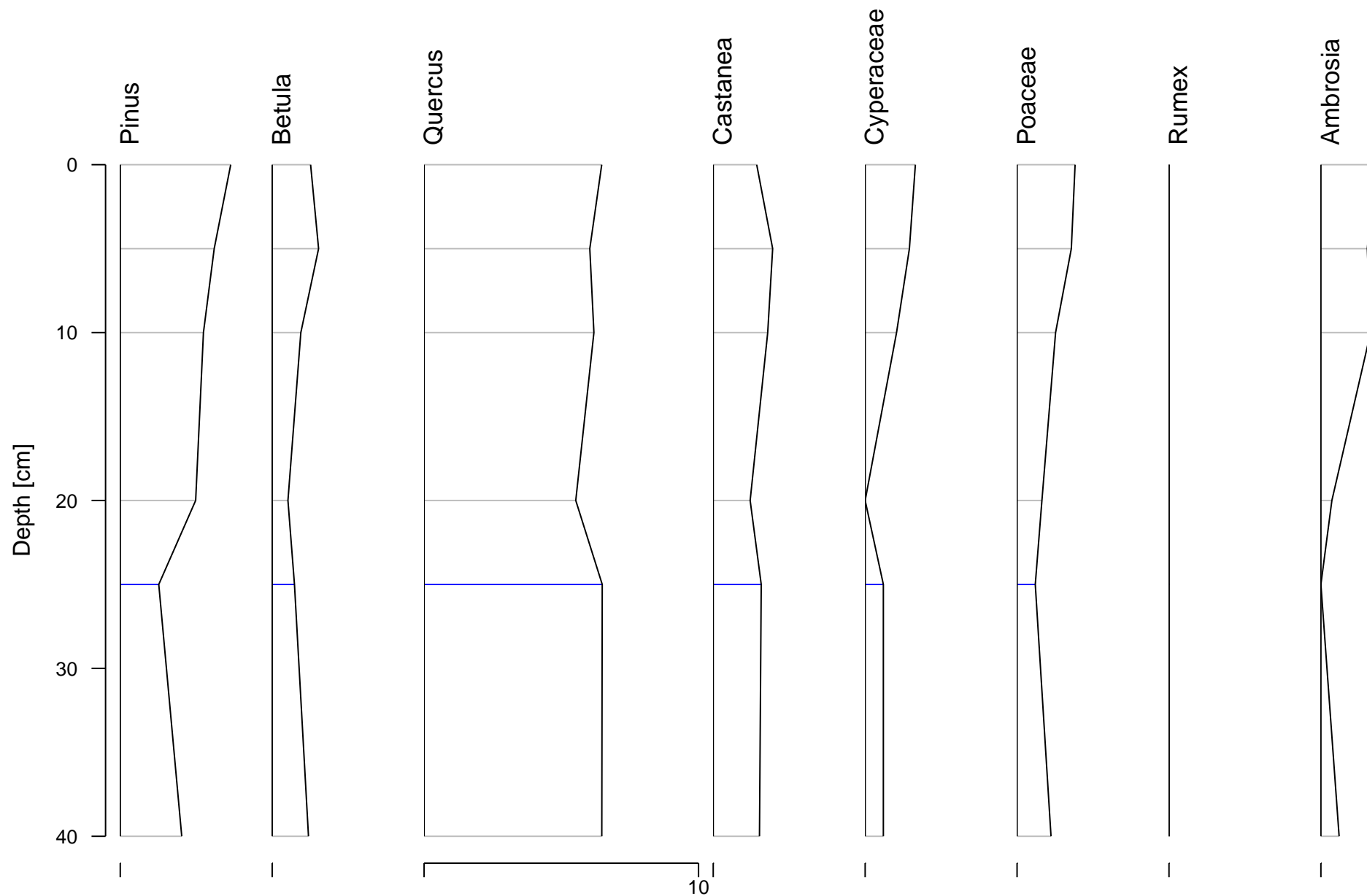
2 Belmont Bog    Coord: 77.92W 42.25N



3 Berry Pond    Coord: 73.32W 42.5N

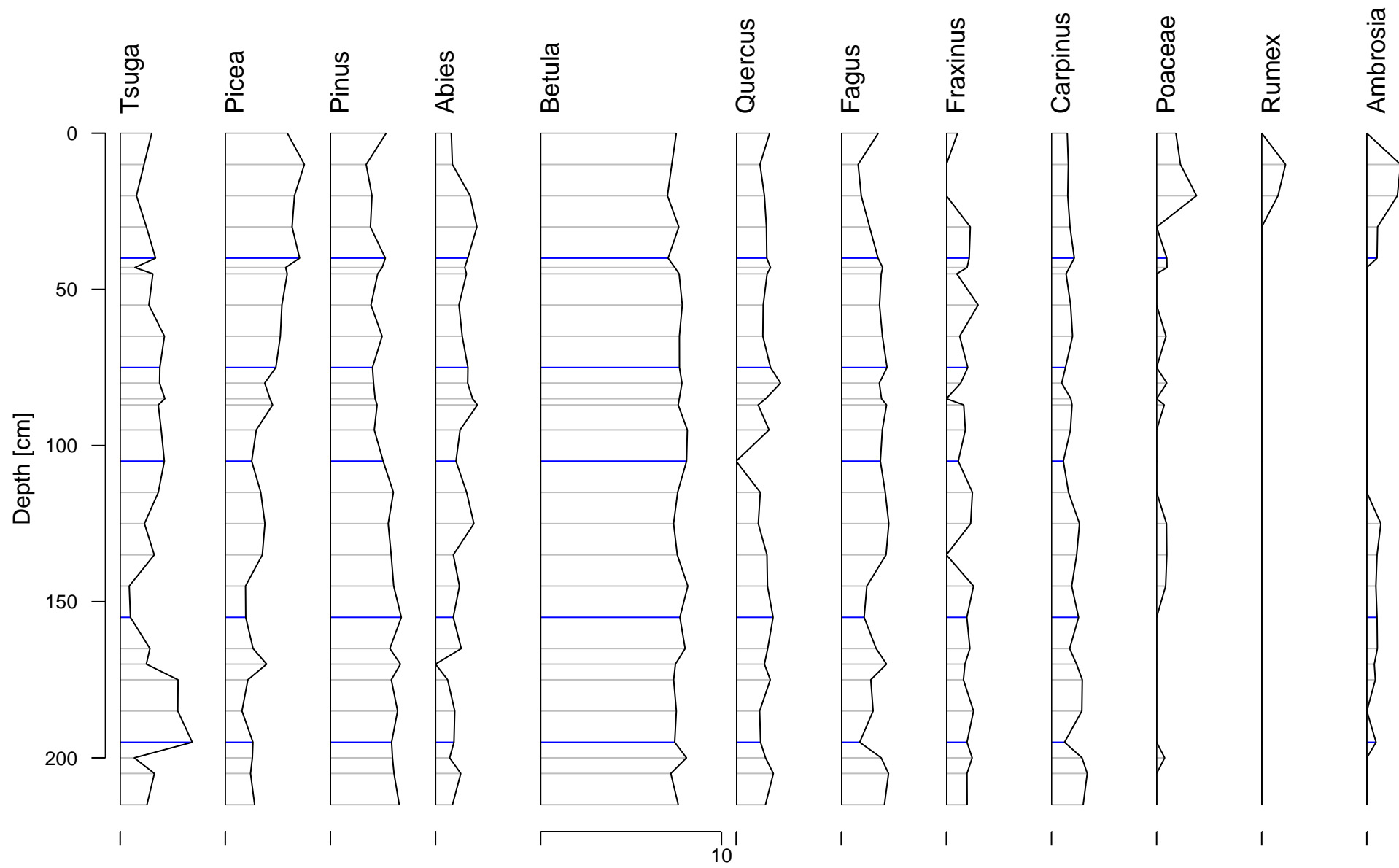


4 Big Pond    Coord: 78.55W 39.77N

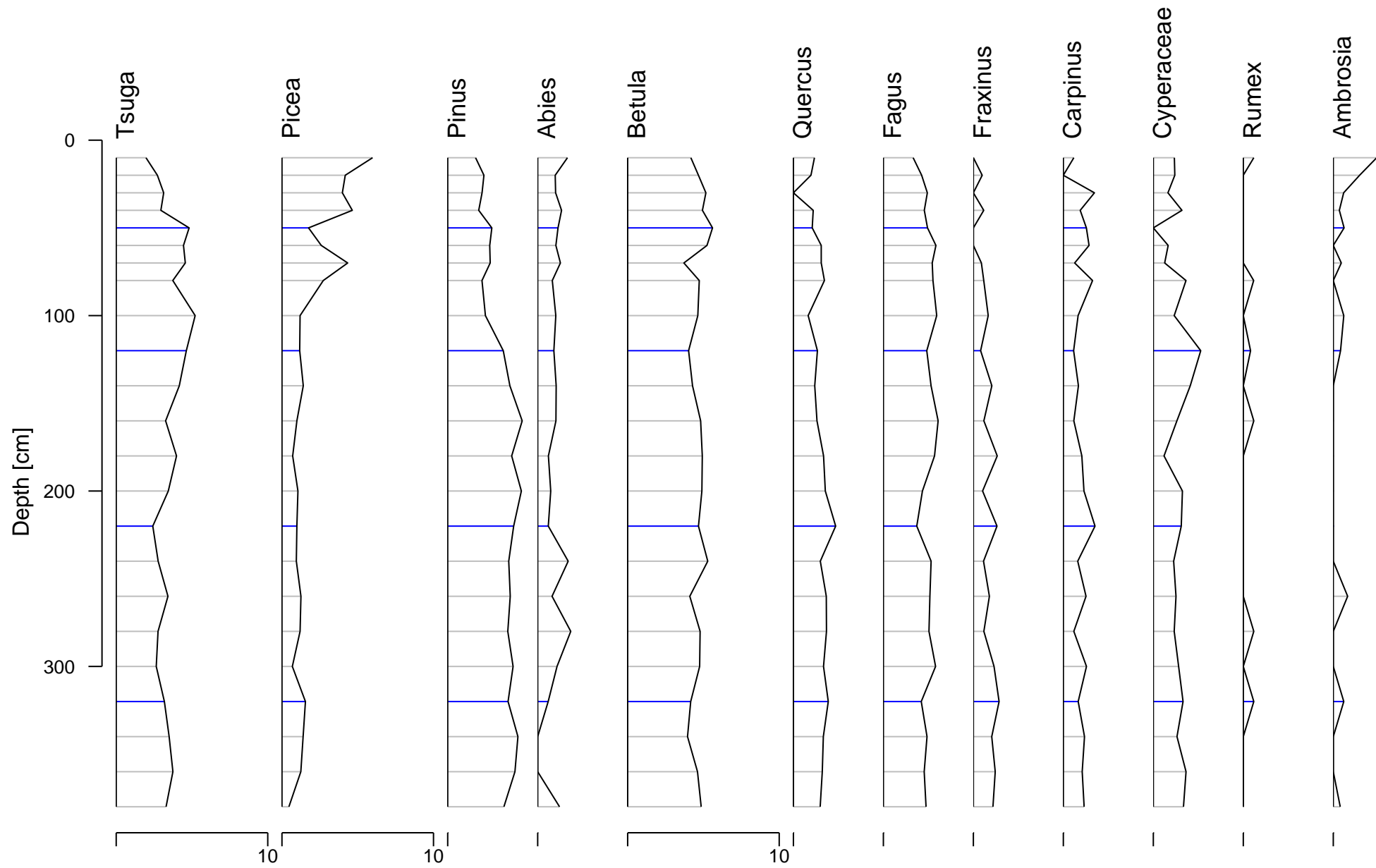


## 5 Boundary Pond

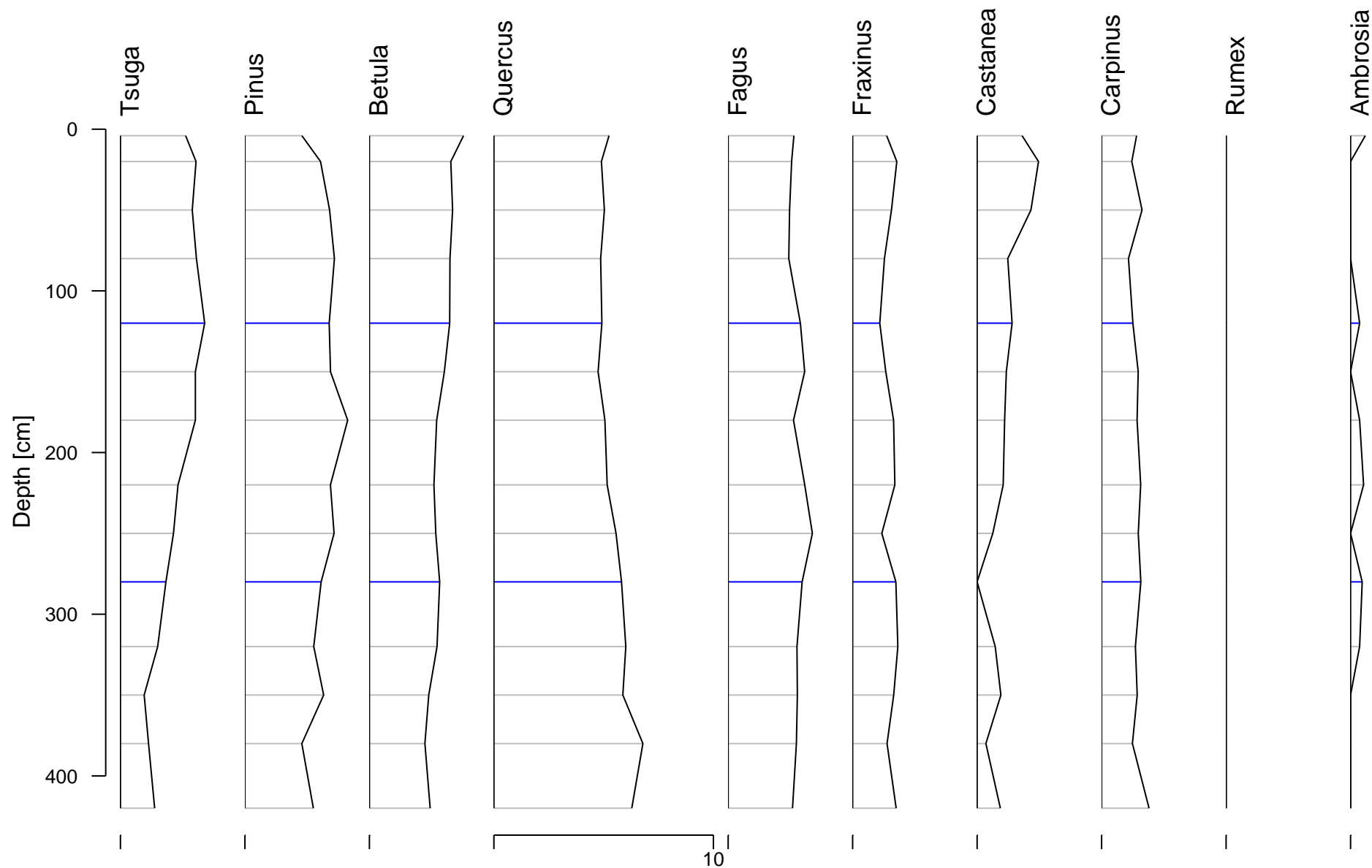
Coord: 70.67W 45.57N



6 Brandreth Bog    Coord: 74.68W 43.92N

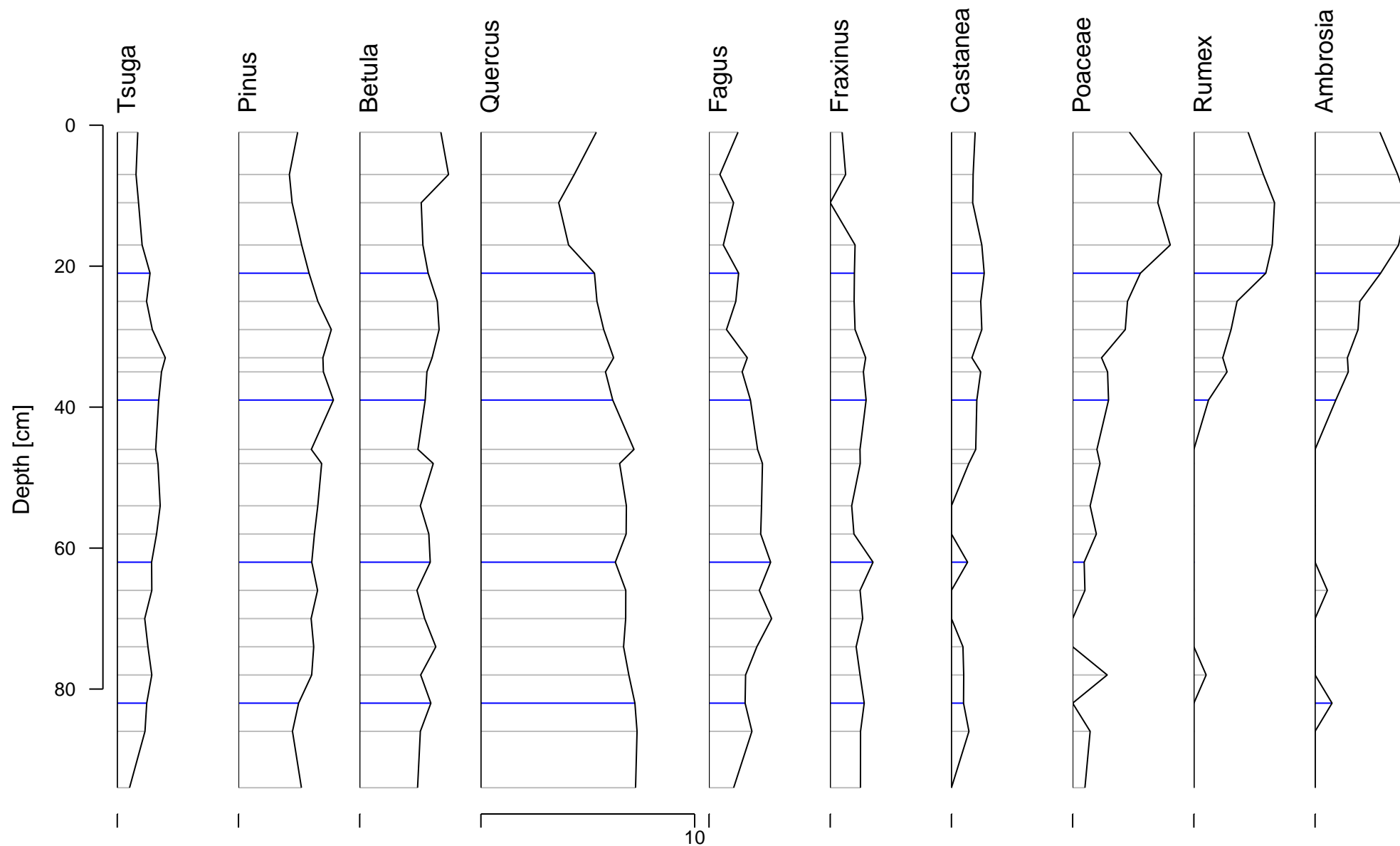


7 Burden Lake    Coord: 73.57W 42.6N

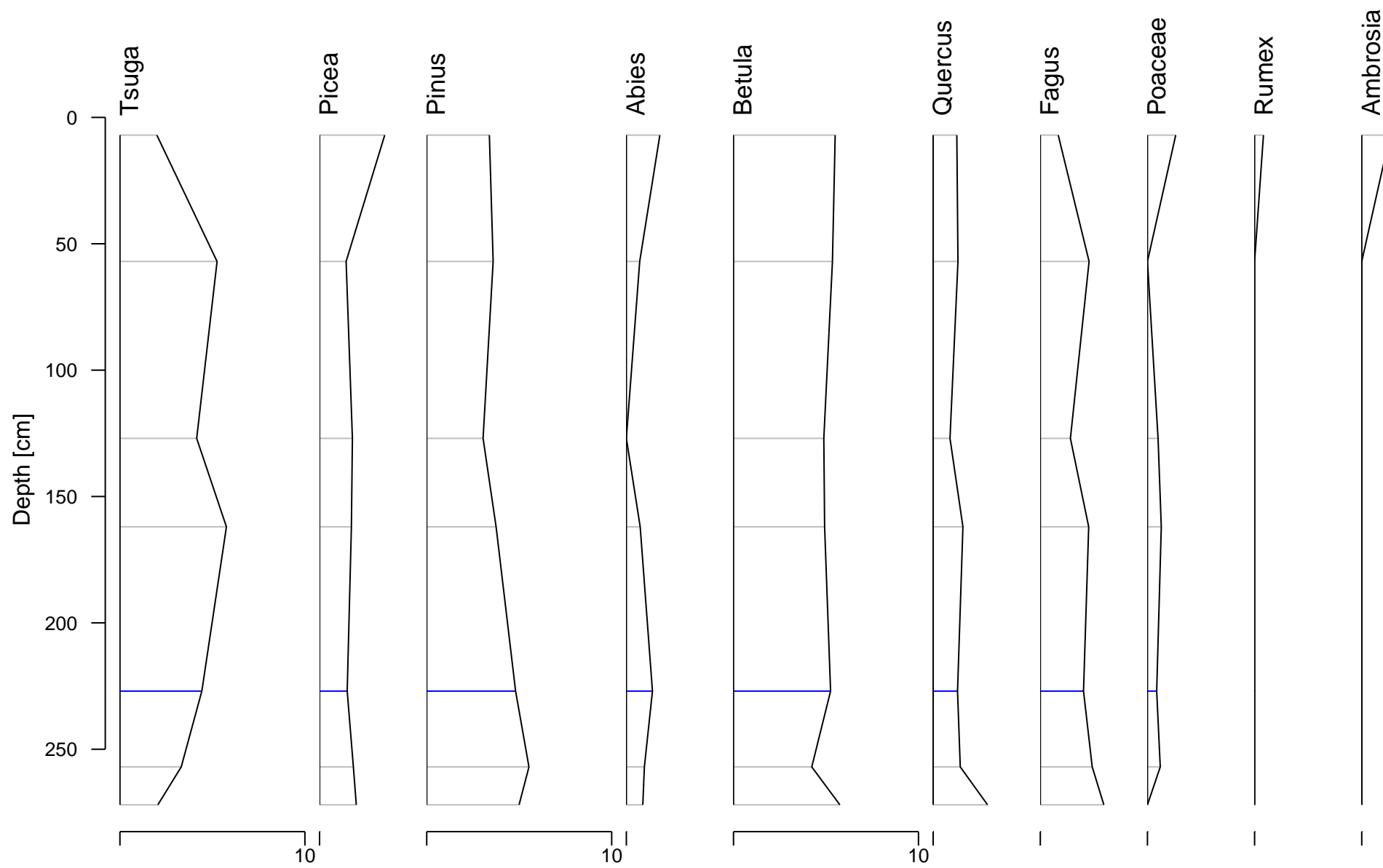


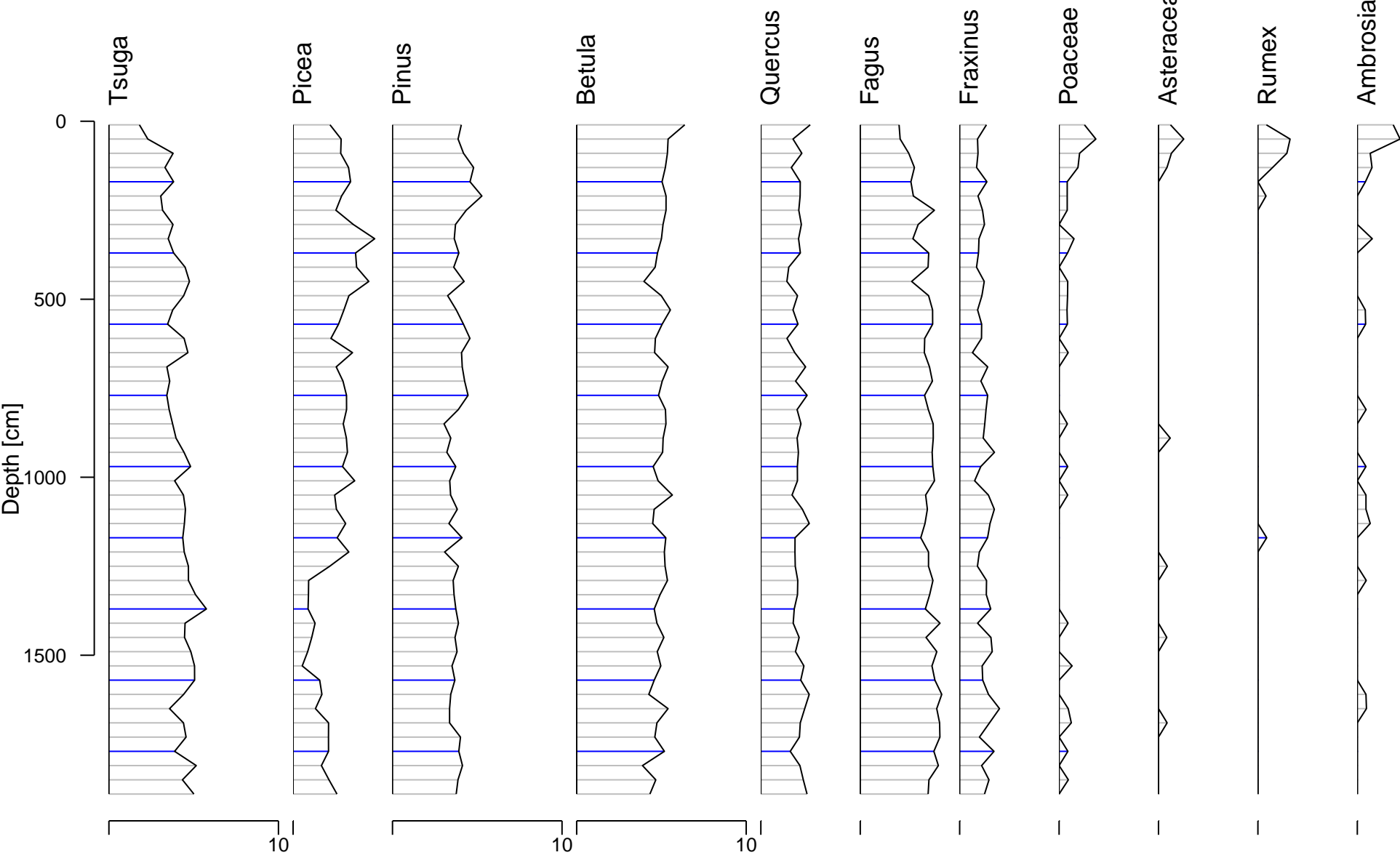


8 Carbuncle Pond    Coord: 71.78W 41.7N

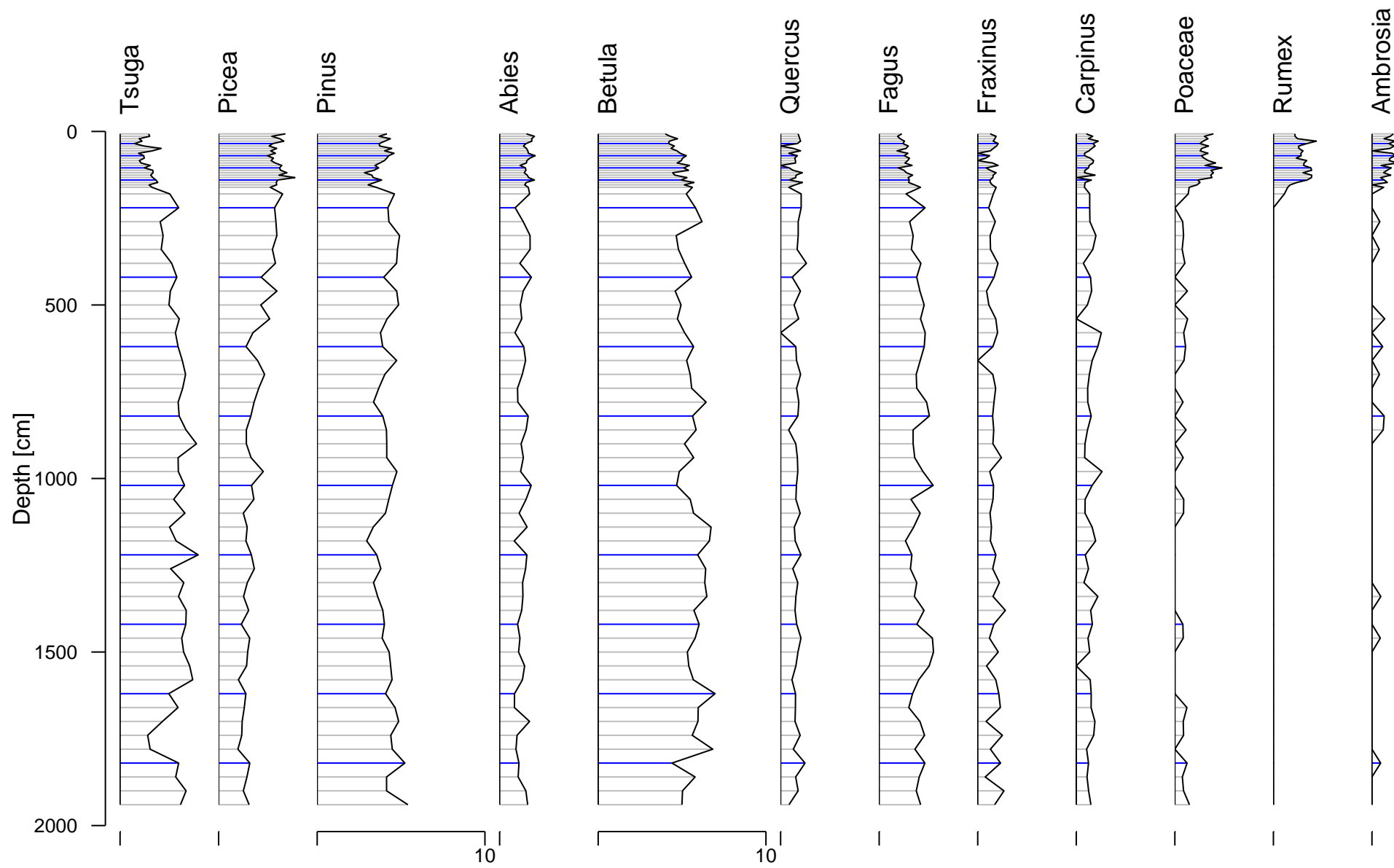



9 Caribou Bog    Coord: 68.77W 44.94N

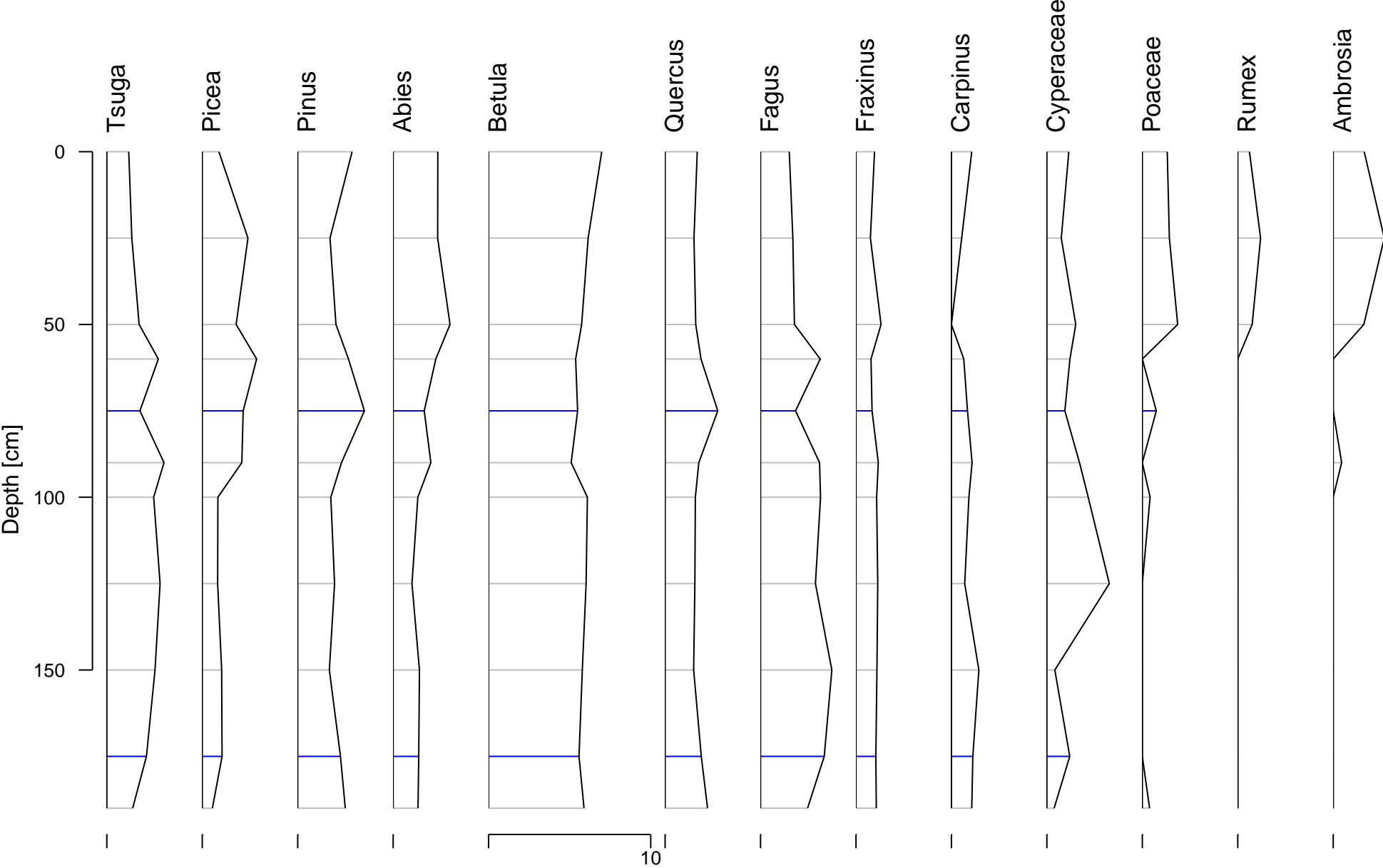




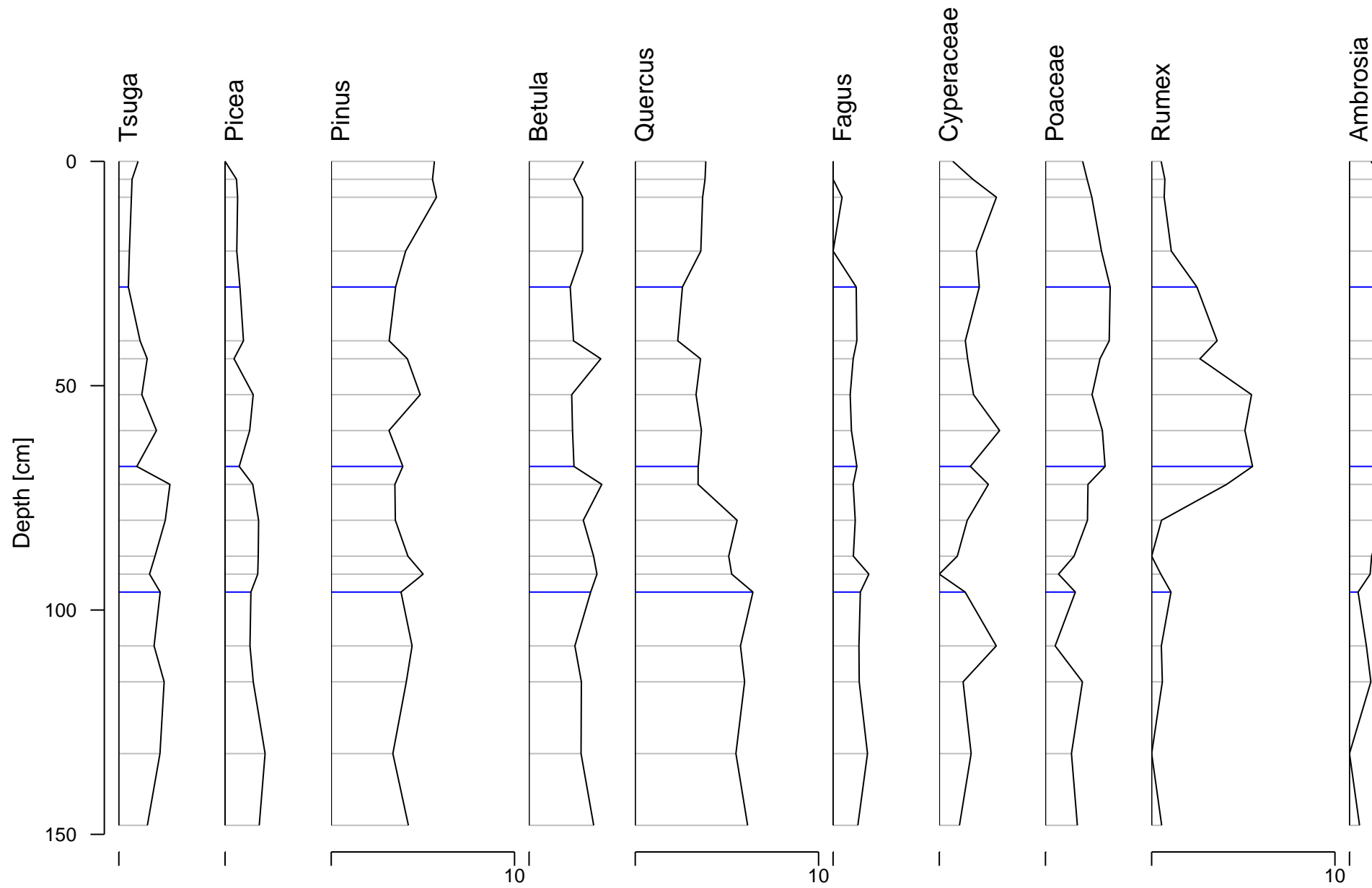
11 Conroy Lake    Coord: 67.88W 46.28N

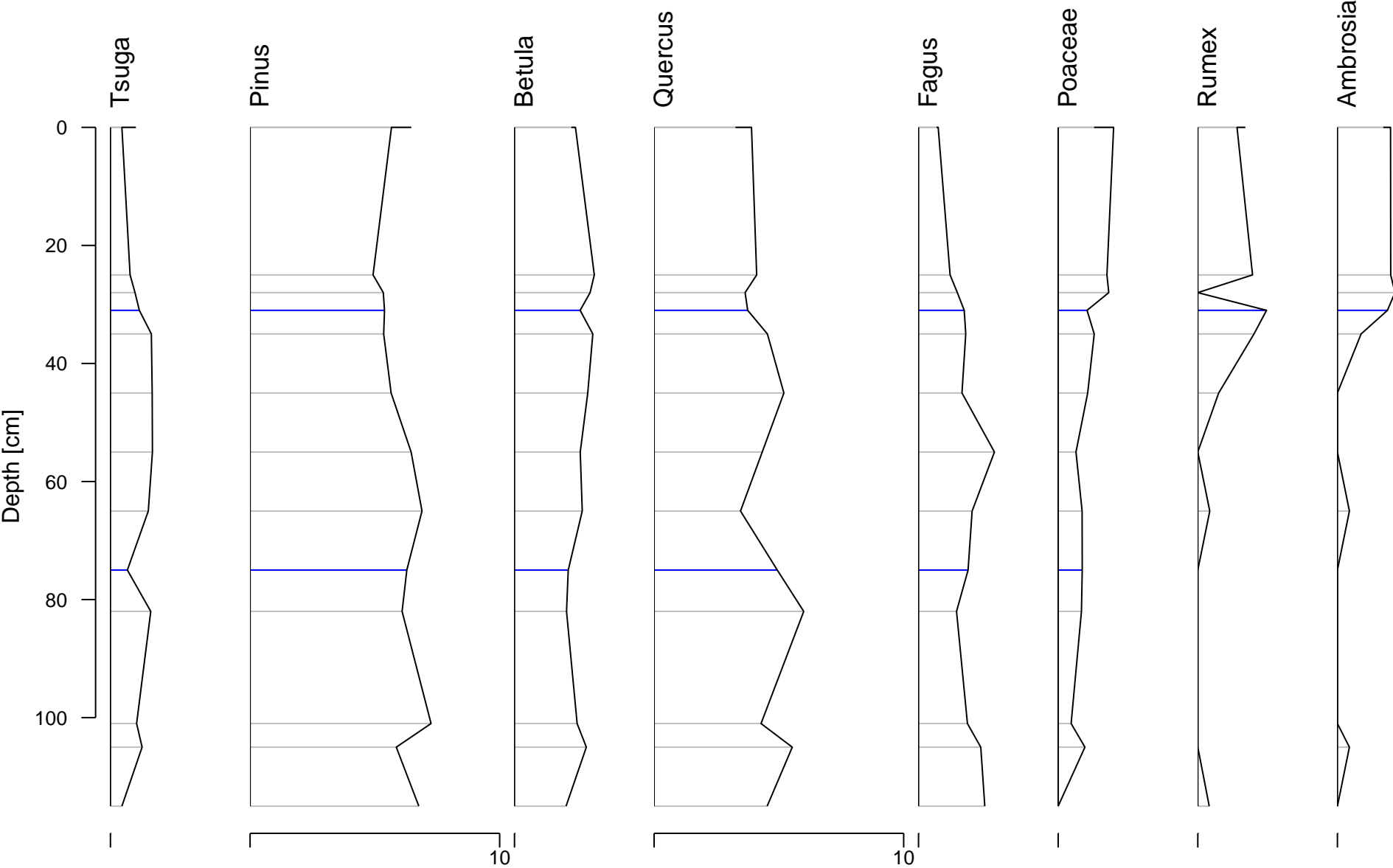







14 Donut Pond Bog      Coord: 70.06W 41.27N



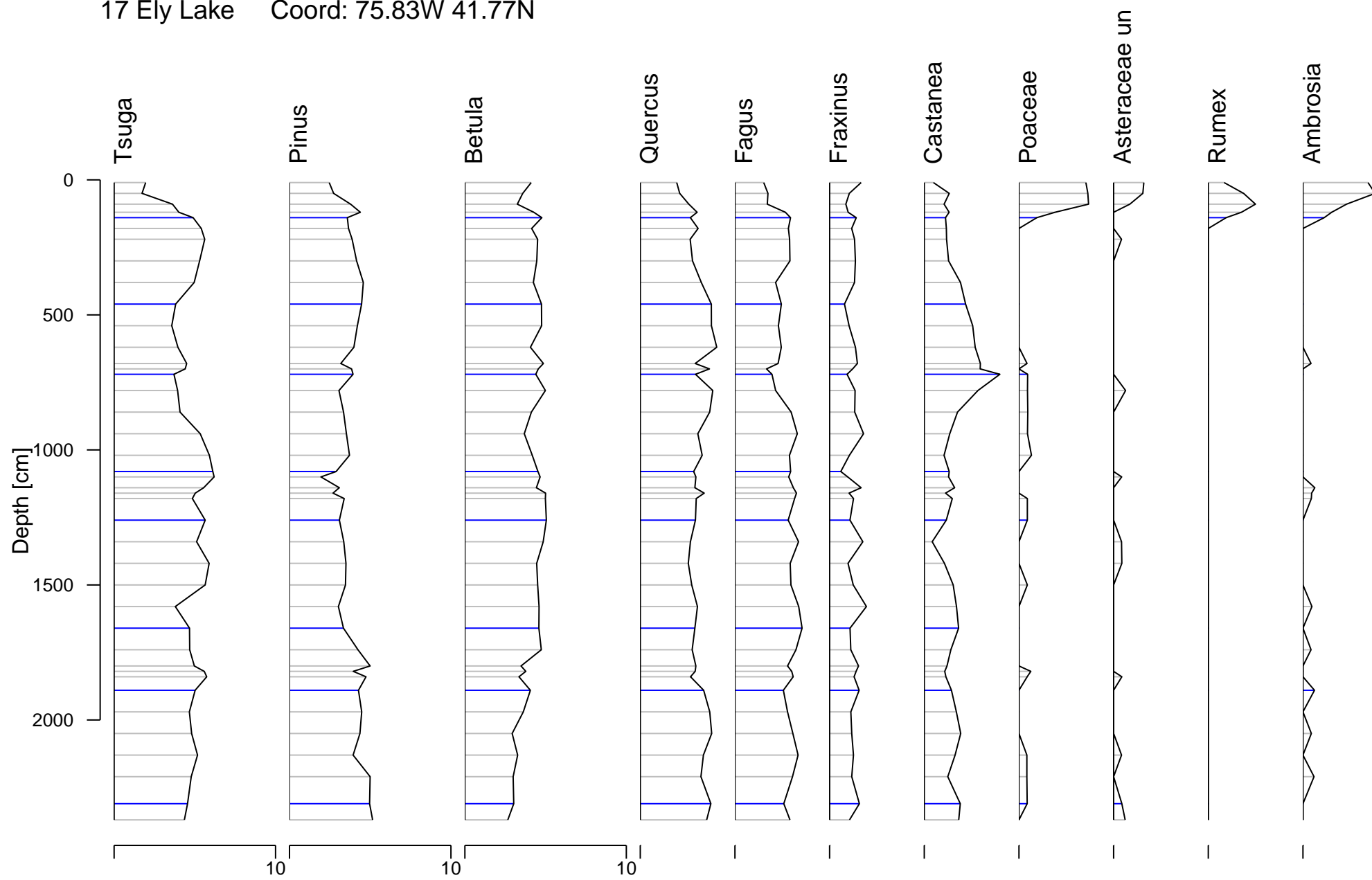


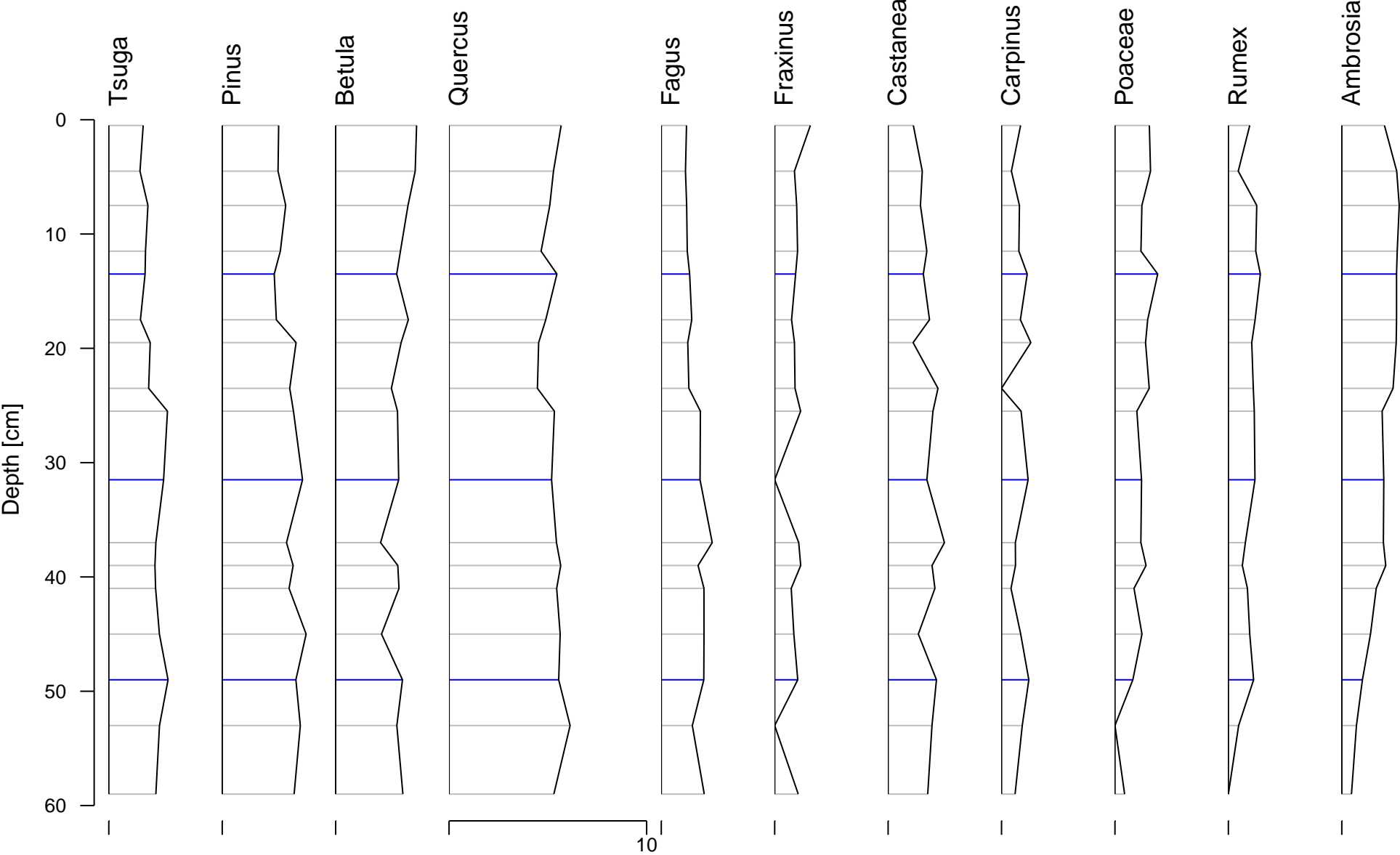


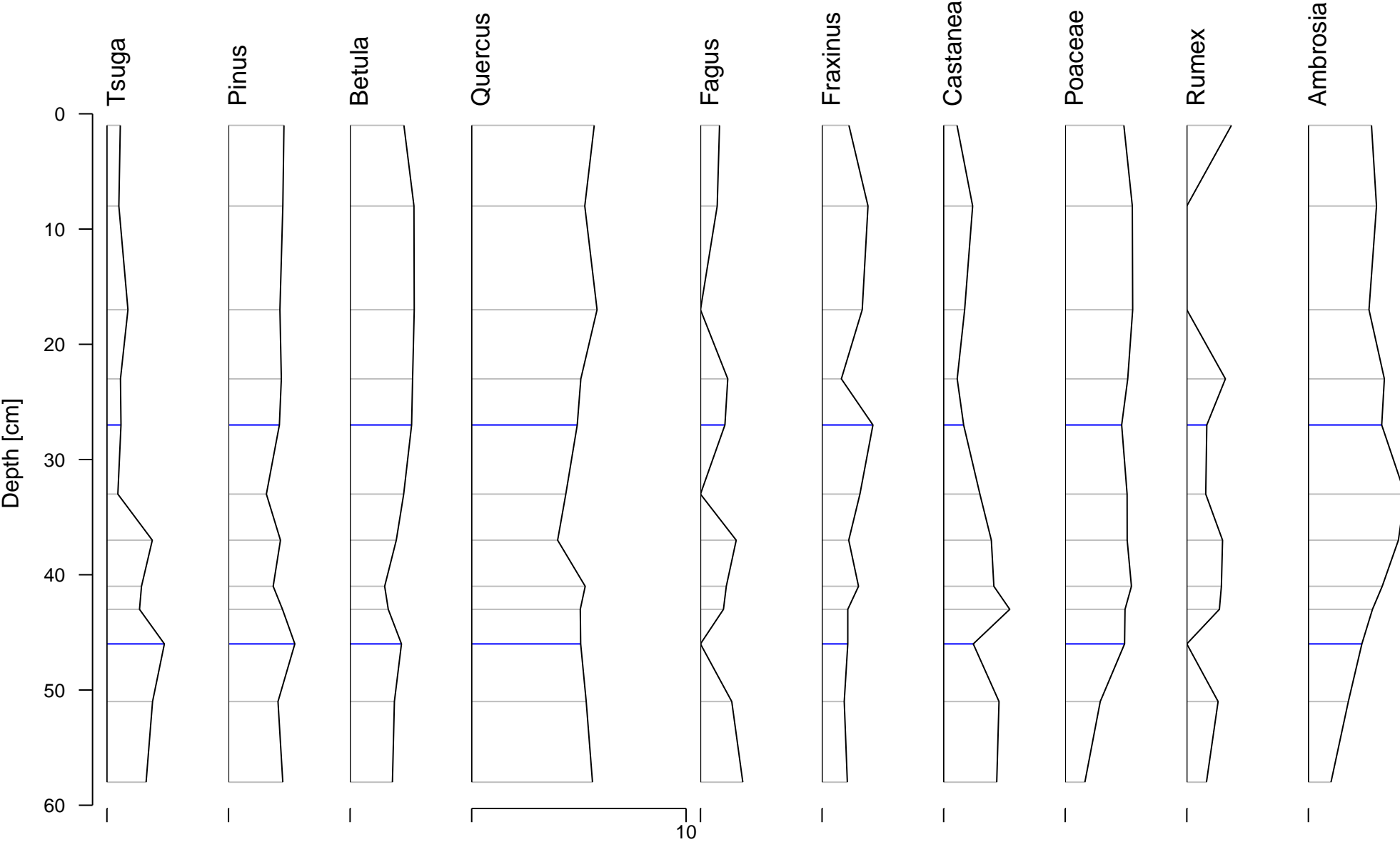
16 Eagle Lake Bog      Coord: 71.67W 44.17N



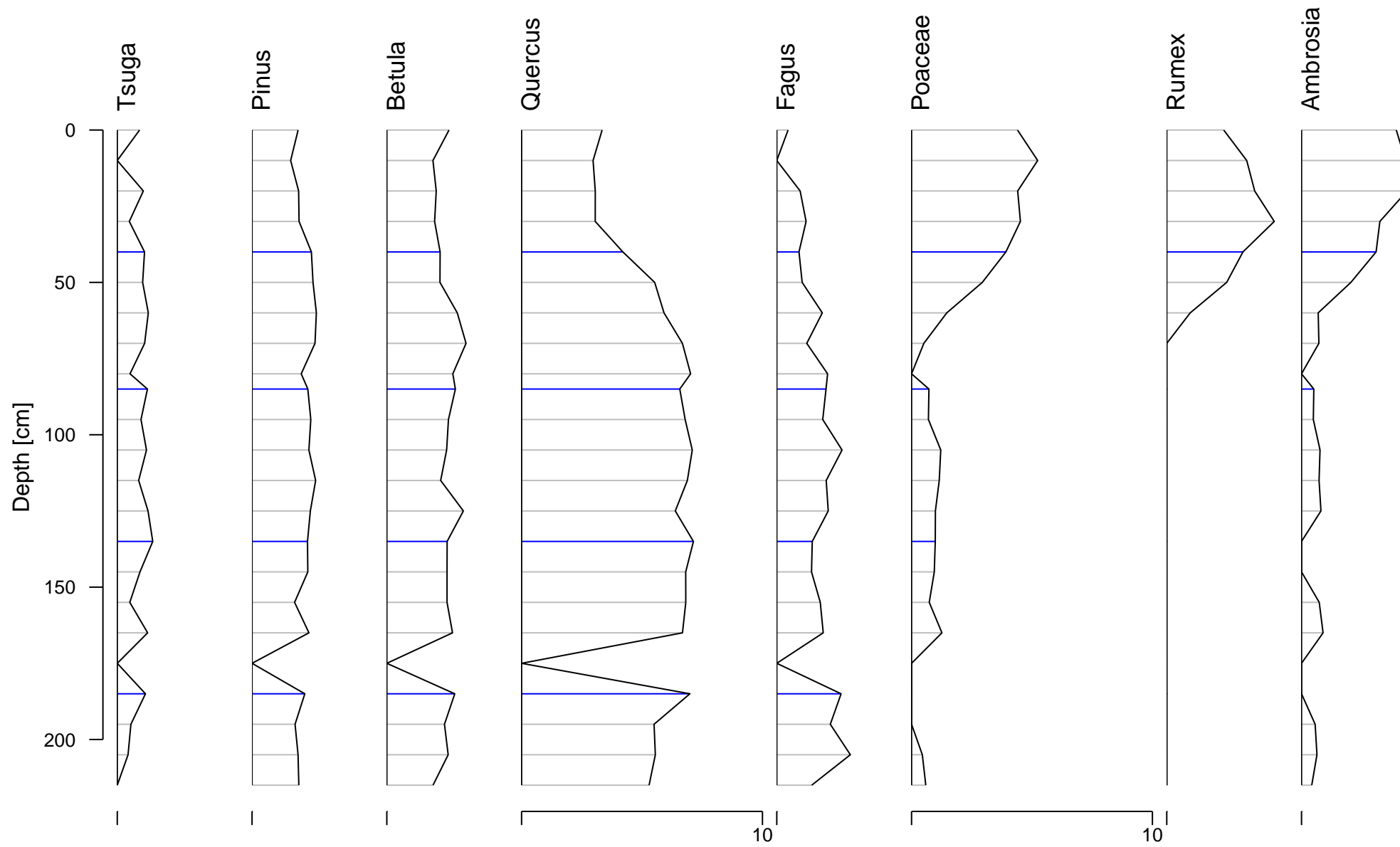
17 Ely Lake    Coord: 75.83W 41.77N



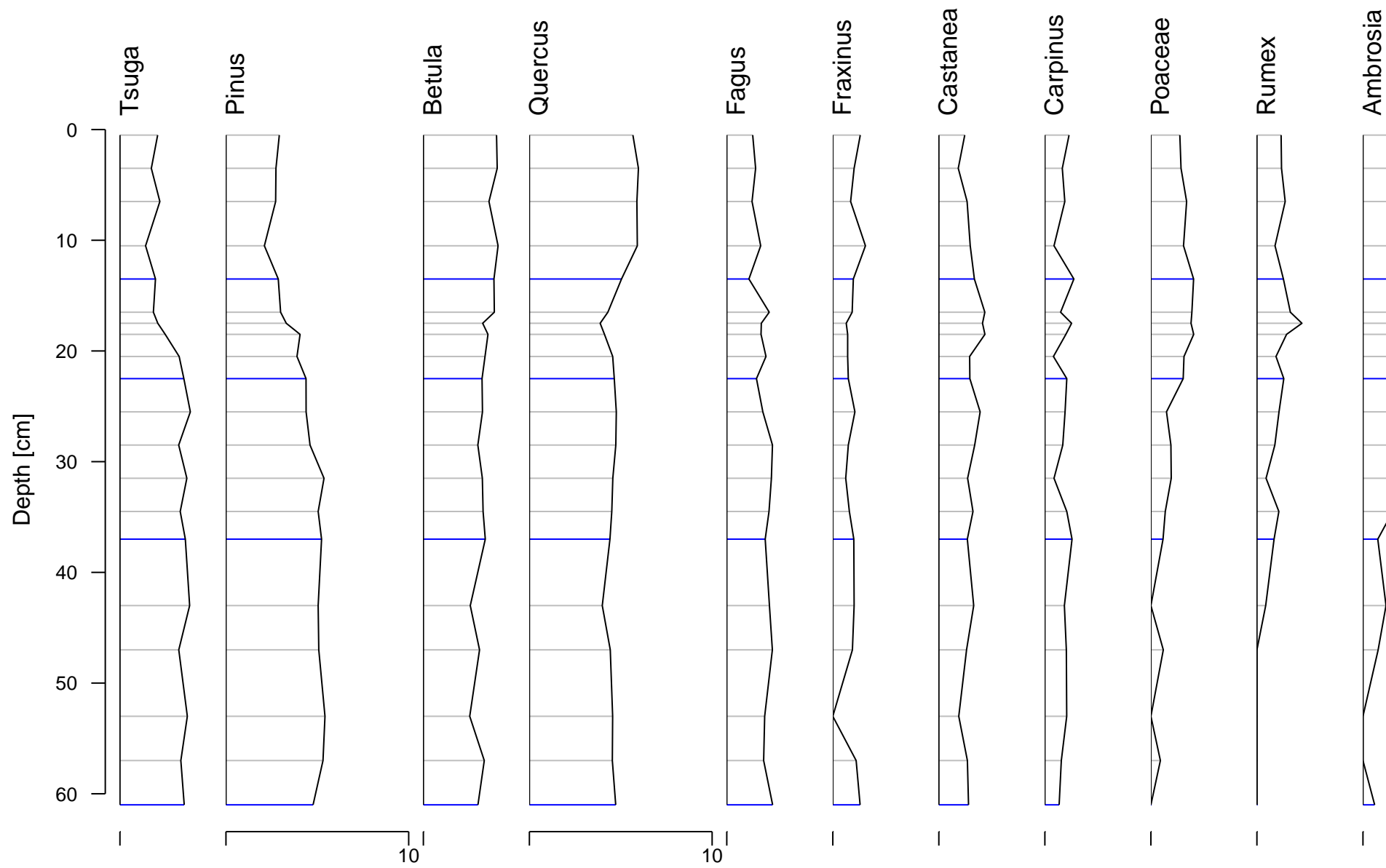




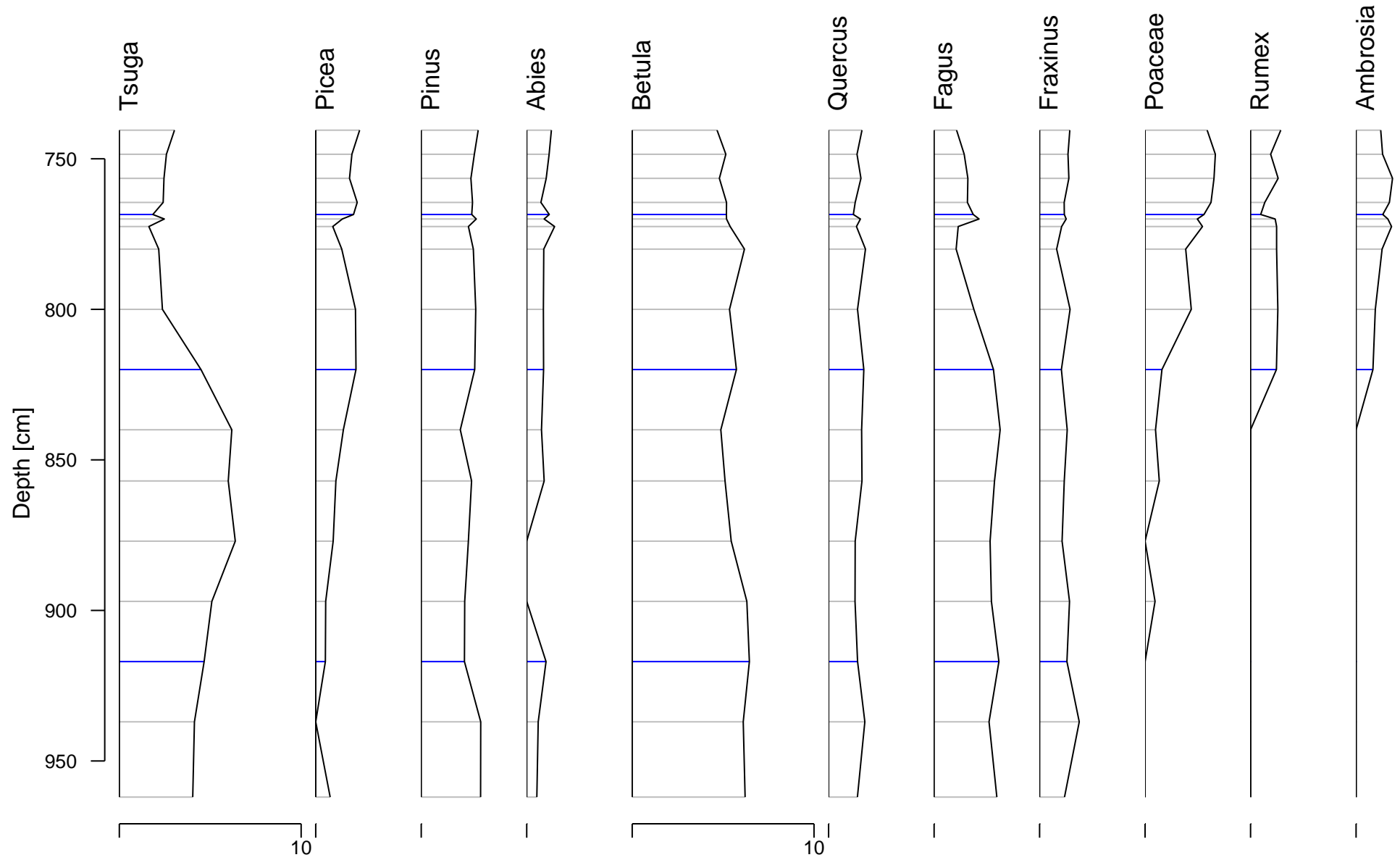
20 Fresh Pond    Coord: 71.58W 41.16N



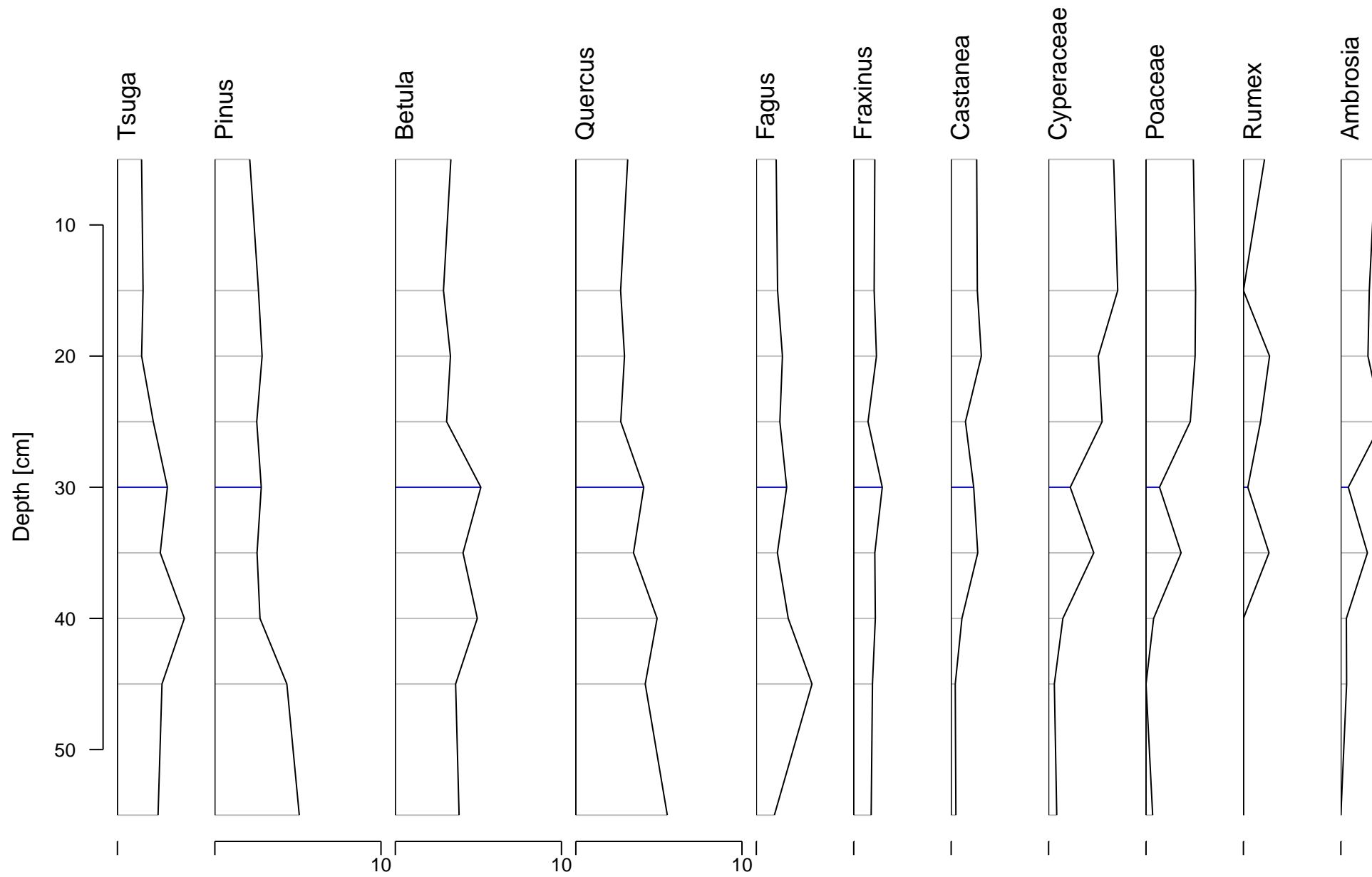
21 Giles Lake    Coord: 75.09W 41.38N



22 Gould Pond    Coord: 69.32W 44.98N

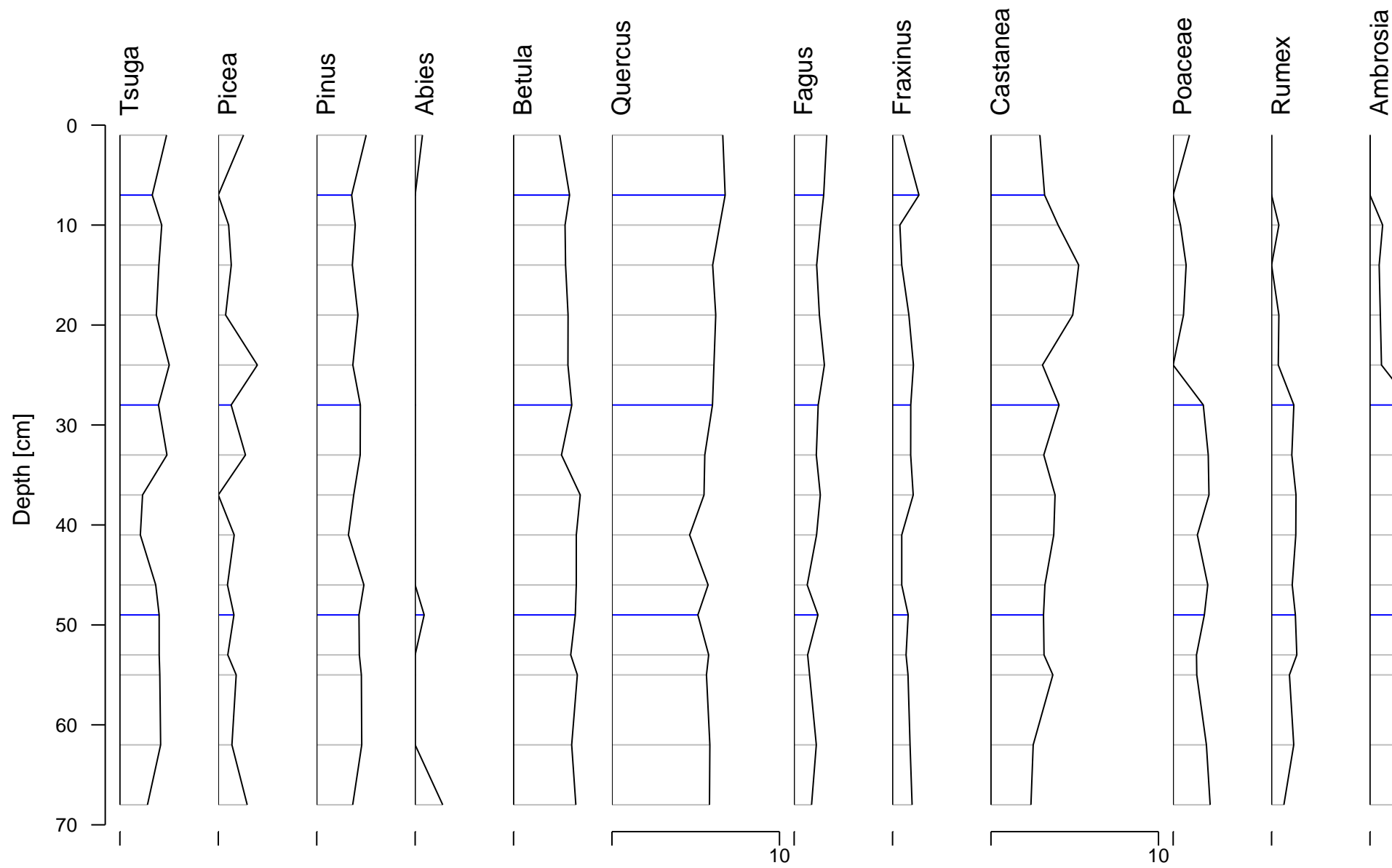


23 Gould's Bog    Coord: 72.18W 42.53N






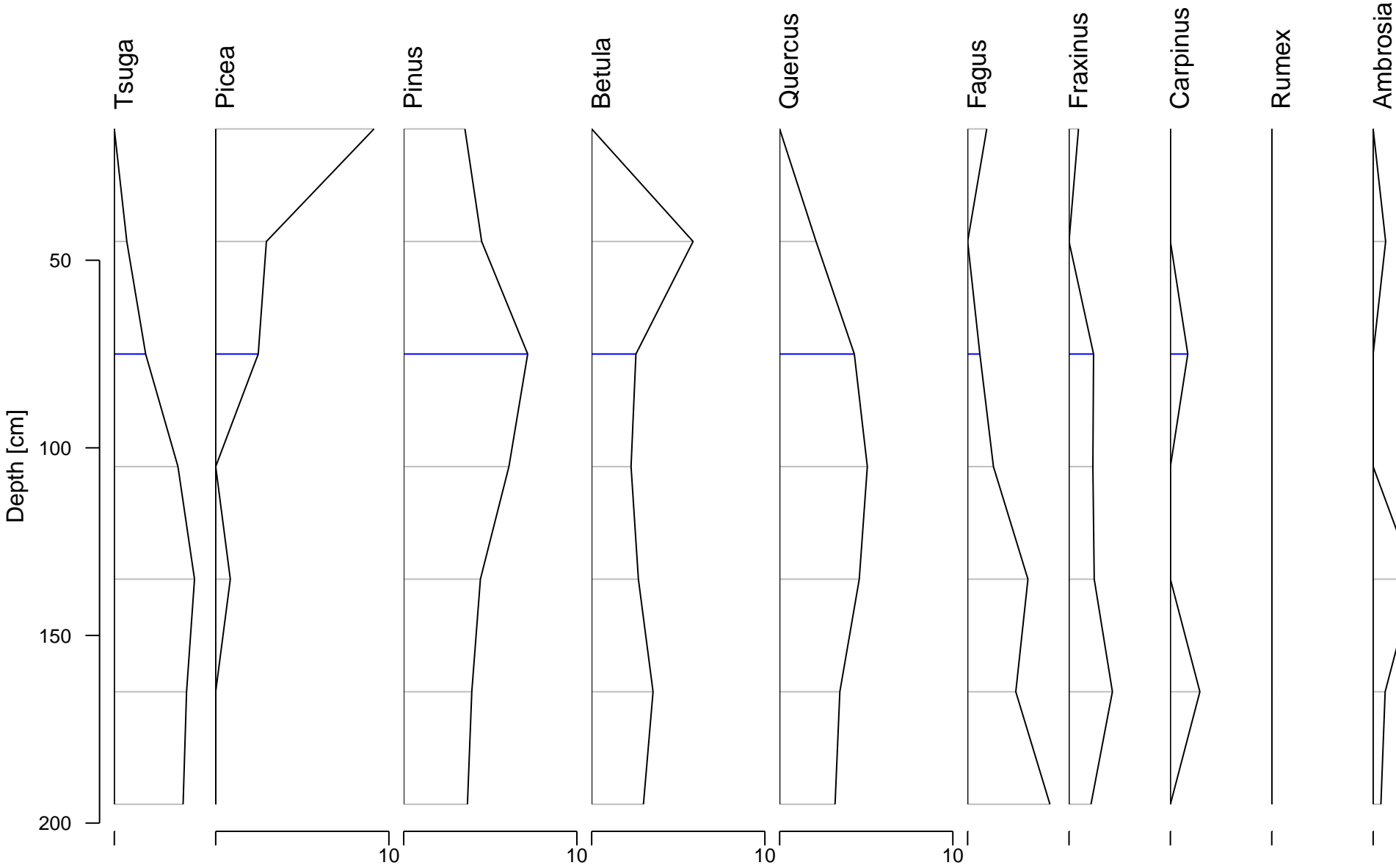
24 Green Pond    Coord: 74.5W 41.01N




25 Greenwater Pond    Coord: 73.32W 42.28N



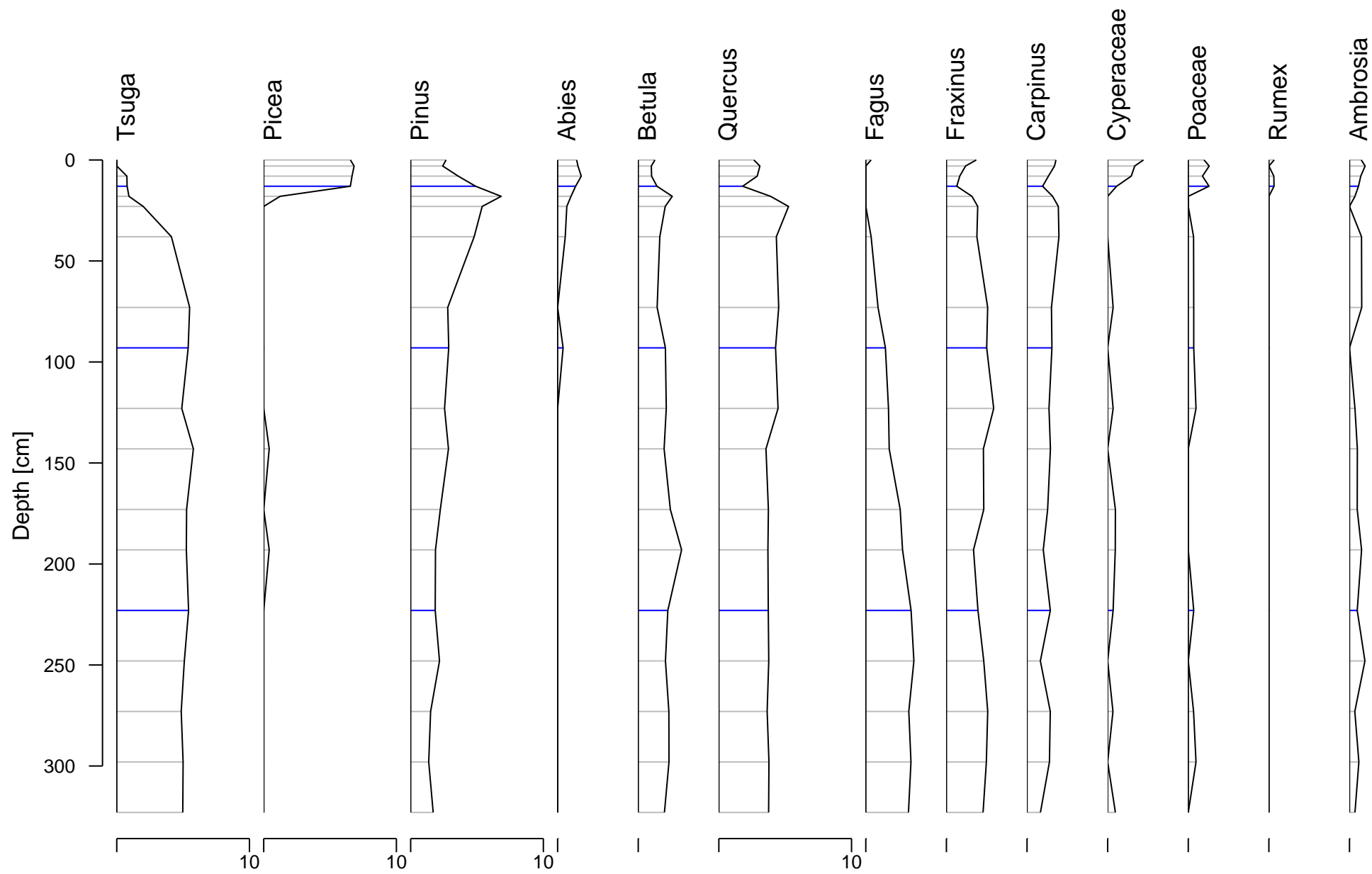
26 Hawley Bog Pond-1      Coord: 72.88W 42.57N




27 Helmetta Bog    Coord: 74.43W 40.38N



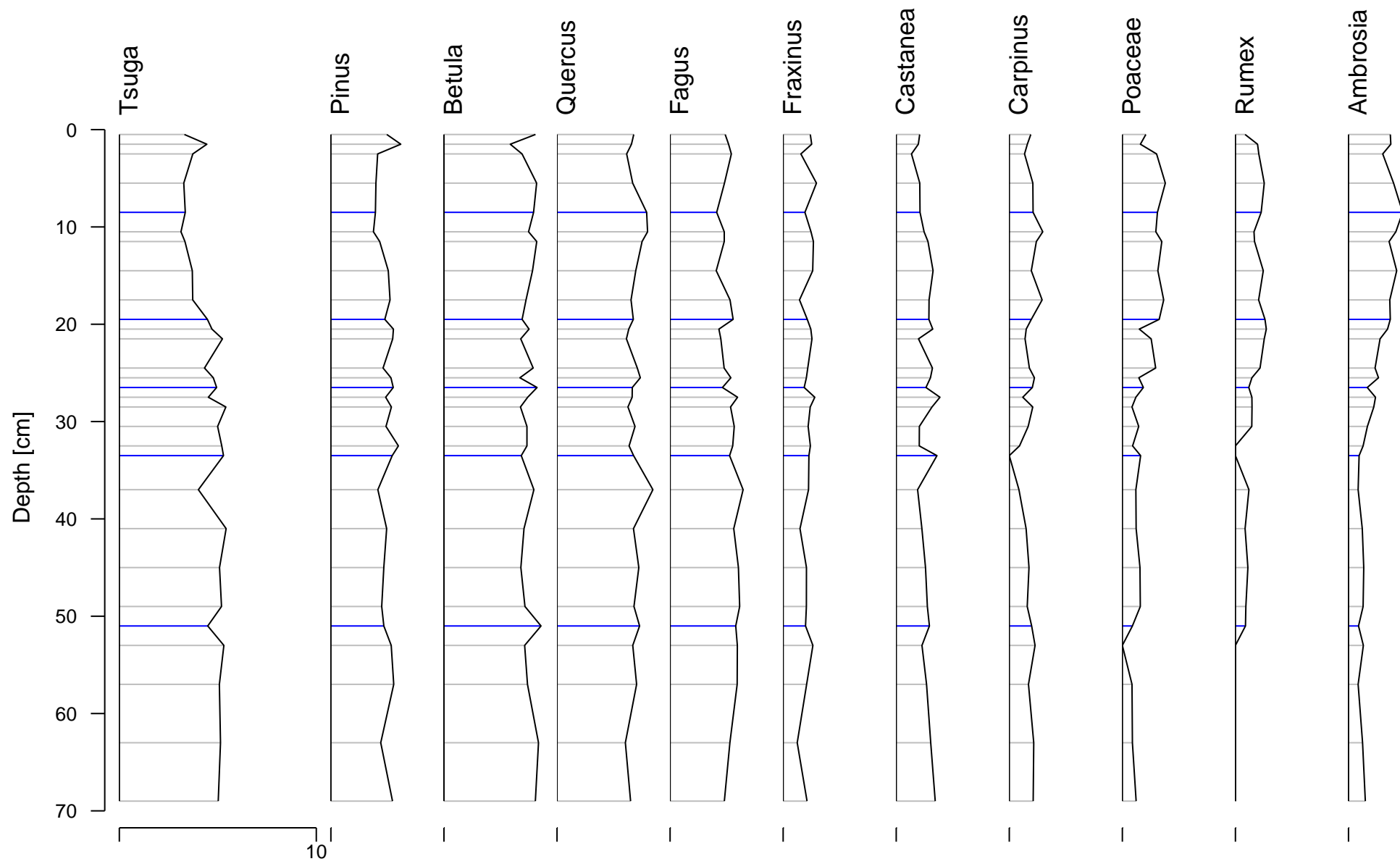
28 Houghton Bog    Coord: 78.67W 42.54N




29 Kinsman Pond    Coord: 71.73W 44.13N



30 Lake Lacawac    Coord: 75.29W 41.38N




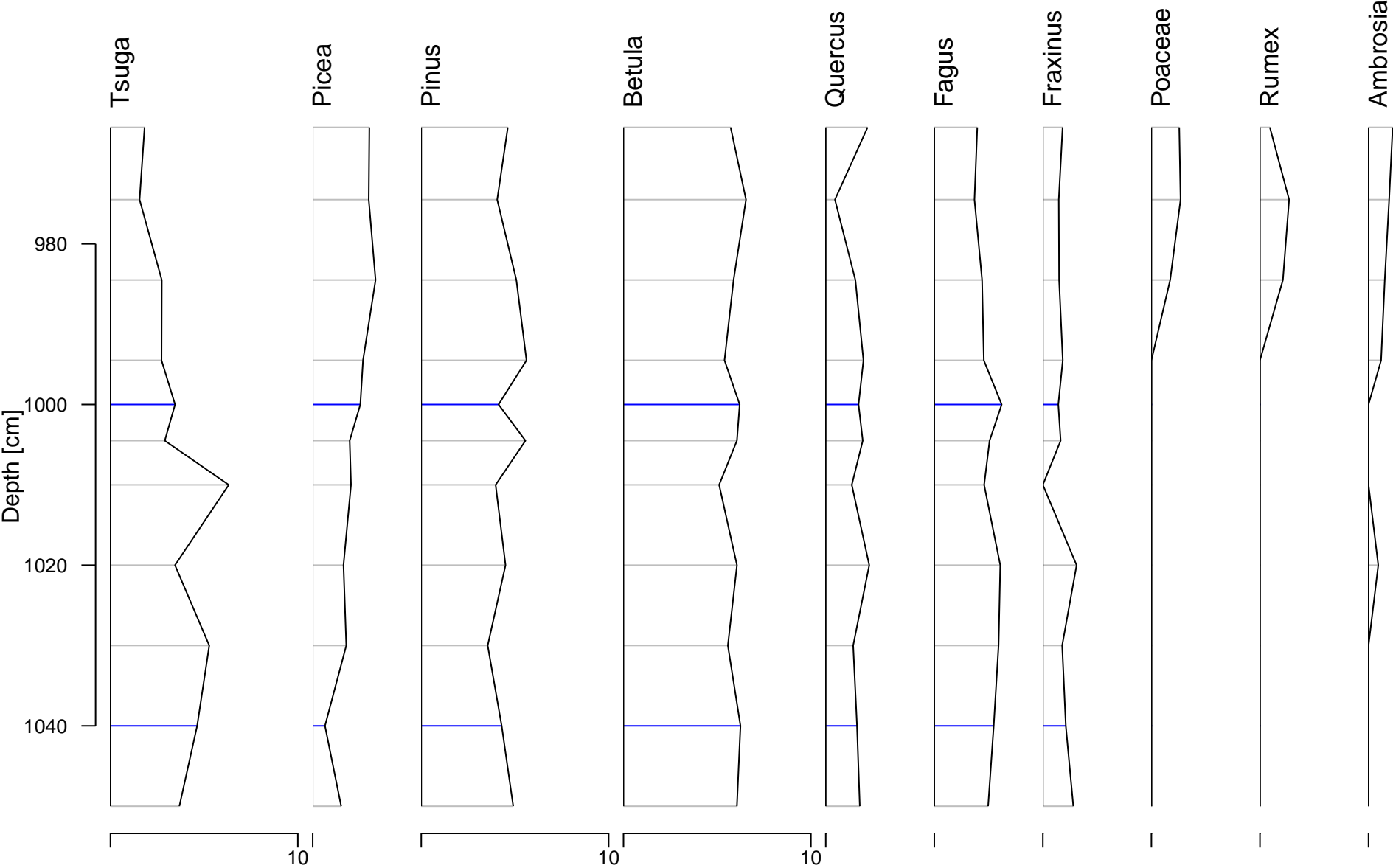
31 Lonesome Lake    Coord: 71.7W 44.14N



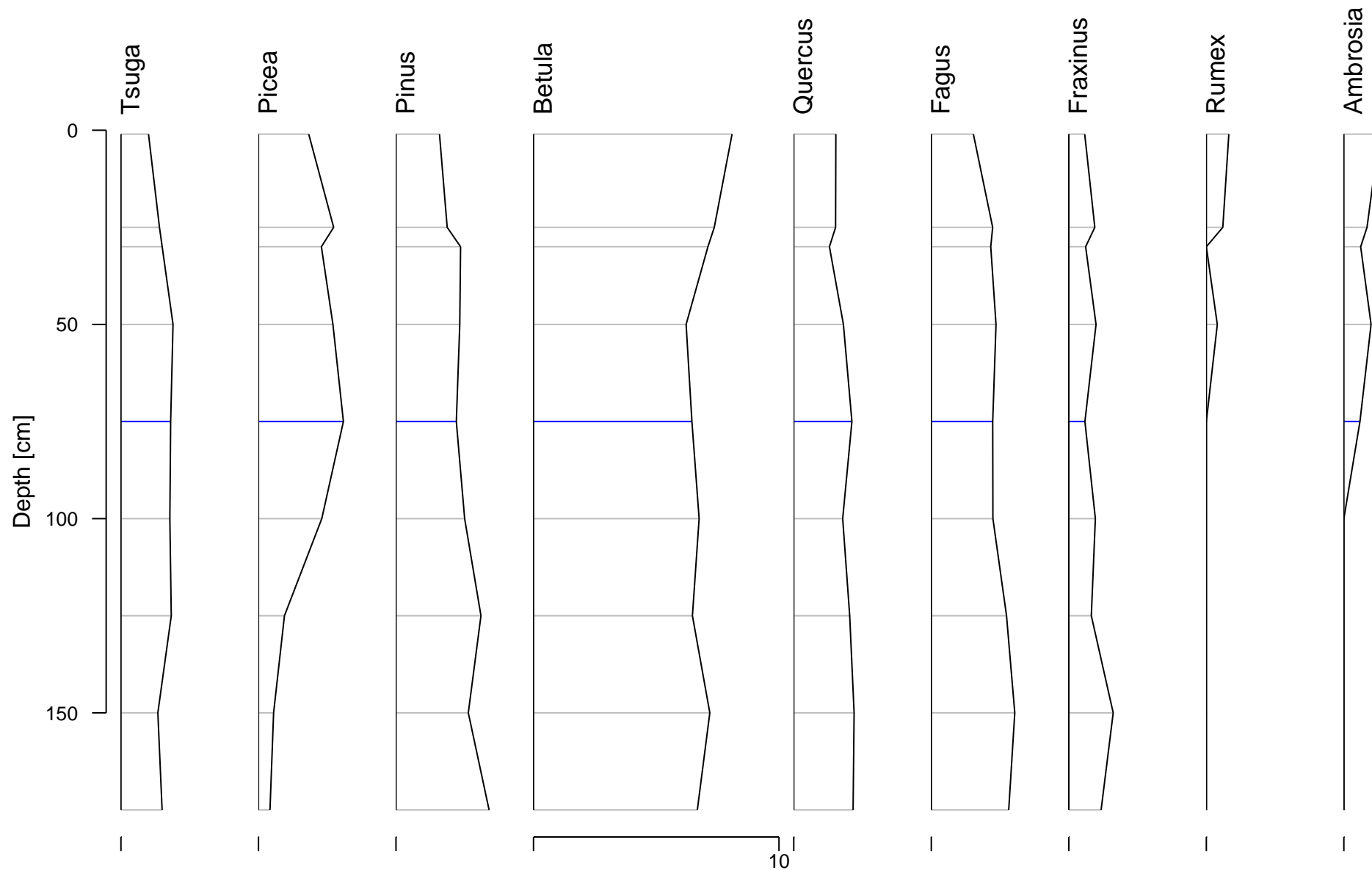


32 Longswamp    Coord: 75.67W 40.48N

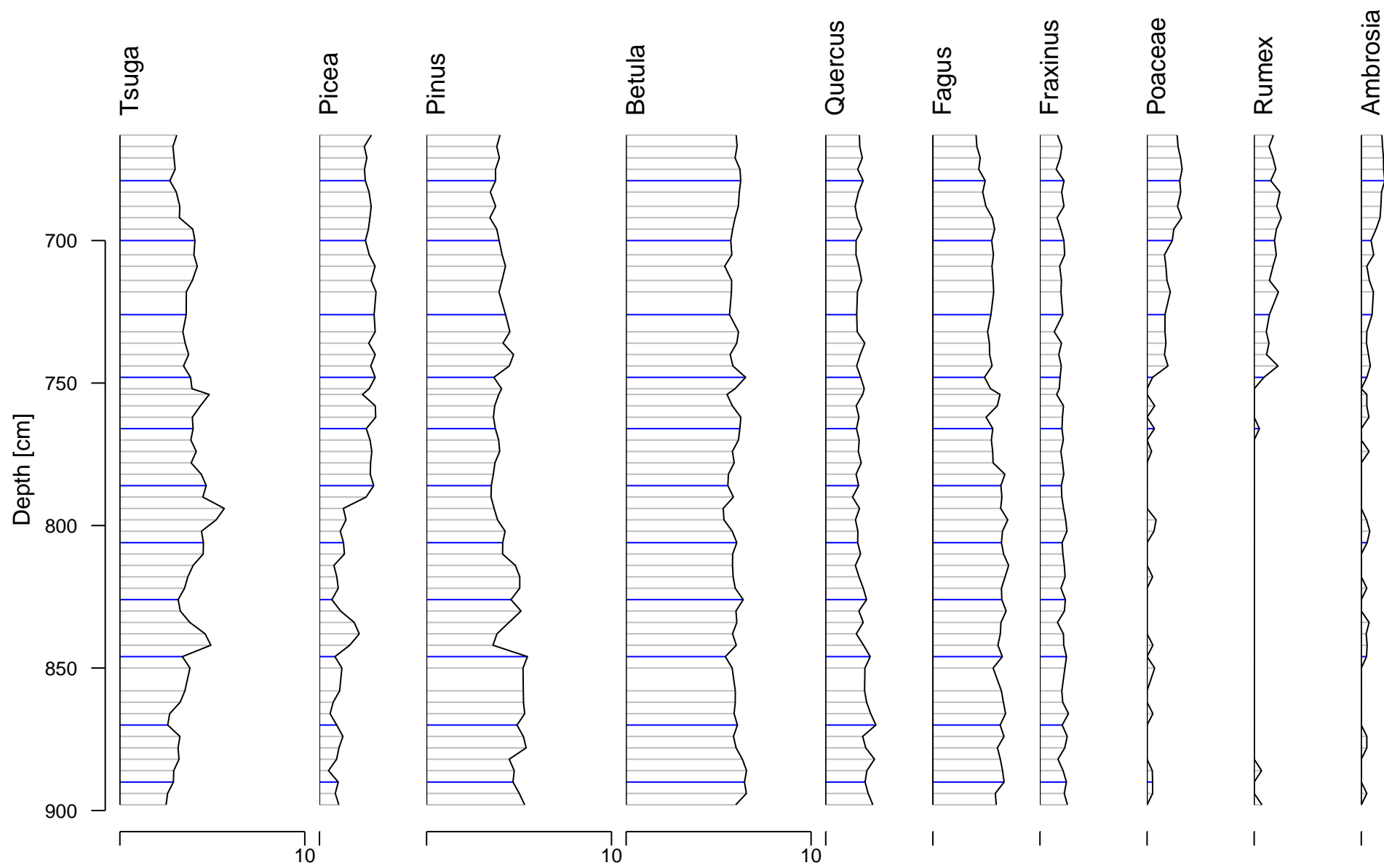




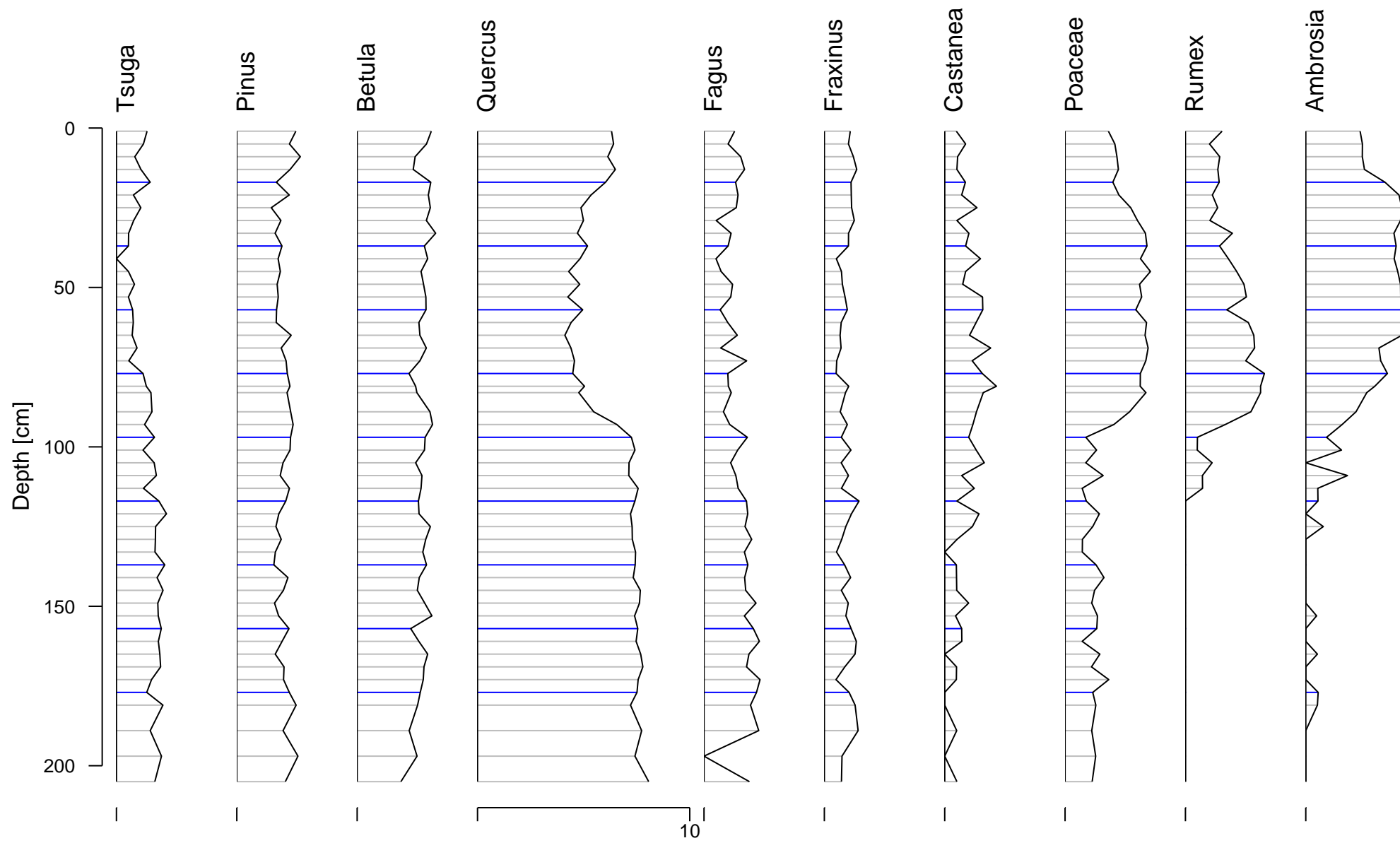
34 Lost Pond      Coord: 71.25W 44.25N



35 Mansell Pond    Coord: 68.73W 45.04N




36 Mashapaug Pond    Coord: 71.43W 41.78N



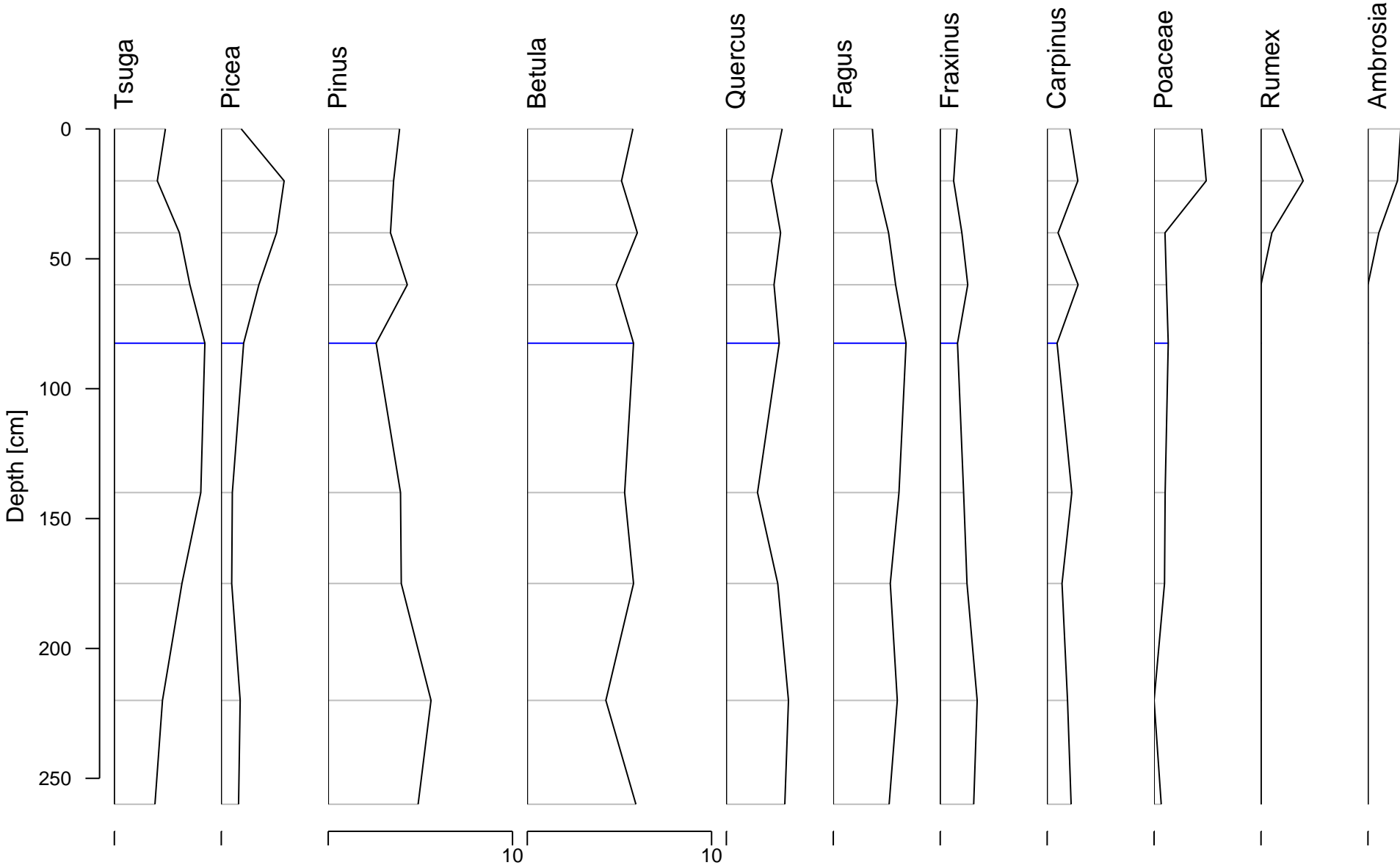
37 Monhegan Island Meadow

Coord: 69.3W 43.77N

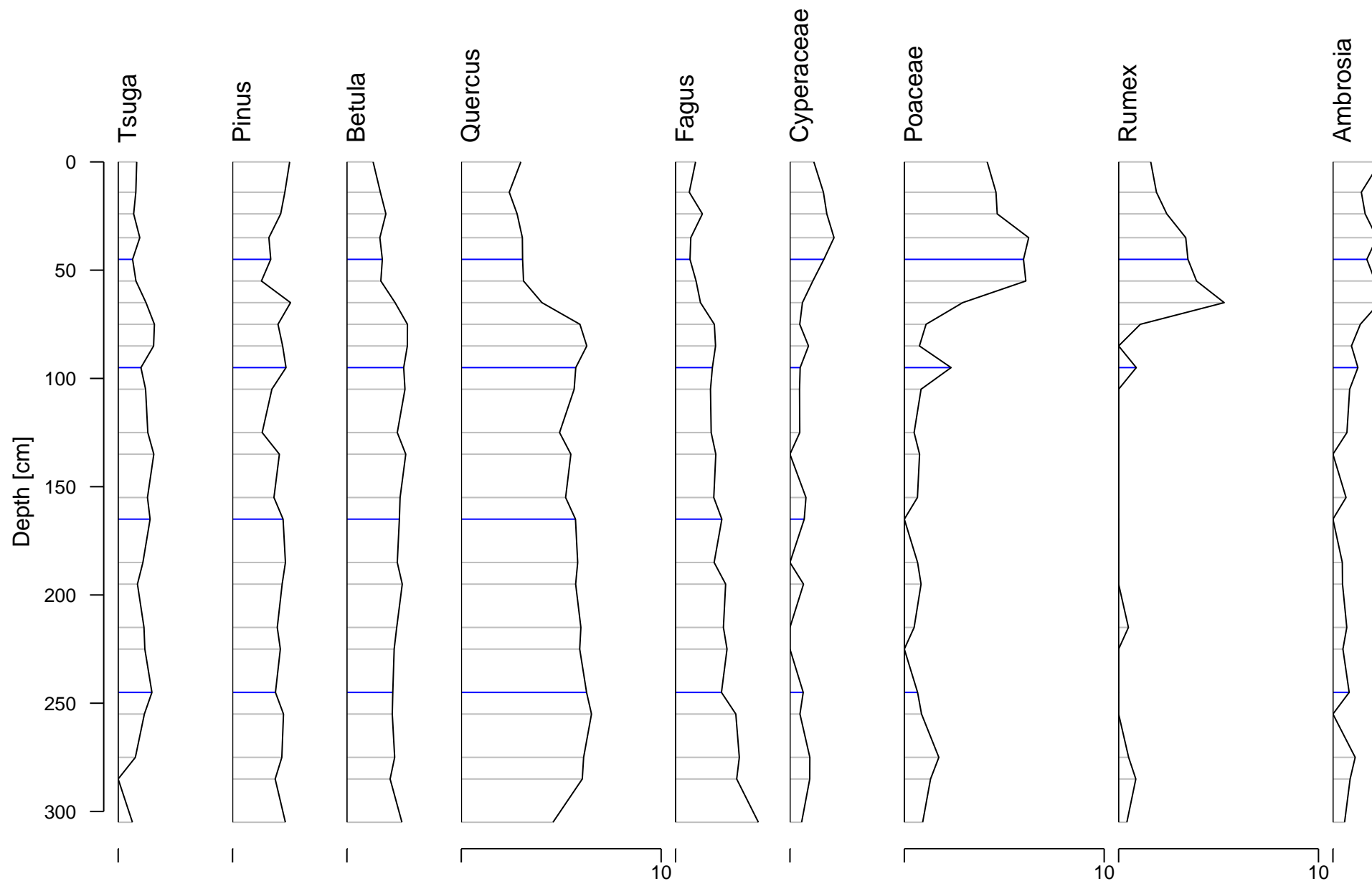


## 38 Moulton Pond

Coord: 68.64W 44.63N

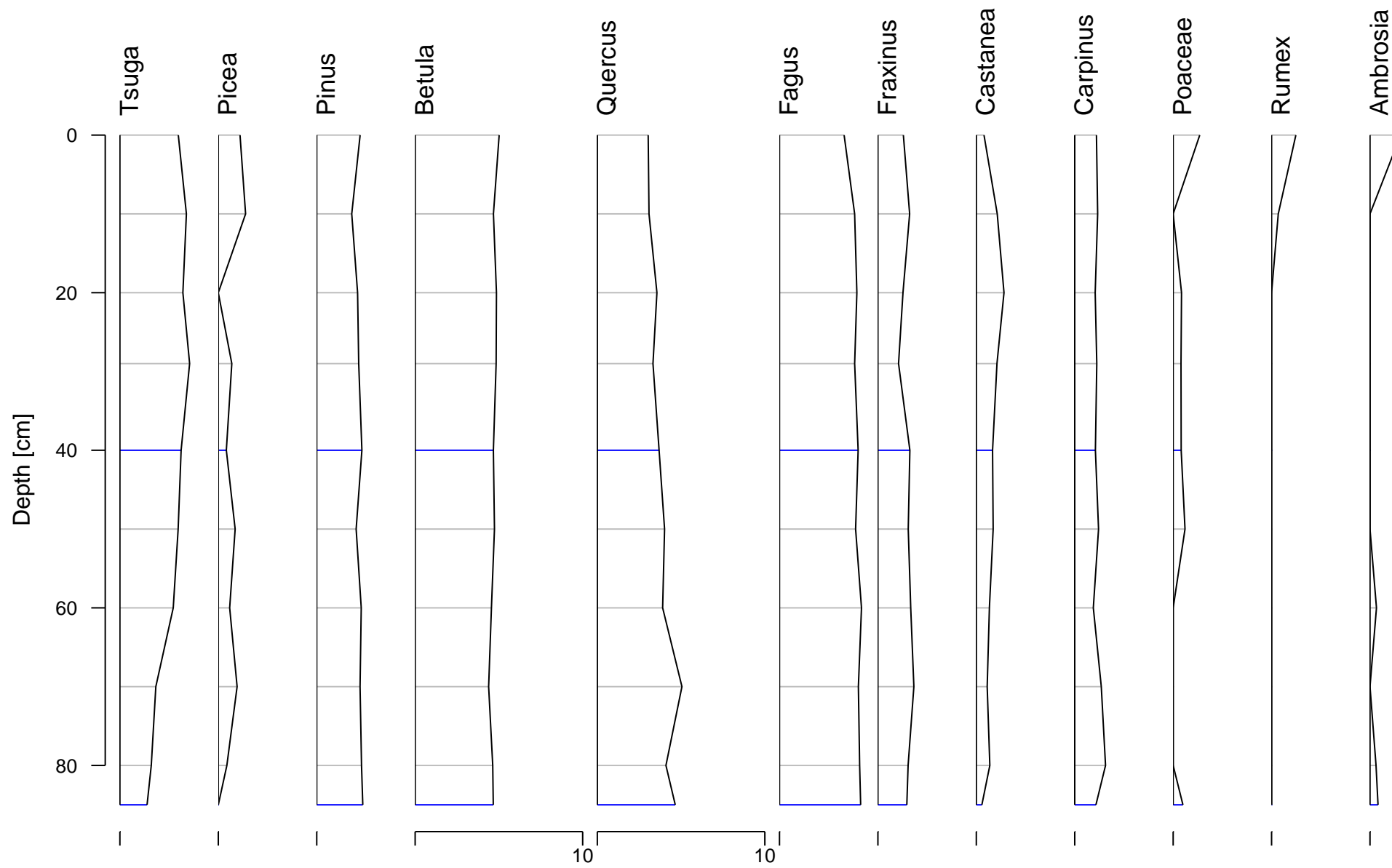


39 No Bottom Pond    Coord: 70.21W 41.28N

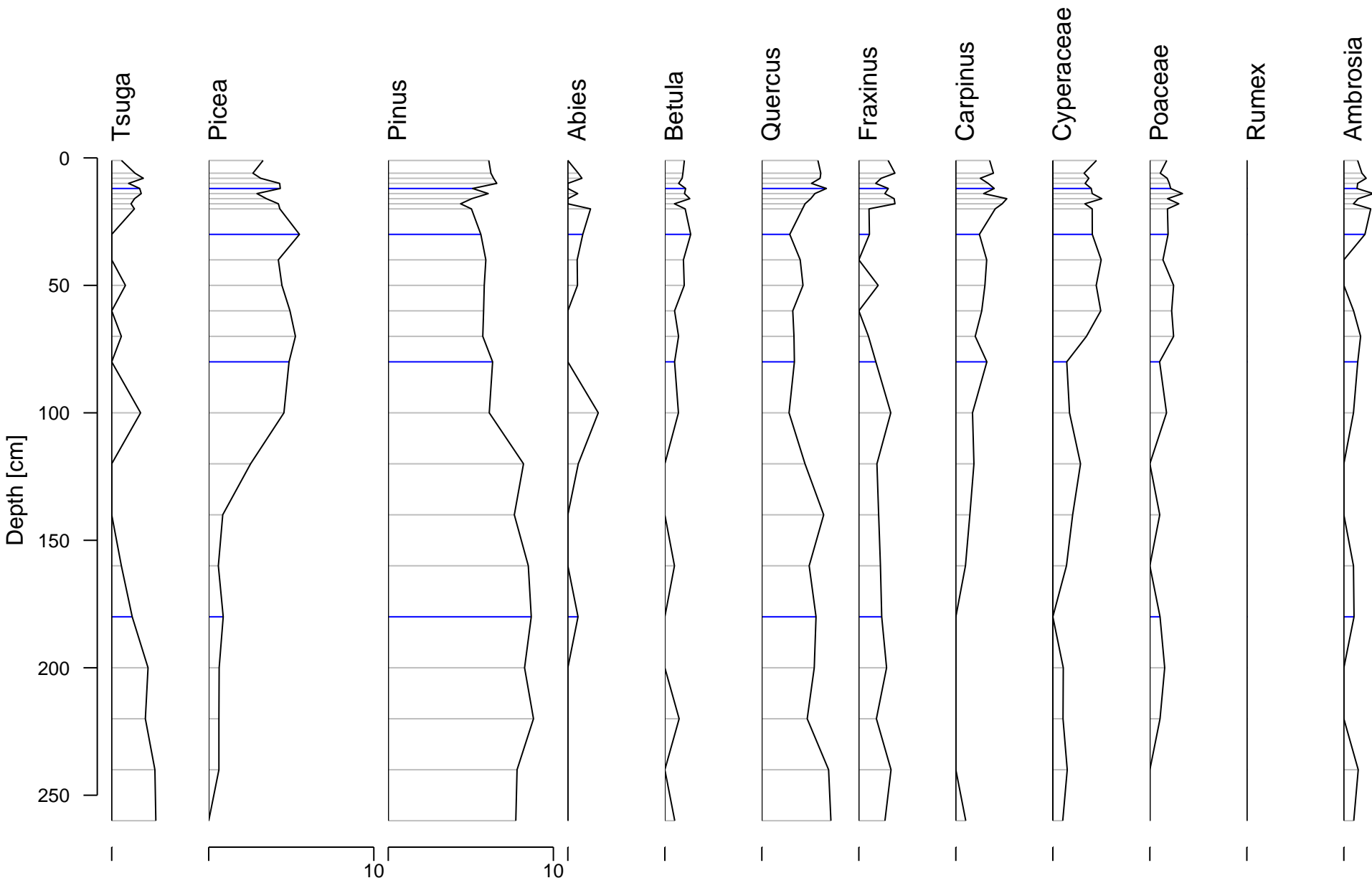




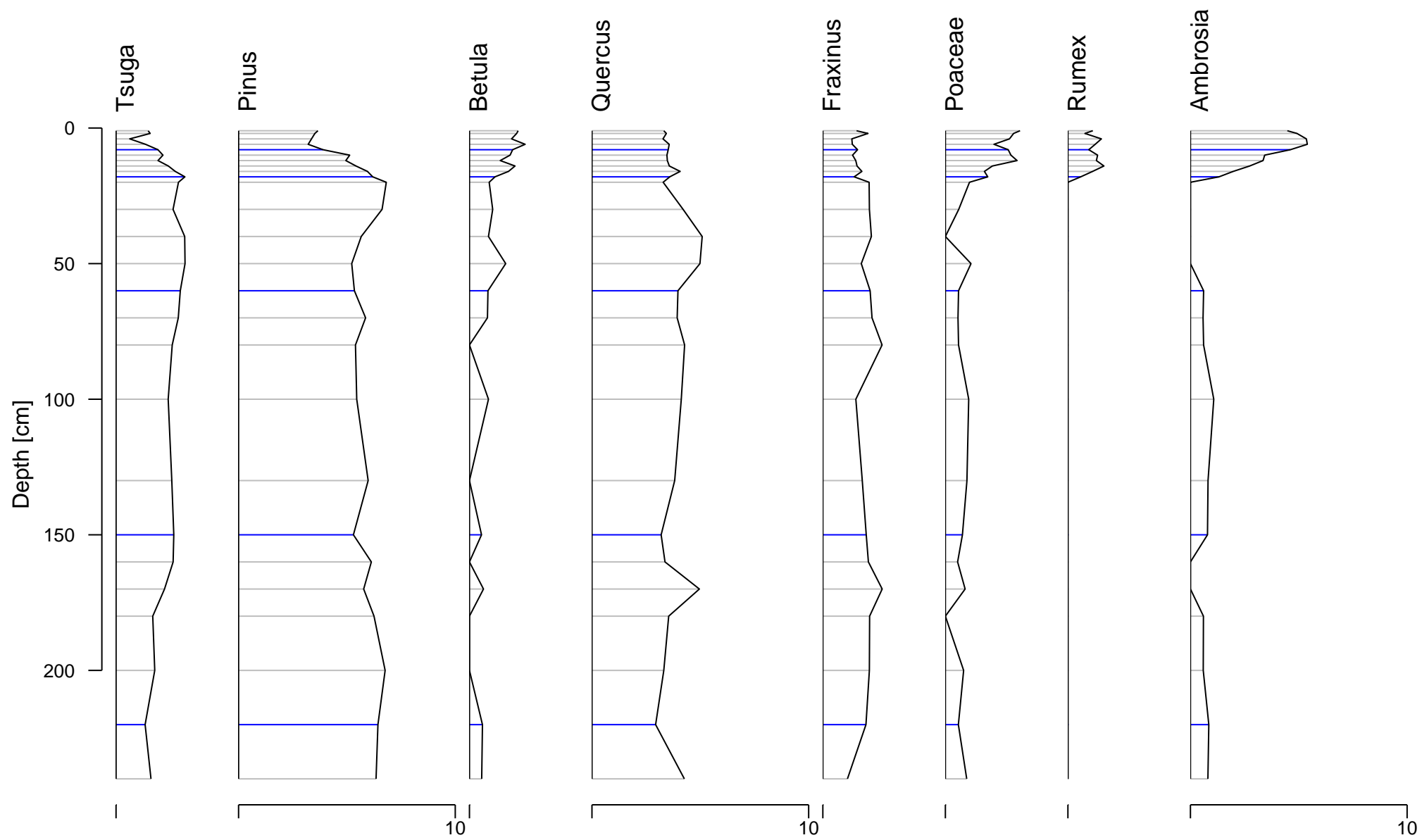
40 North Pond    Coord: 73.05W 42.65N



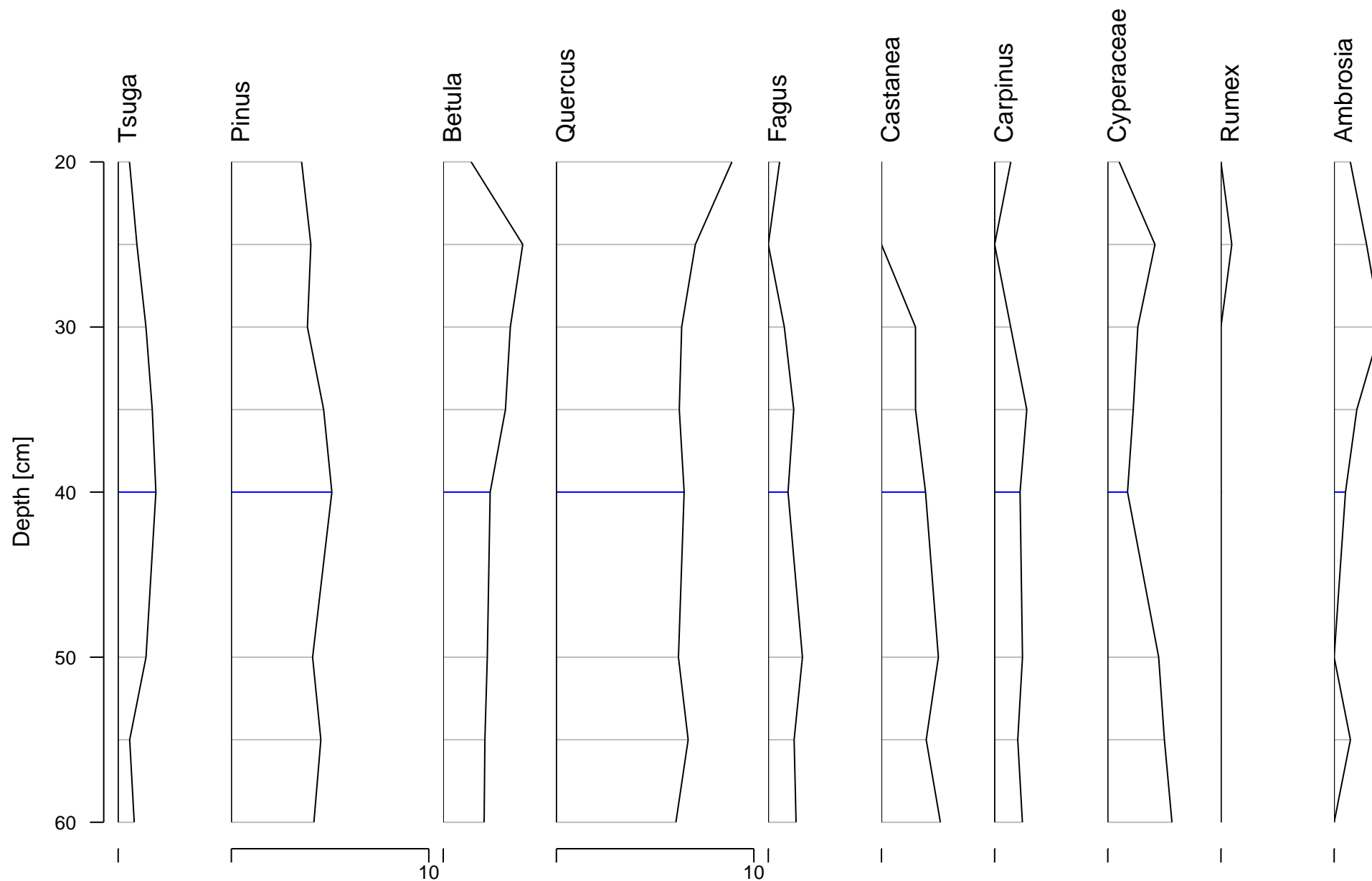
41 Lake Ontario, Rochester Basin      Coord: 76.9W 43.51N



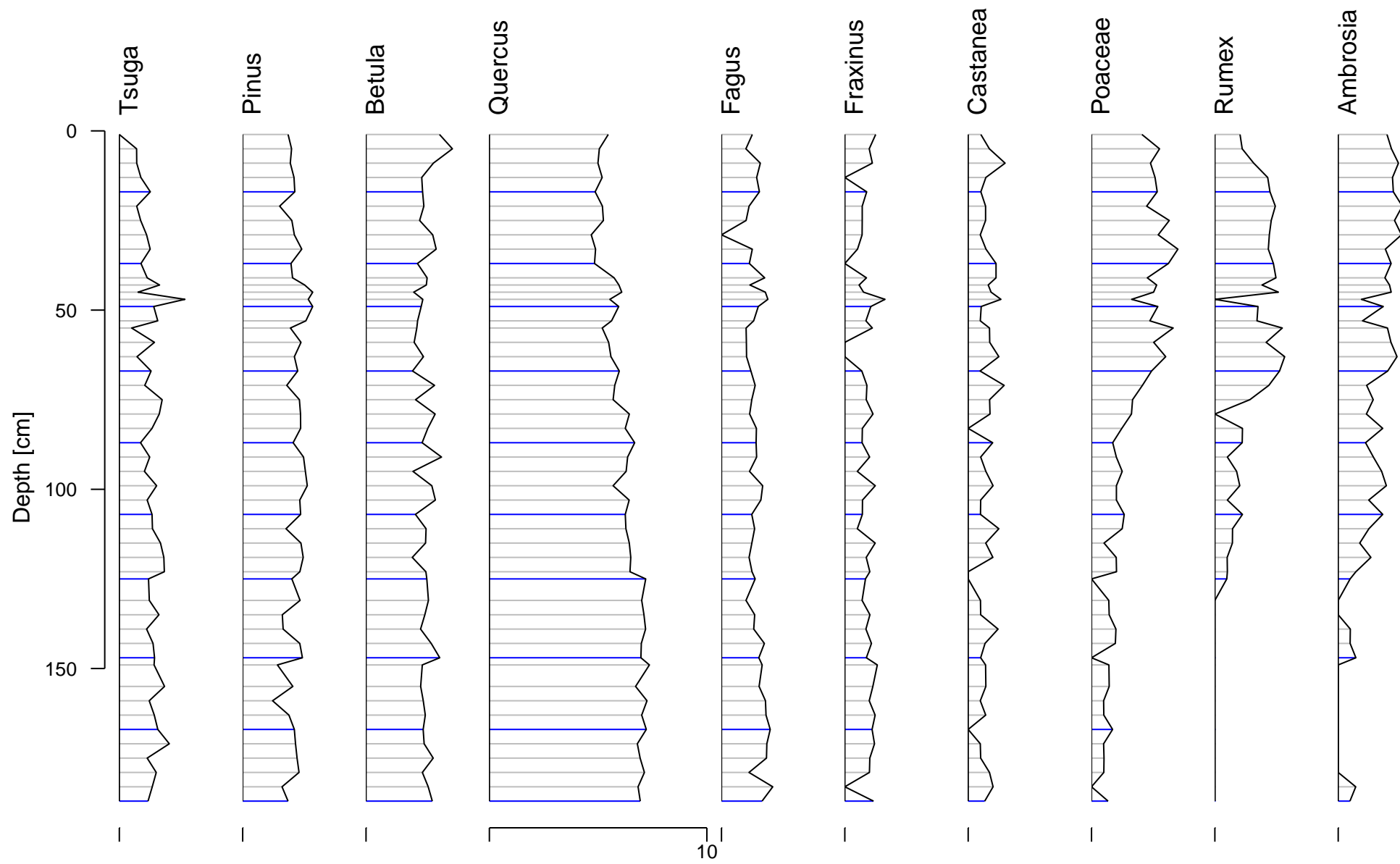
42 Lake Ontario, Mississauga Basin    Coord: 78.15W 43.56N



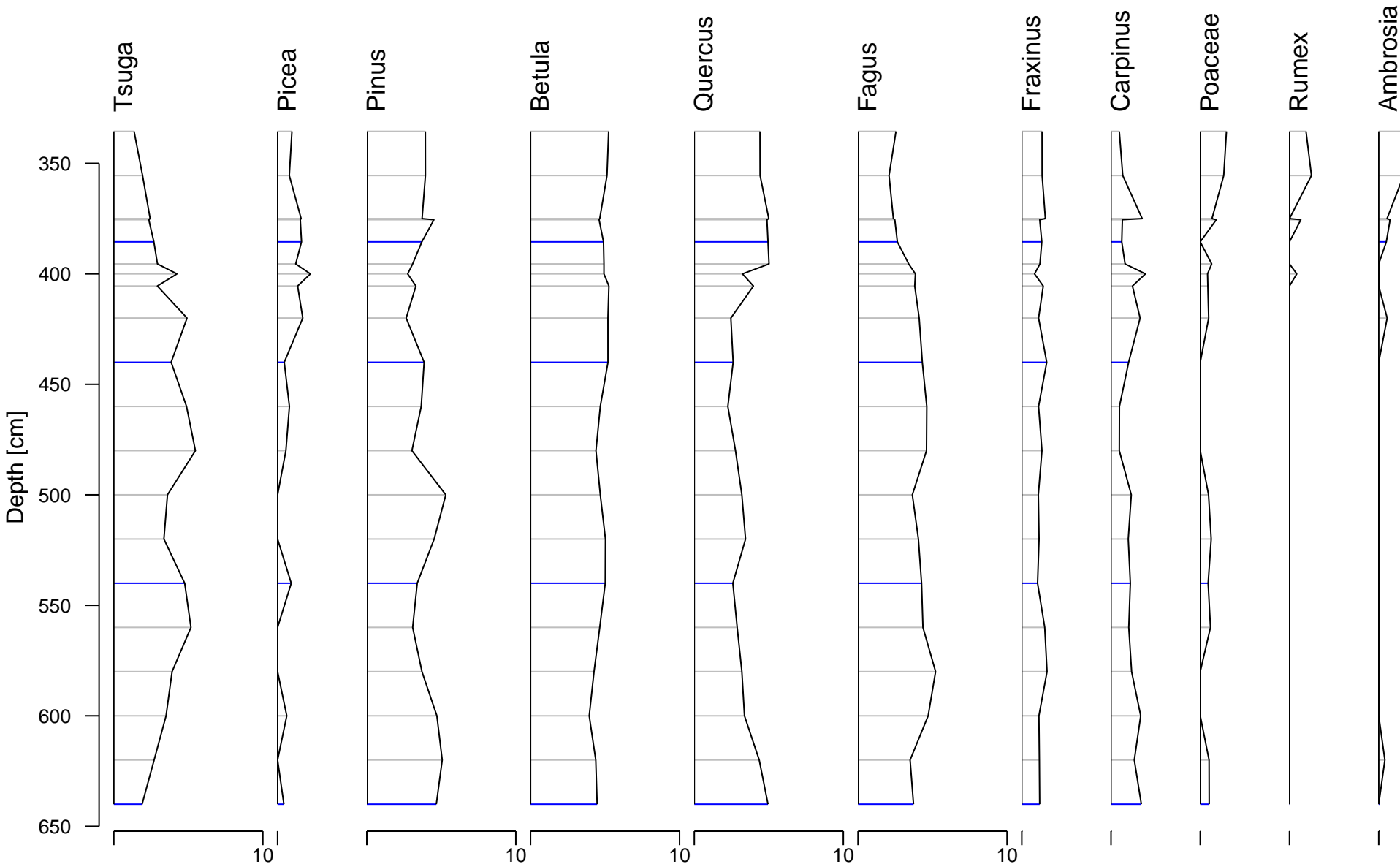
43 Panther Run Pond    Coord: 77.42W 40.8N



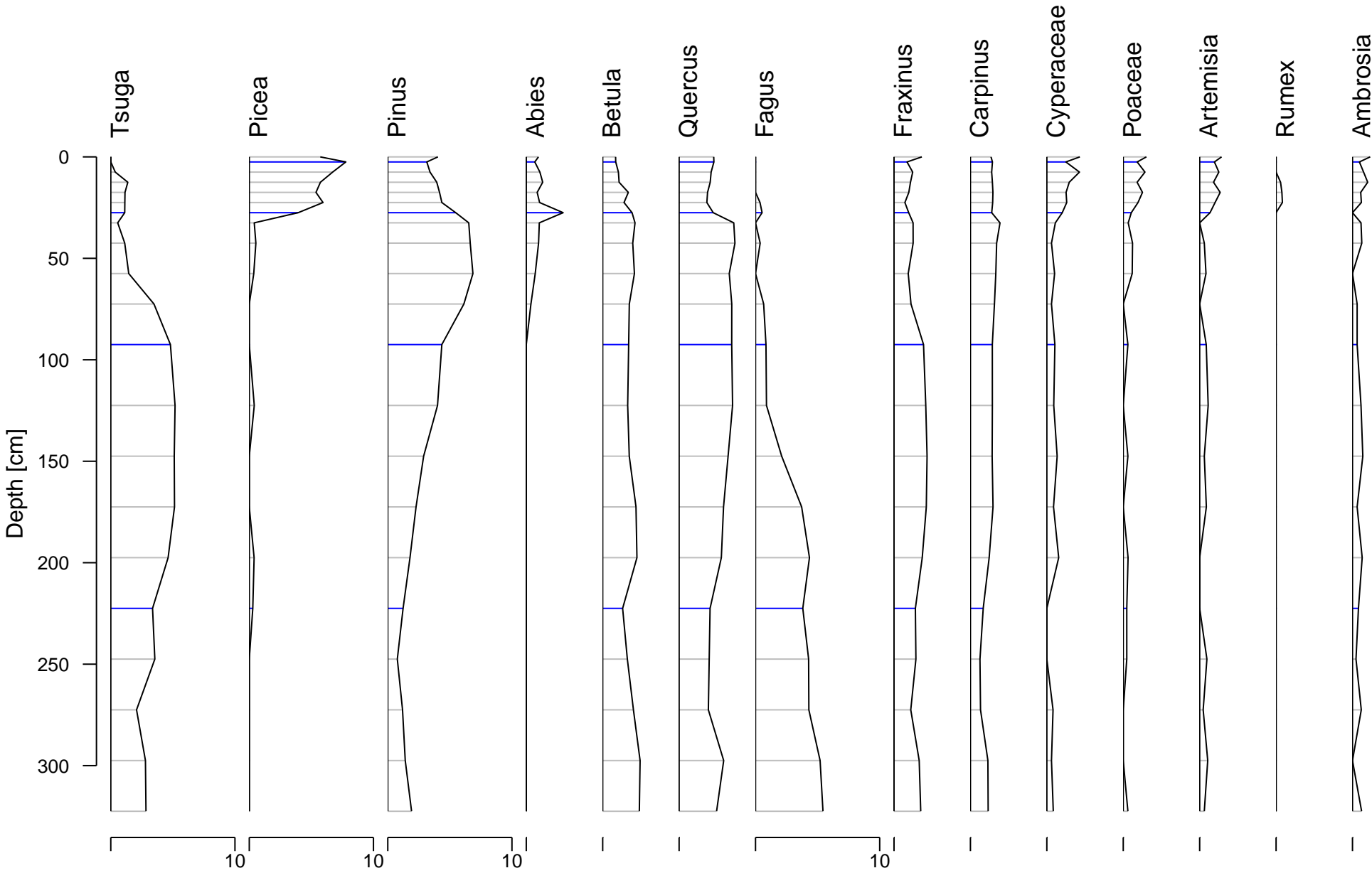
44 Pasacaco Pond    Coord: 71.45W 41.52N



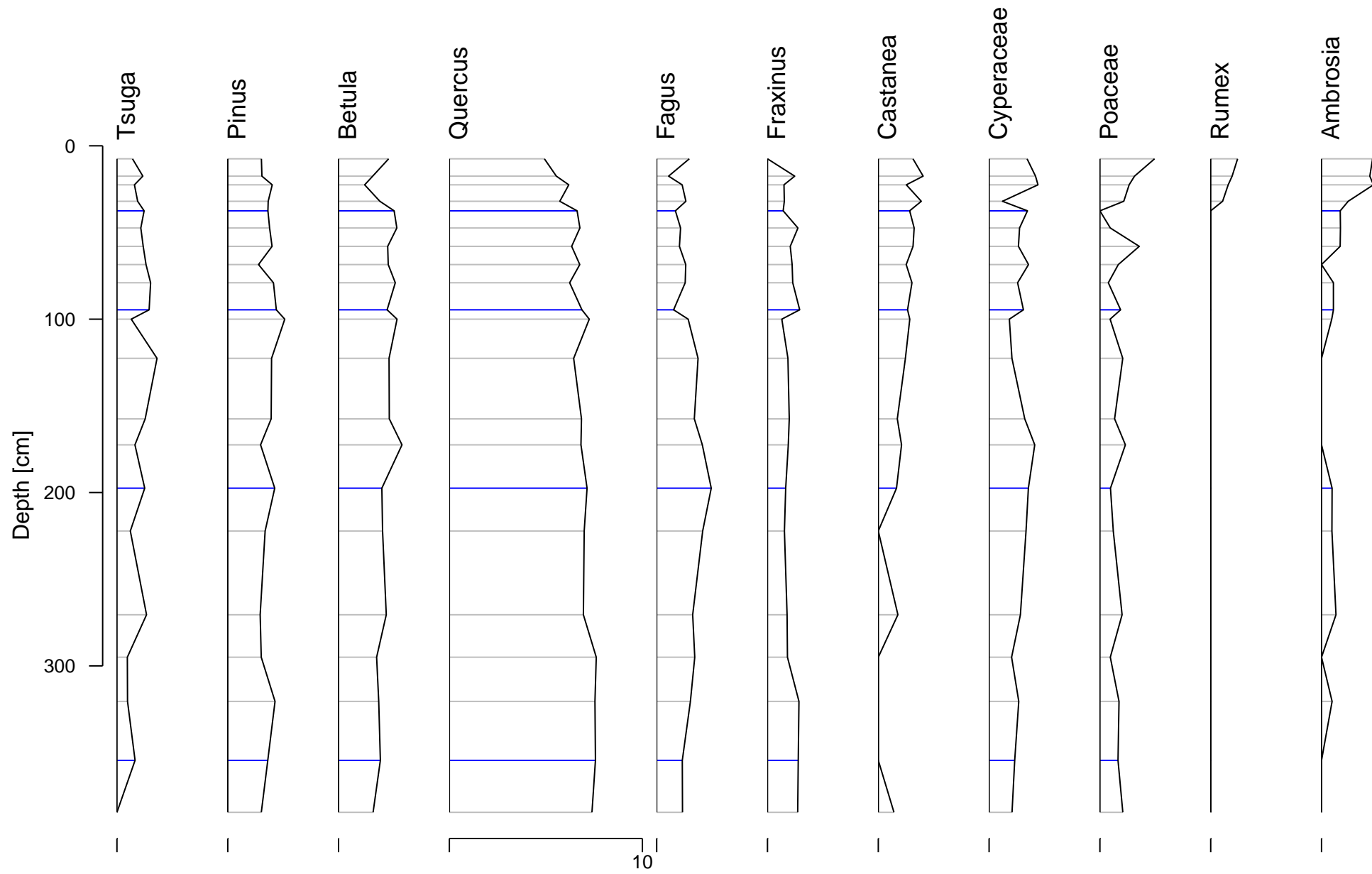
45 Poland Spring Pond      Coord: 70.35W 44.03N



46 Protection Bog      Coord: 78.47W 42.62N

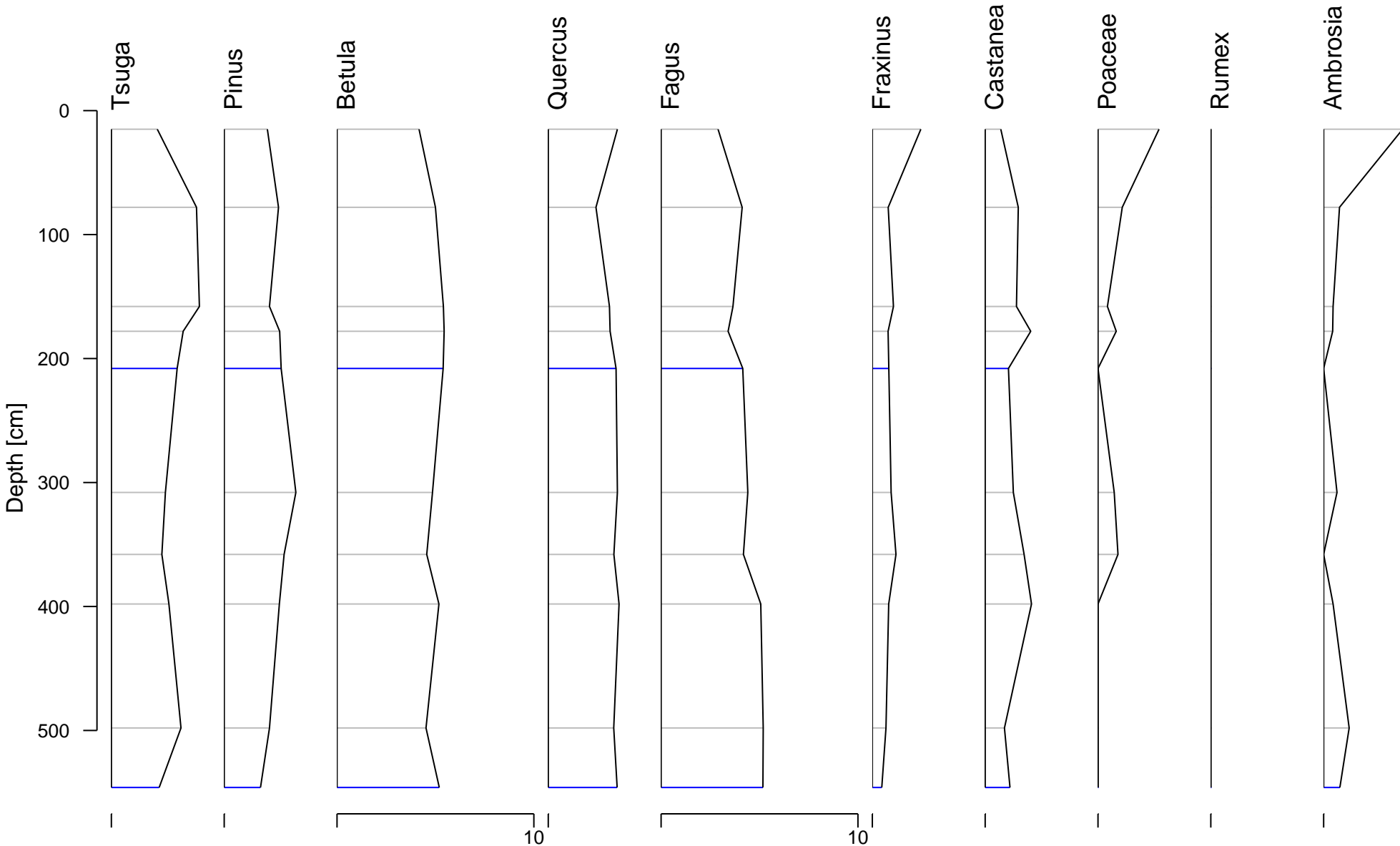


47 Rogers Lake    Coord: 72.3W 41.35N

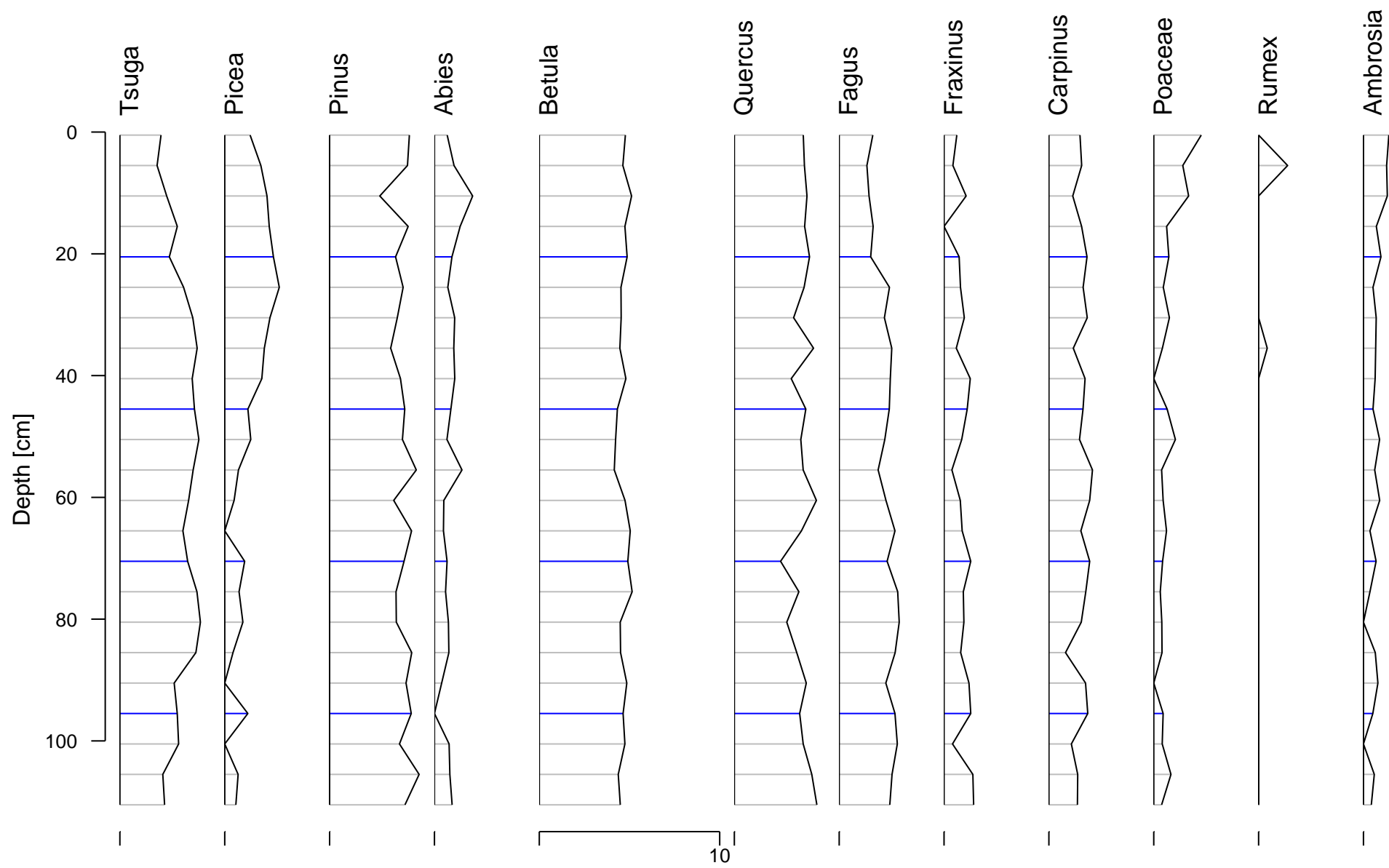




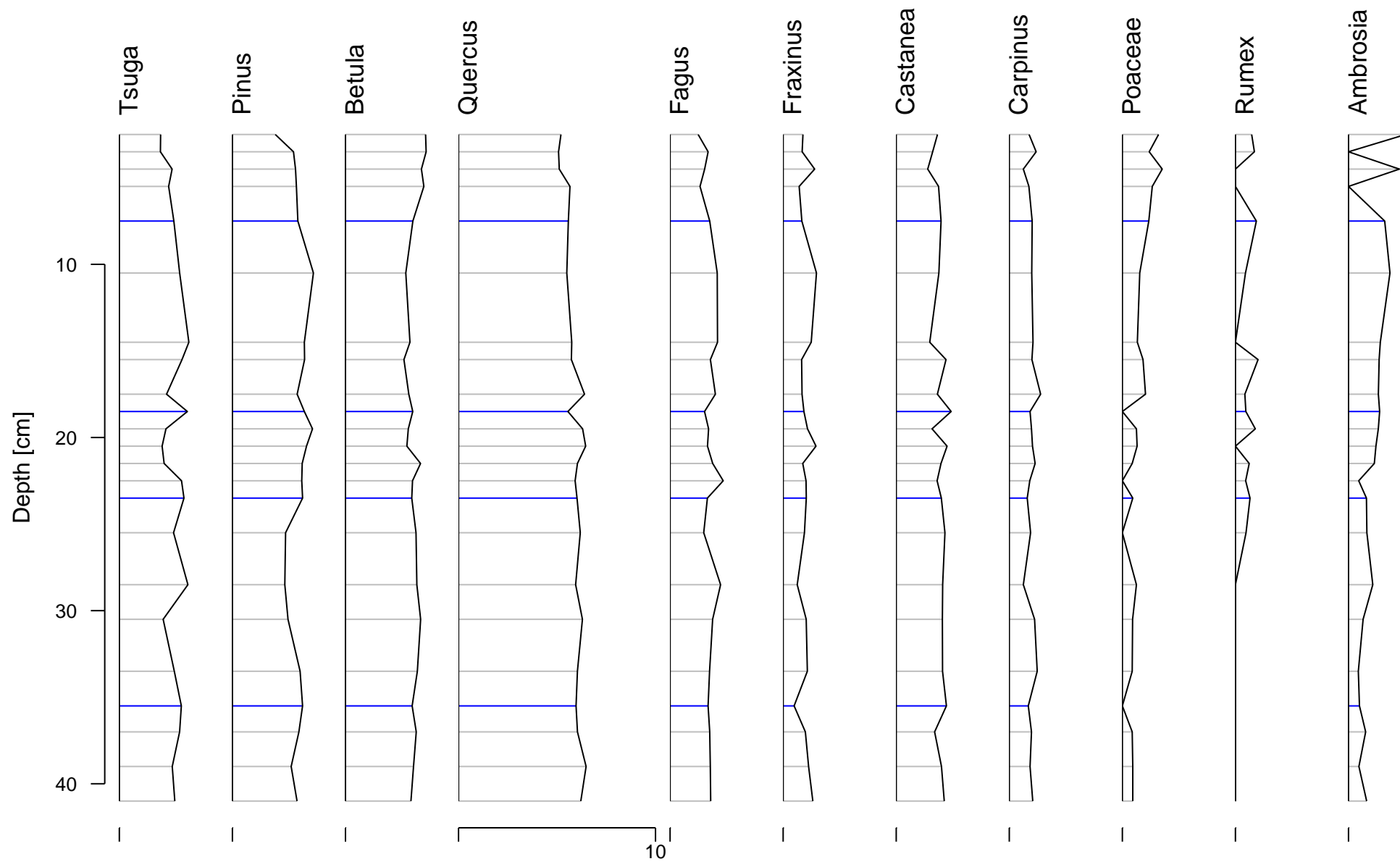
48 Rose Lake      Coord: 77.92W 41.92N



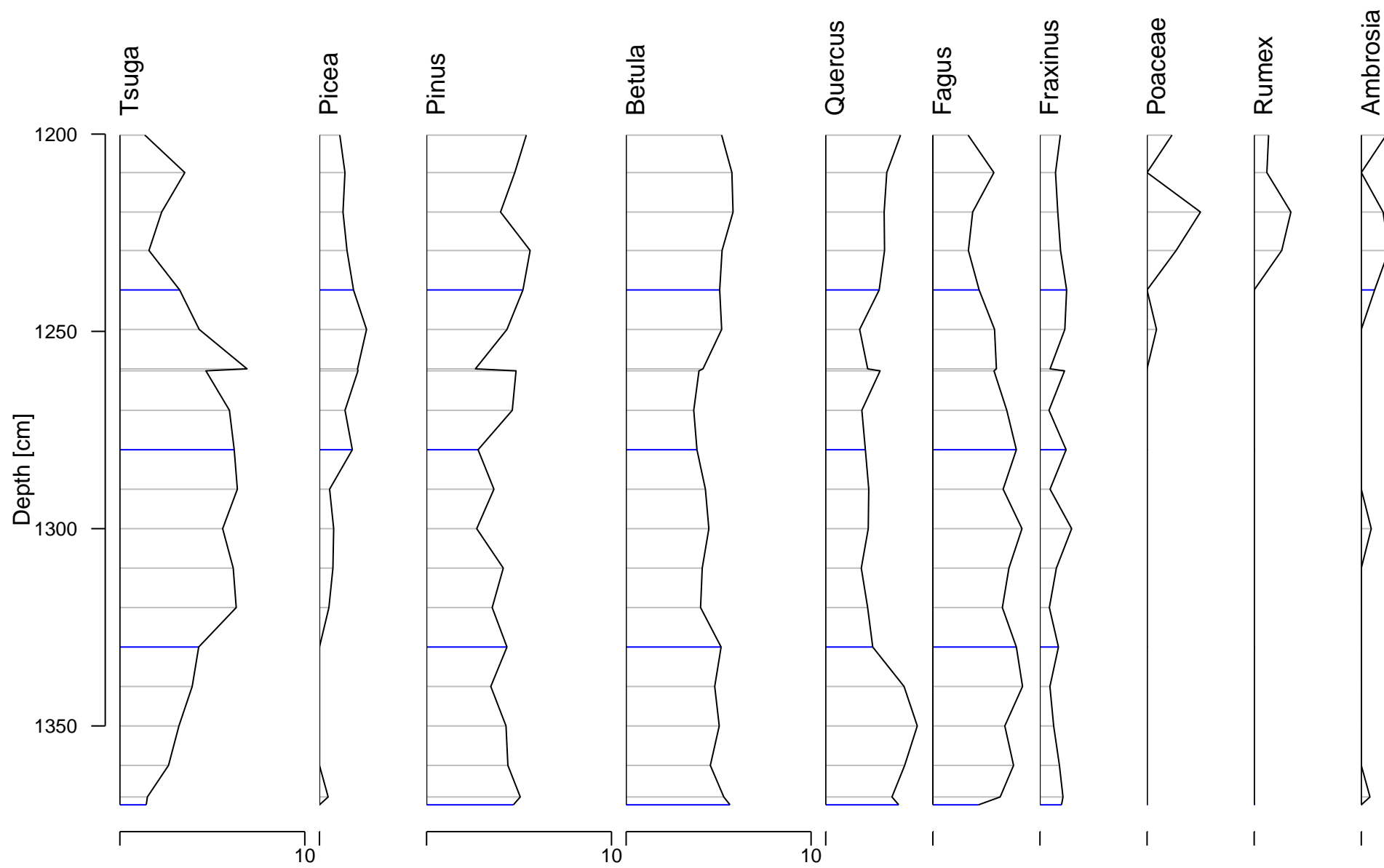
49 Ross Pond    Coord: 69.41W 43.92N



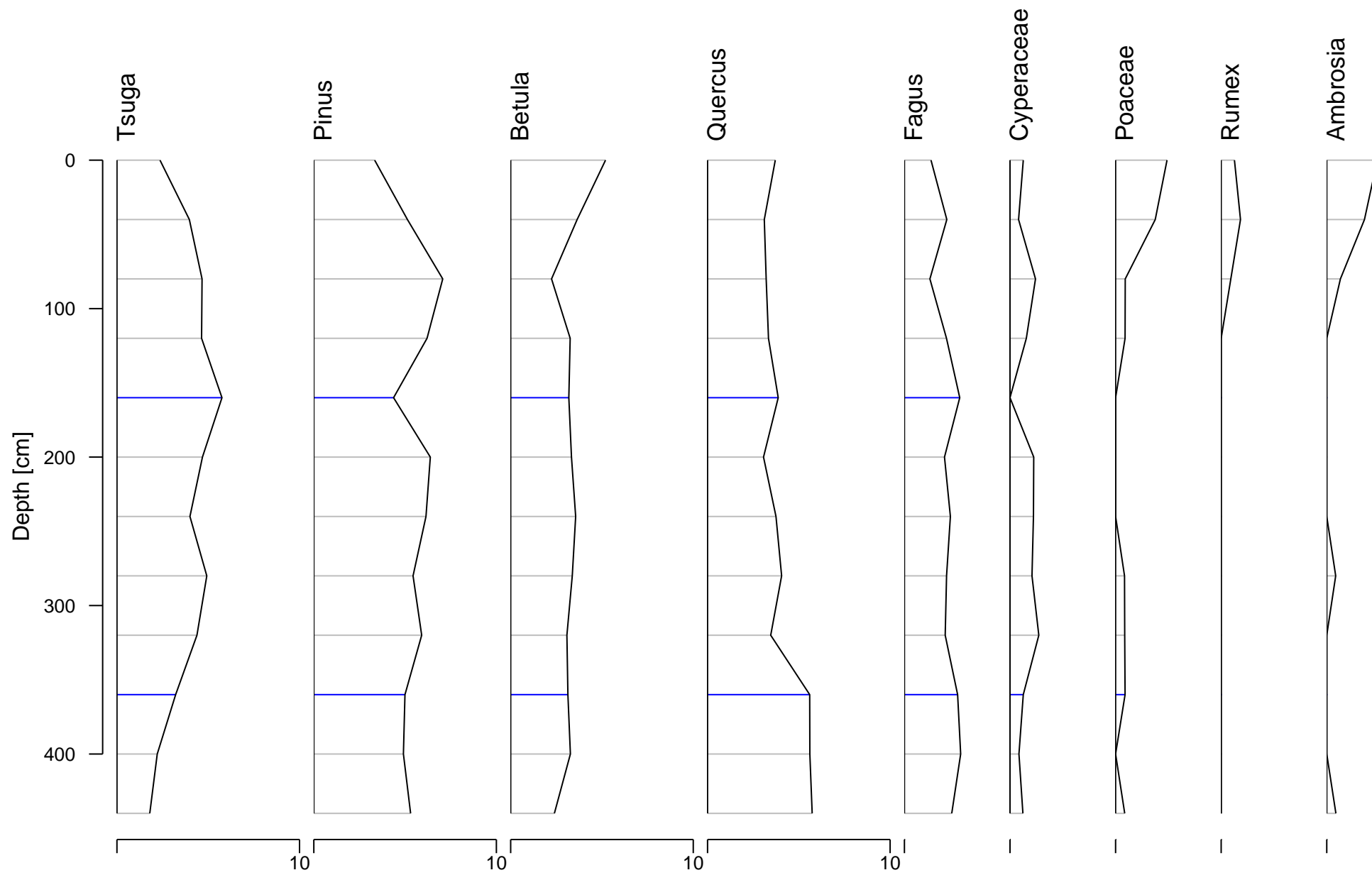
50 Silver Lake    Coord: 74.99W 41.25N



51 Sinkhole Pond    Coord: 70.35W 43.97N

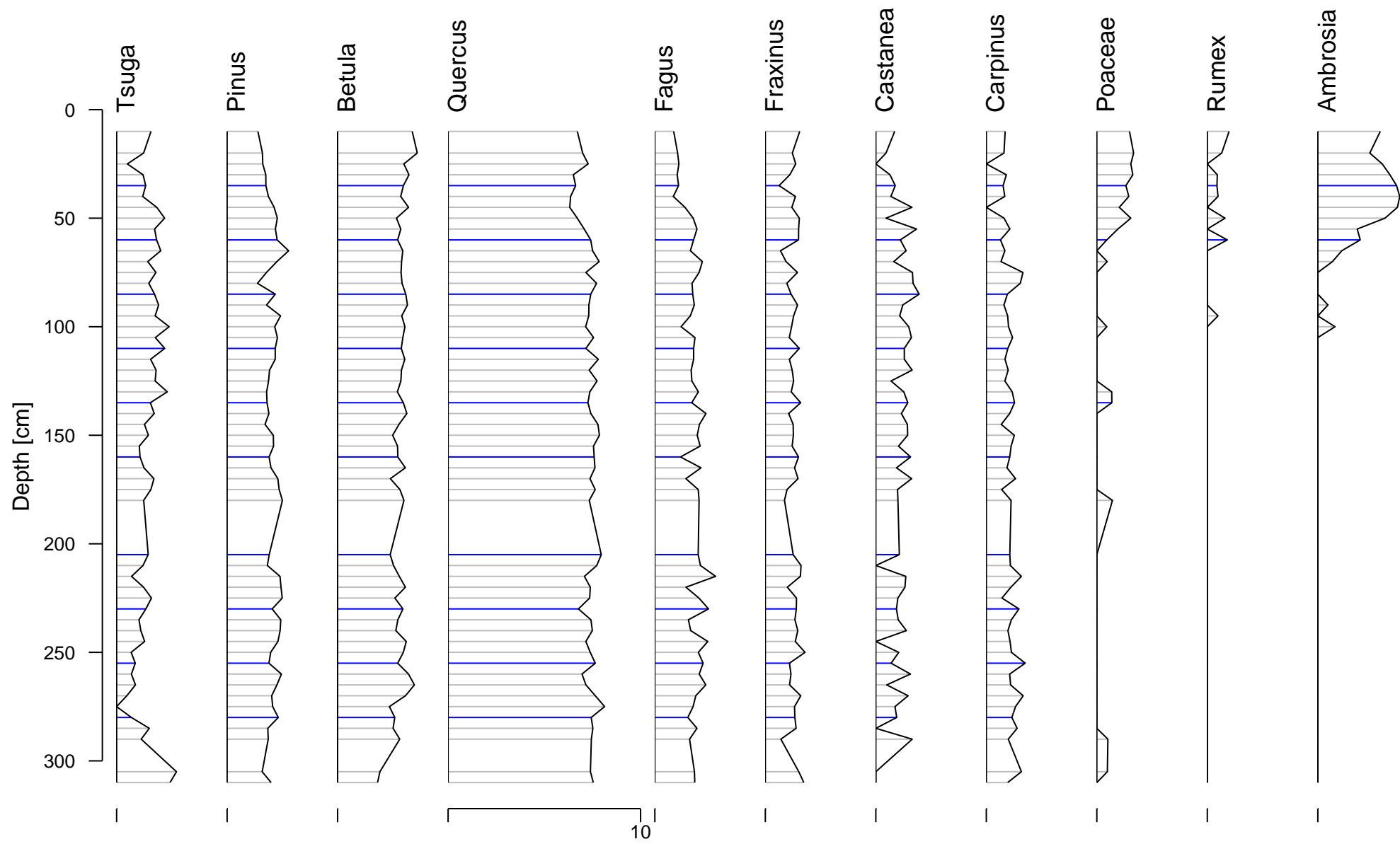


52 Spring Lake    Coord: 76.35W 41.67N




## 53 Spruce Pond

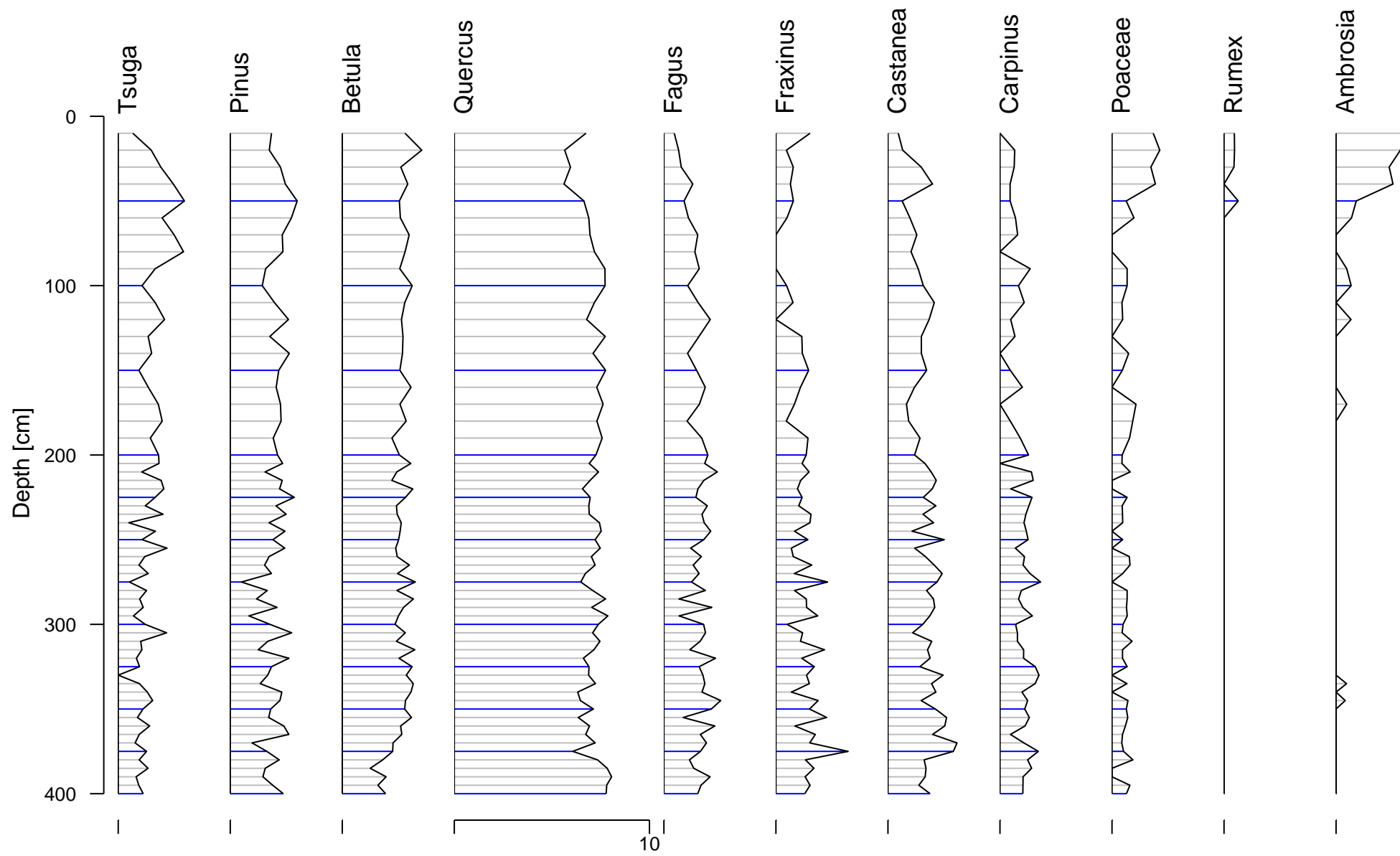
Coord: 74.18W 41.24N



54 Stockbridge Bowl      Coord: 73.15W 42.33N

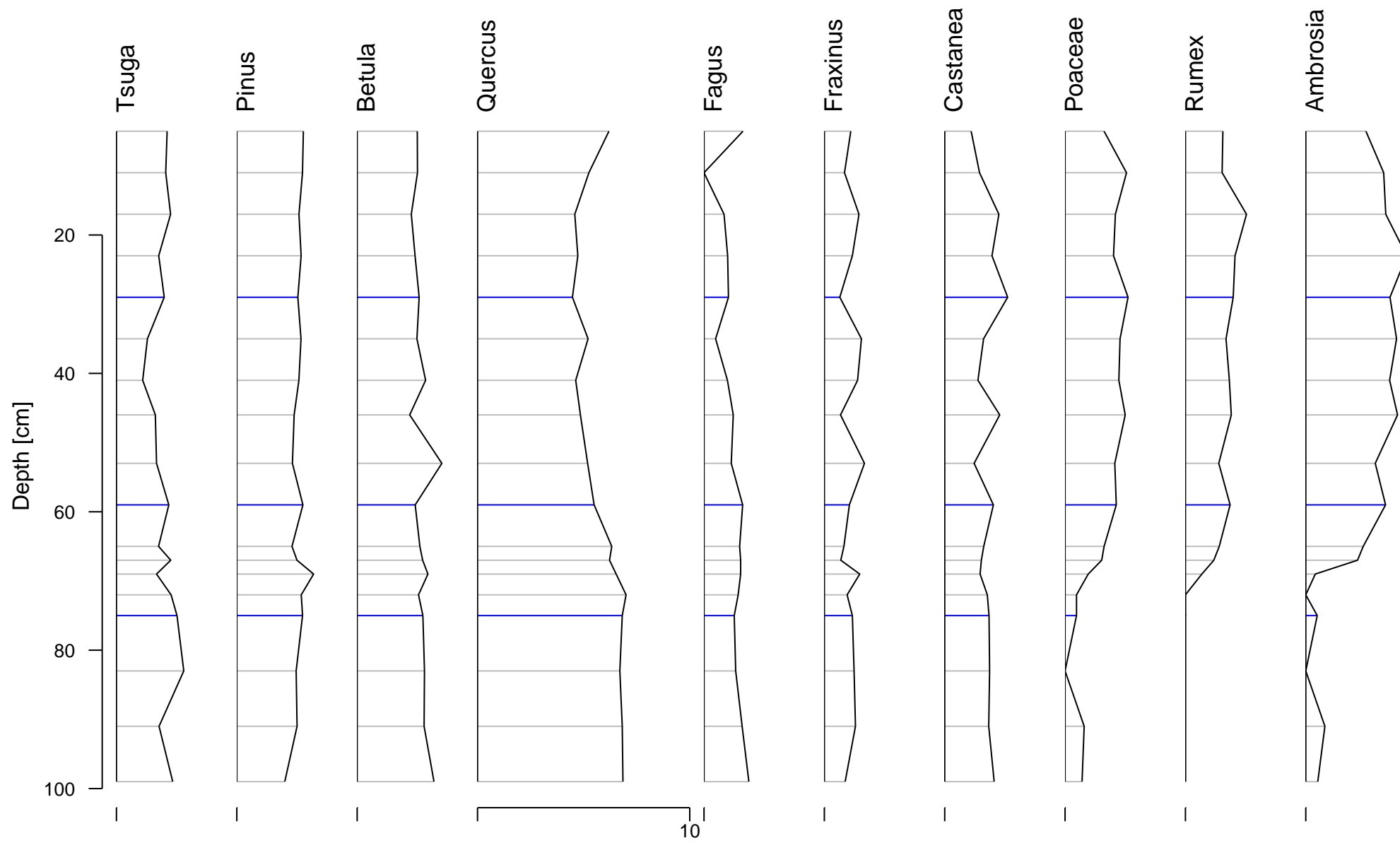


55 Sutherland Pond    Coord: 74.04W 41.39N






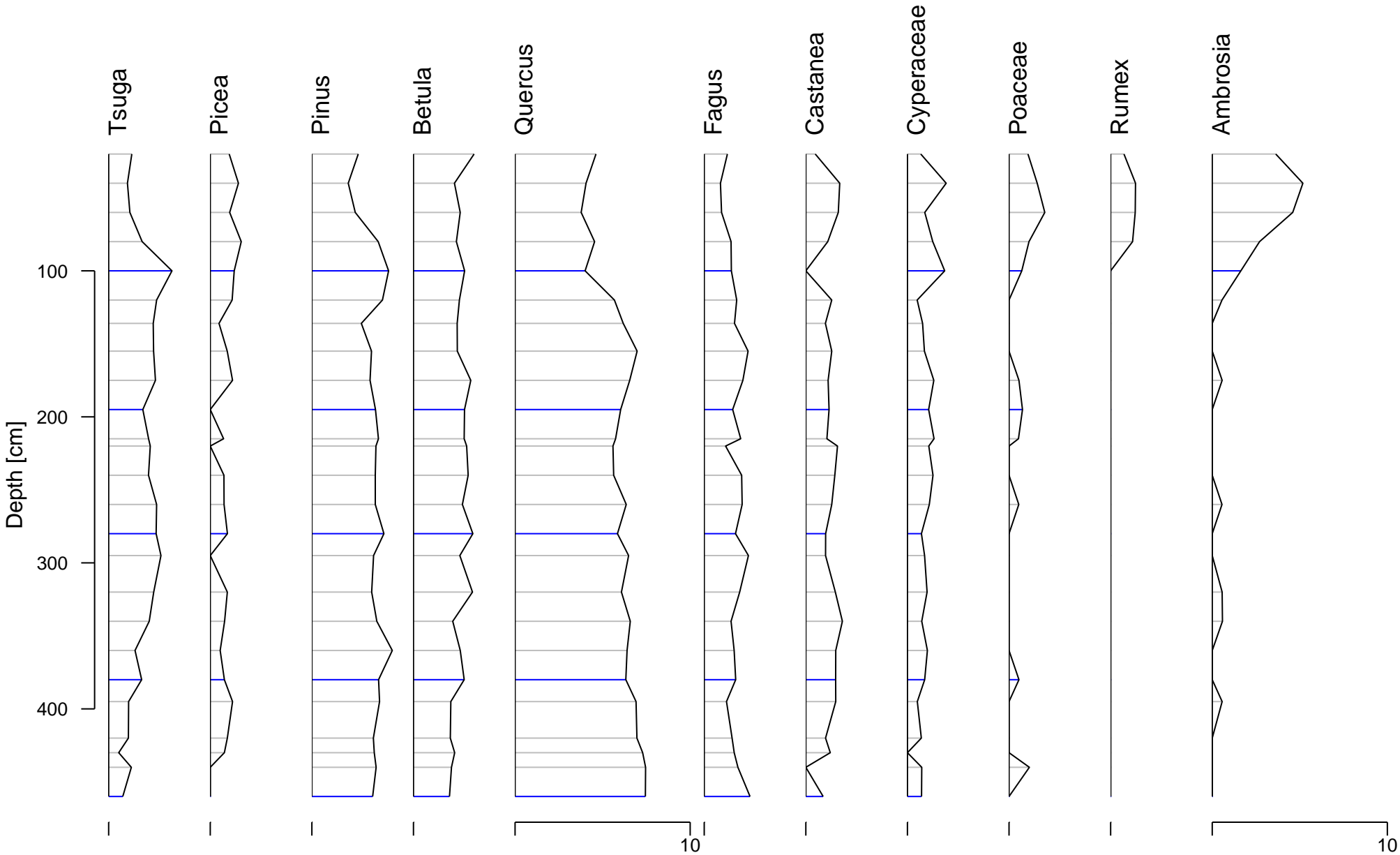
56 Swartswood Lake    Coord: 74.84W 41.07N



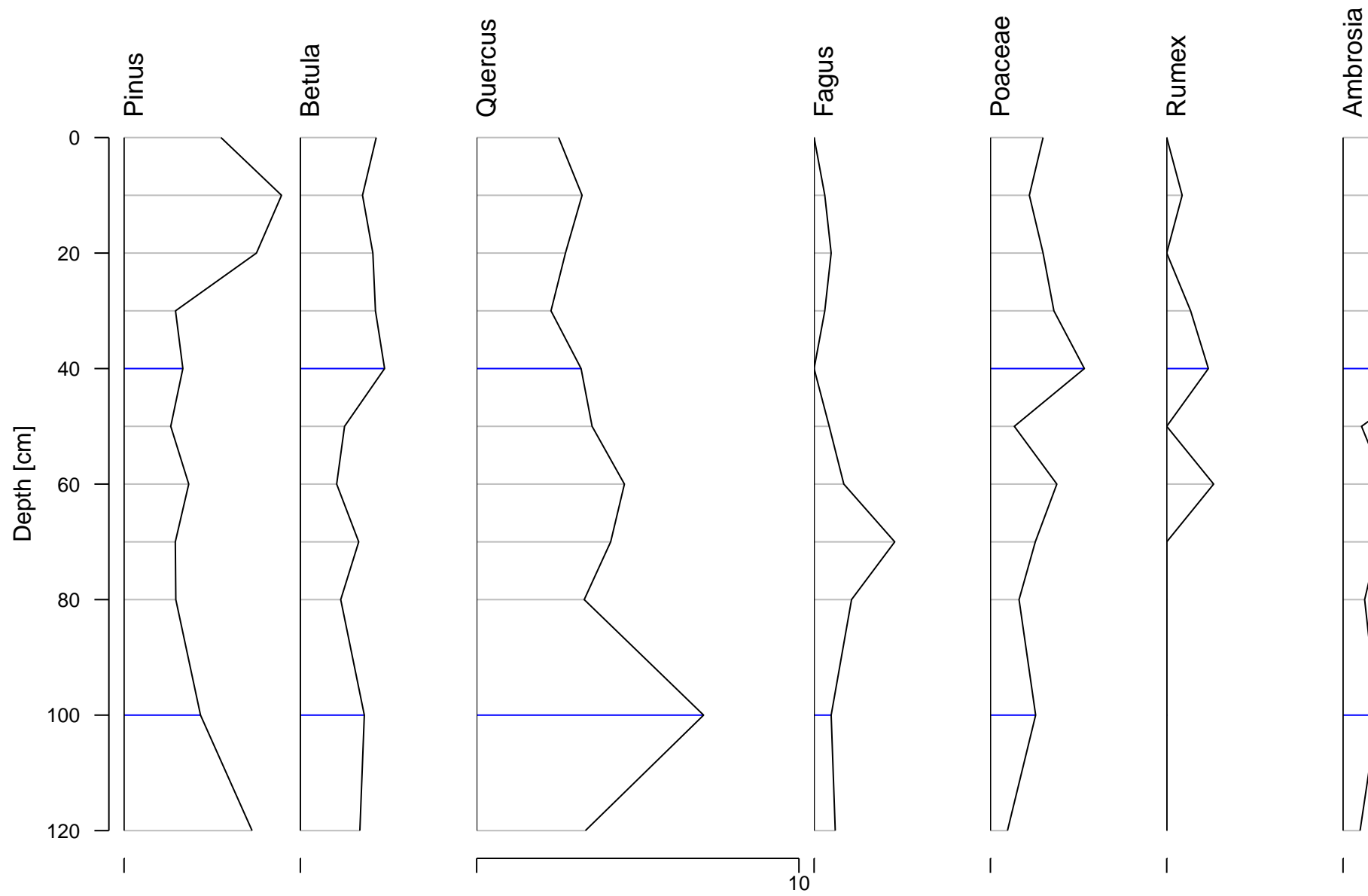
57 Szabo Pond    Coord: 74.48W 40.4N




## 58 Tannersville Bog      Coord: 75.27W 41.03N

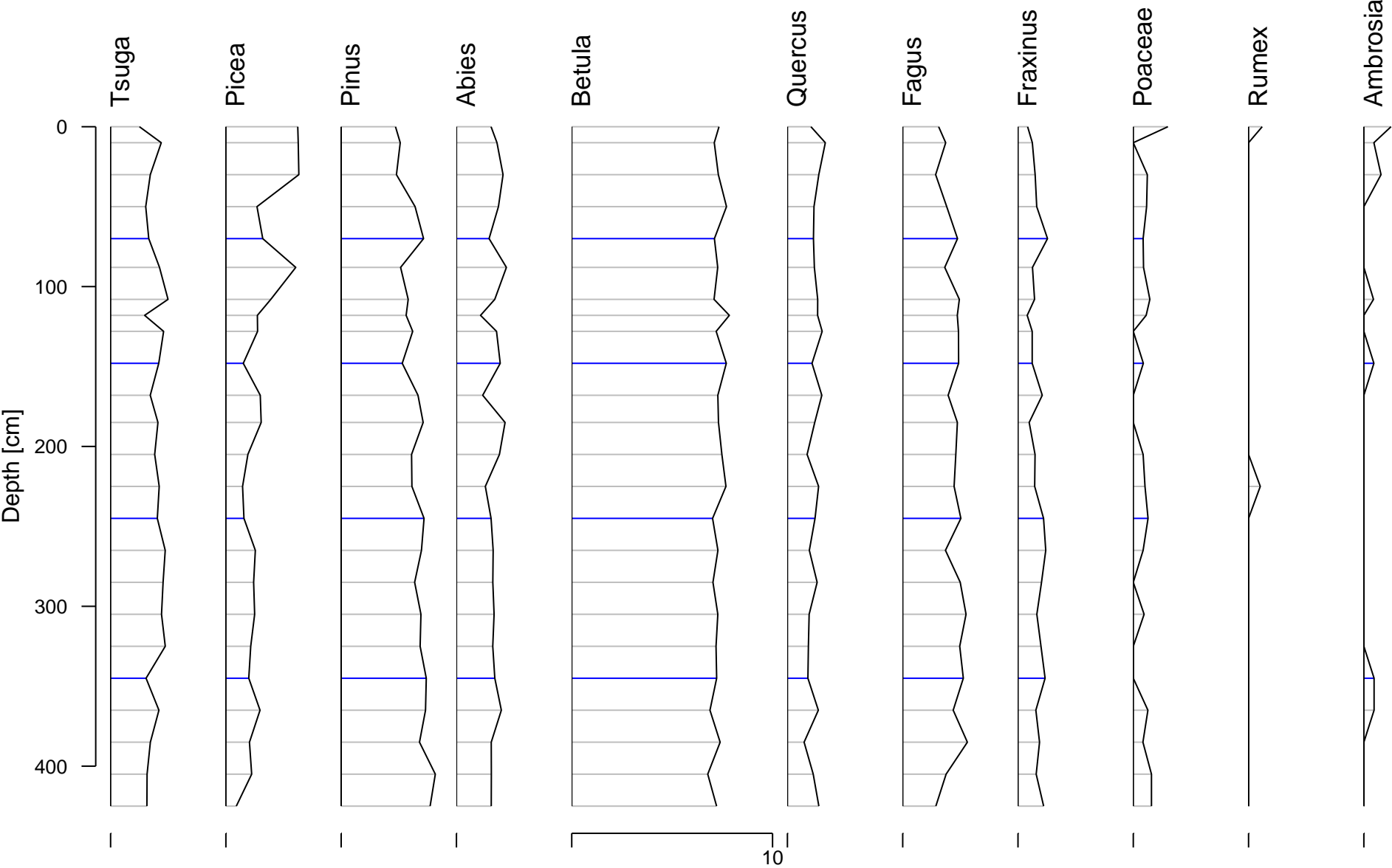


59 Taupawshas Bog    Coord: 70.06W 41.27N



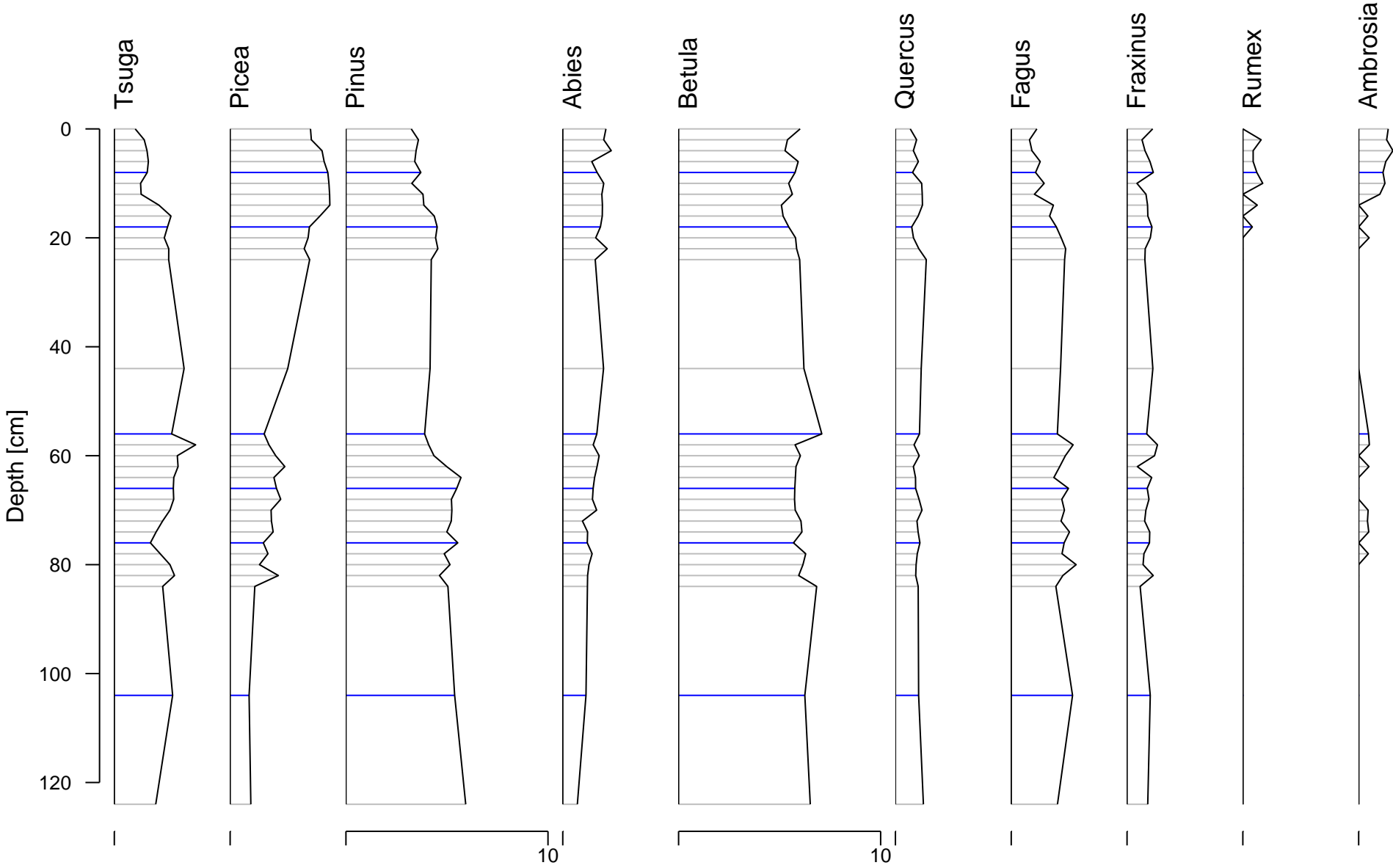
60 Titicut Swamp    Coord: 71.03W 41.95N






## 62 Upper South Branch Pond

Coord: 68.9W 46.08N



## 63 Valhalla Hollow

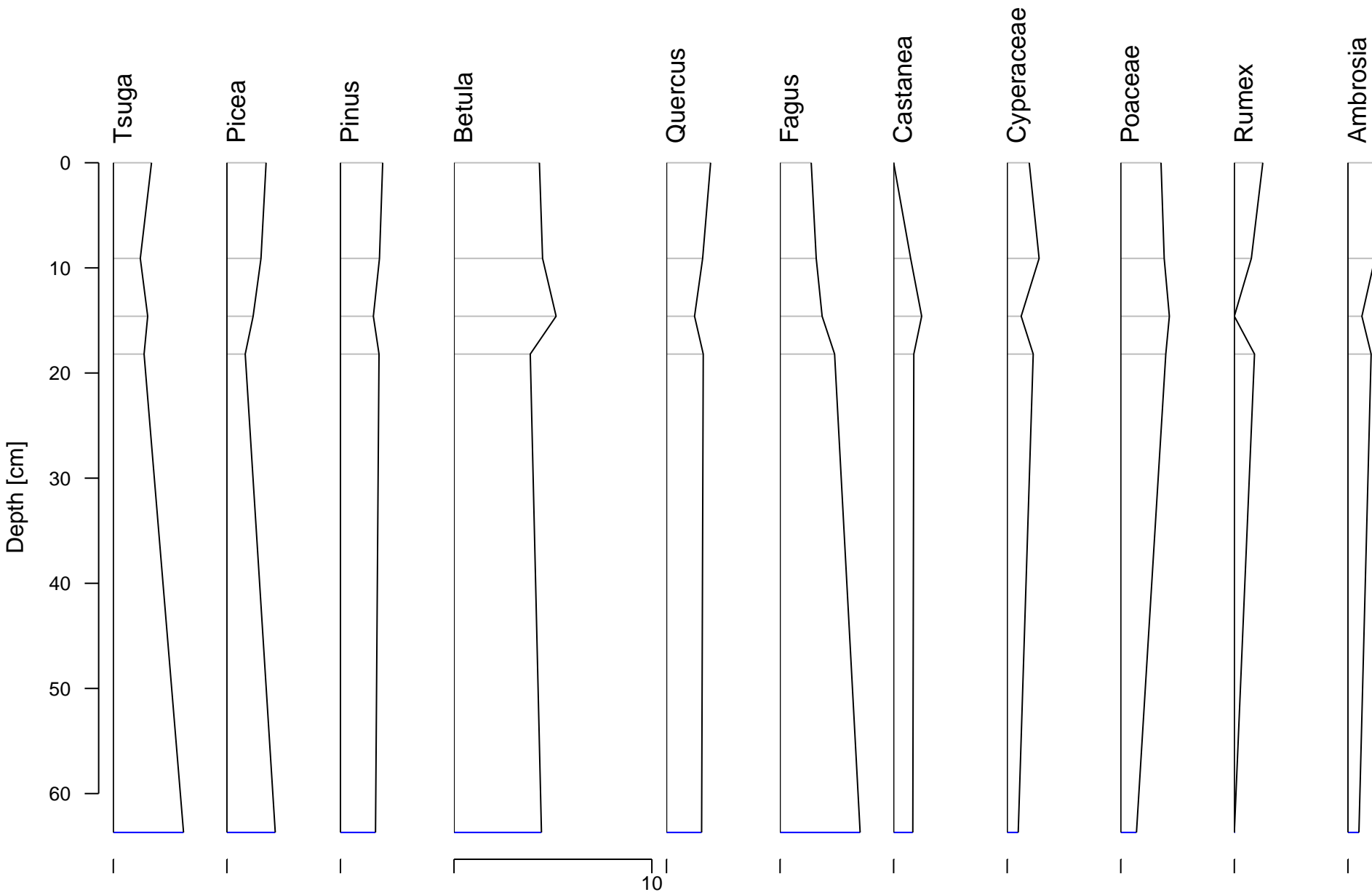
Coord: 74.37W 44.31N



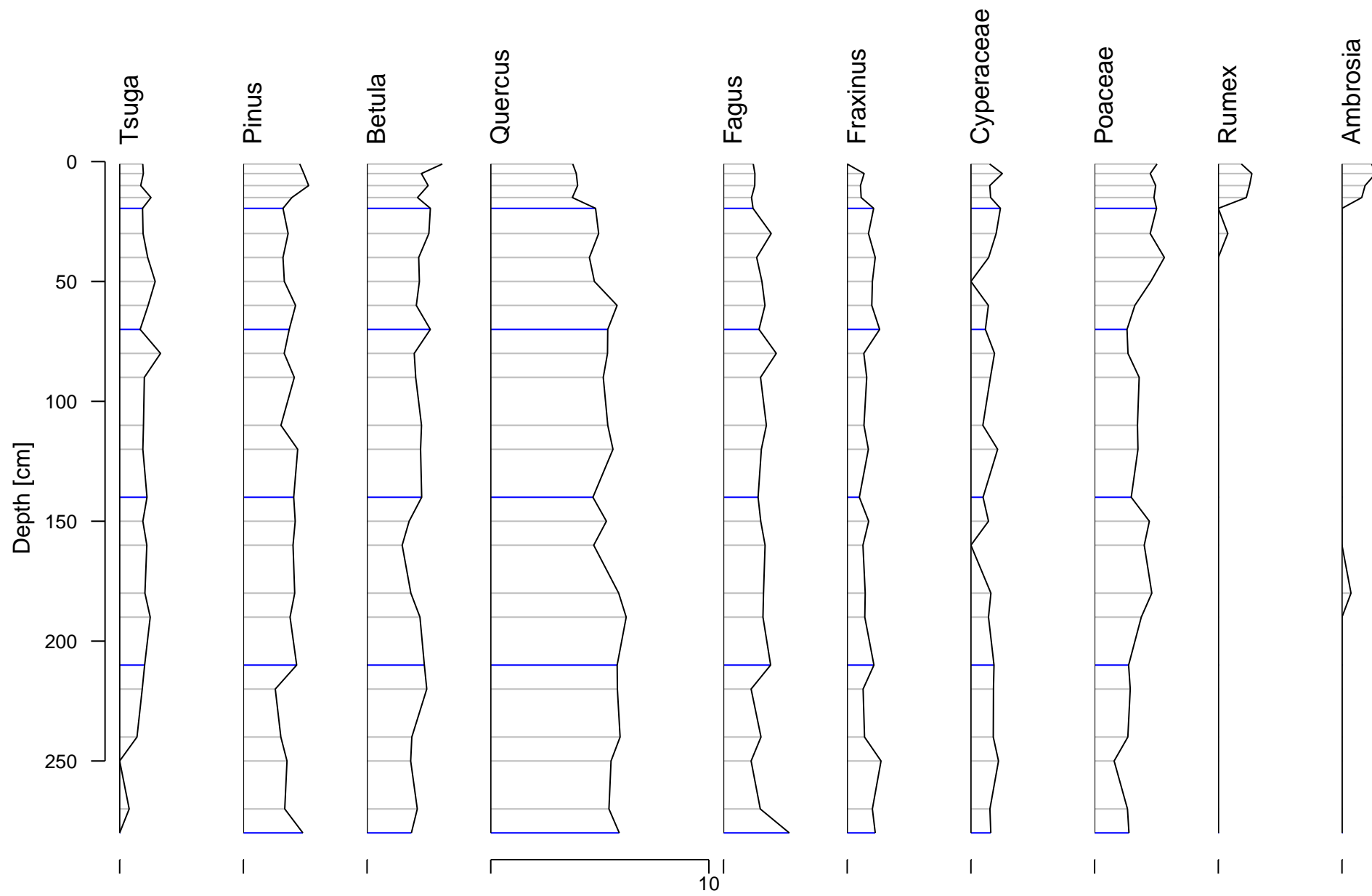


## 64 Windsor Pond

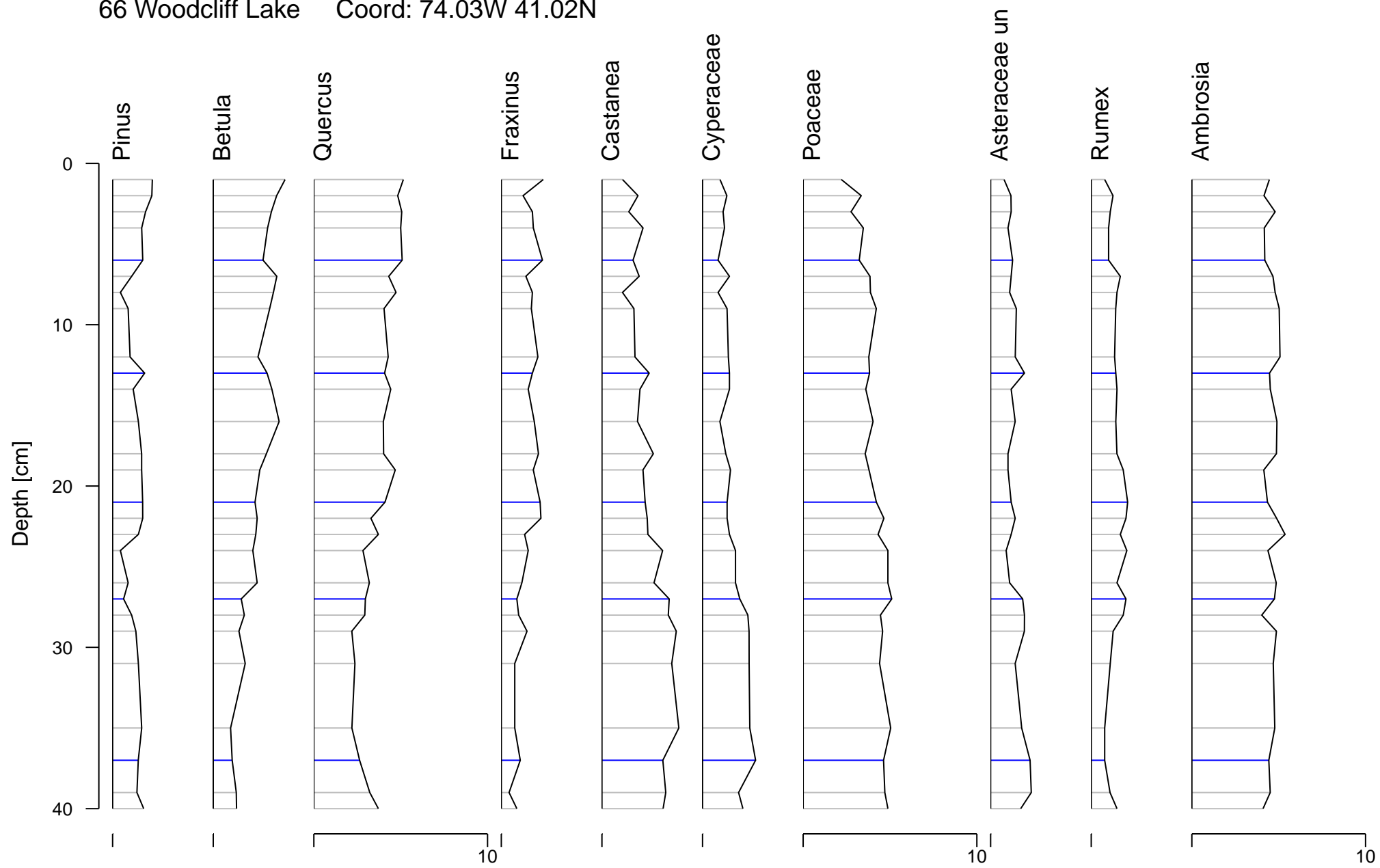
Coord: 72.98W 42.54N



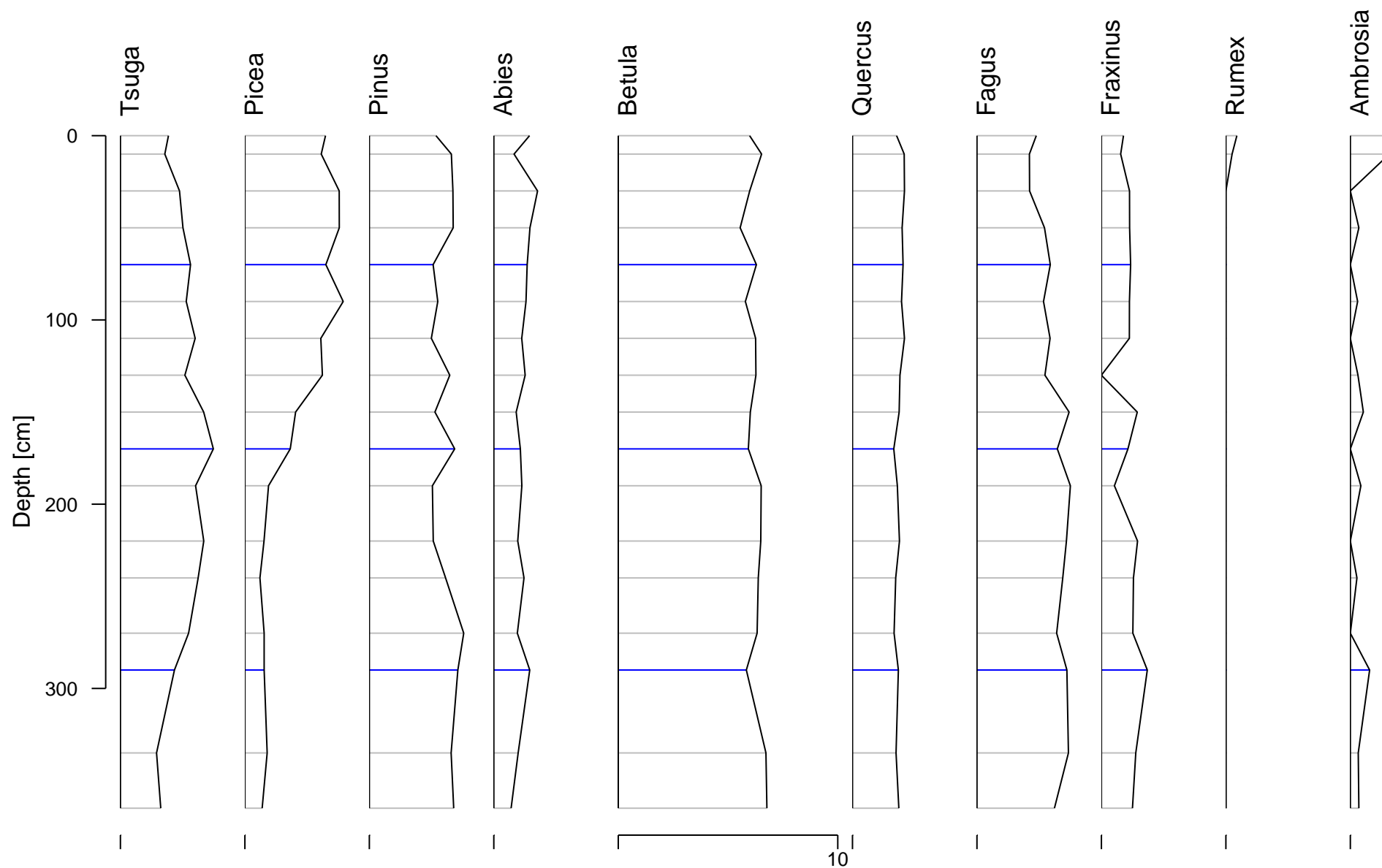
65 Winneconnet Pond    Coord: 71.12W 41.97N



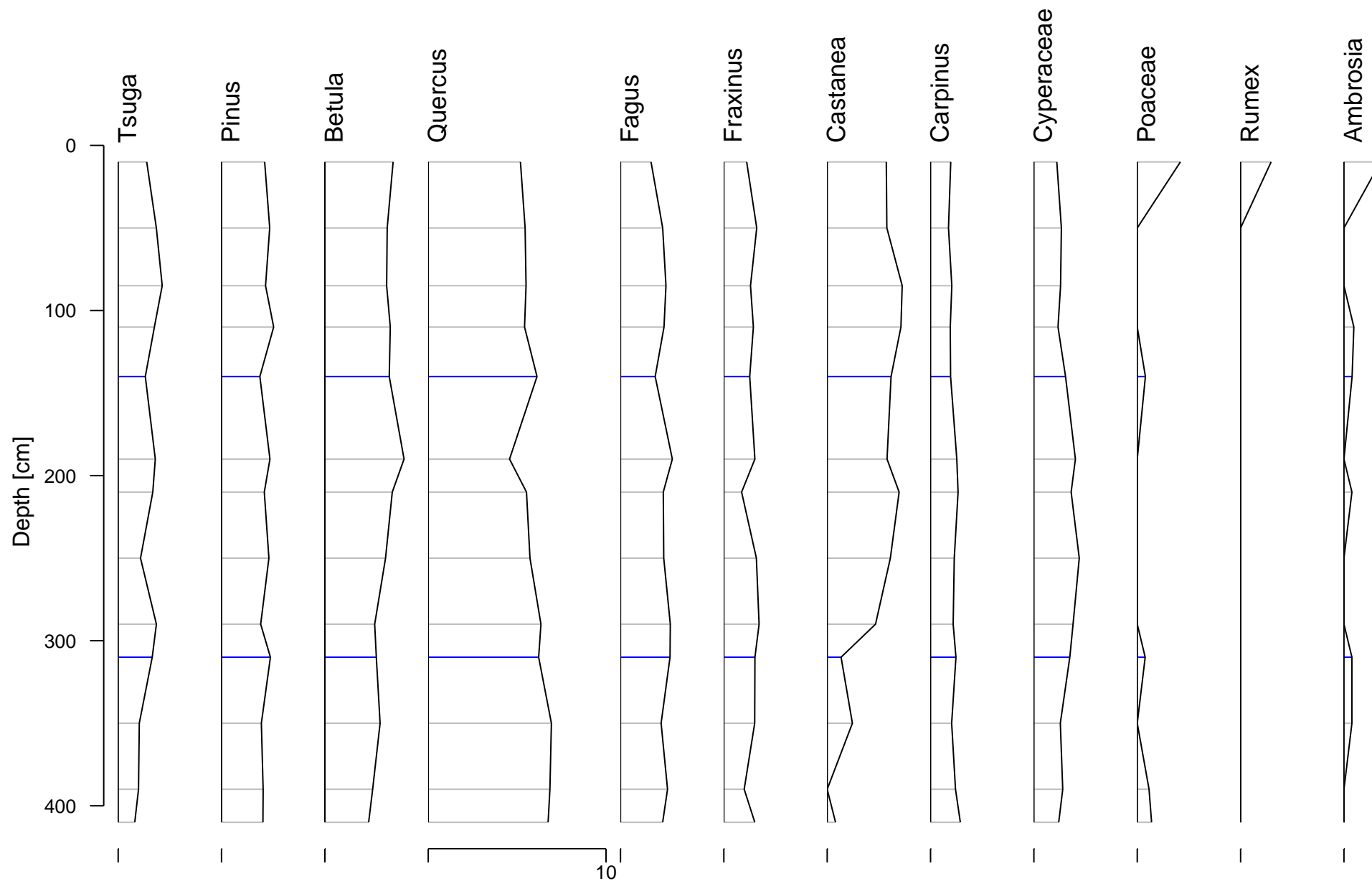
66 Woodcliff Lake    Coord: 74.03W 41.02N

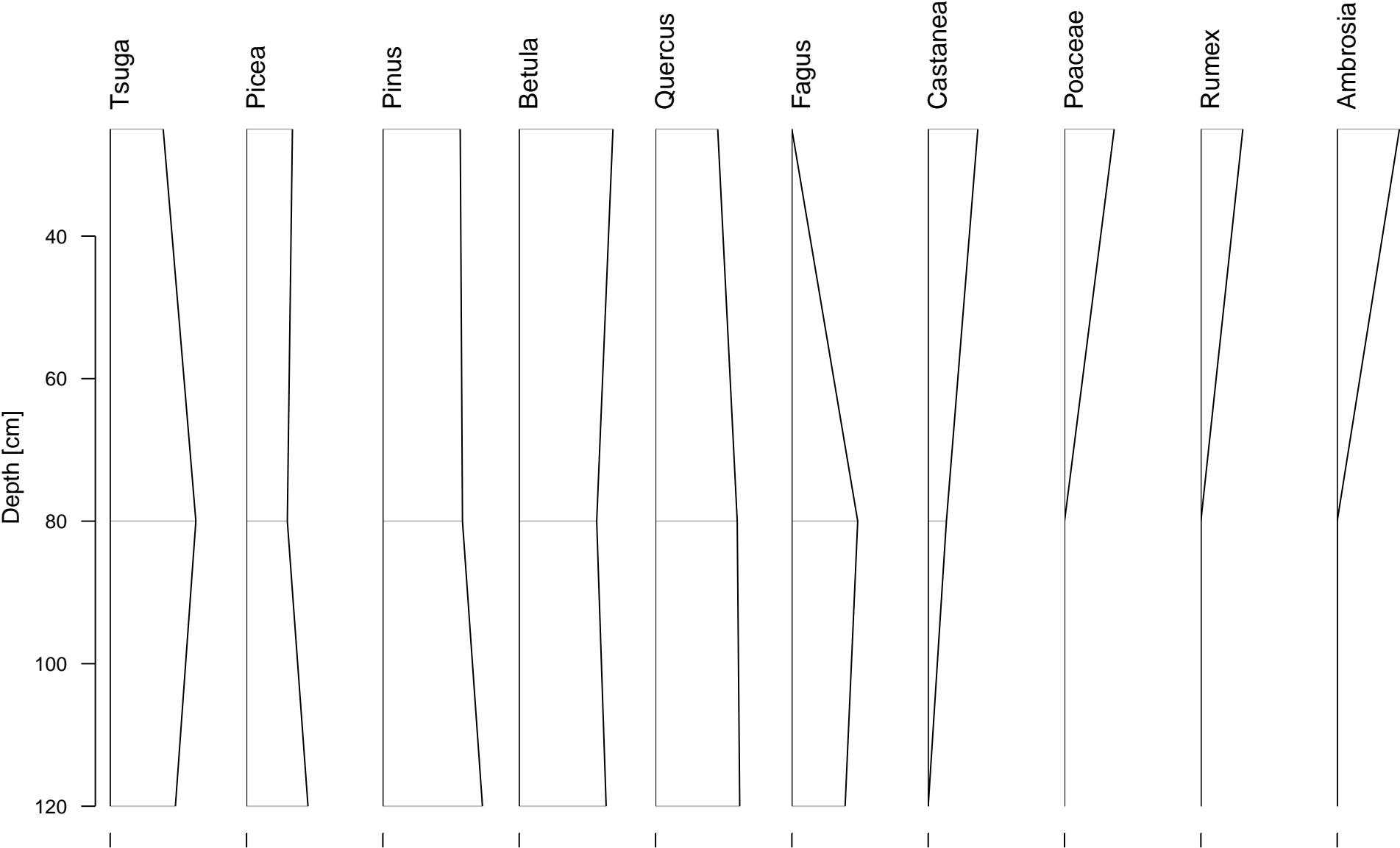


67 Heart Lake    Coord: 73.97W 44.18N




68 Mohawk Pond    Coord: 73.29W 41.81N

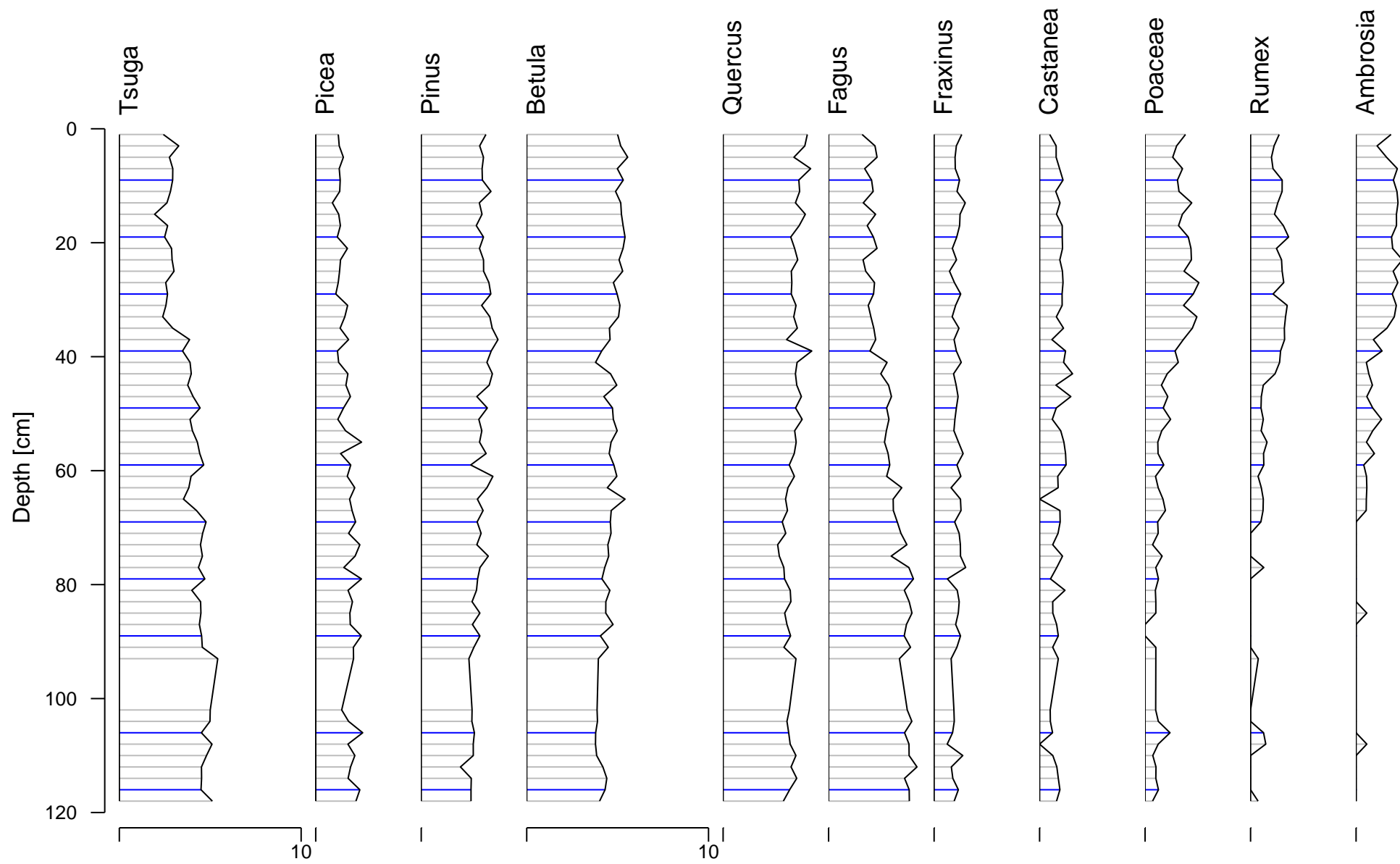




70 Upper Wallface Pond    Coord: 74.05W 44.15N

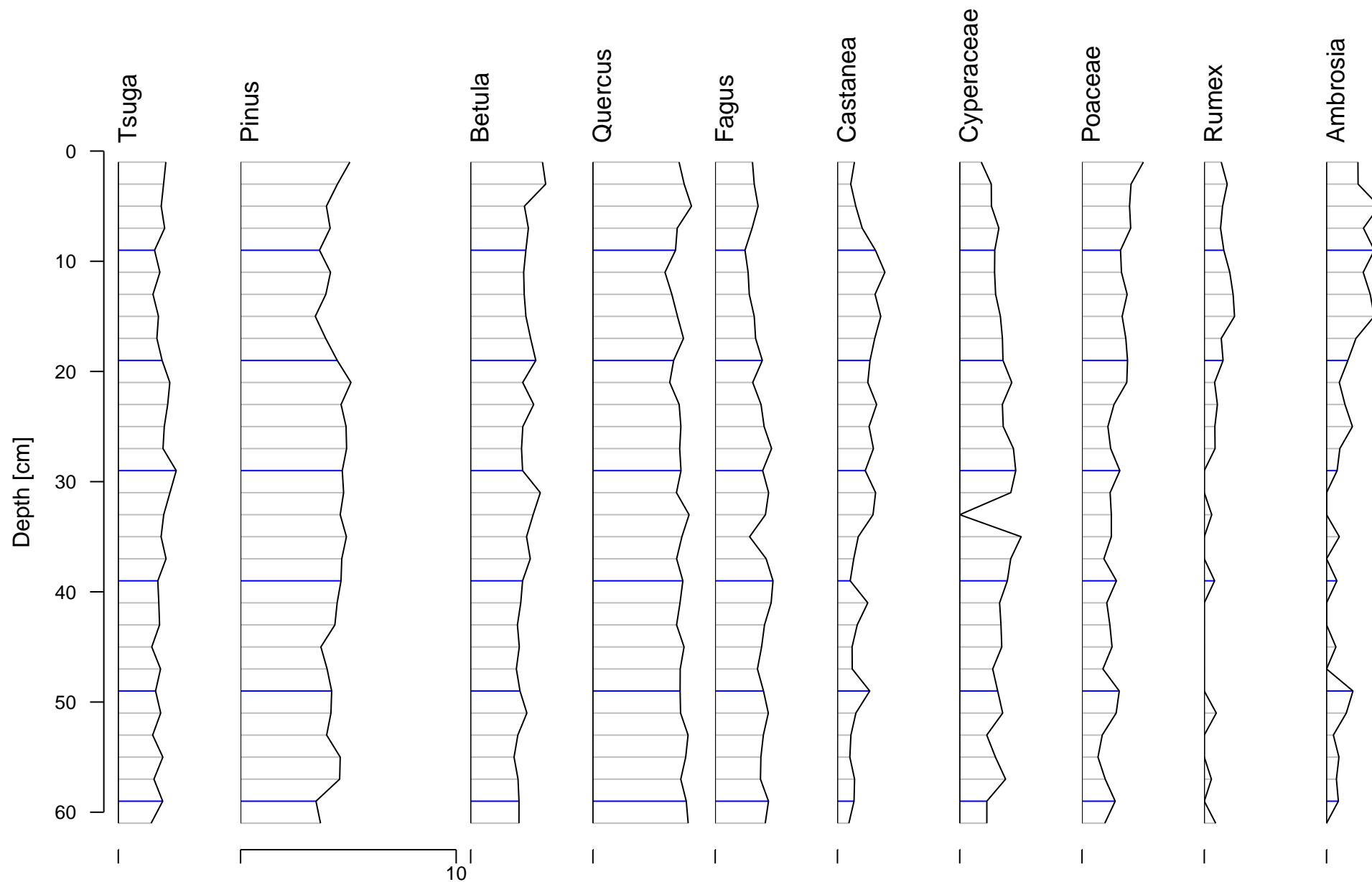


72 Aino Pond    Coord: 71.93W 42.68N

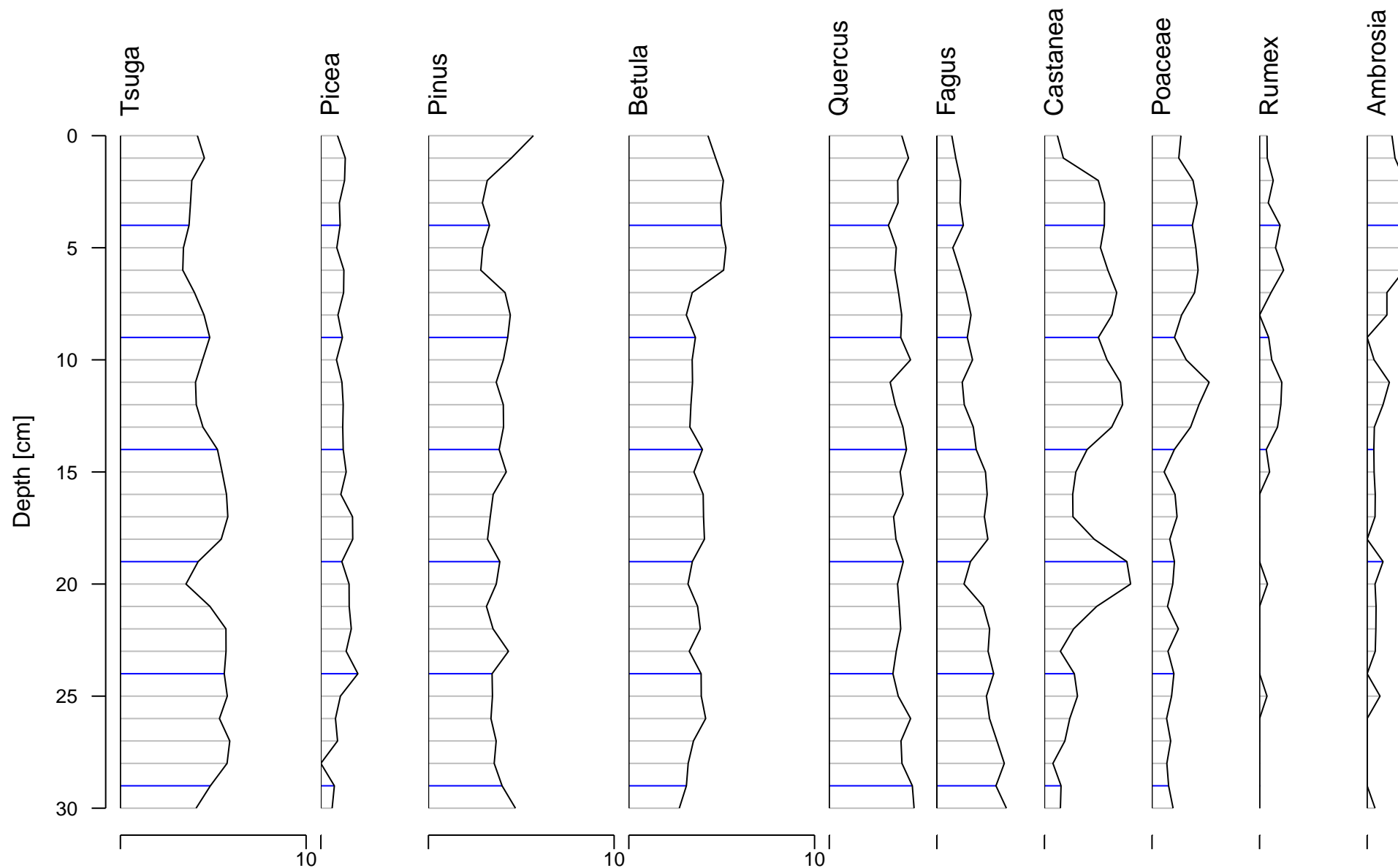




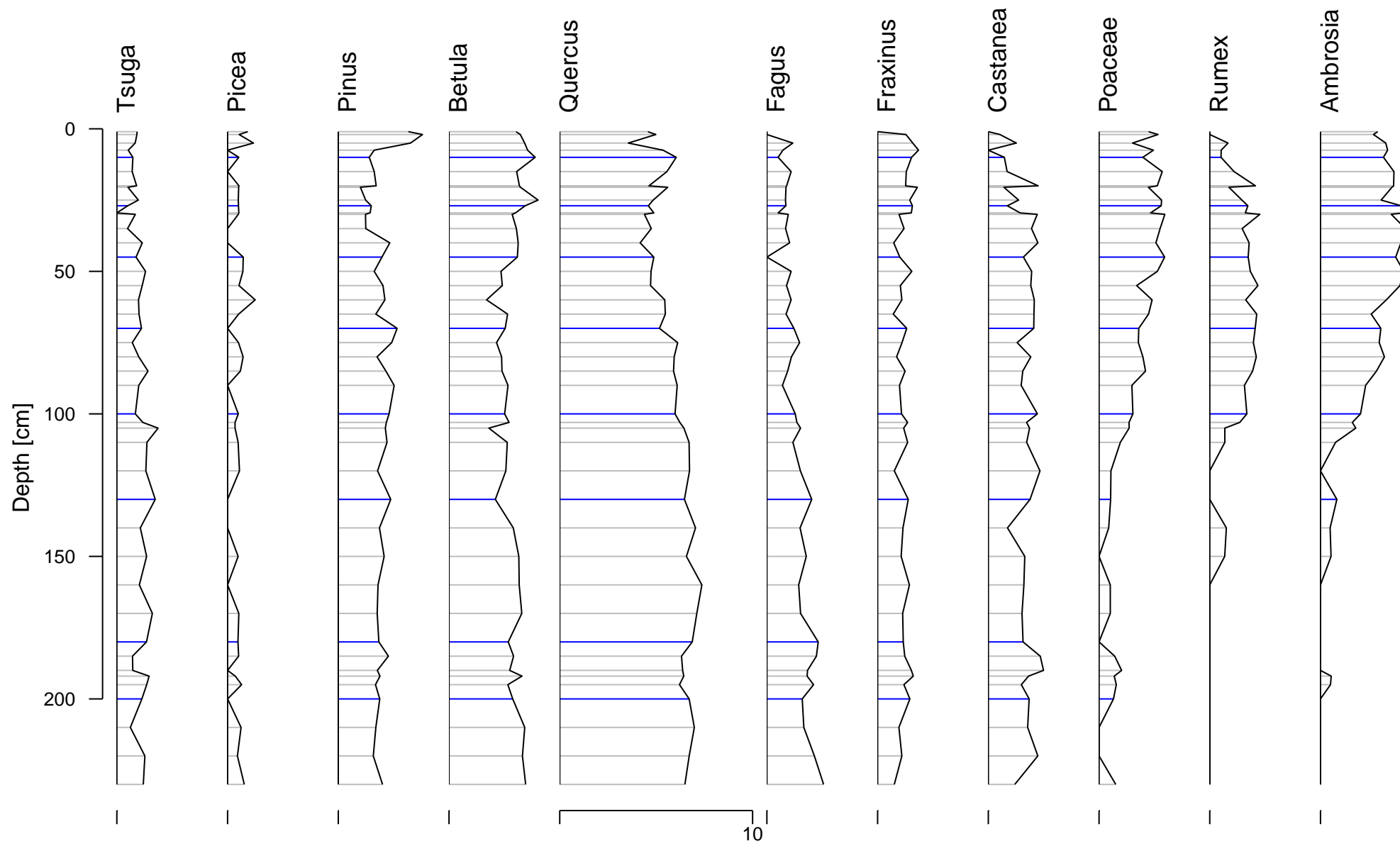
73 Dead Frog Pond    Coord: 72.51W 42.57N

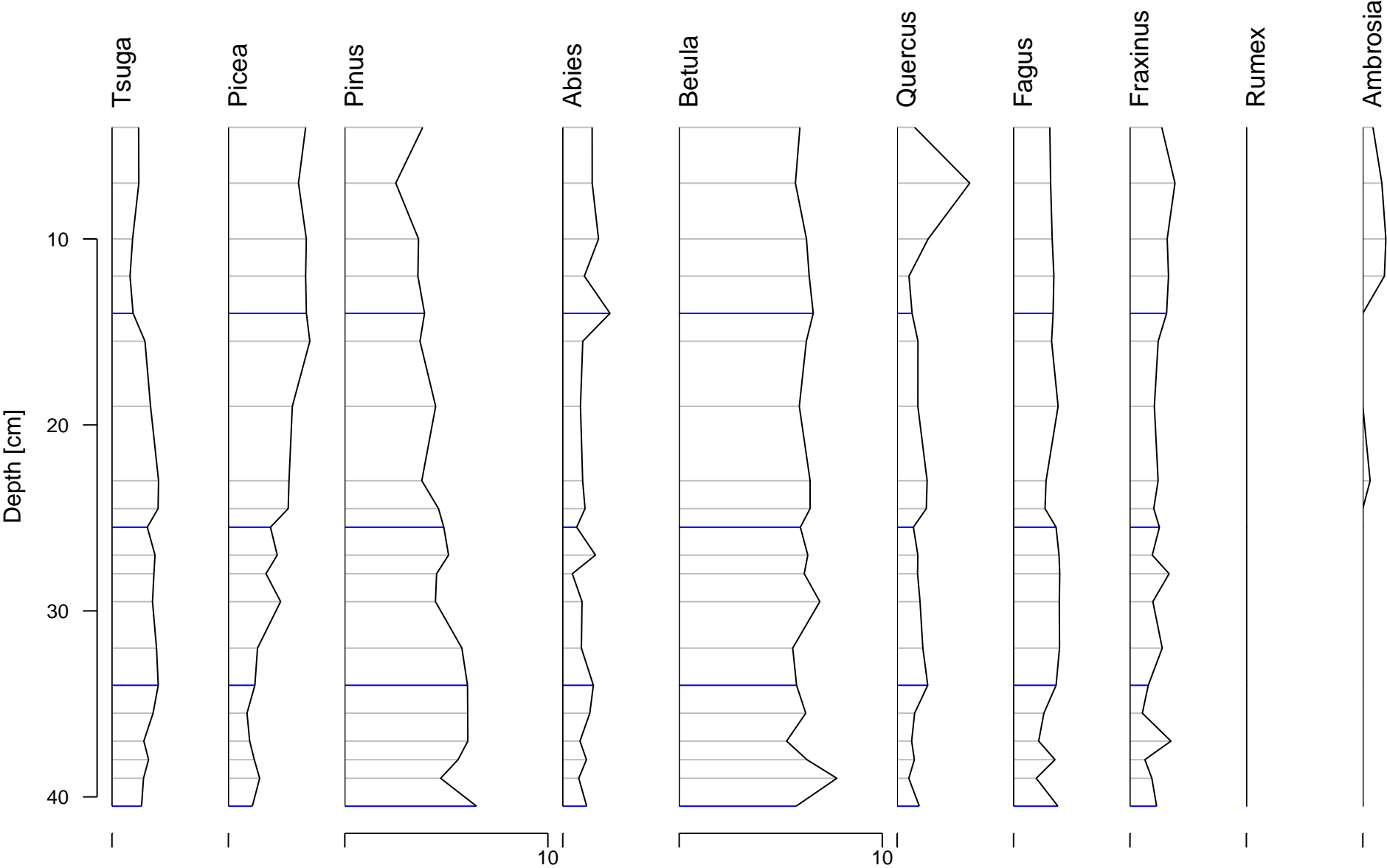


74 Hemlock Hollow    Coord: 72.18W 42.54N

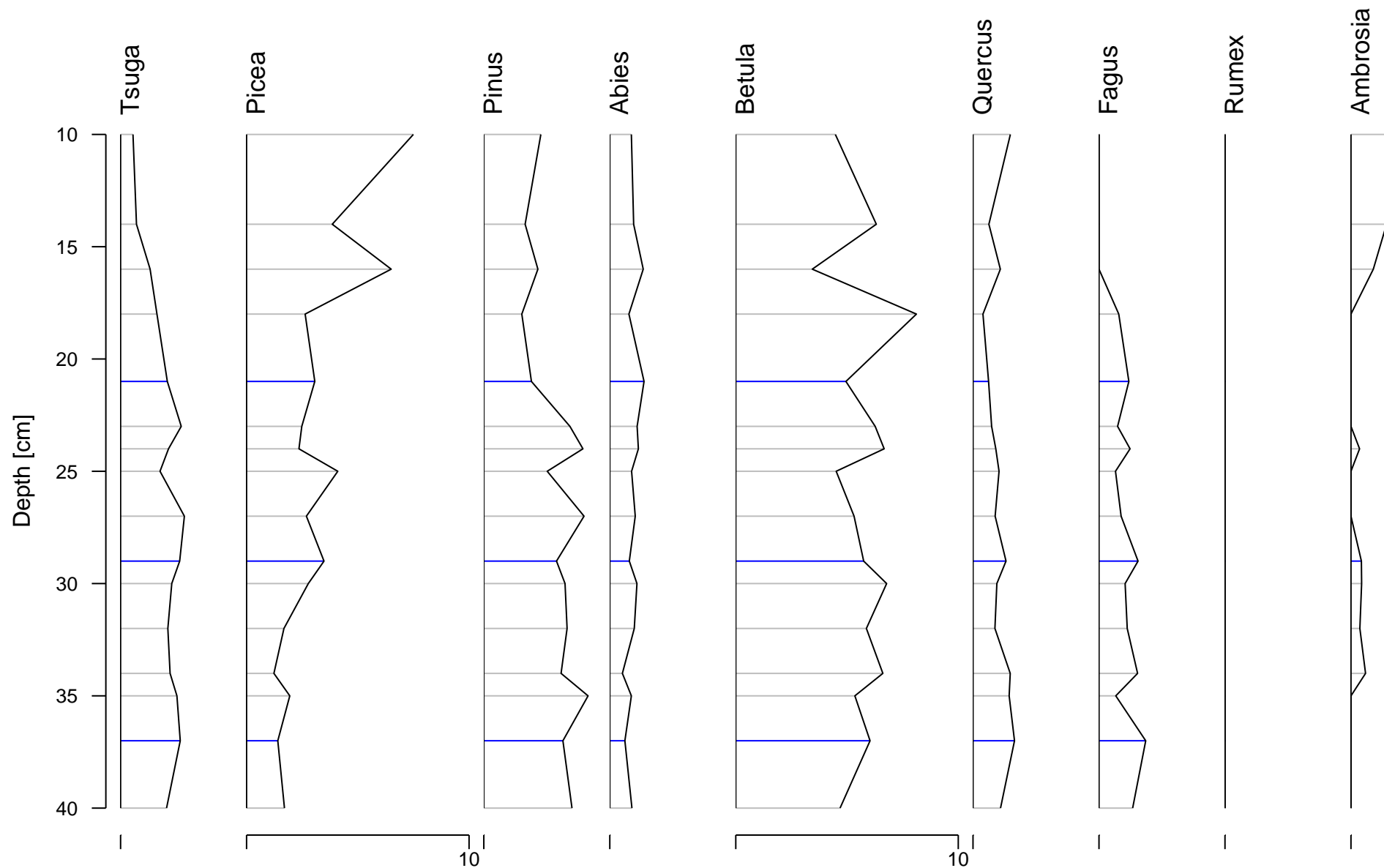


75 Linsley Pond    Coord: 72.78W 41.32N

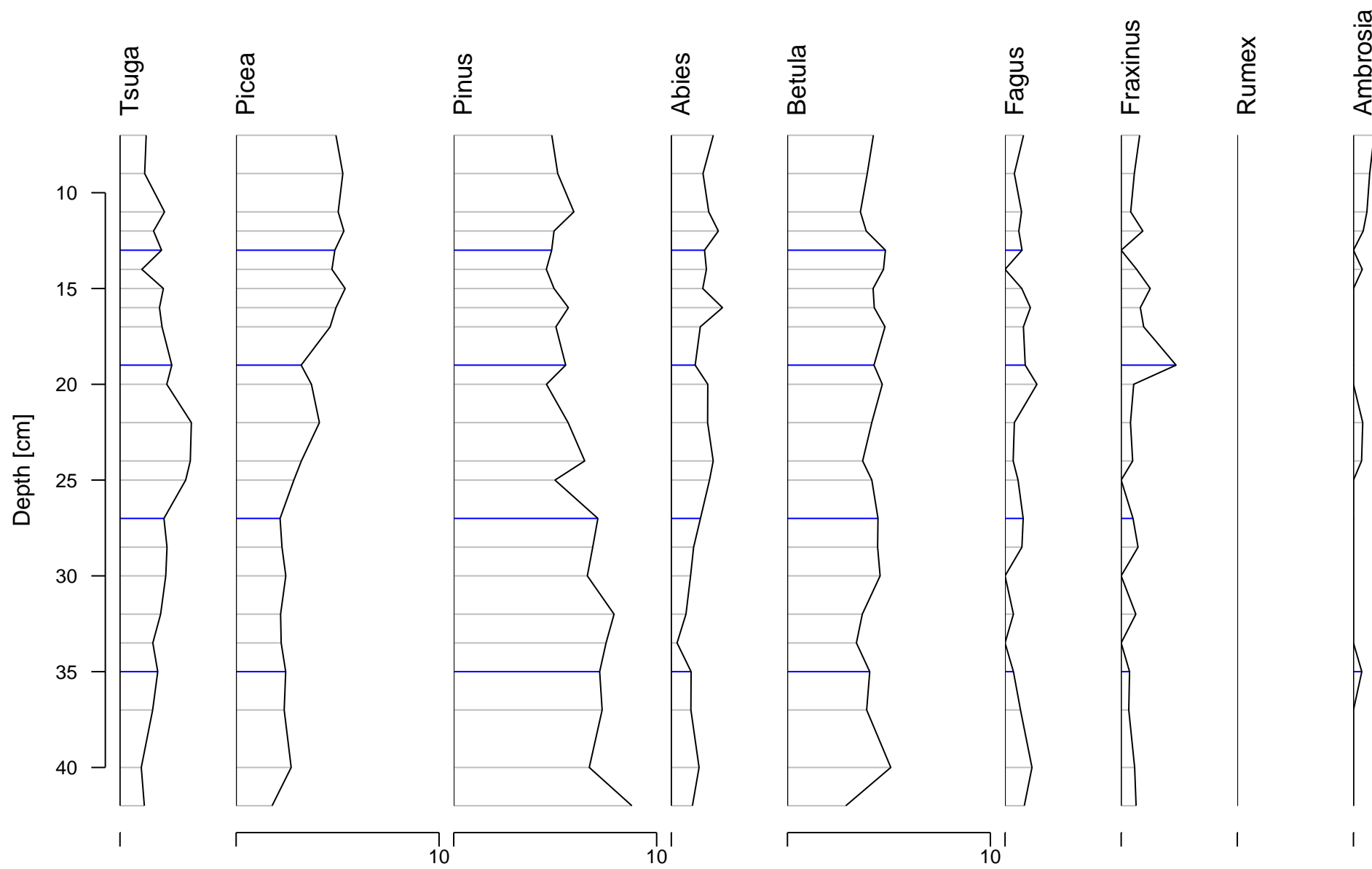




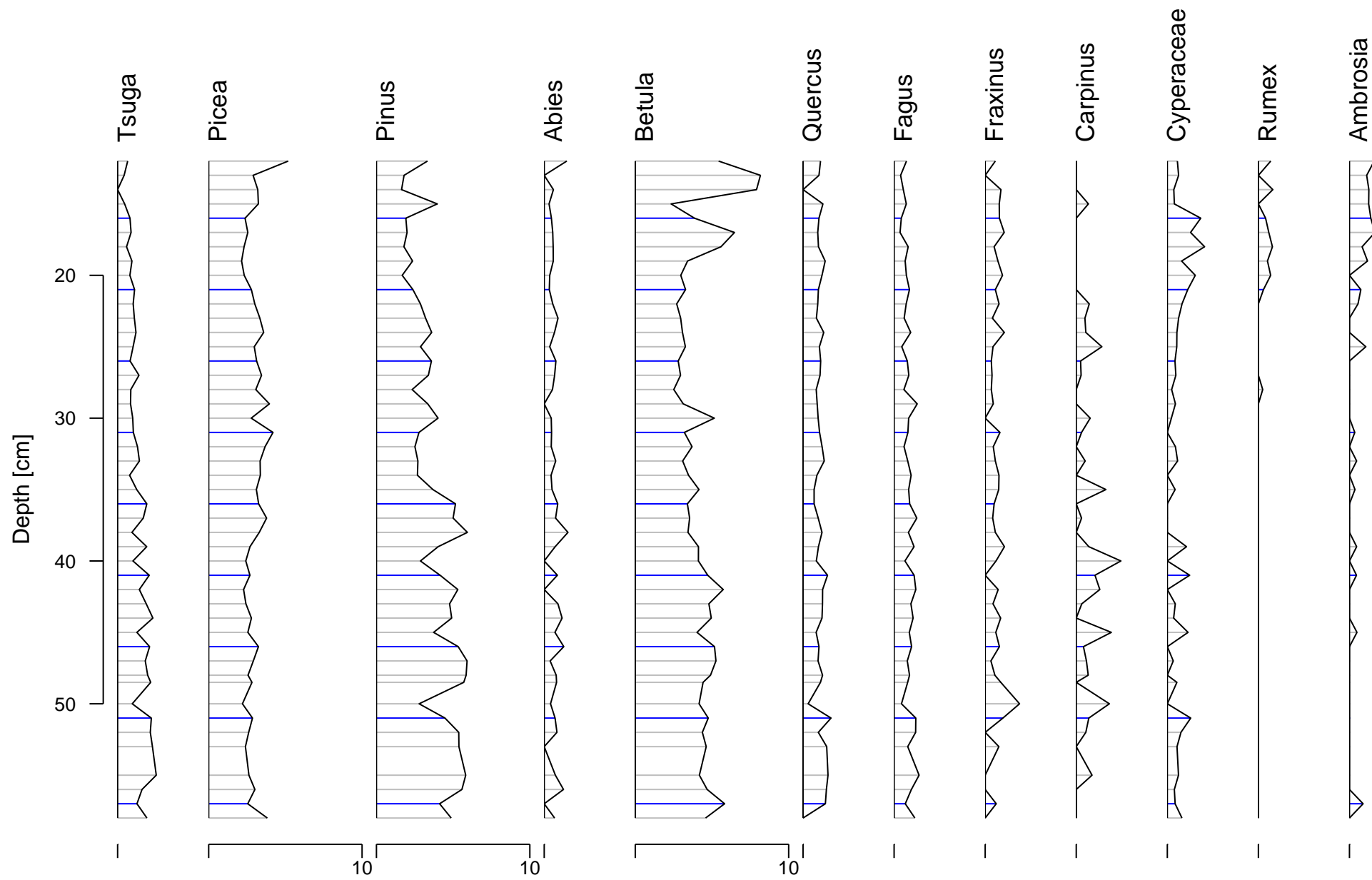
77 Blackwoods Hollow    Coord: 68.22W 44.31N



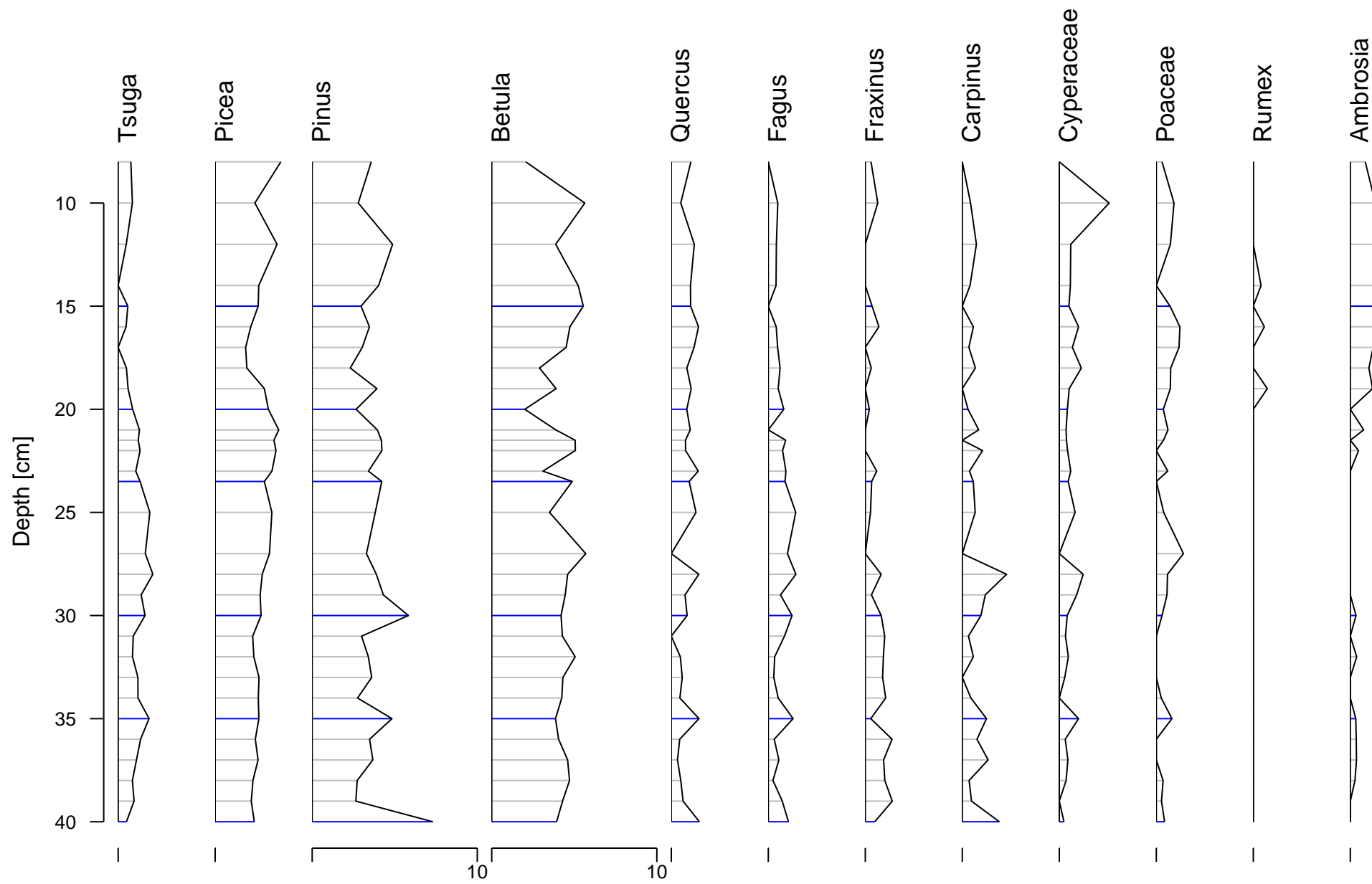
78 Buckley Pond Hollow    Coord: 69.05W 46.33N



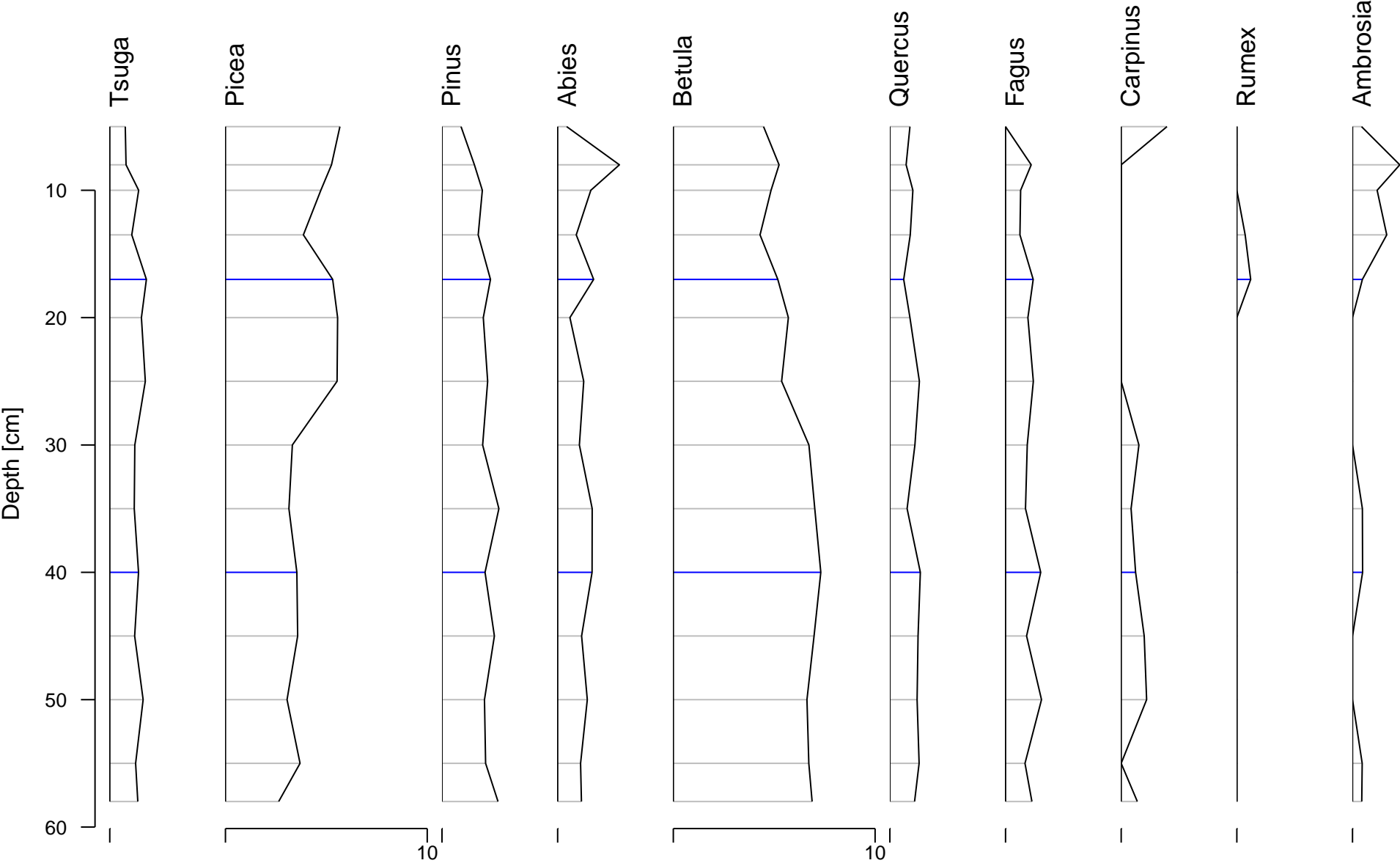
79 Isle au Haut North Hollow    Coord: 68.64W 44.07N



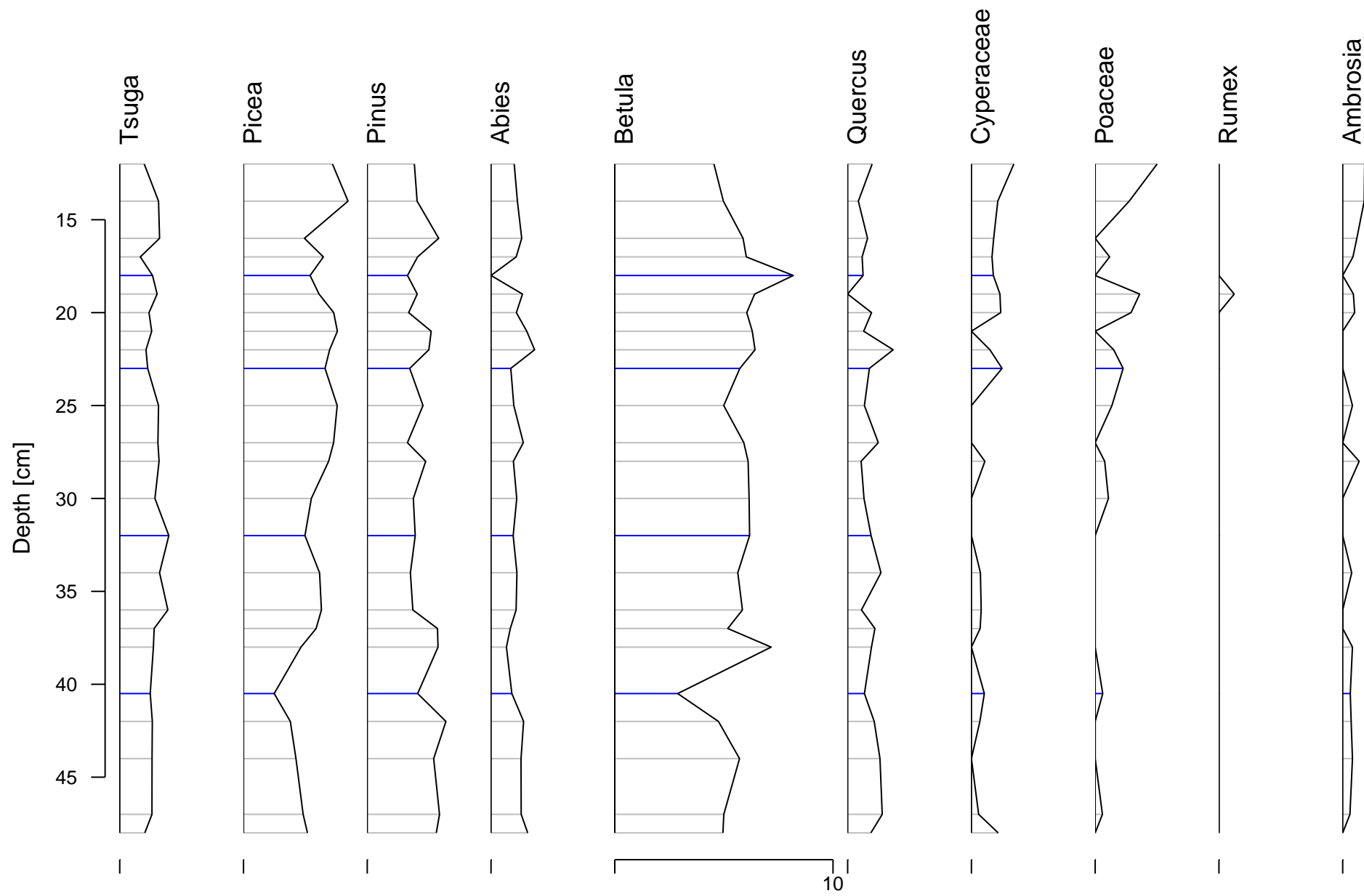
80 Isle au Haut South Hollow    Coord: 68.63W 44.03N



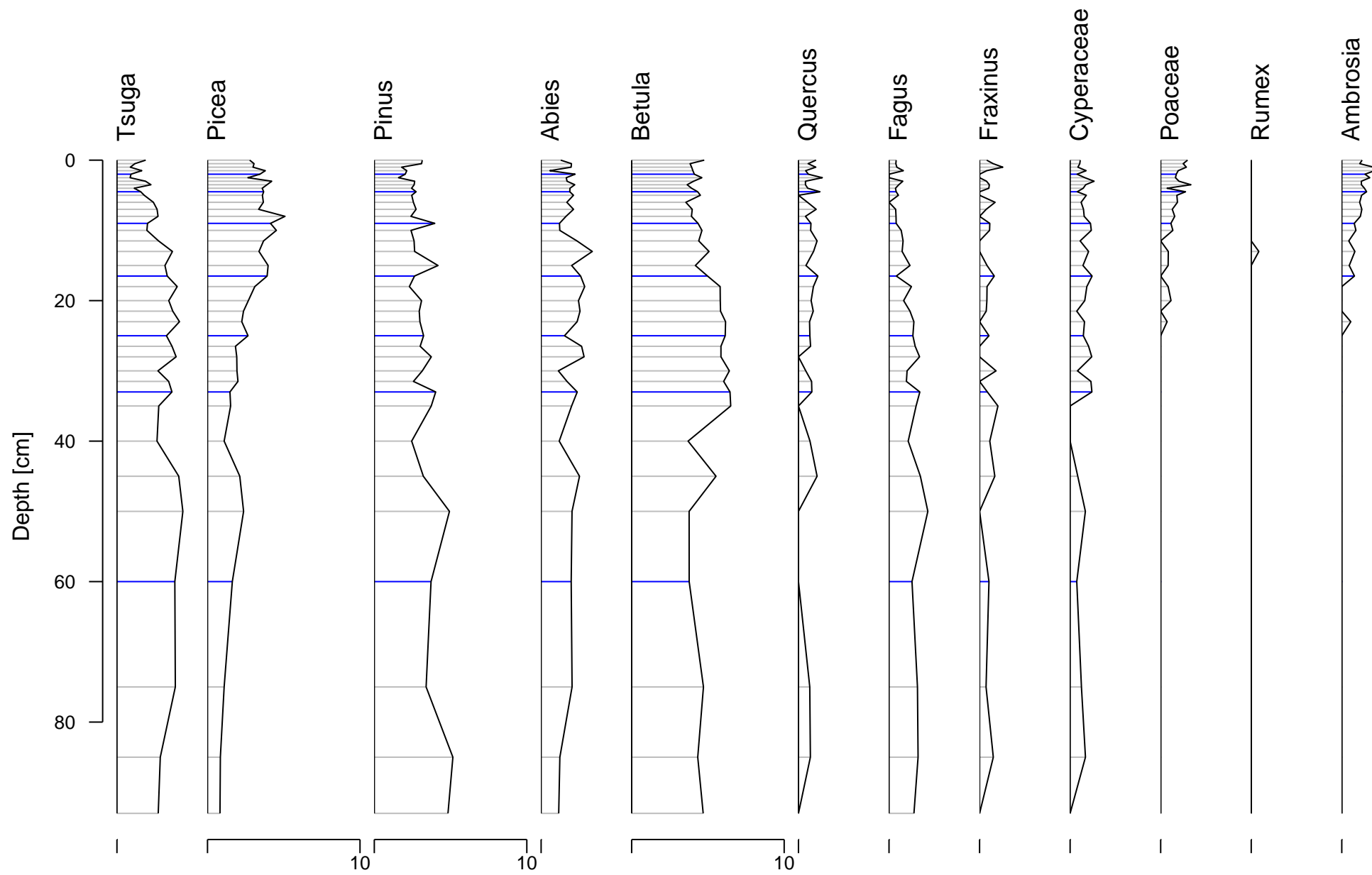




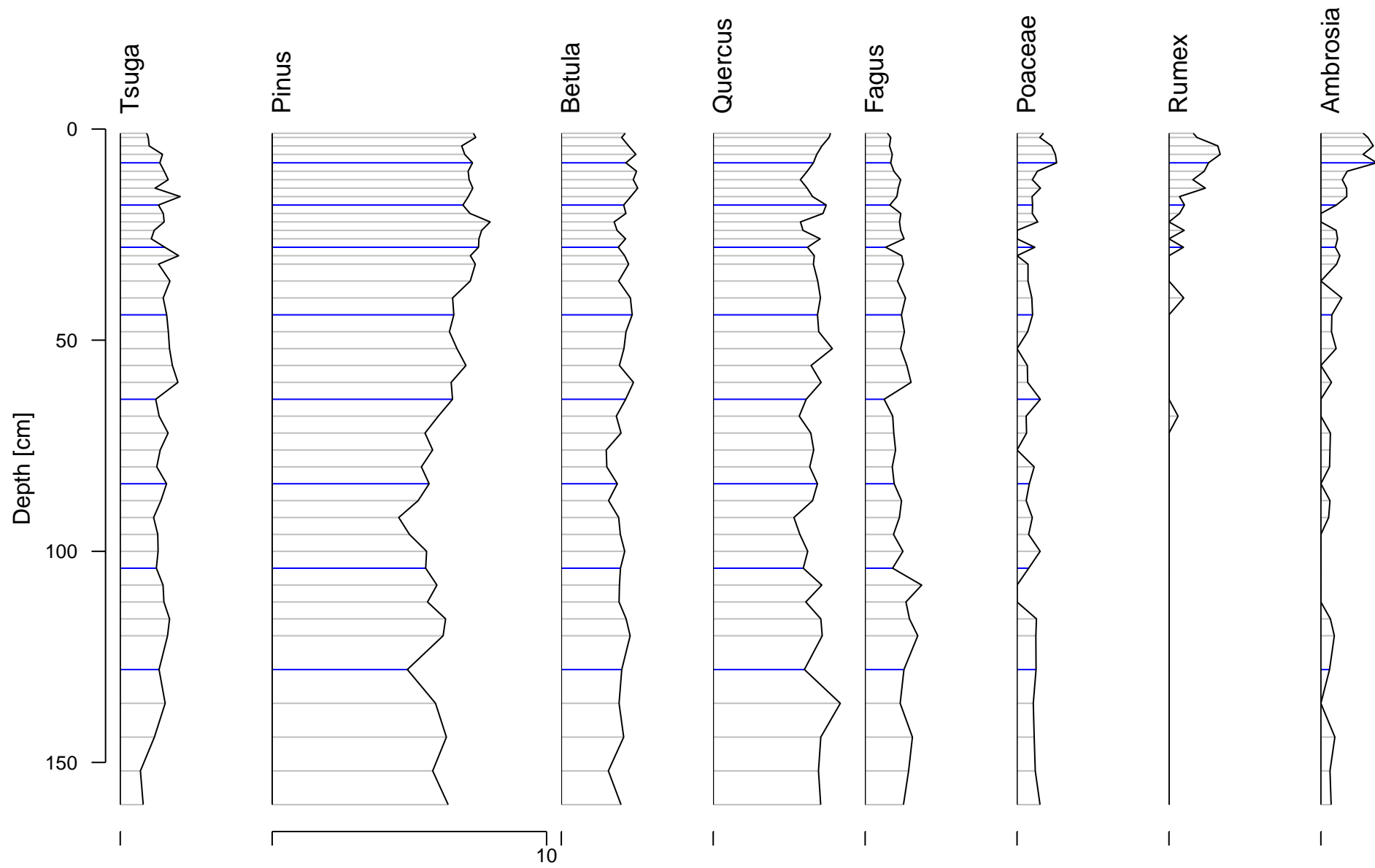
82 Schoodic Peninsula Hollow    Coord: 68.07W 44.37N



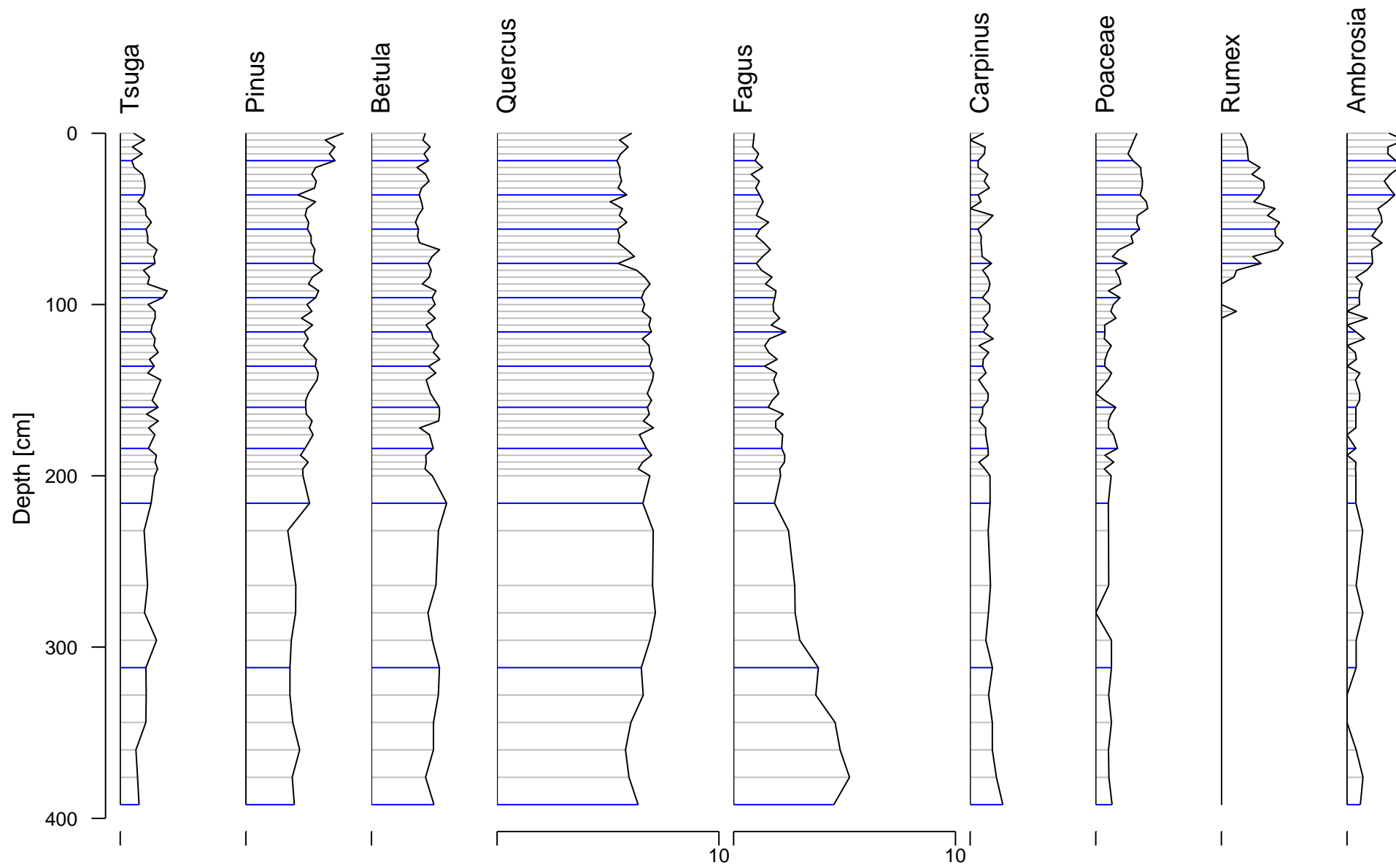
83 South Bog      Coord: 67.2W 44.72N



84 Round Pond    Coord: 70.01W 41.97N

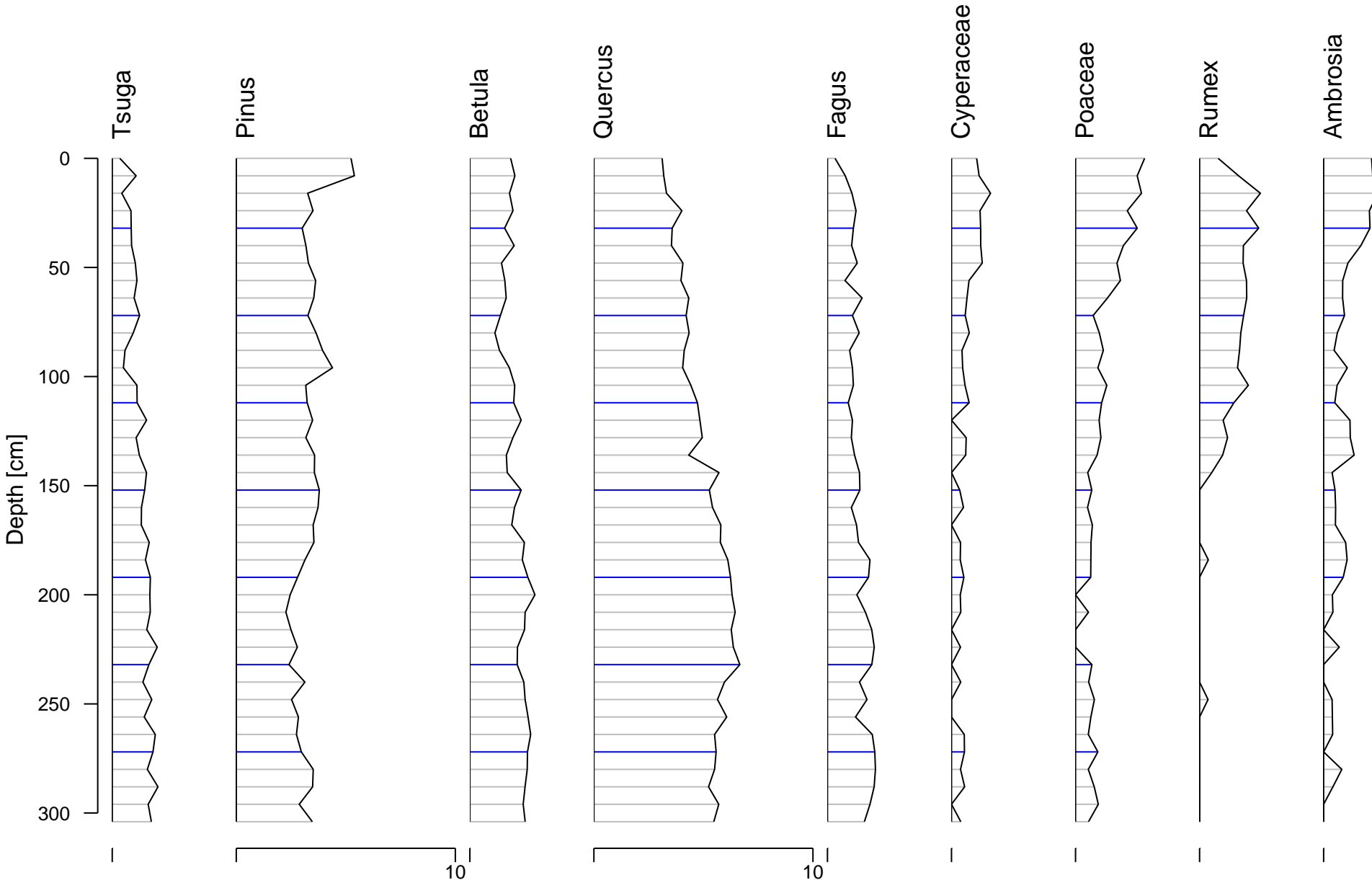


85 Deep Pond    Coord: 69.99W 41.74N

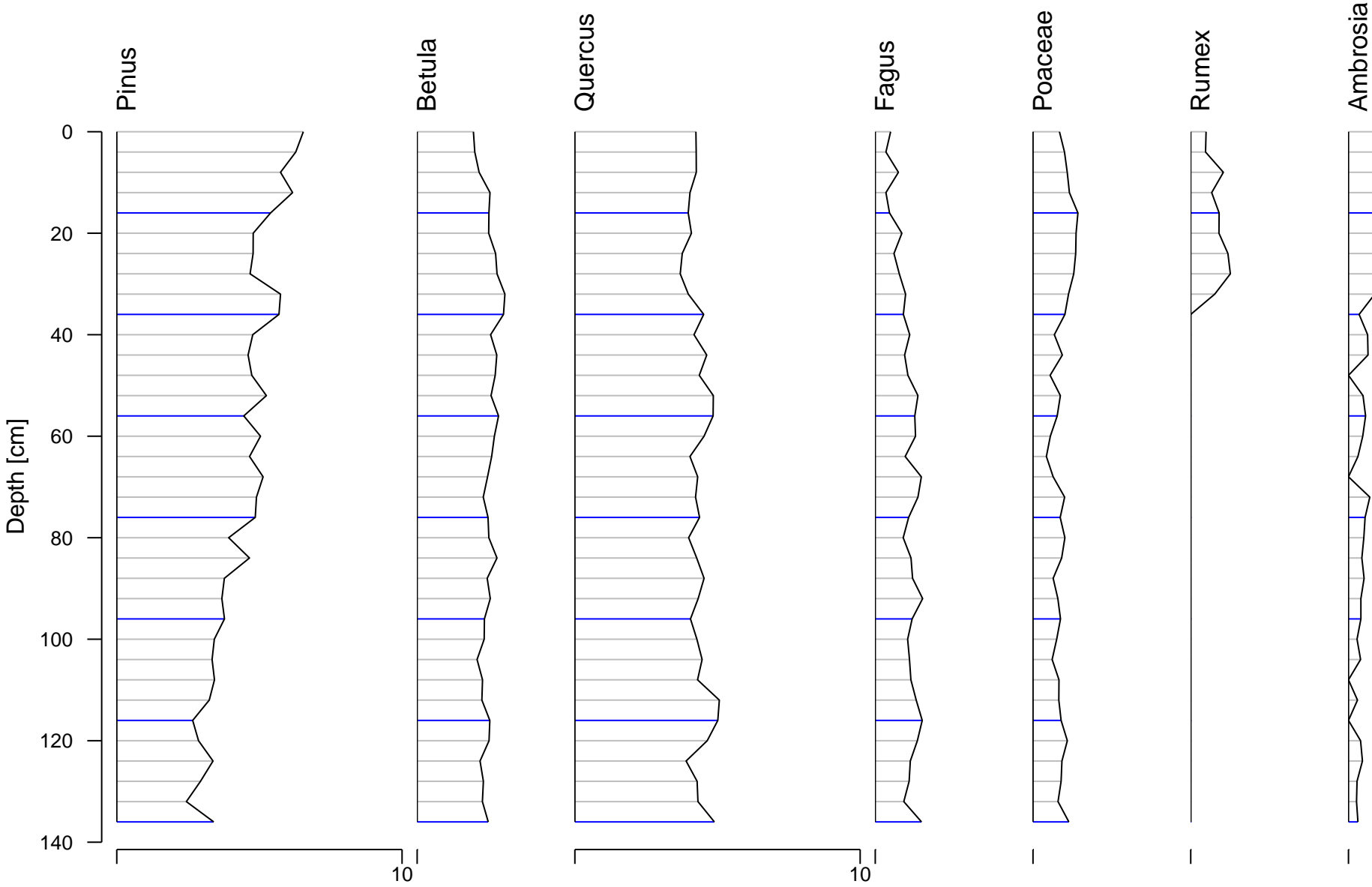


## 86 Icehouse Pond

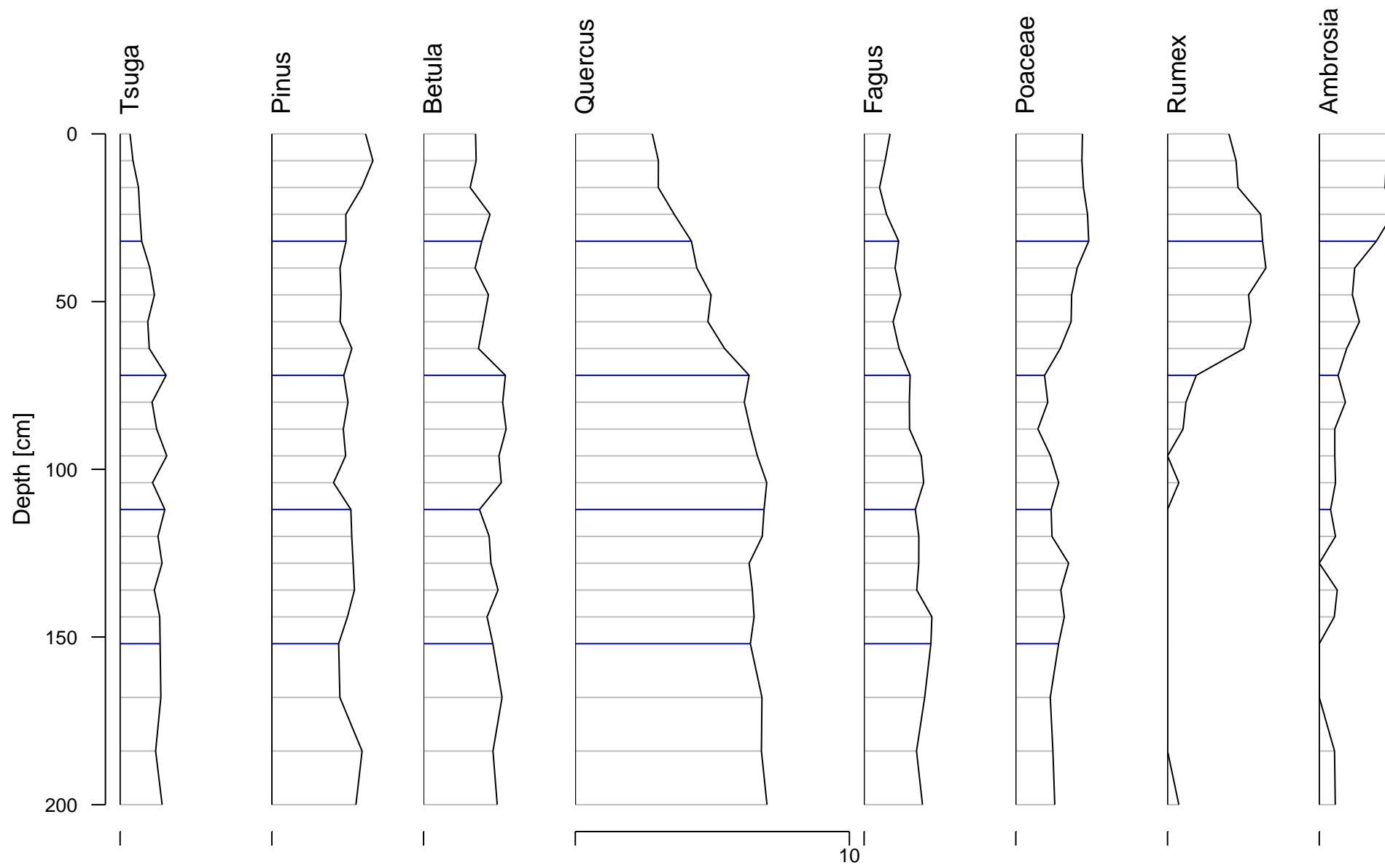
Coord: 69.96W 41.8N



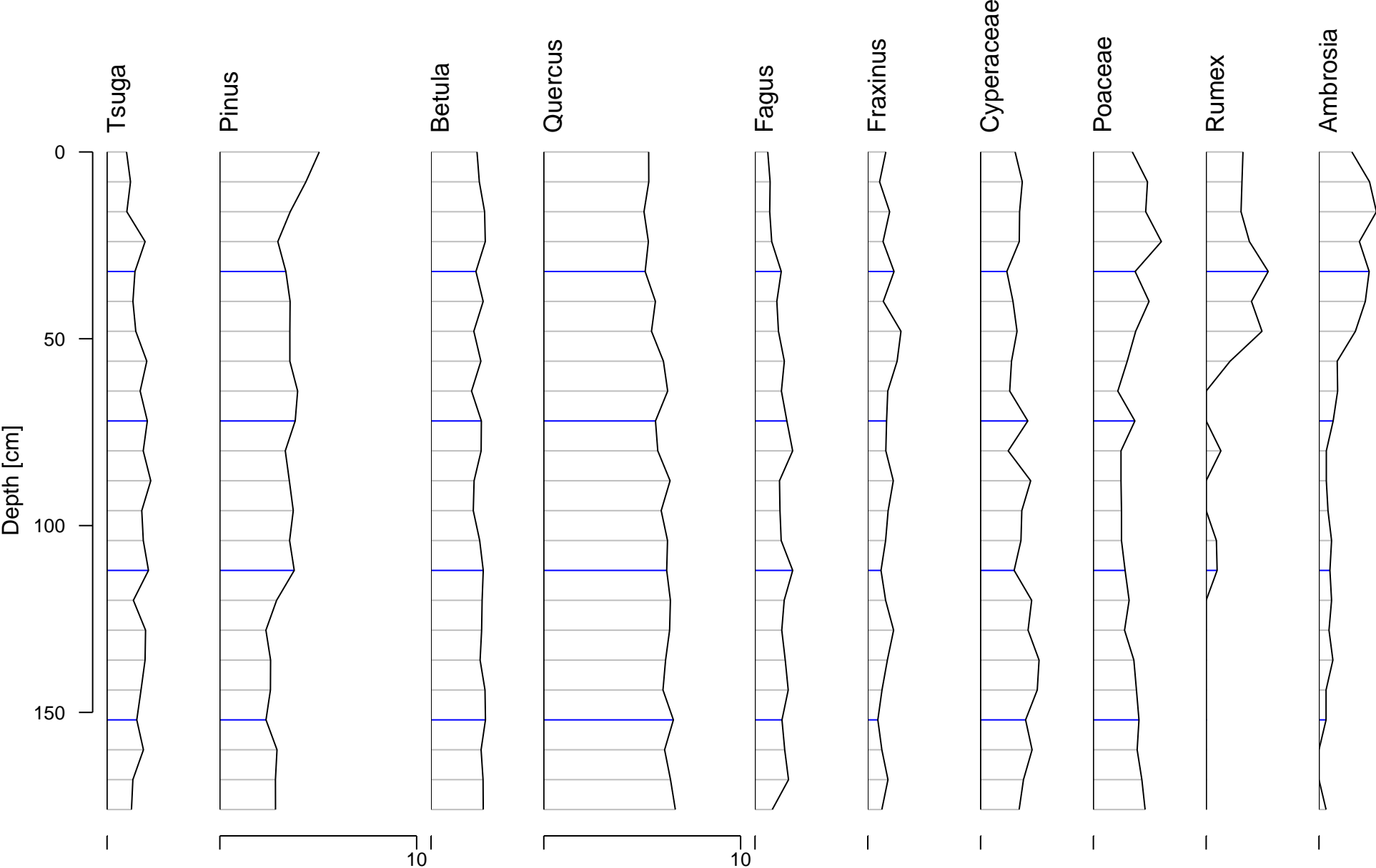
87 Eagle Pond      Coord: 70.14W 41.7N



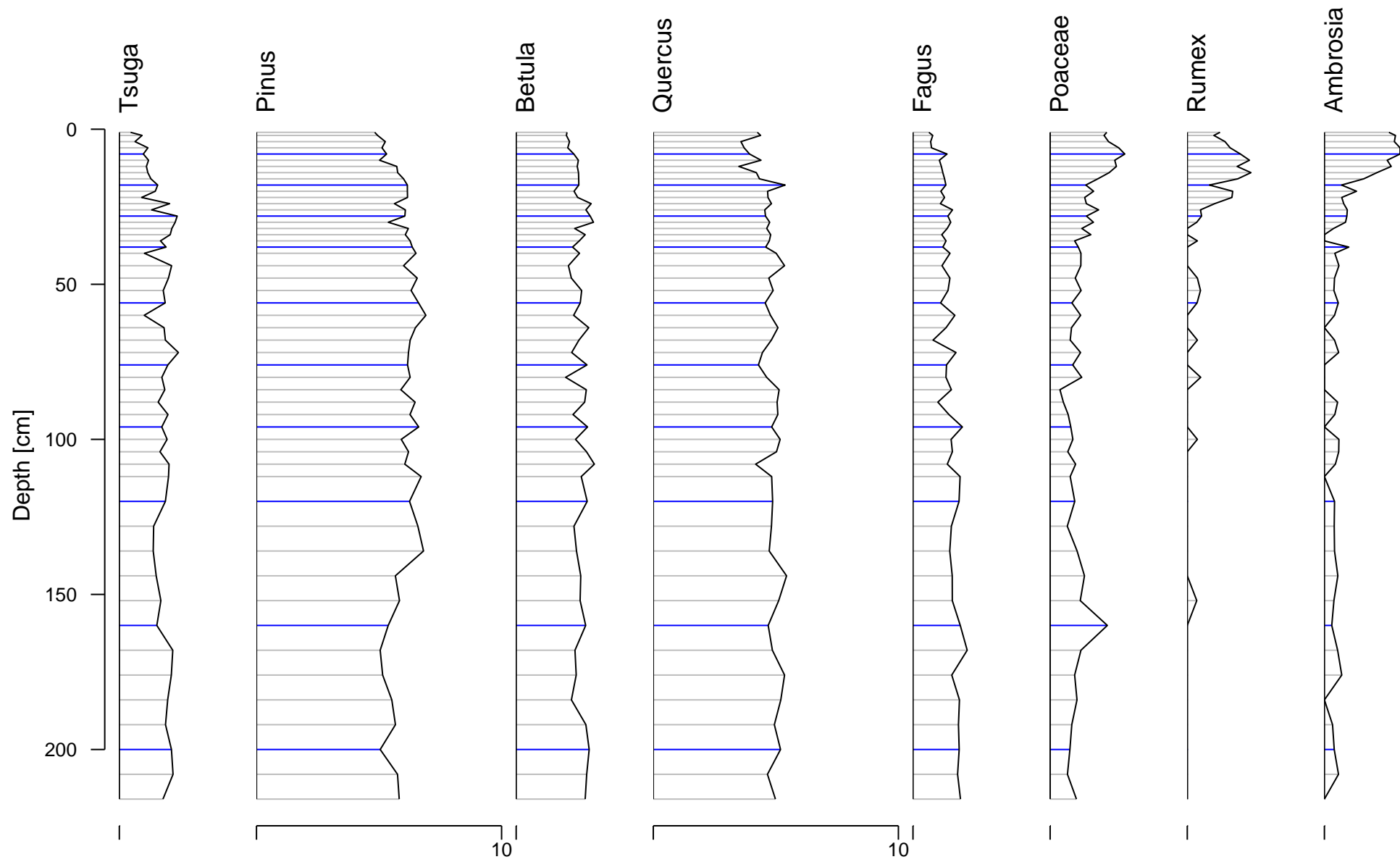
88 Jemima Pond    Coord: 69.98W 41.83N



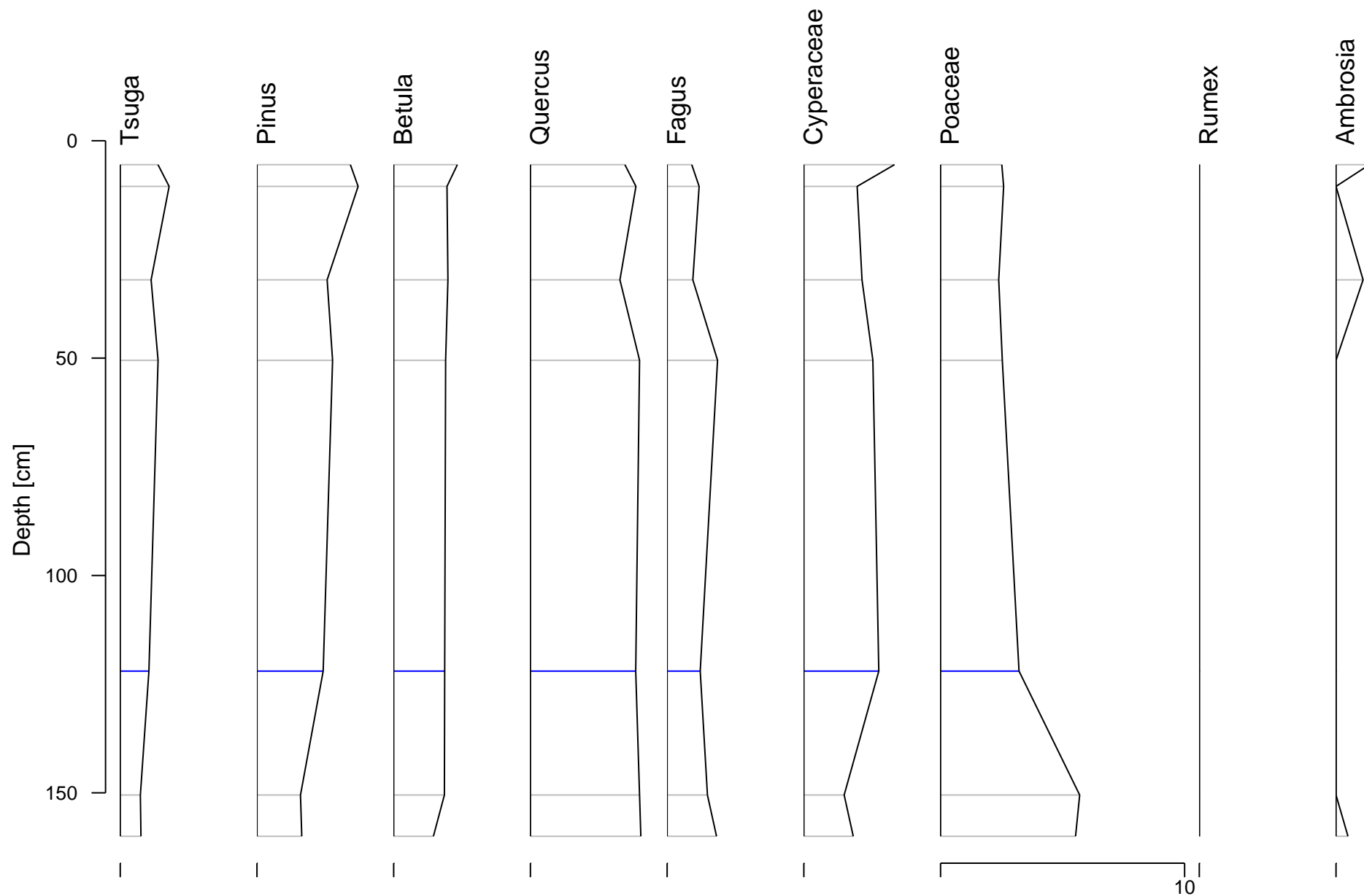




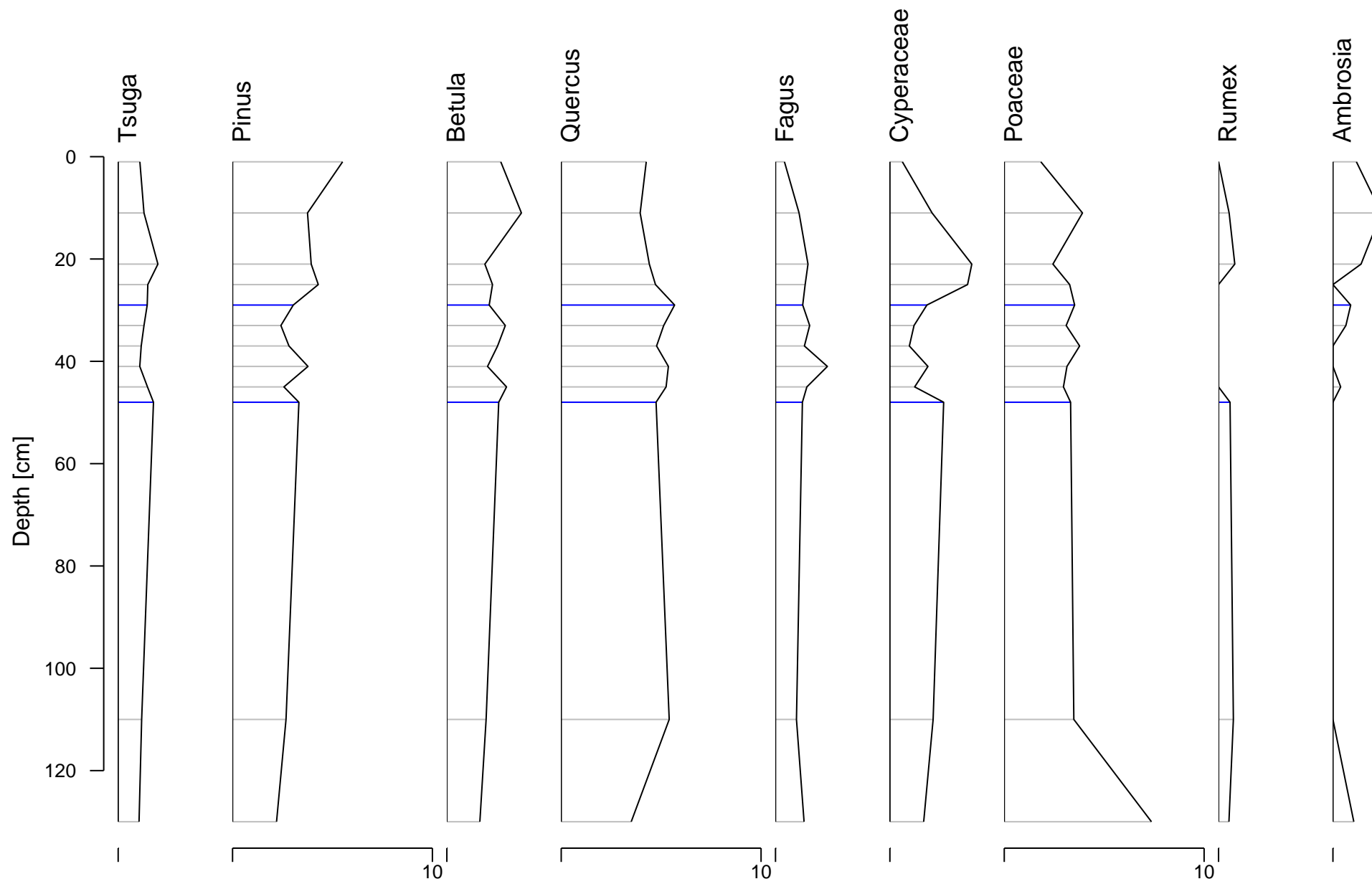
90 Fresh Pond    Coord: 70.53W 41.59N




91 Makepeace Cedar Swamp    Coord: 70.76W 41.94N

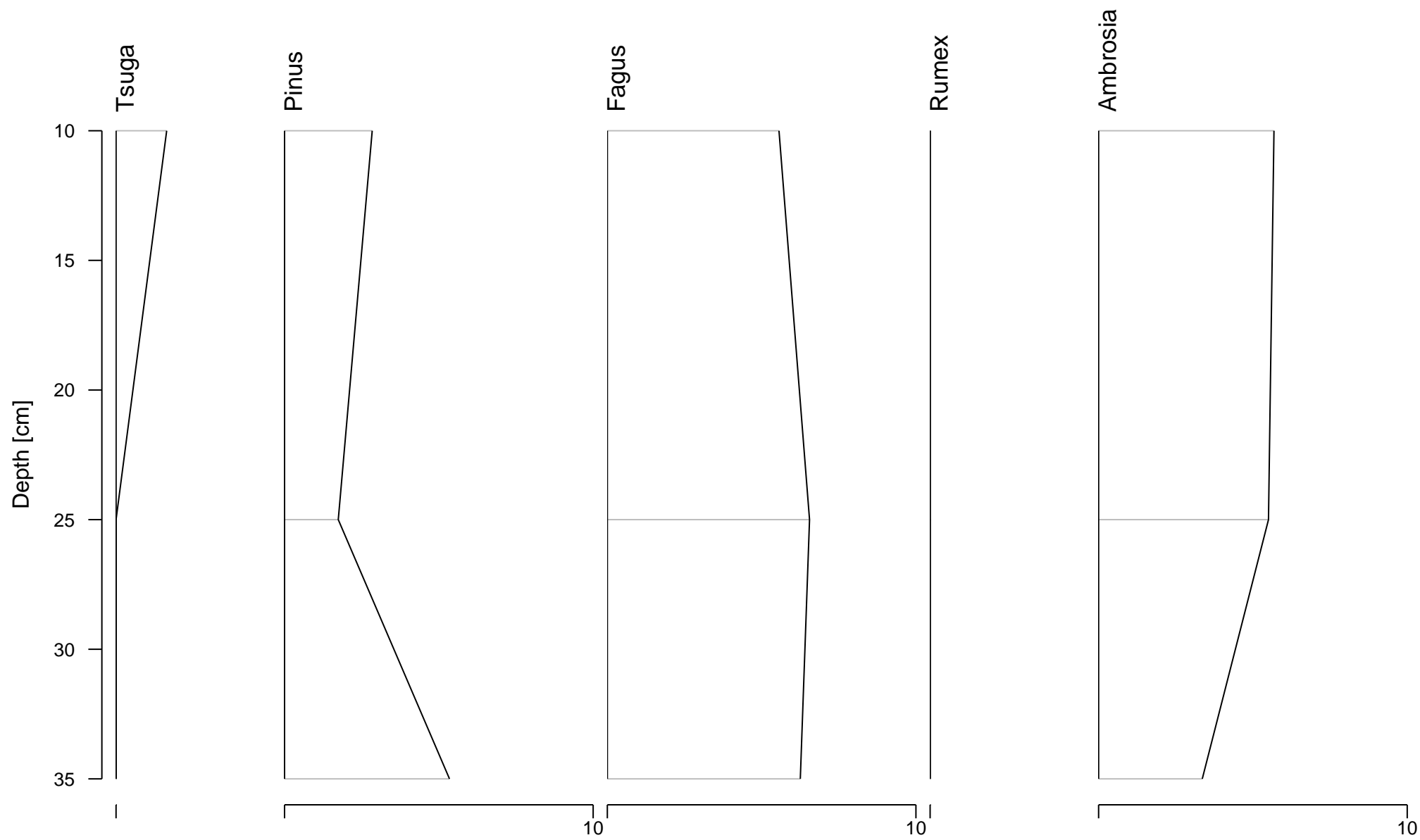


92 Makepeace Cedar Swamp    Coord: 70.76W 41.94N

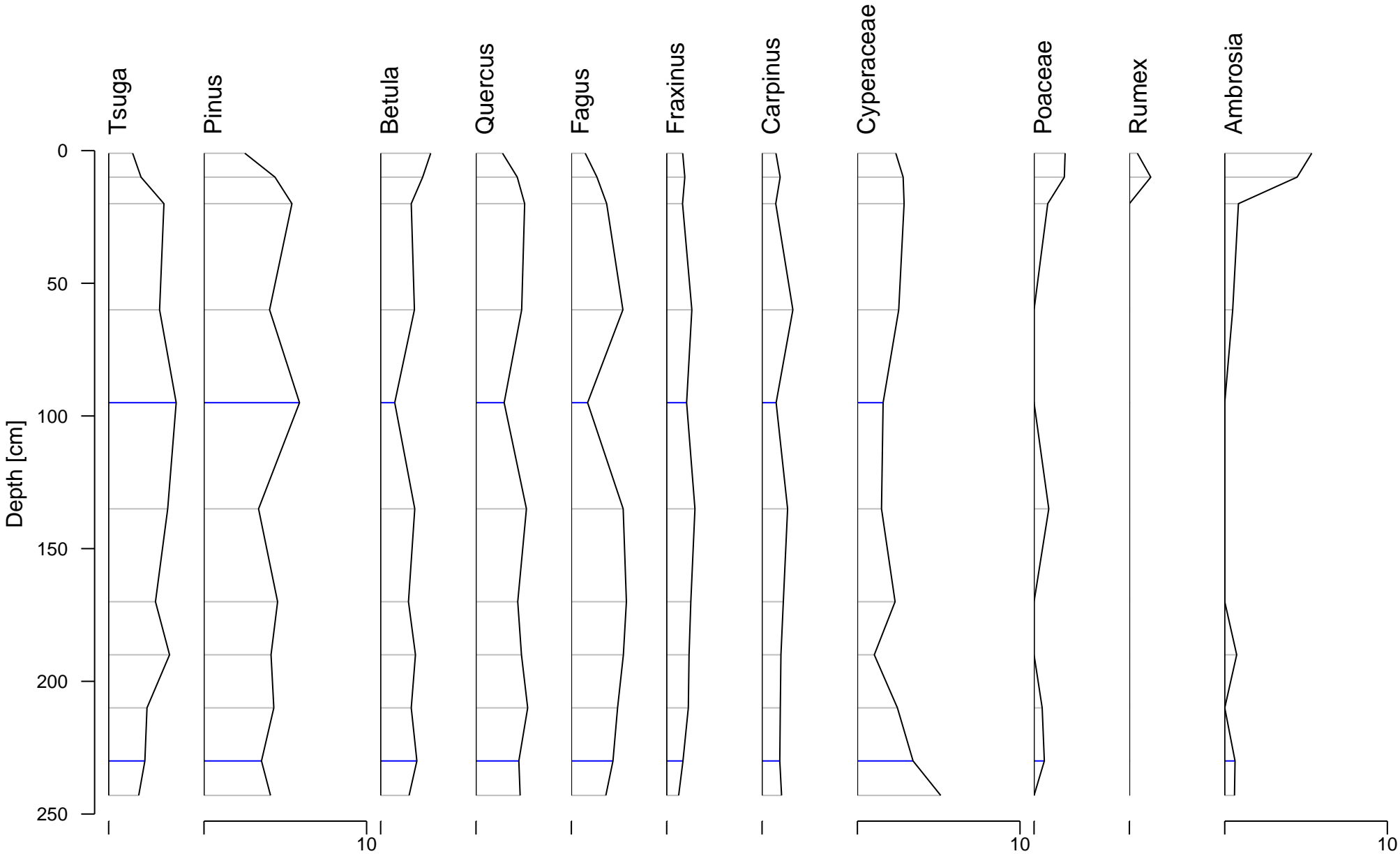


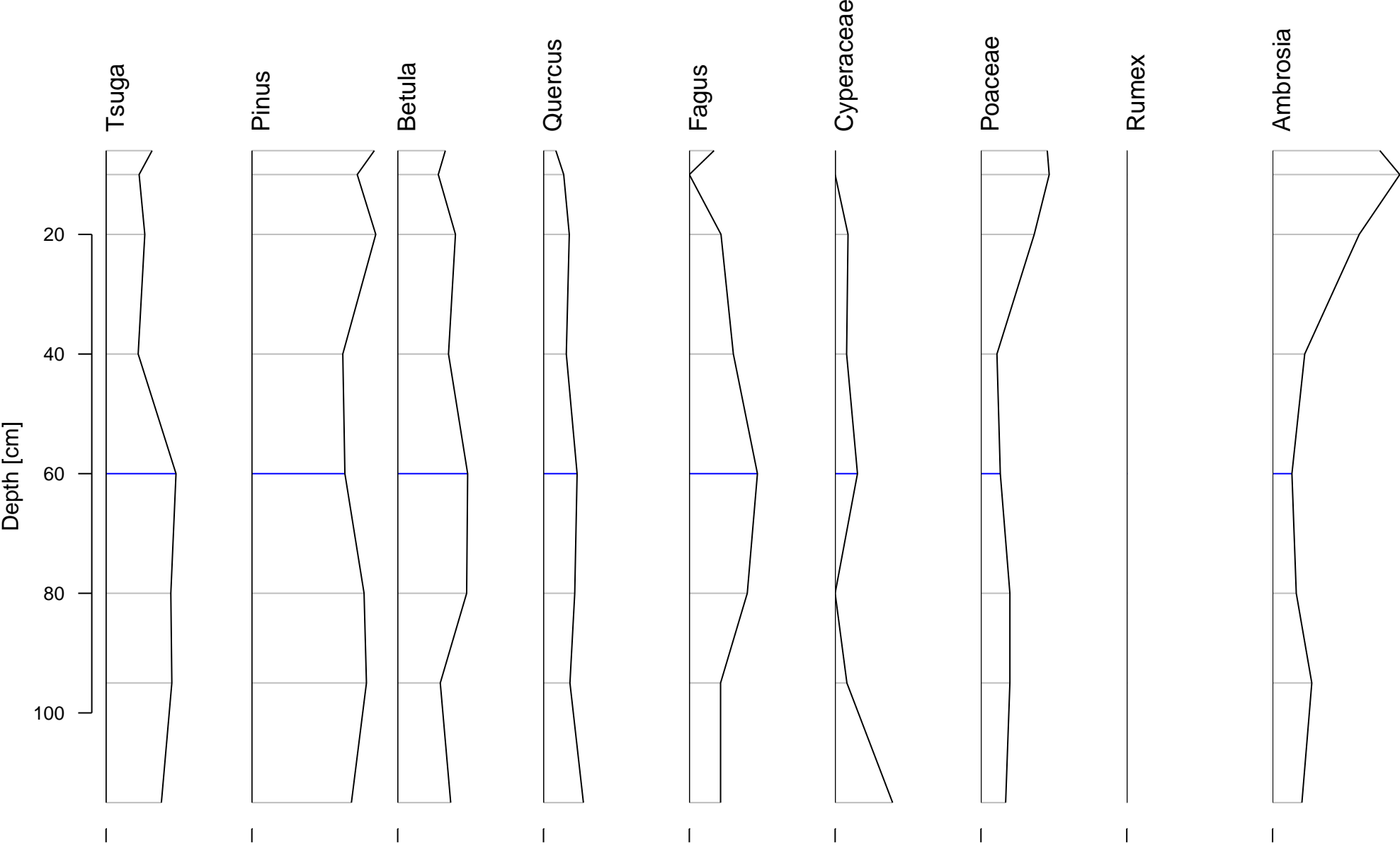


94 South Dansville Buried Peat    Coord: 77.64W 42.49N



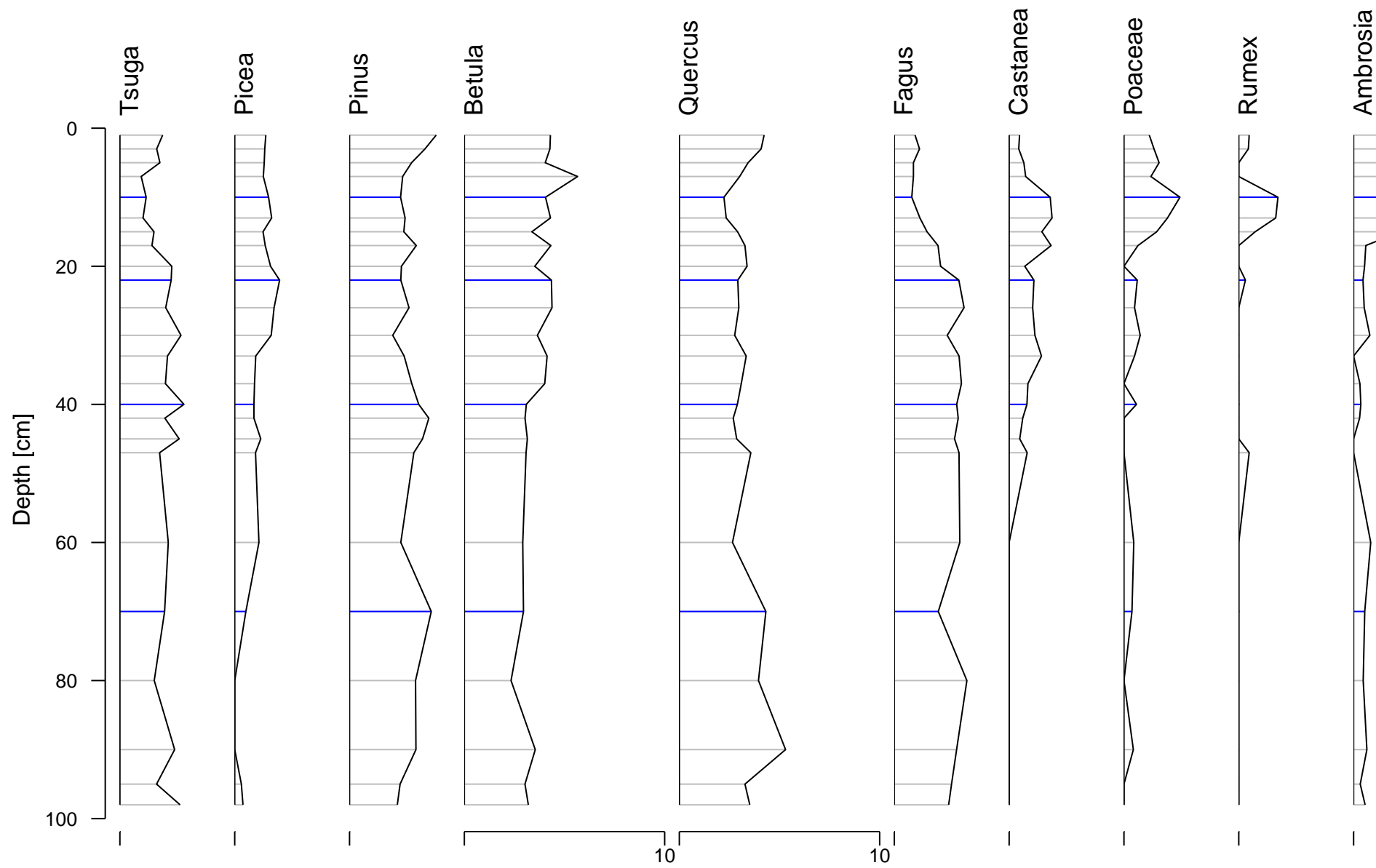
95 Byron–Bergen Swamp (Site 2) Coord: 78W 43.1N



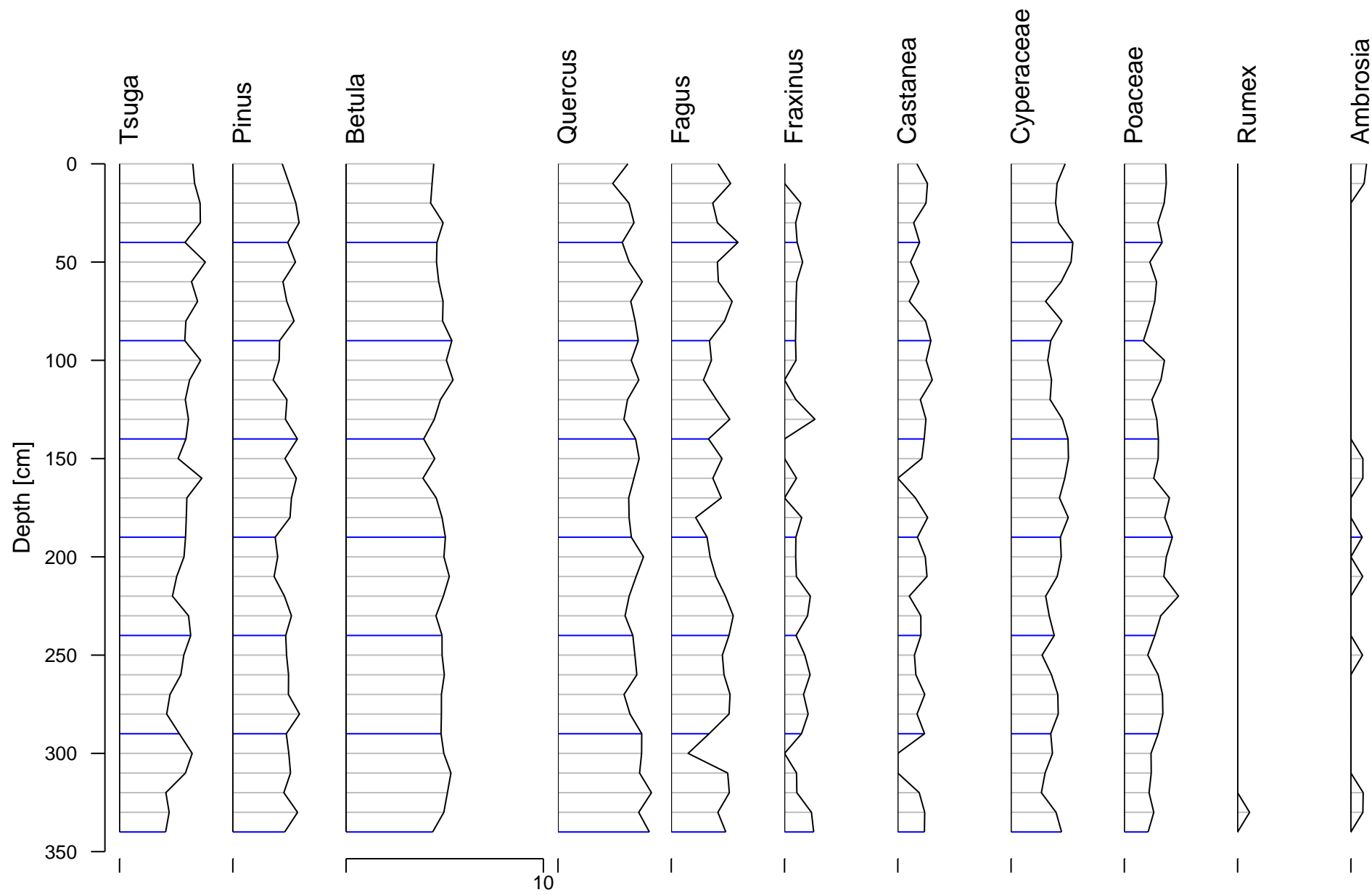


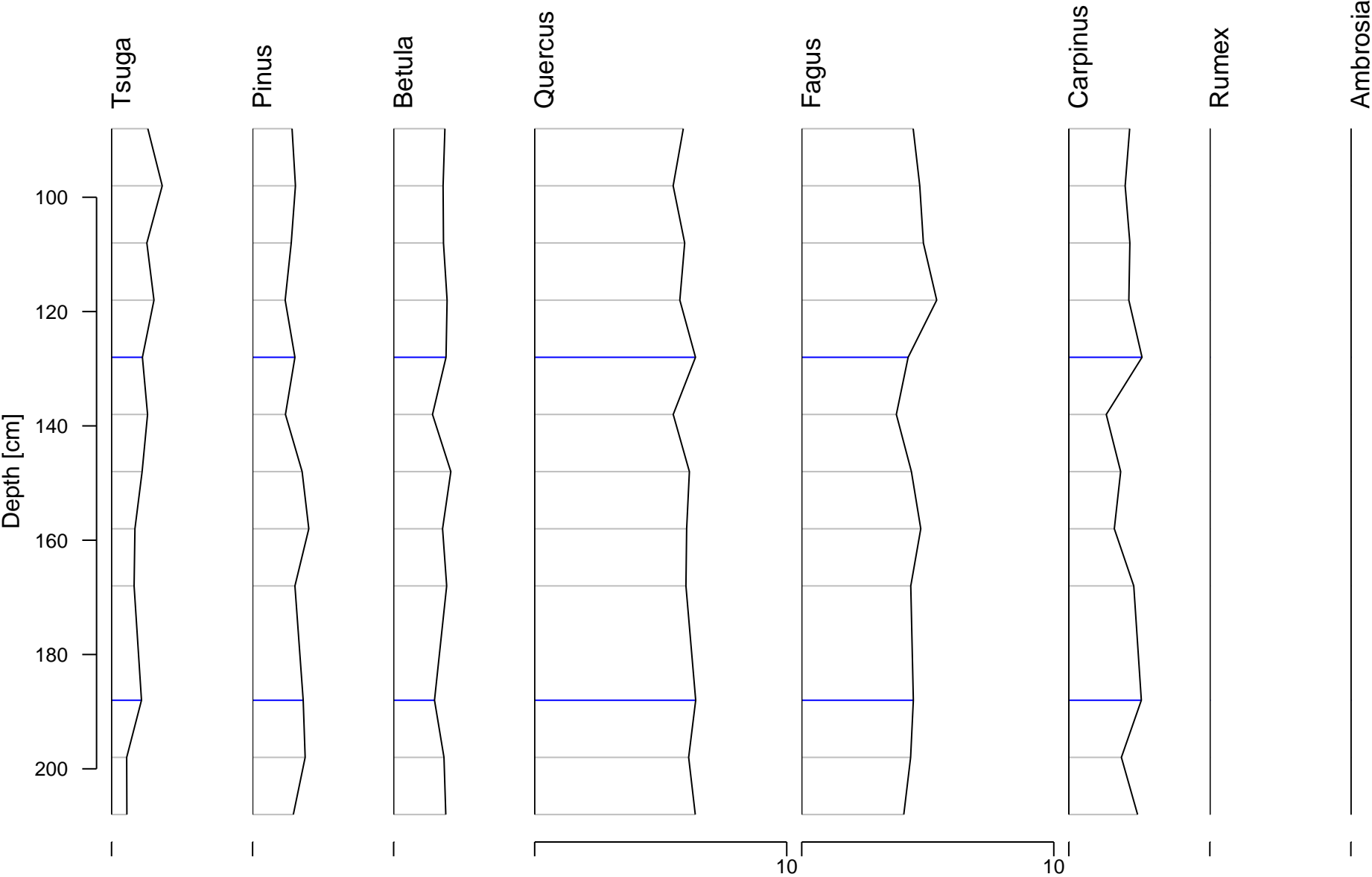


97 Black Gum Swamp    Coord: 72.18W 42.54N

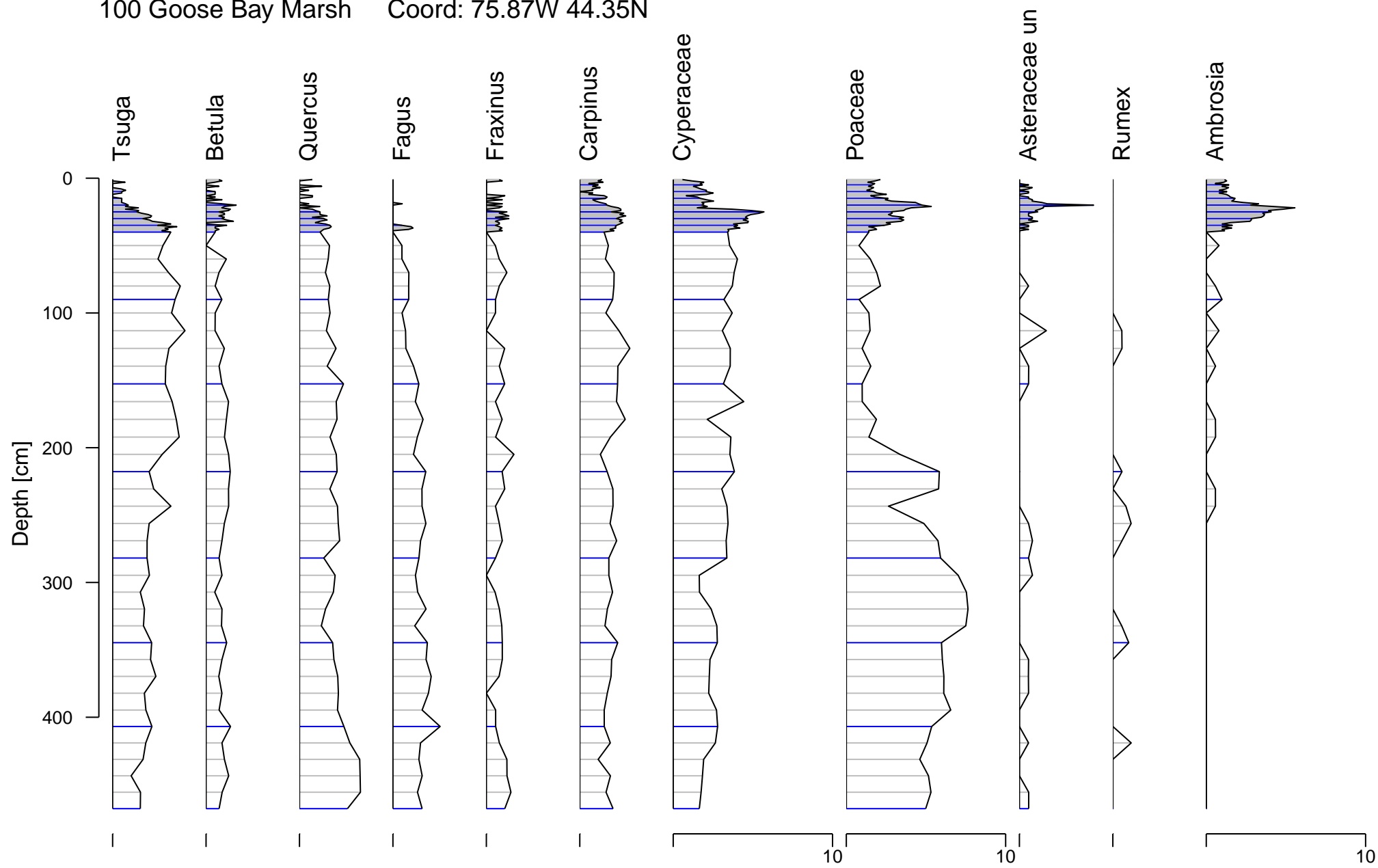


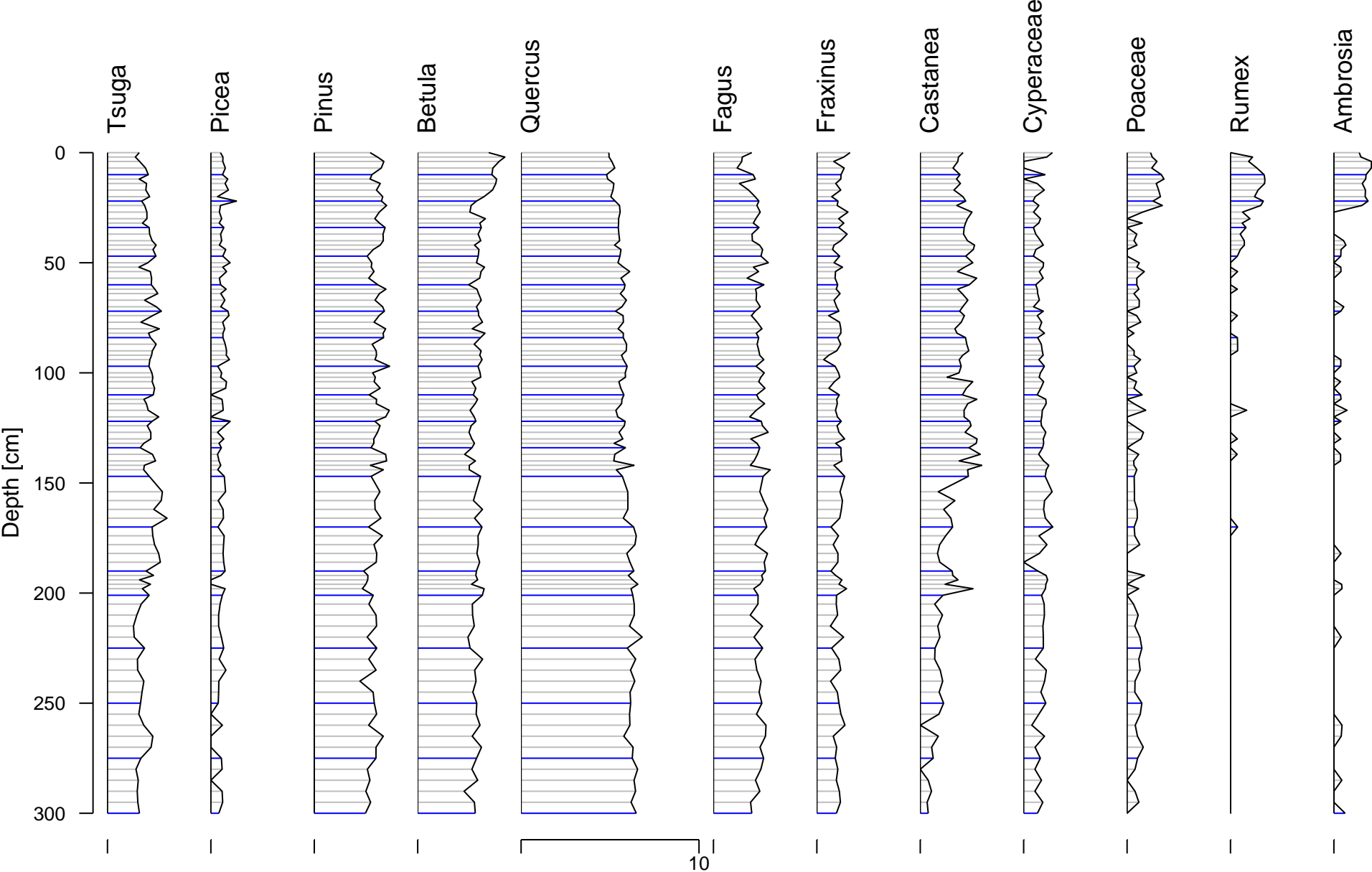
98 Balsam Lake    Coord: 74.6W 42.03N

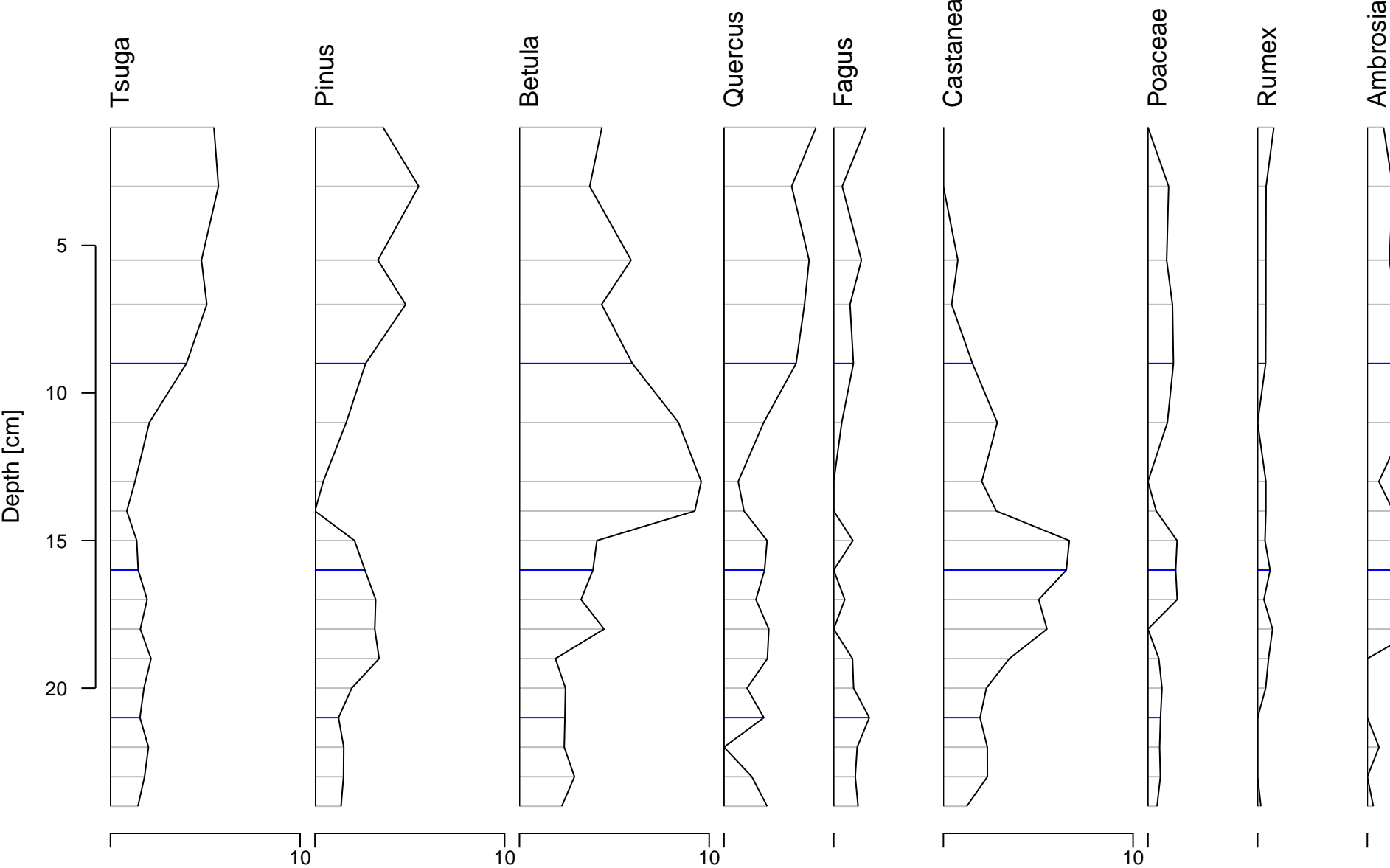


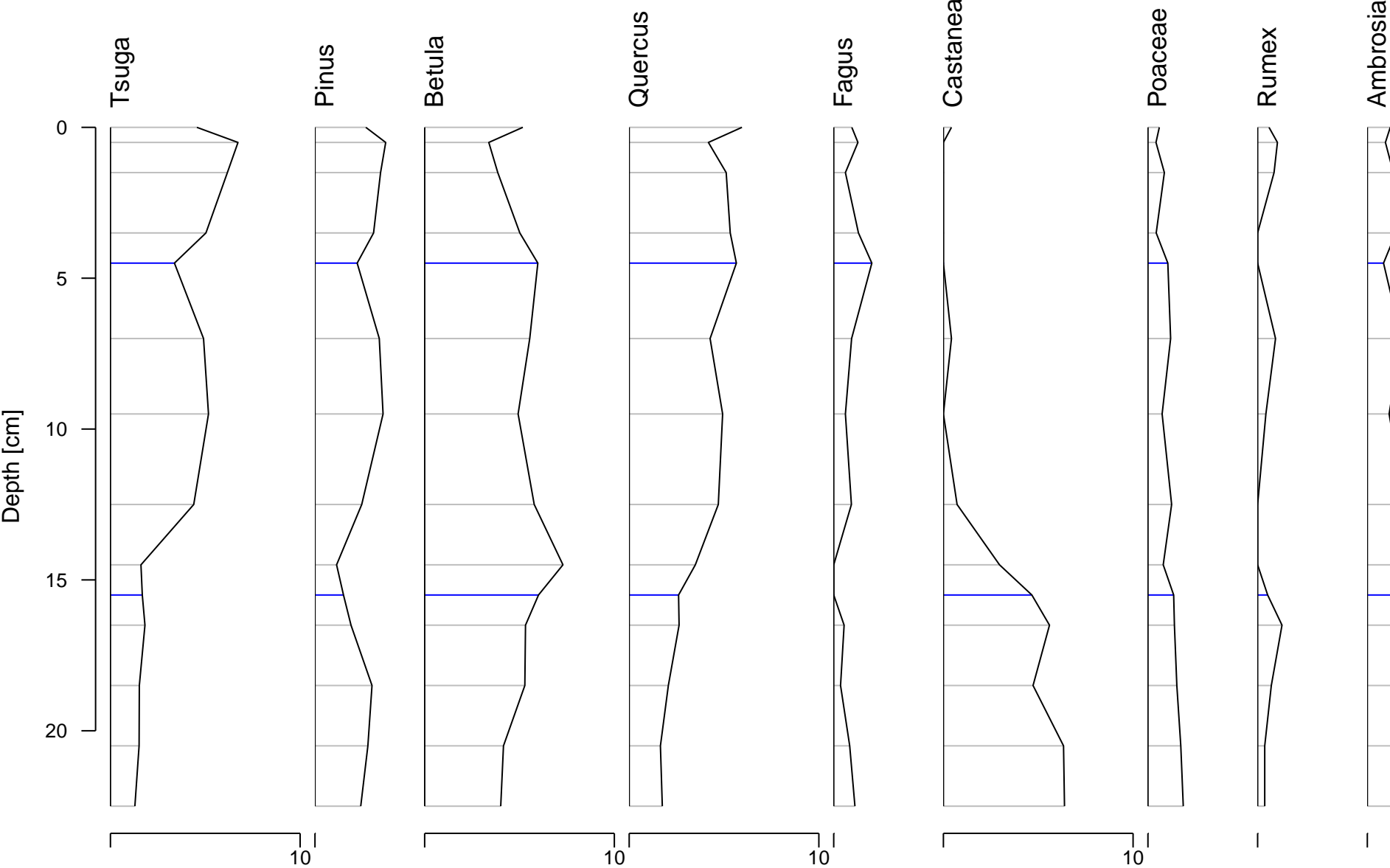


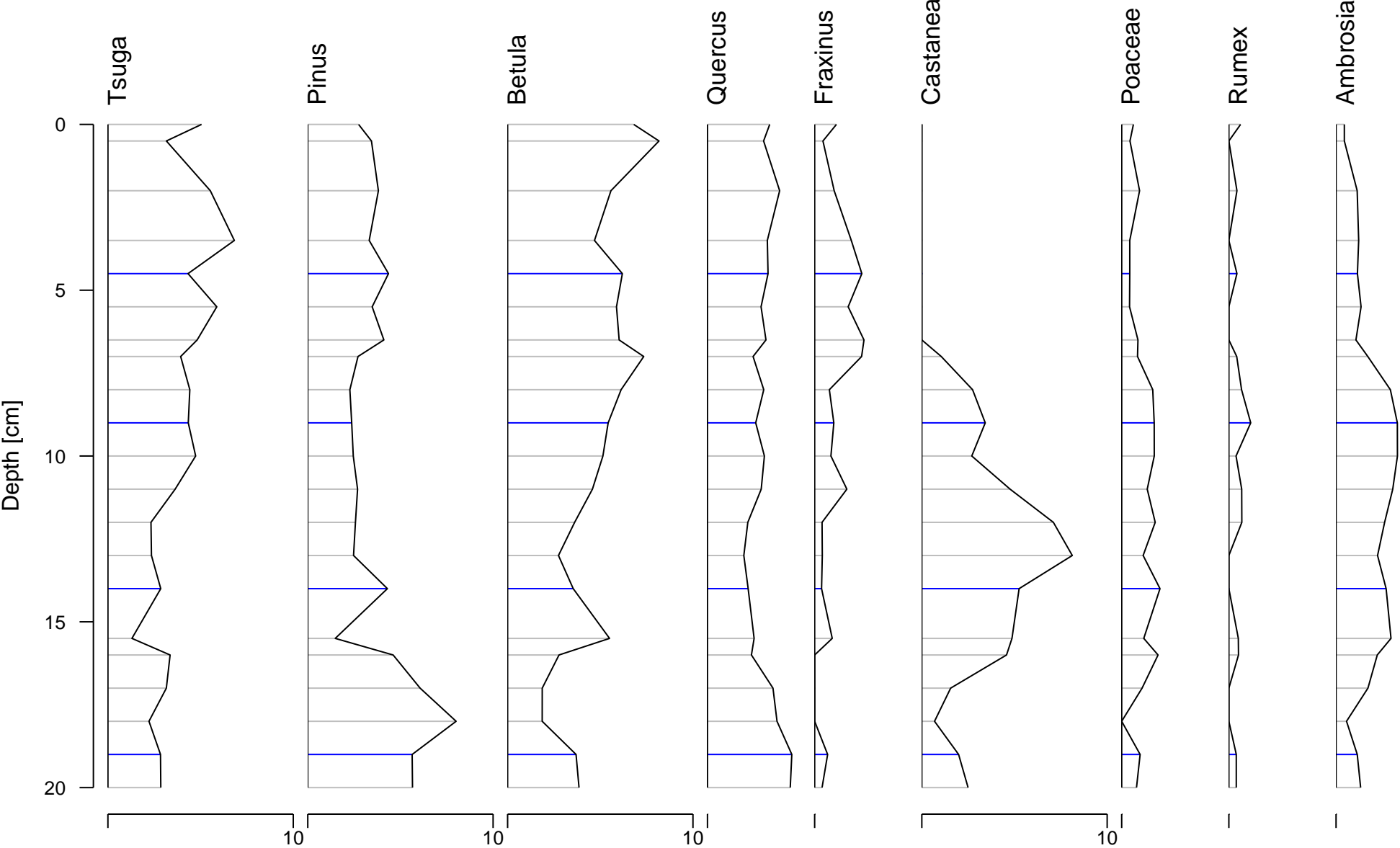
100 Goose Bay Marsh    Coord: 75.87W 44.35N



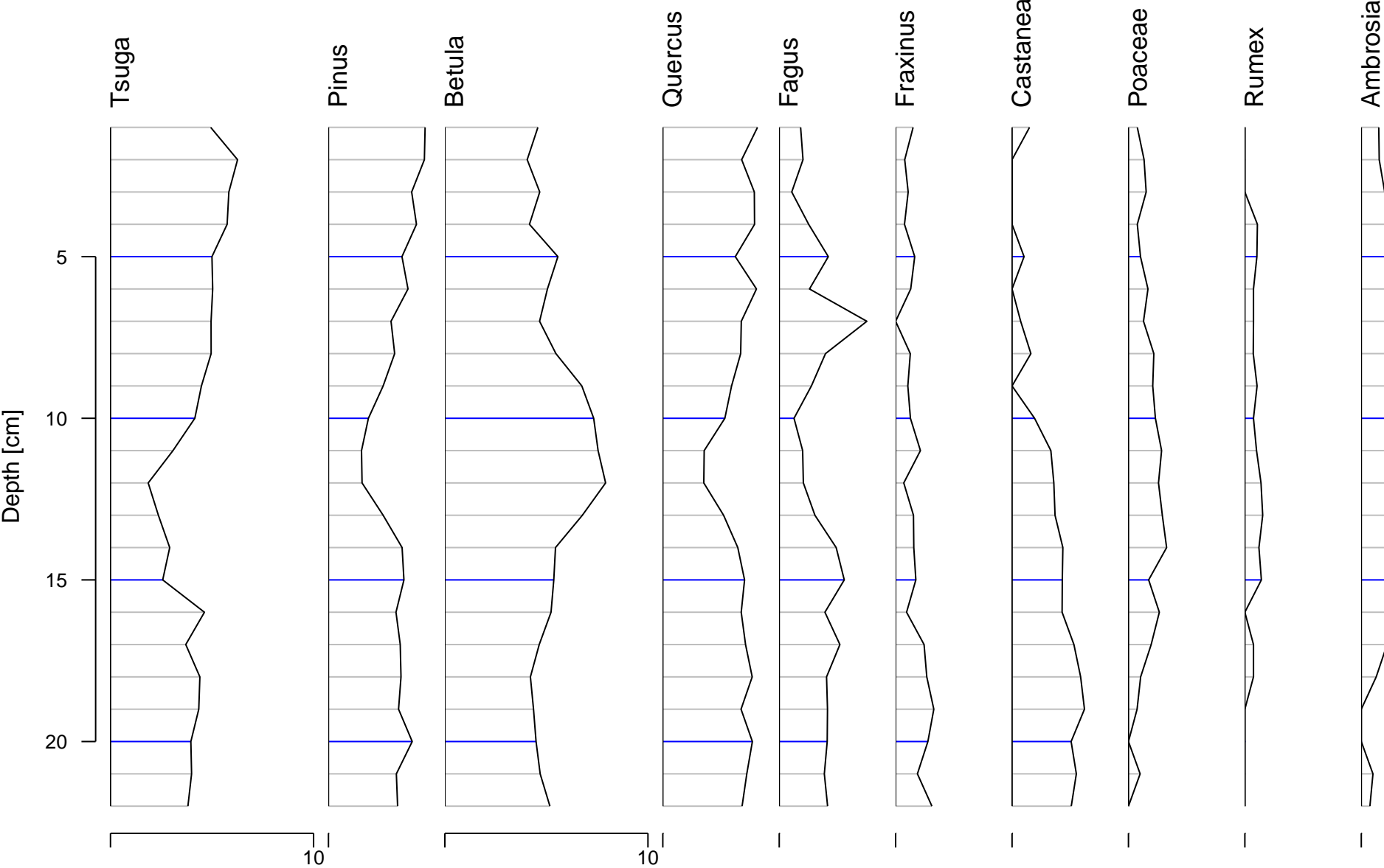




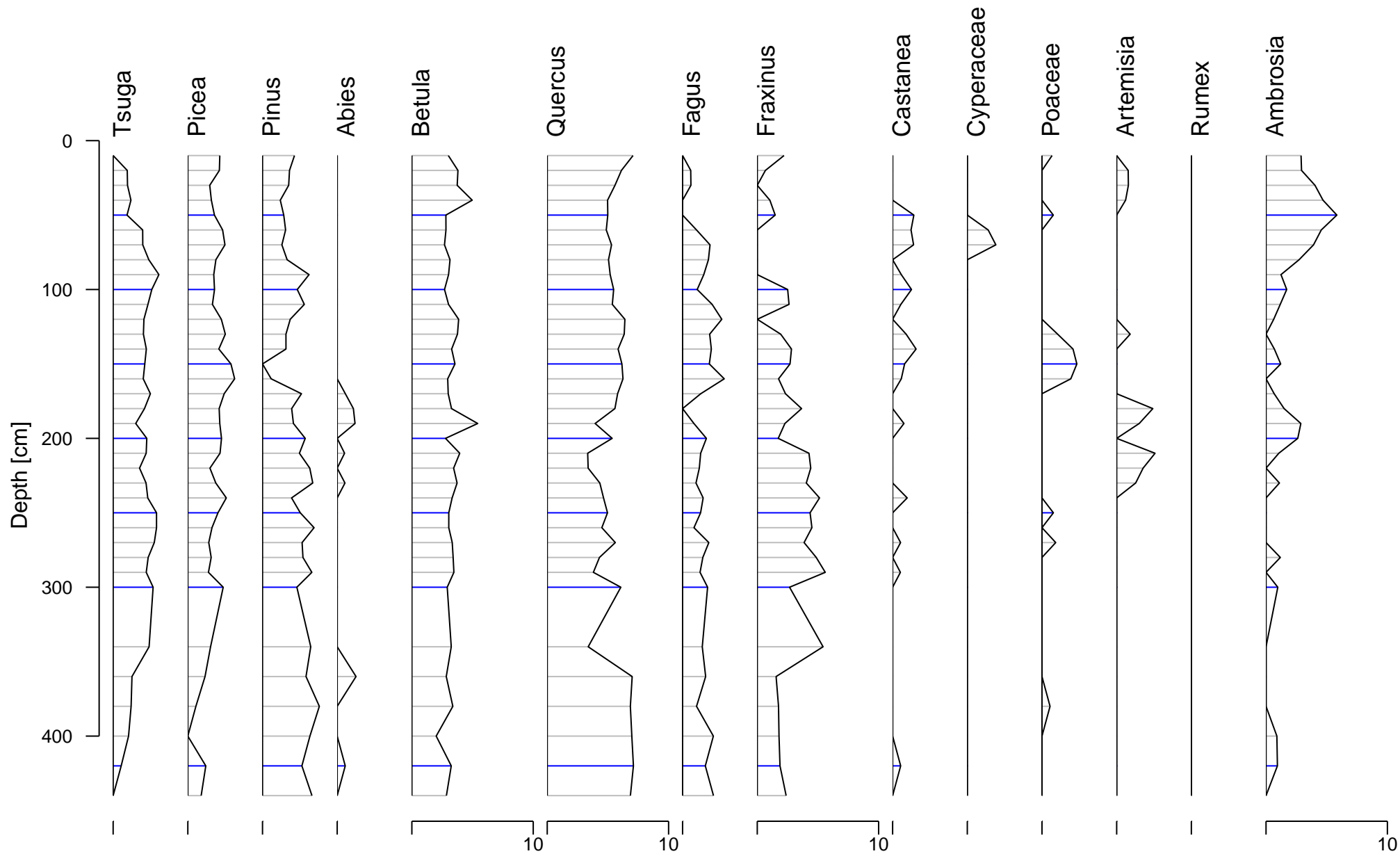


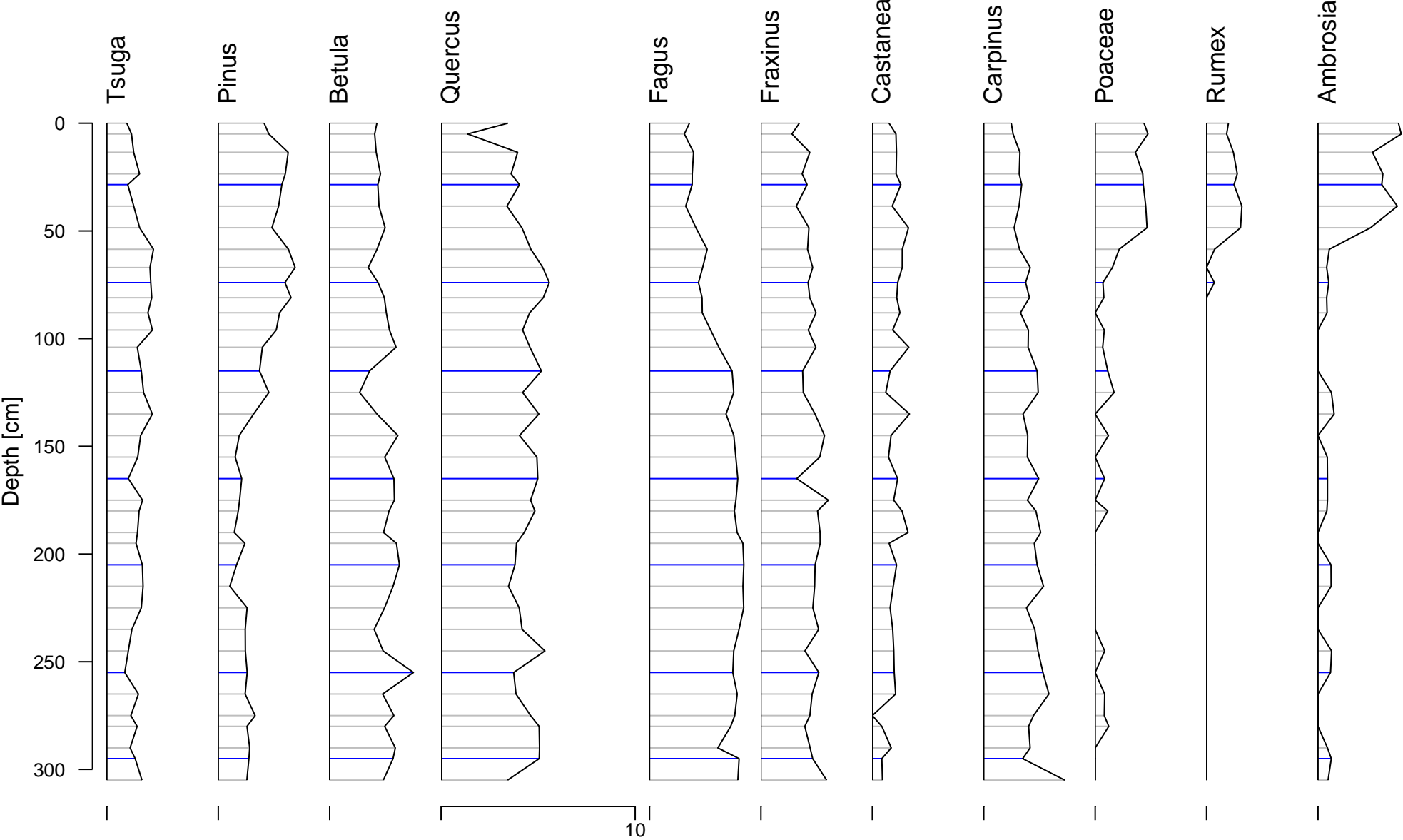


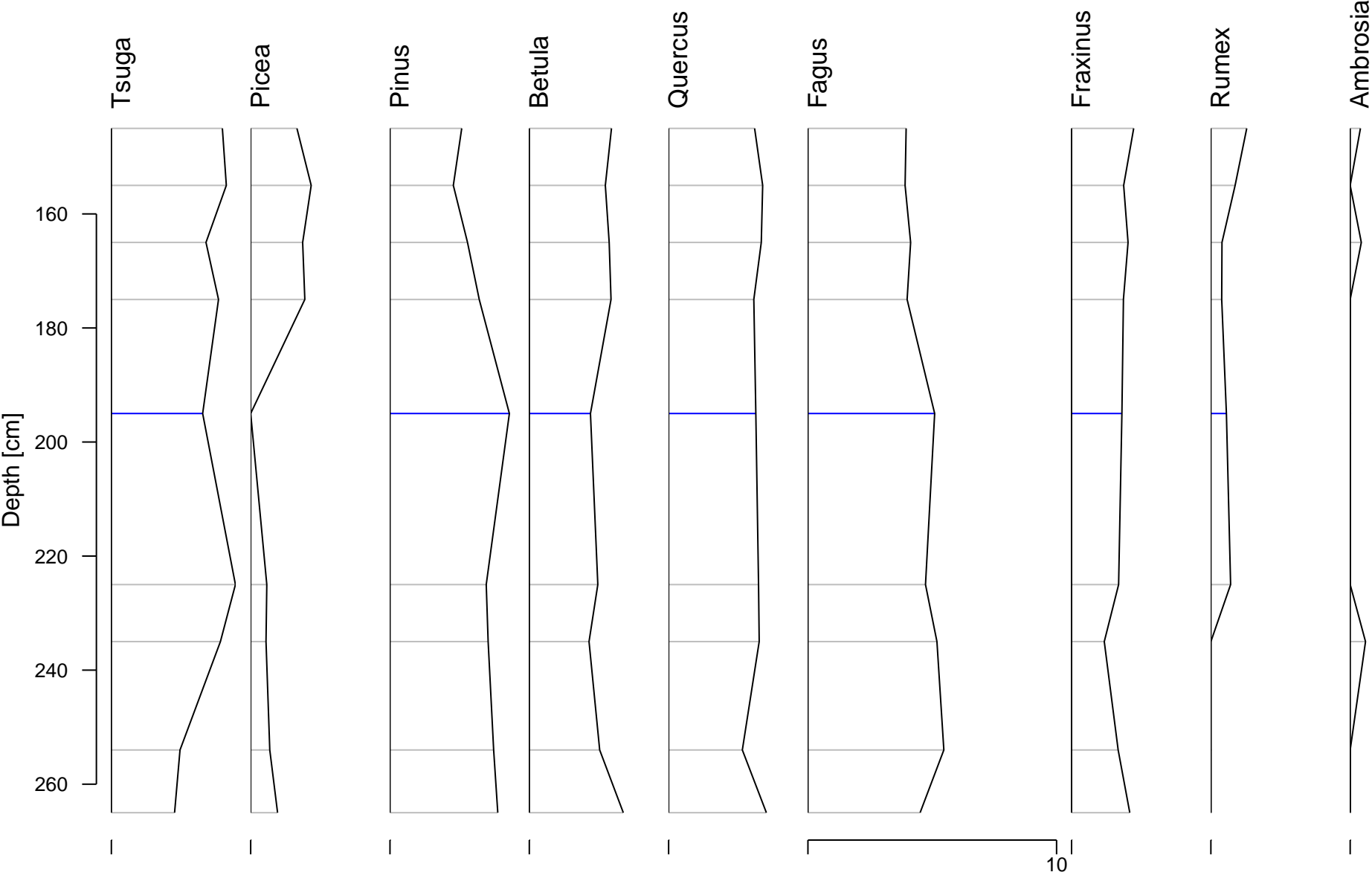


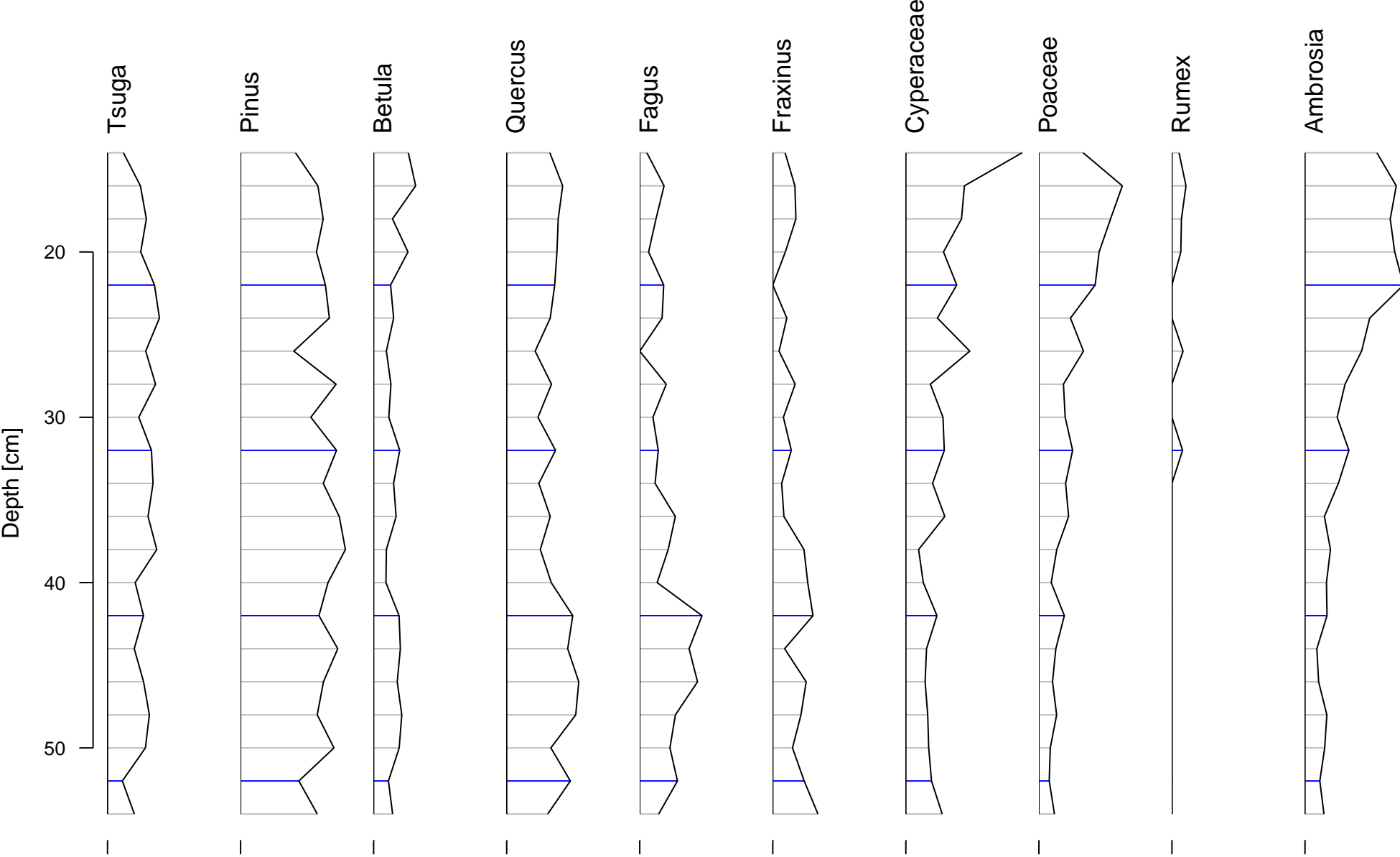


106 Tannersville Bog    Coord: 75.27W 41.03N

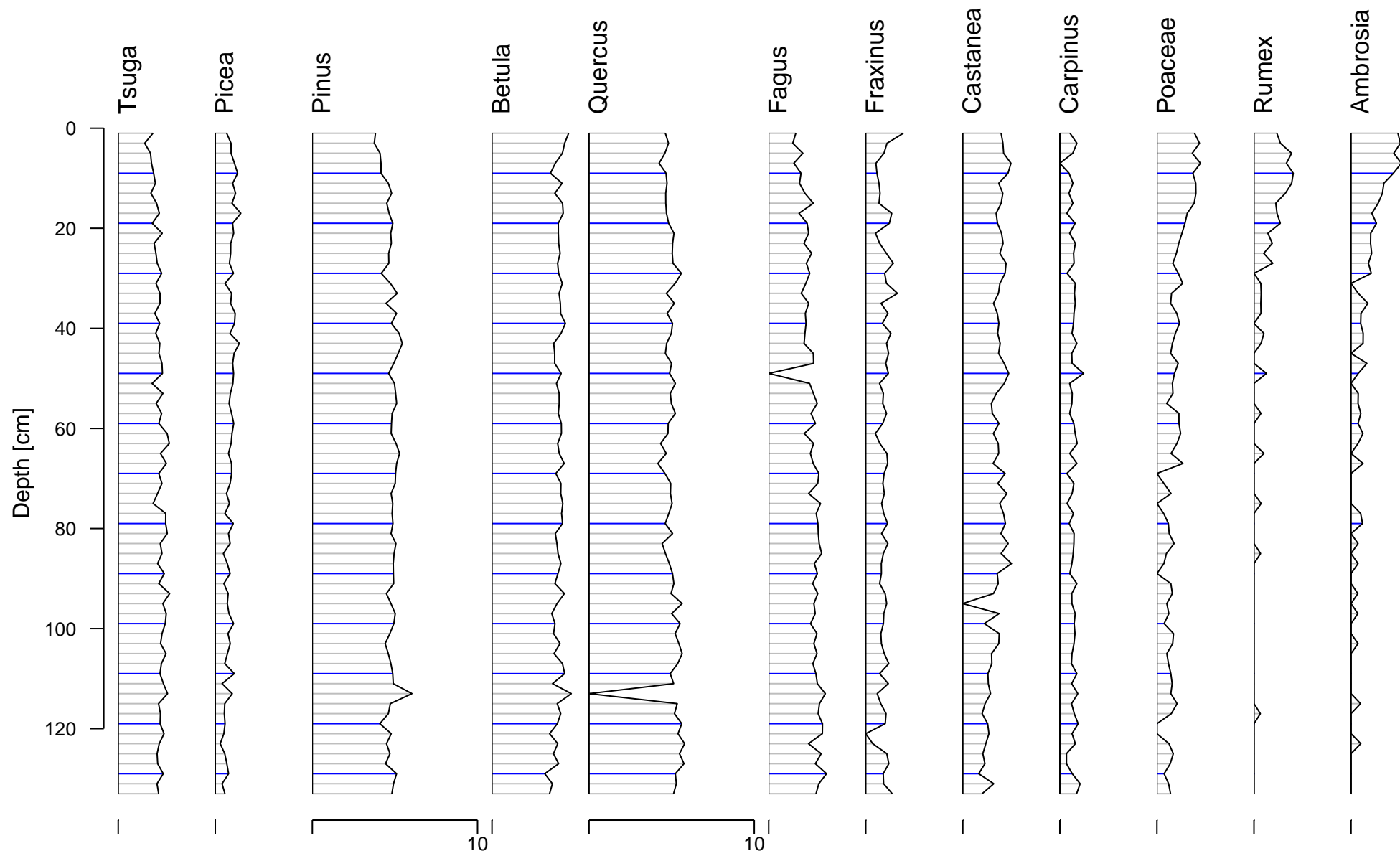




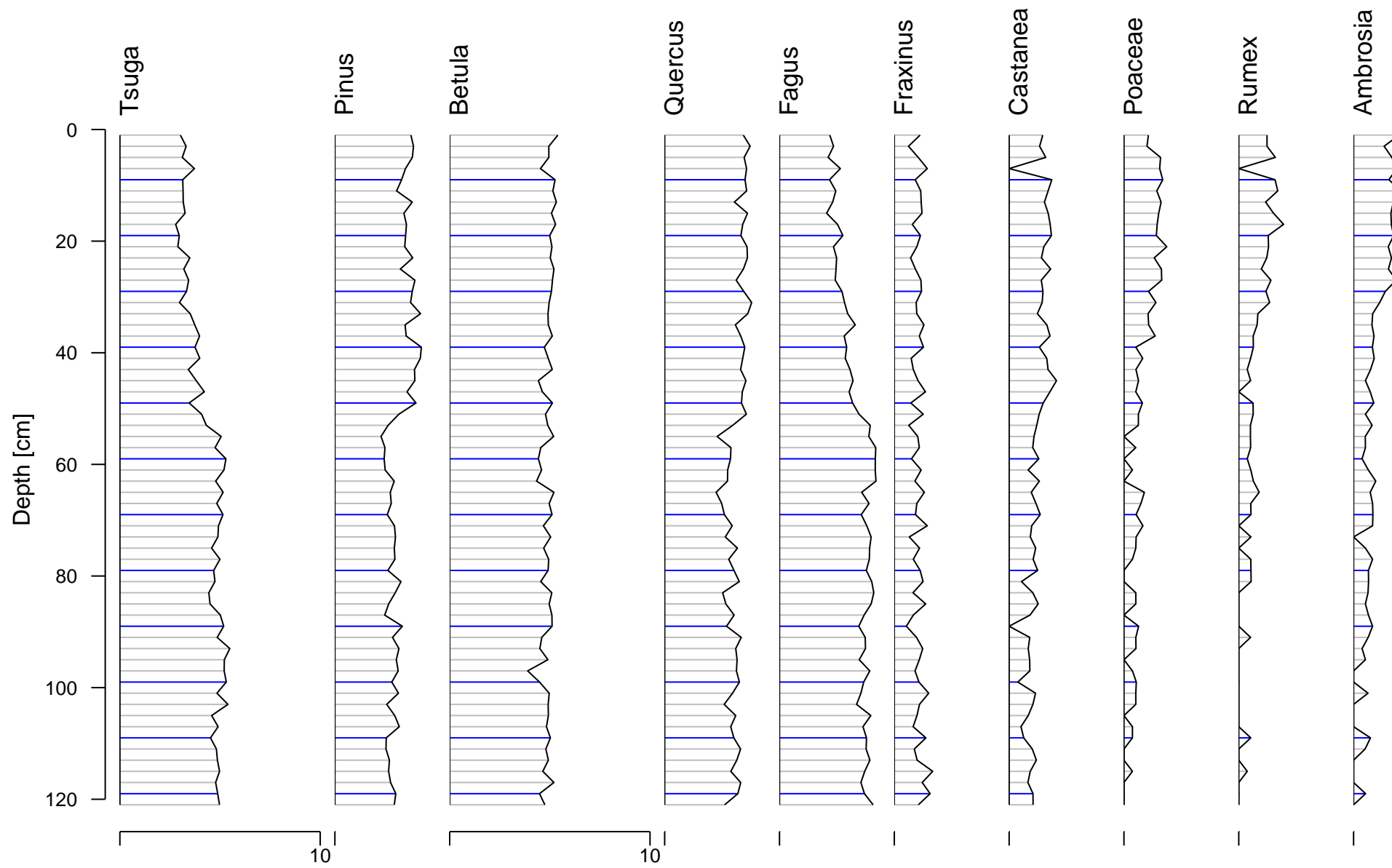




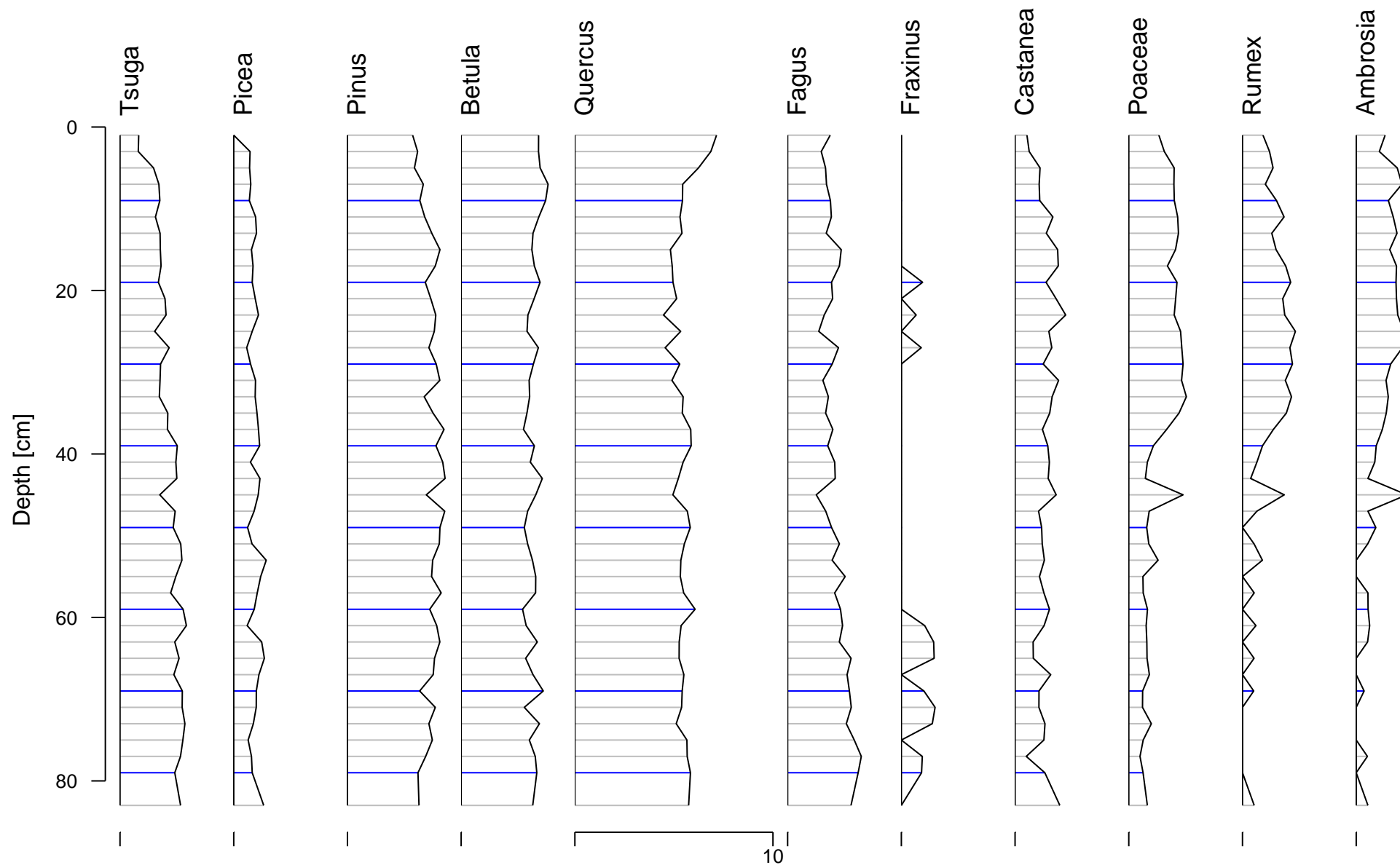
110 Green Pond    Coord: 72.51W 42.57N



111 Lily Warwick    Coord: 72.34W 42.69N

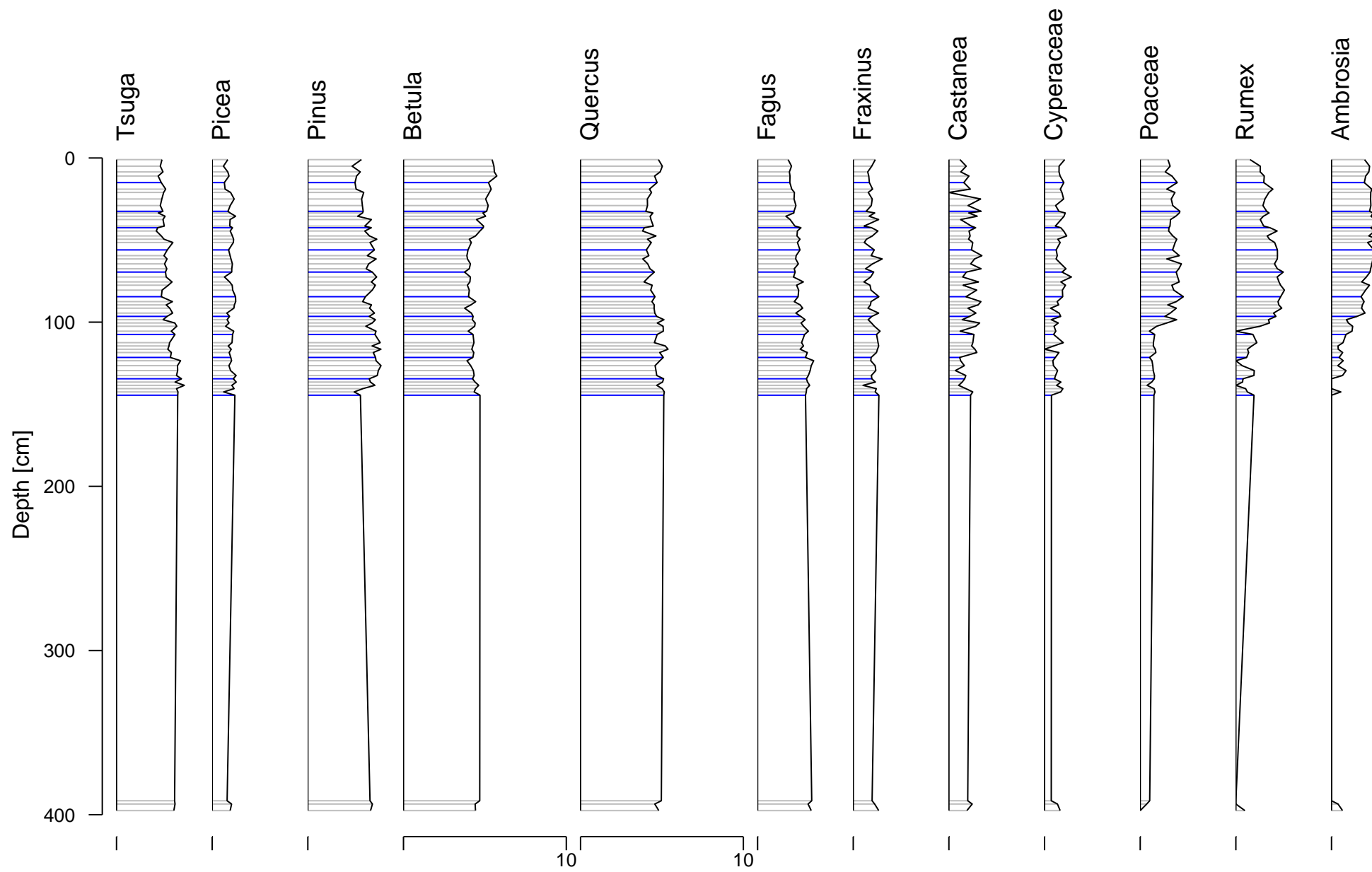


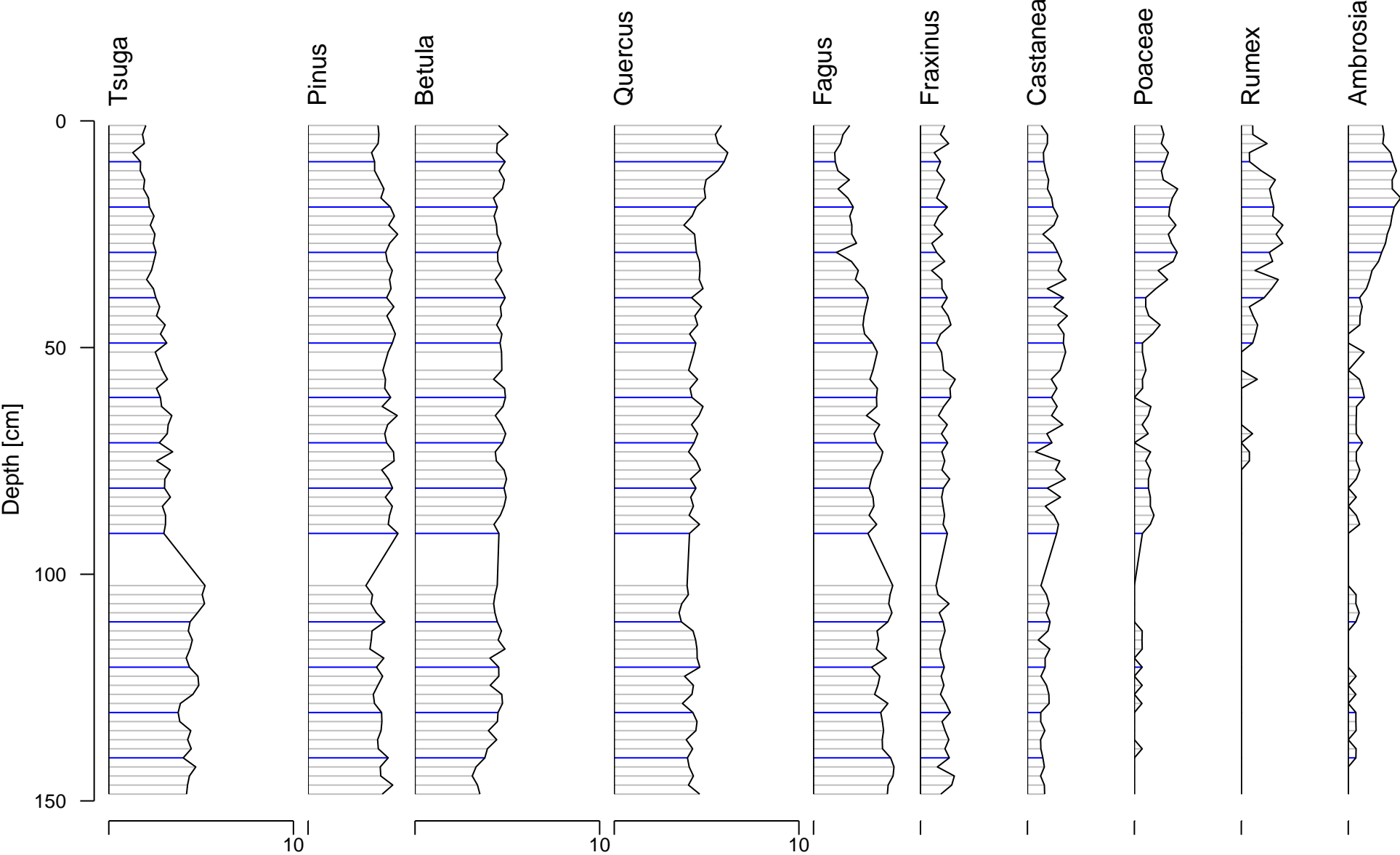
112 Little Mirror Lake    Coord: 71.61W 42.52N

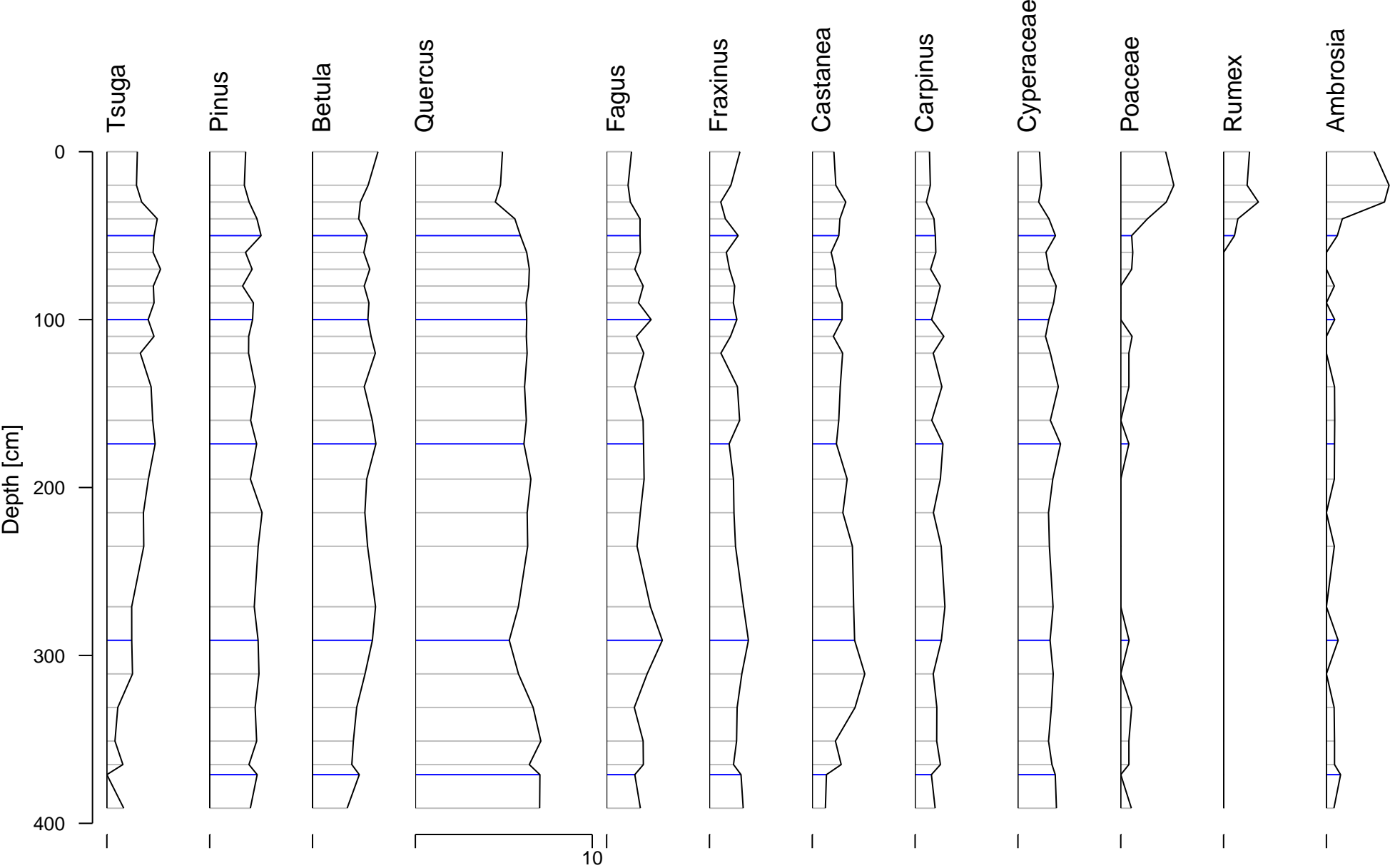


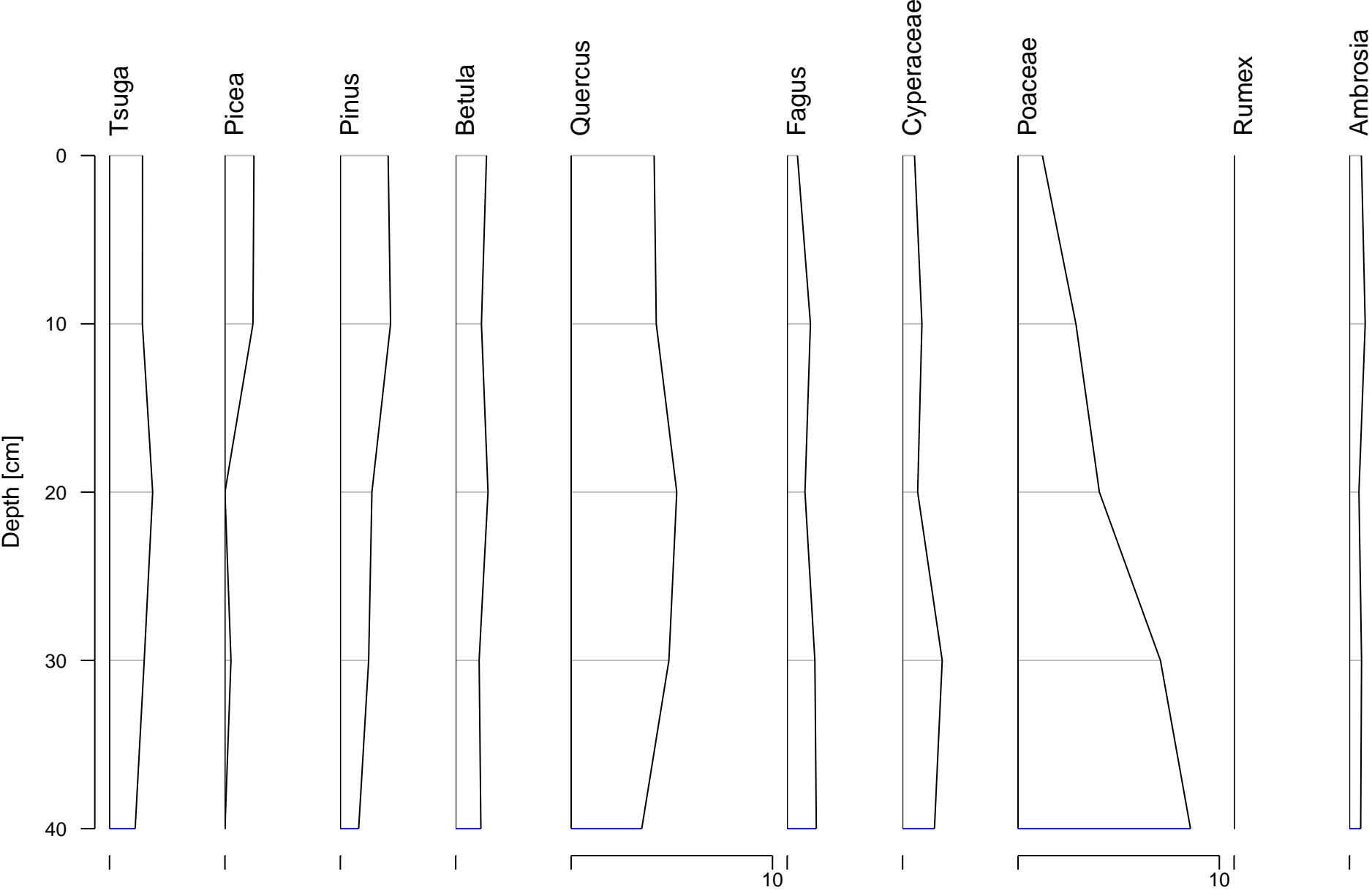


113 Otter Pond    Coord: 72.53W 42.65N

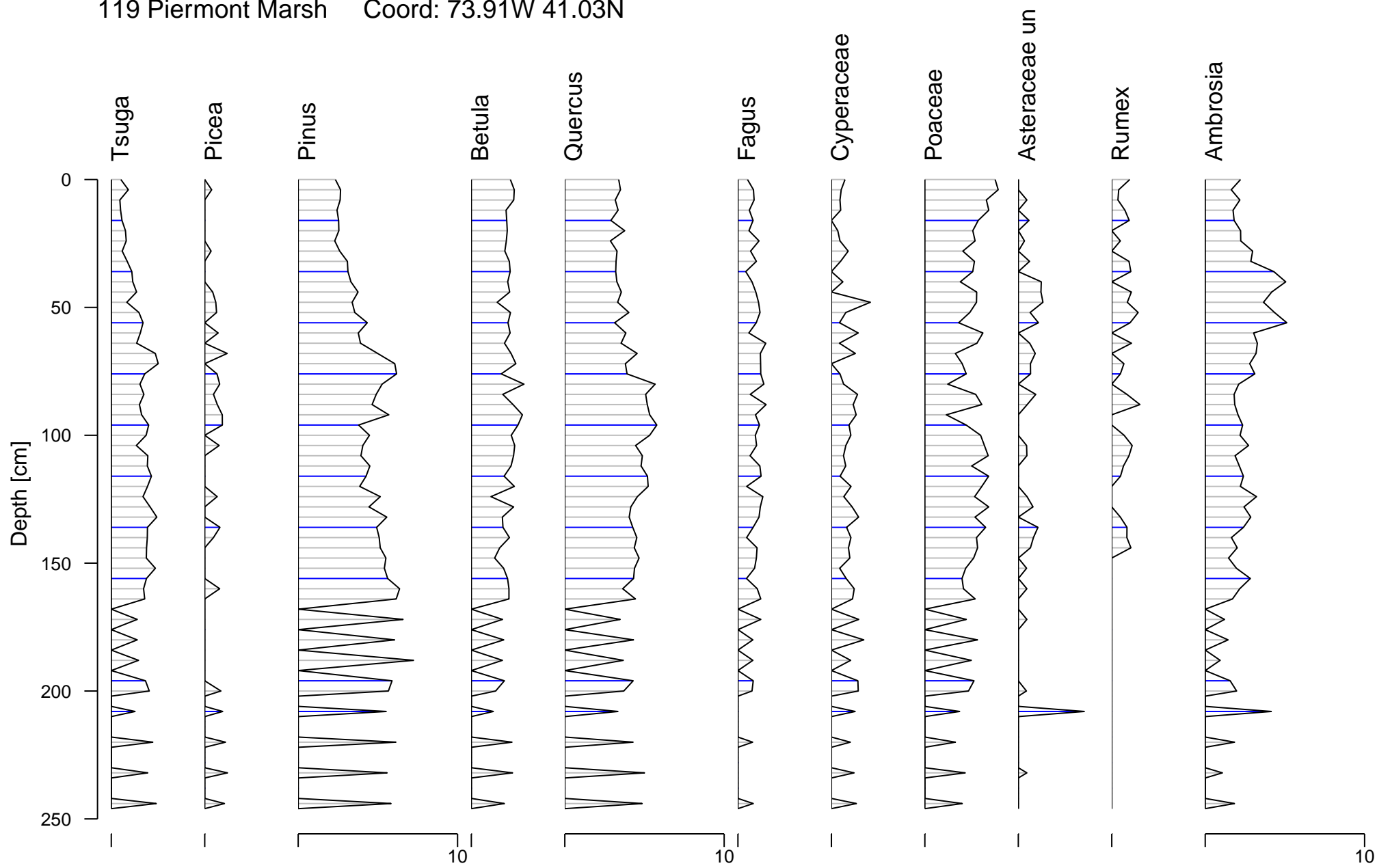


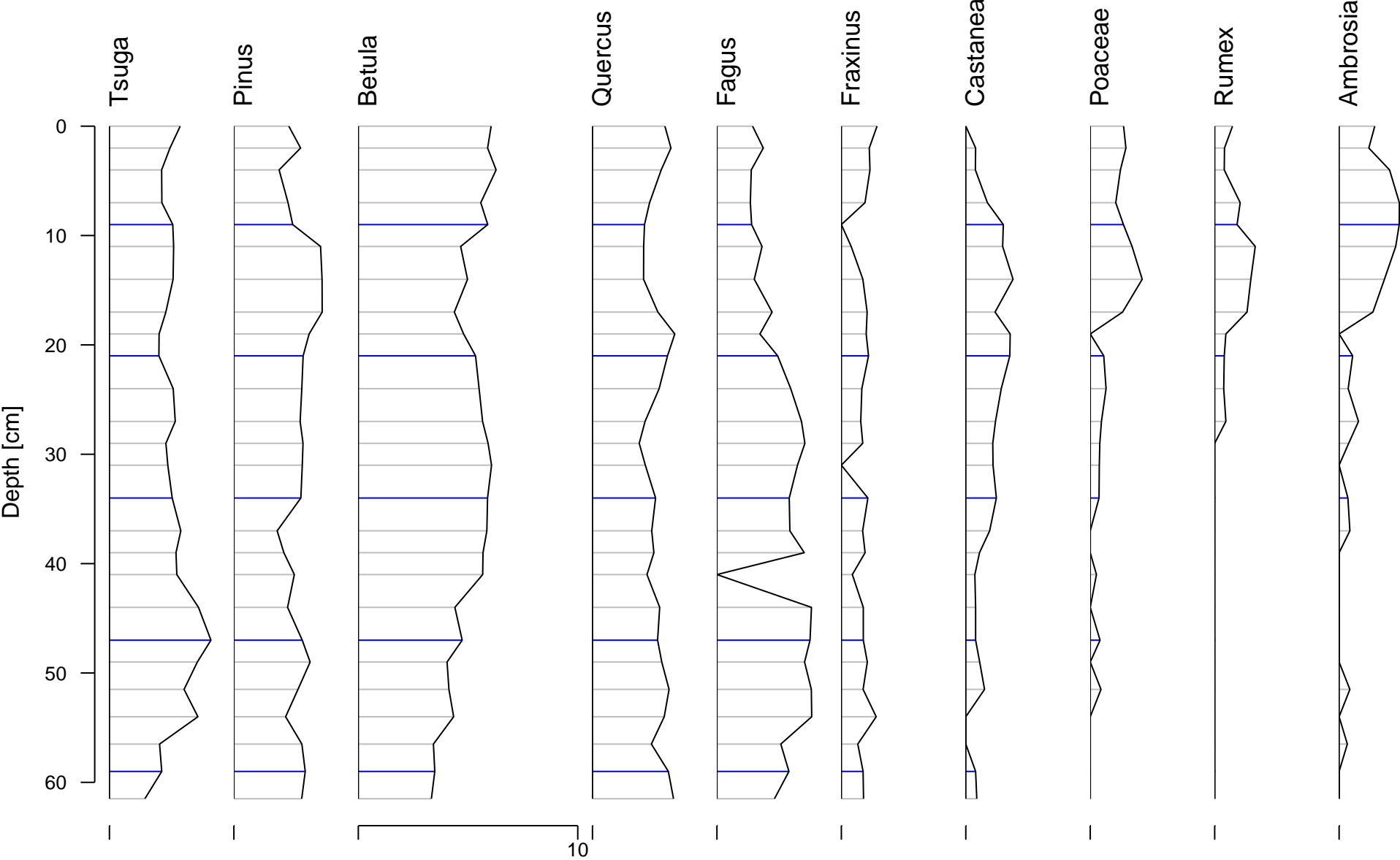






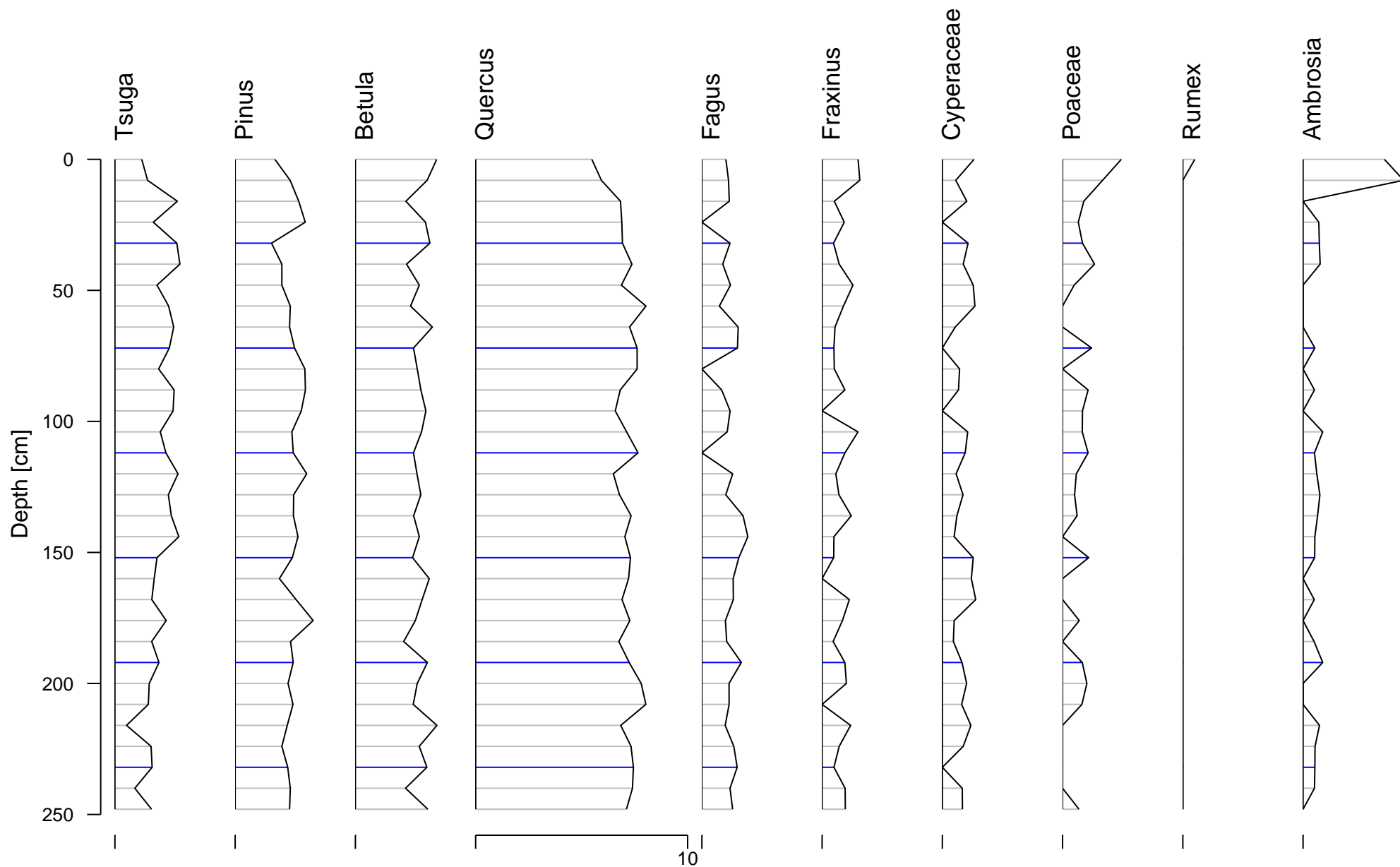
119 Piermont Marsh    Coord: 73.91W 41.03N

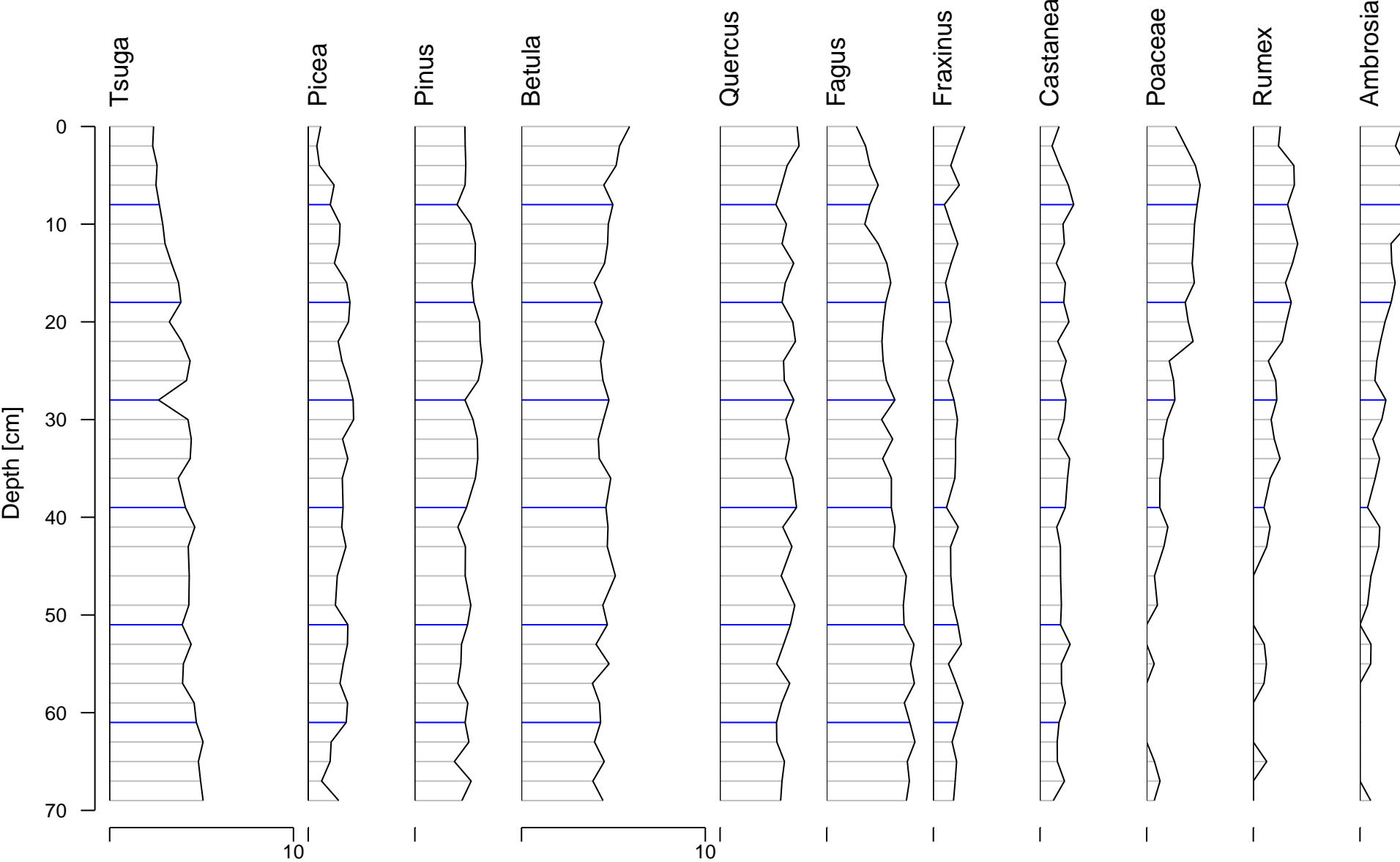




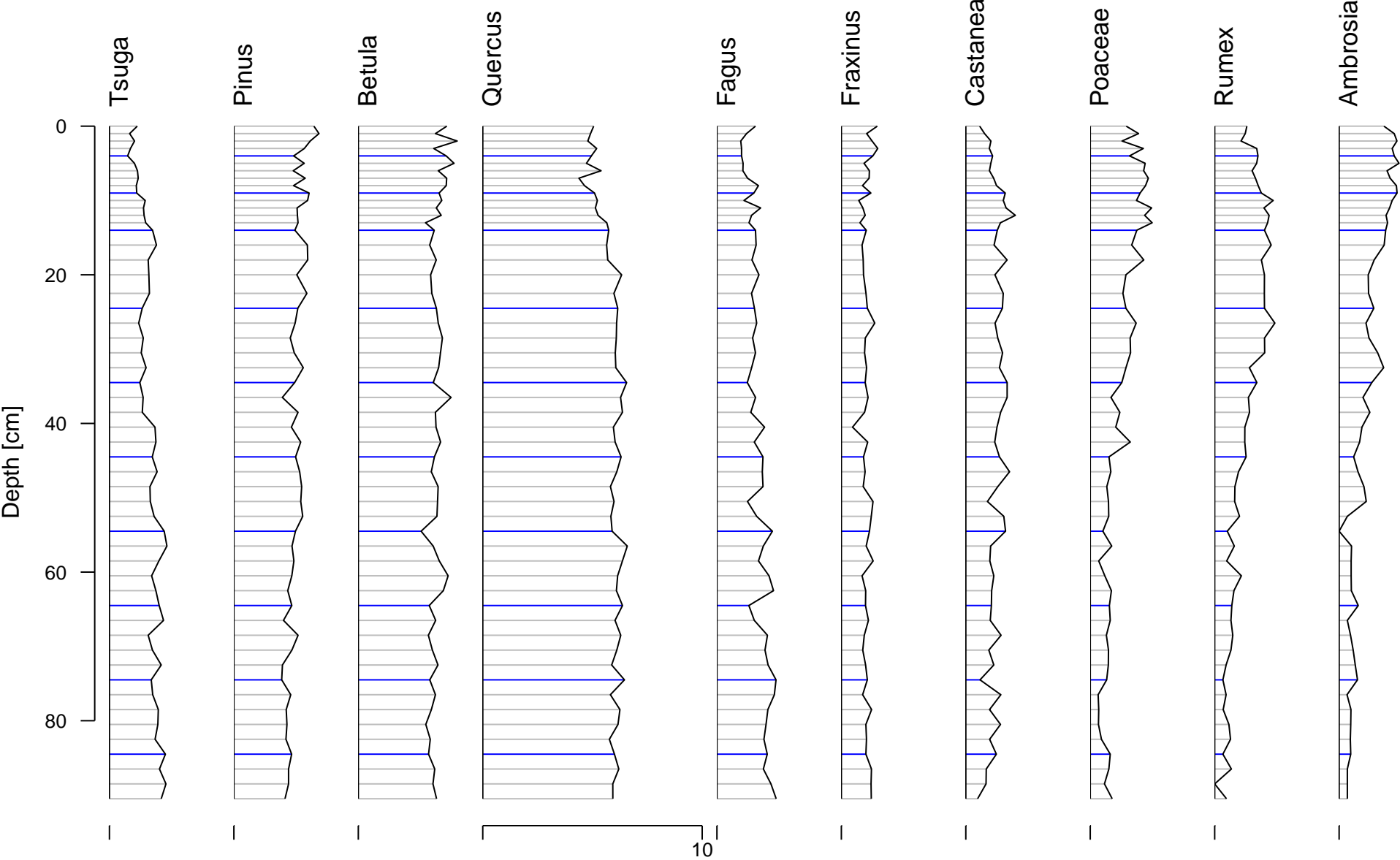
121 Lake Grinnell

Coord: 74.64W 41.1N









124 Snake Pond    Coord: 72.02W 42.56N

