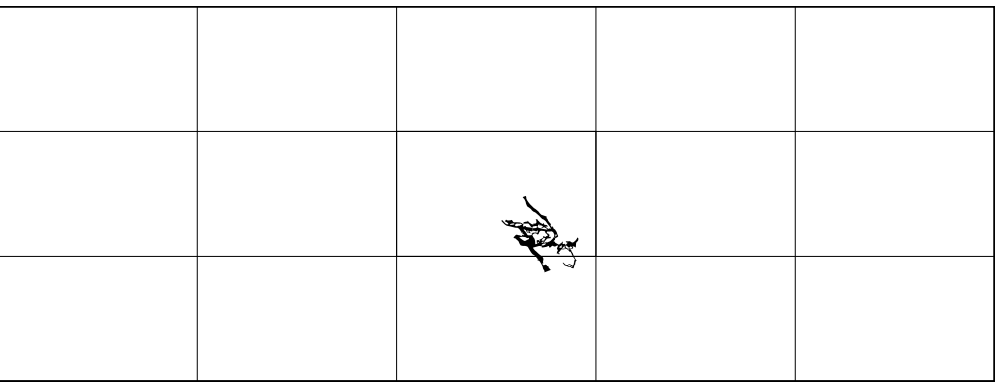



3 -2 (1) clearwater.fake.l3.m

Φ 2

3

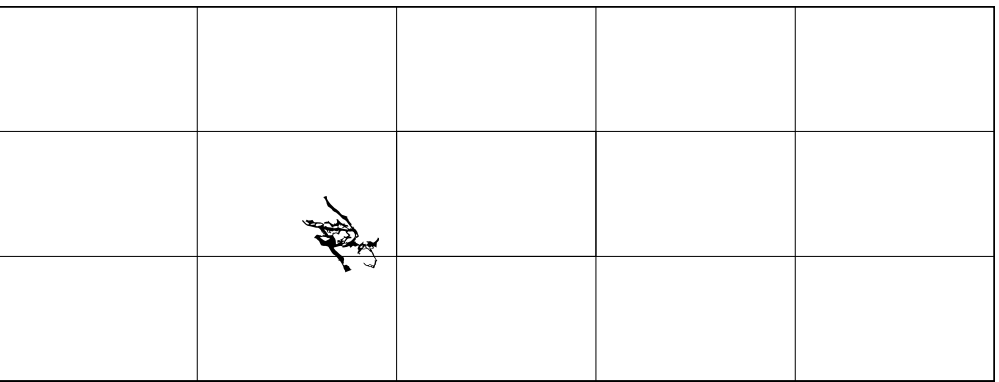



200 m




3 -1 (2) clearwater.fake.l3.m

1  $\Phi$   
4

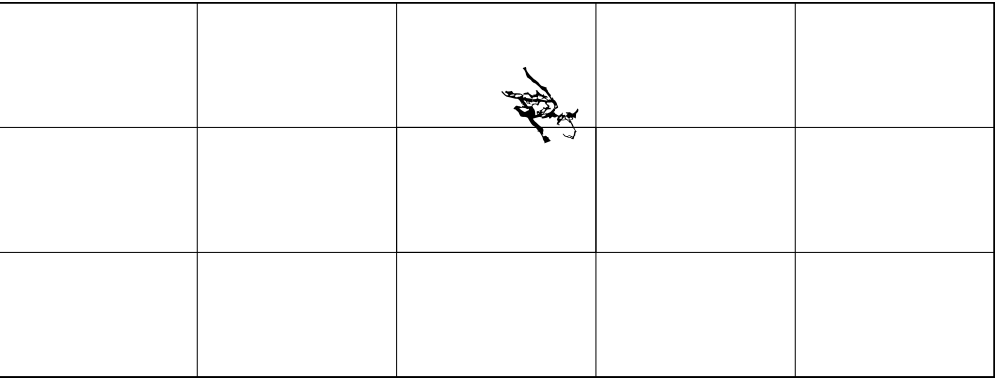



200 m




4 -2 (3) clearwater.fake.l3.m

1  
⊕ 4



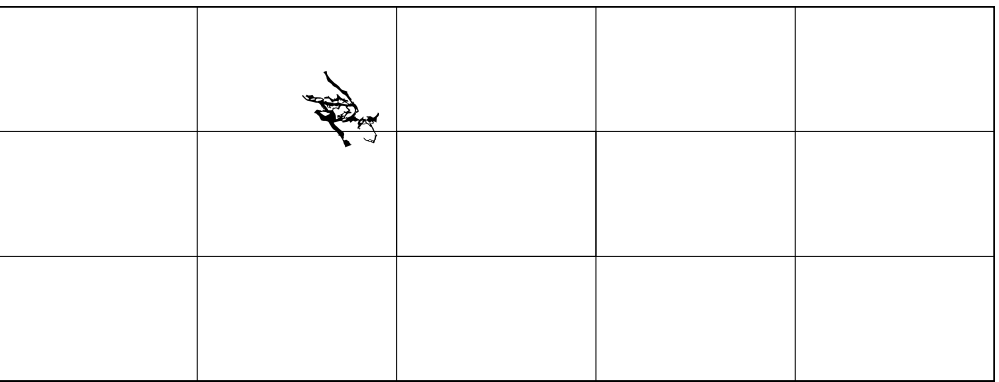

200 m






4 -1 (4) clearwater.fake.l3.m

2  
3




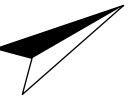
200 m




2 -3 (5) clearwater.fake.l2.m

Φ 6

7

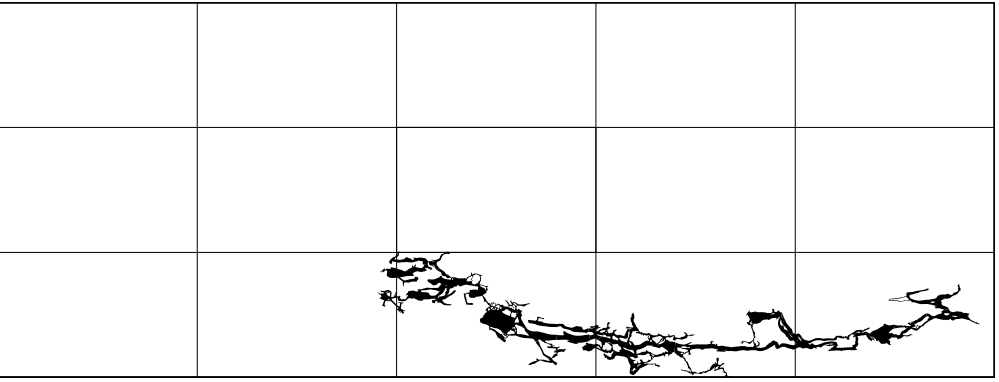



200 m




2 -2 (6) clearwater.fake.l2.m

5 ±  
8



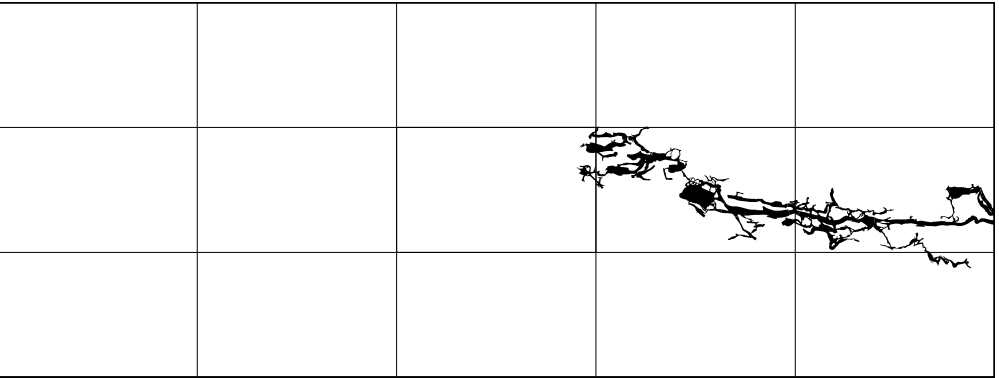
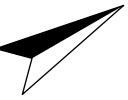
200 m



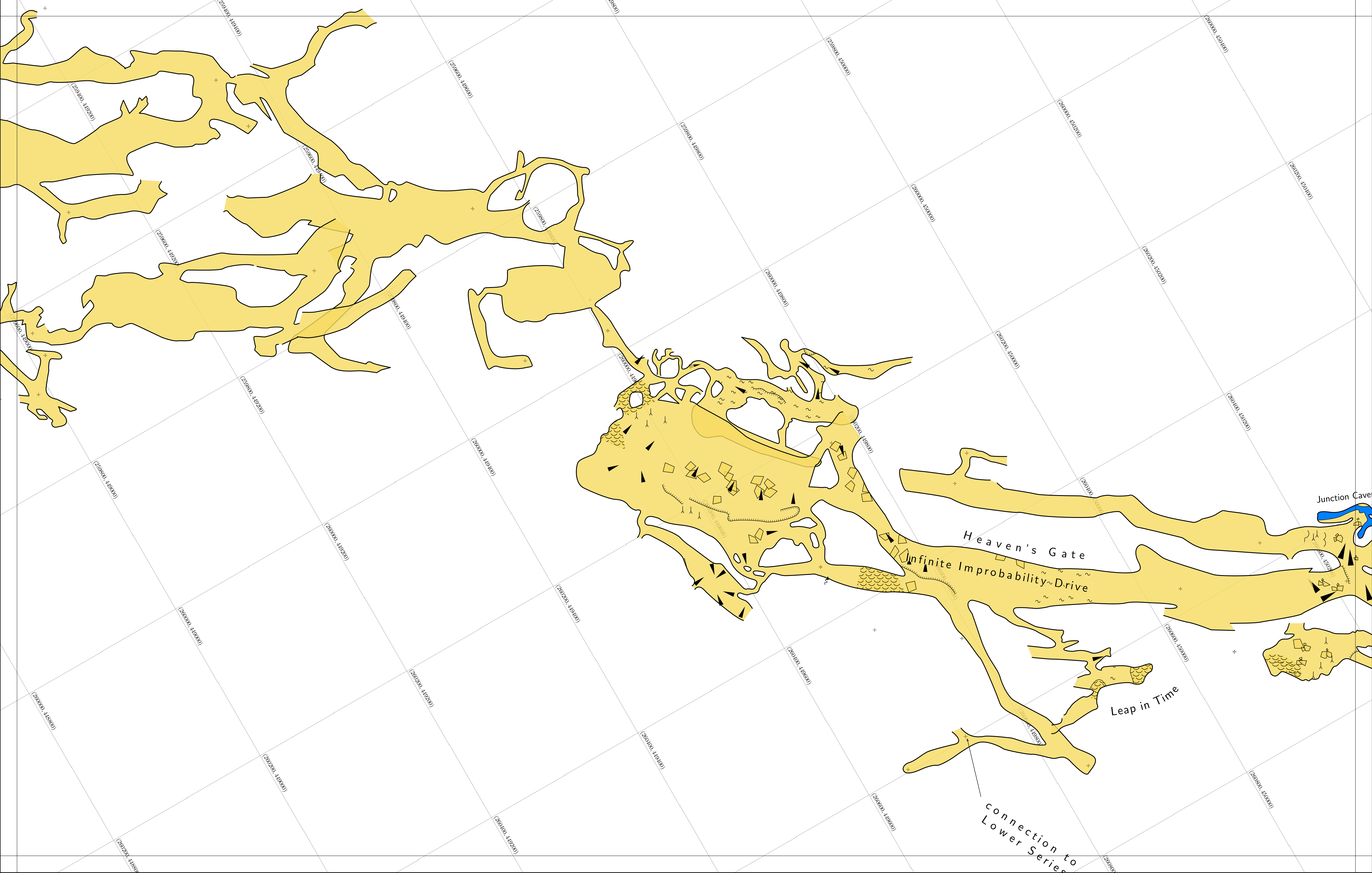


3 -3 (7) clearwater.fake.l2.m

5  
± 8

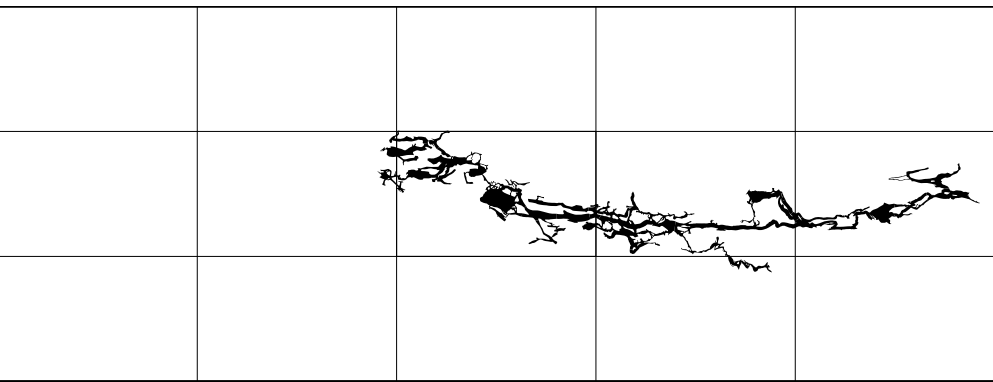



200 m



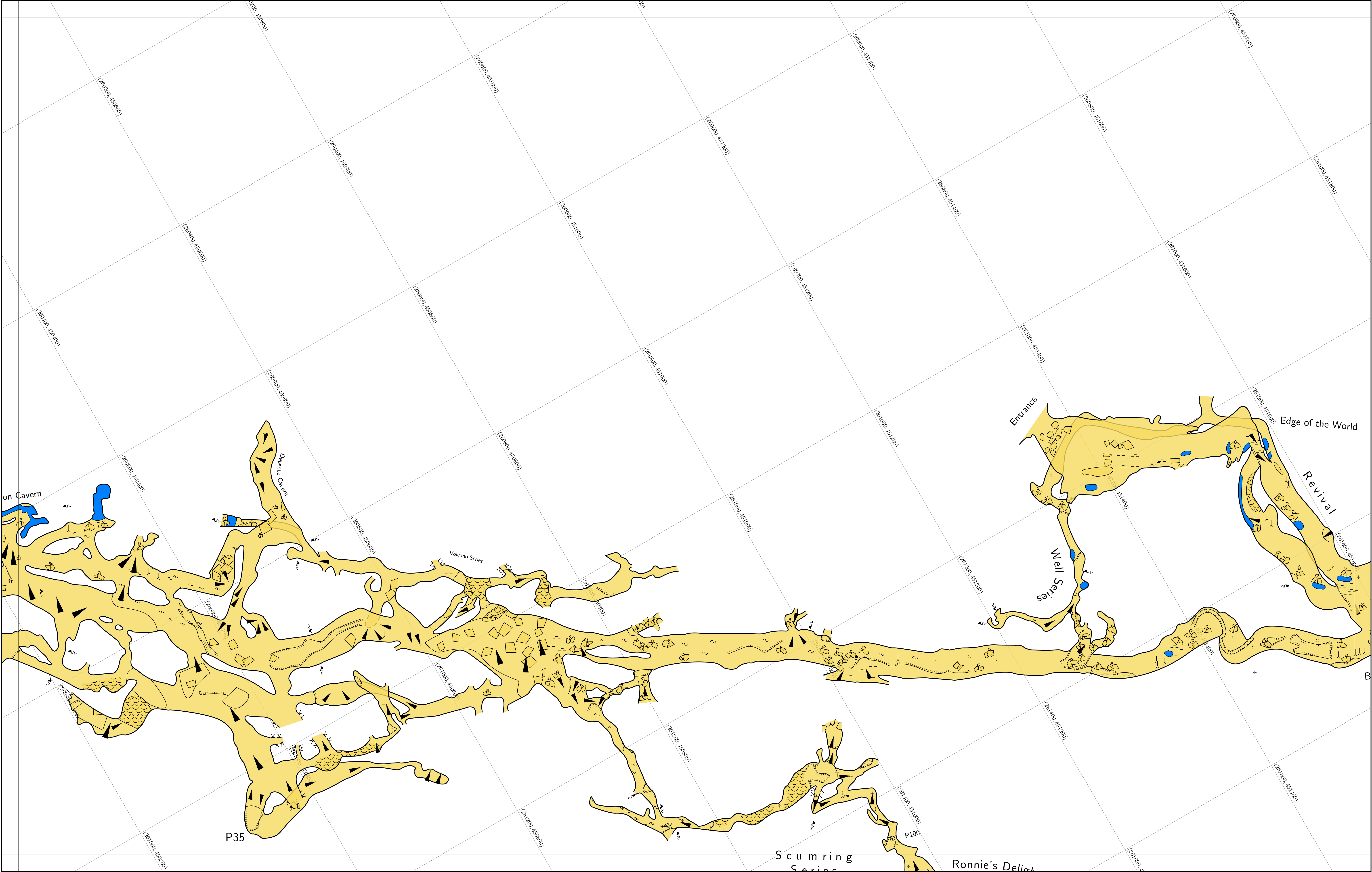
3 -2 (8) clearwater.fake.l2.m

6  
7 ± 9  
11



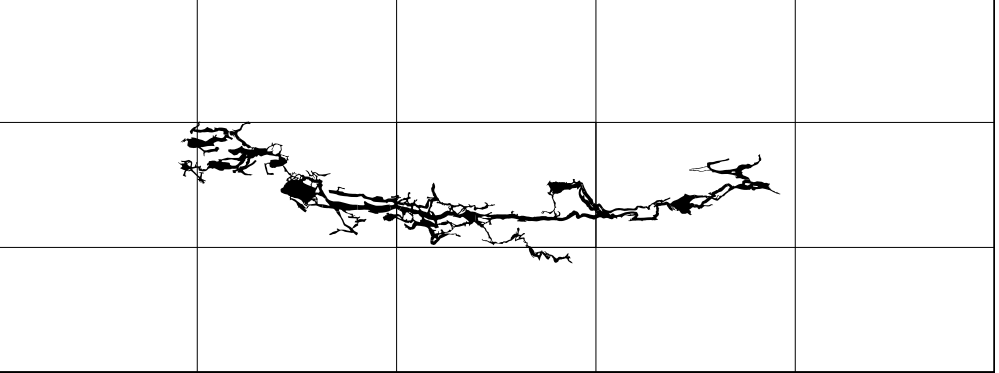
200 m





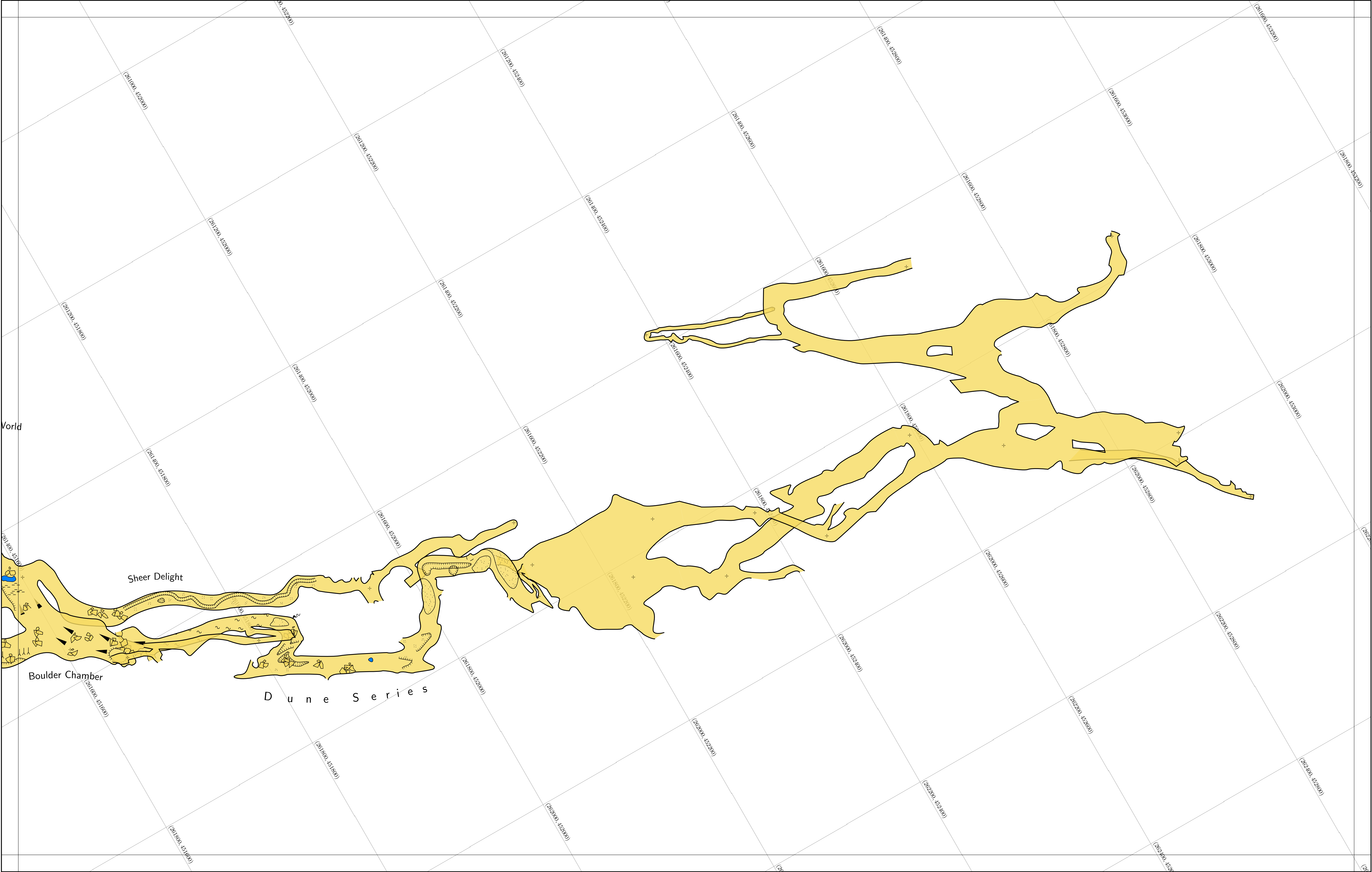
3 -1 (9) clearwater.fake.l2.m

8 10  
12



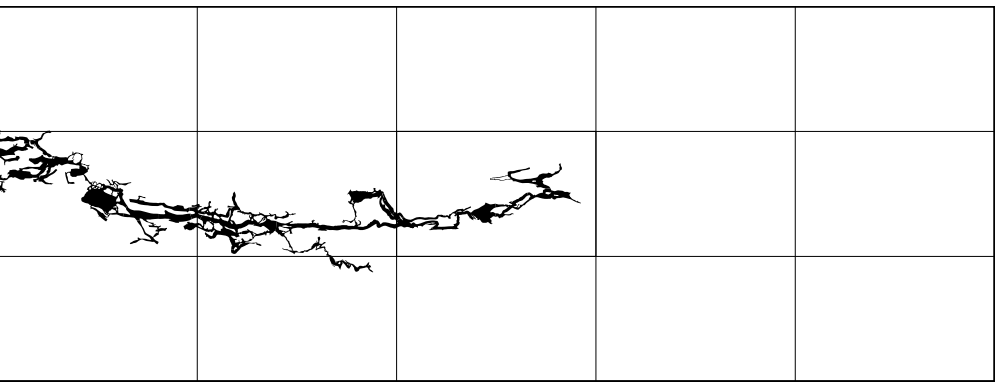
200 m






3 0 (10) clearwater.fake.l2.m

9 0

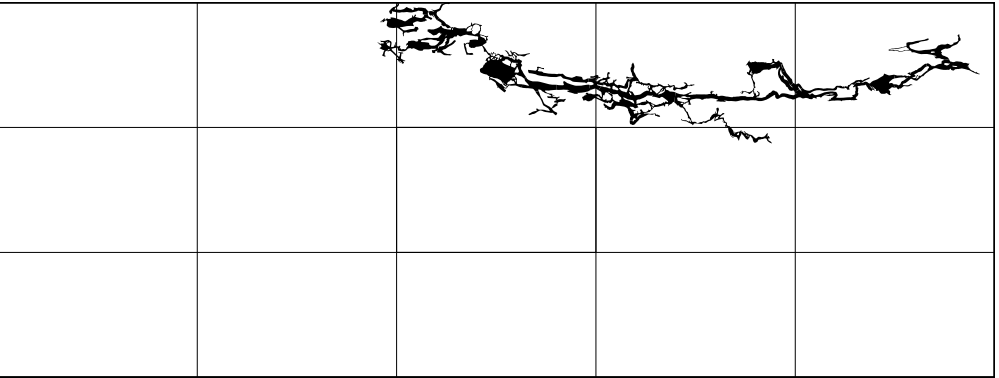



200 m



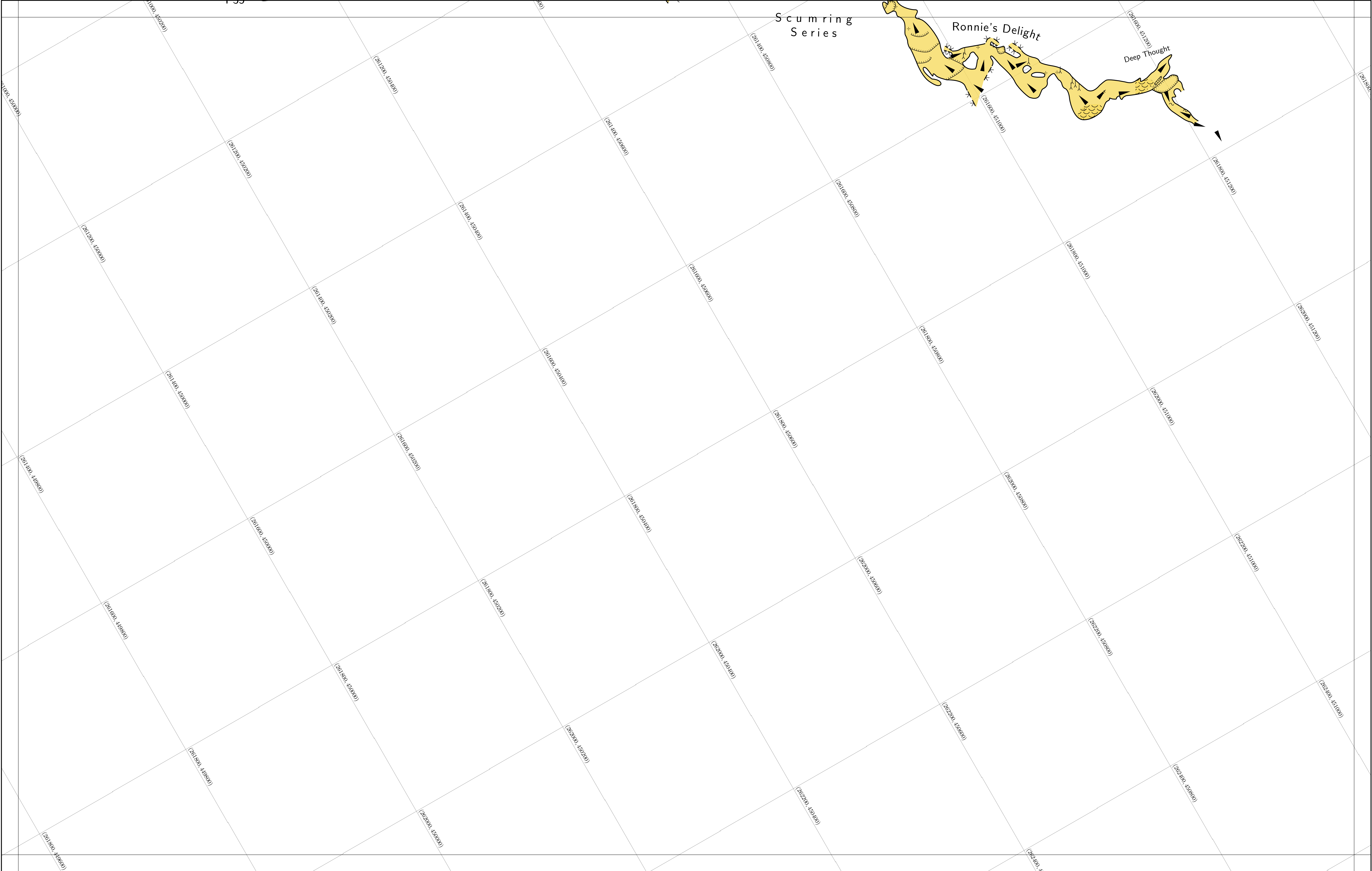
4 -2 (11) clearwater.fake.l2.m

8  
⊕ 12



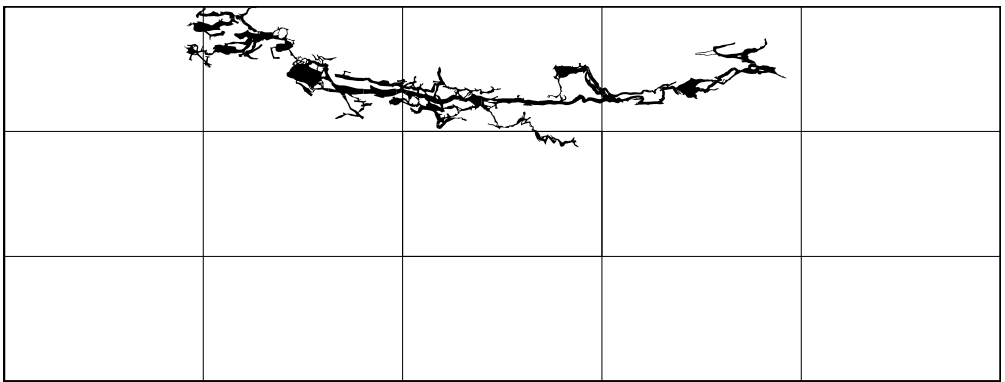
200 m






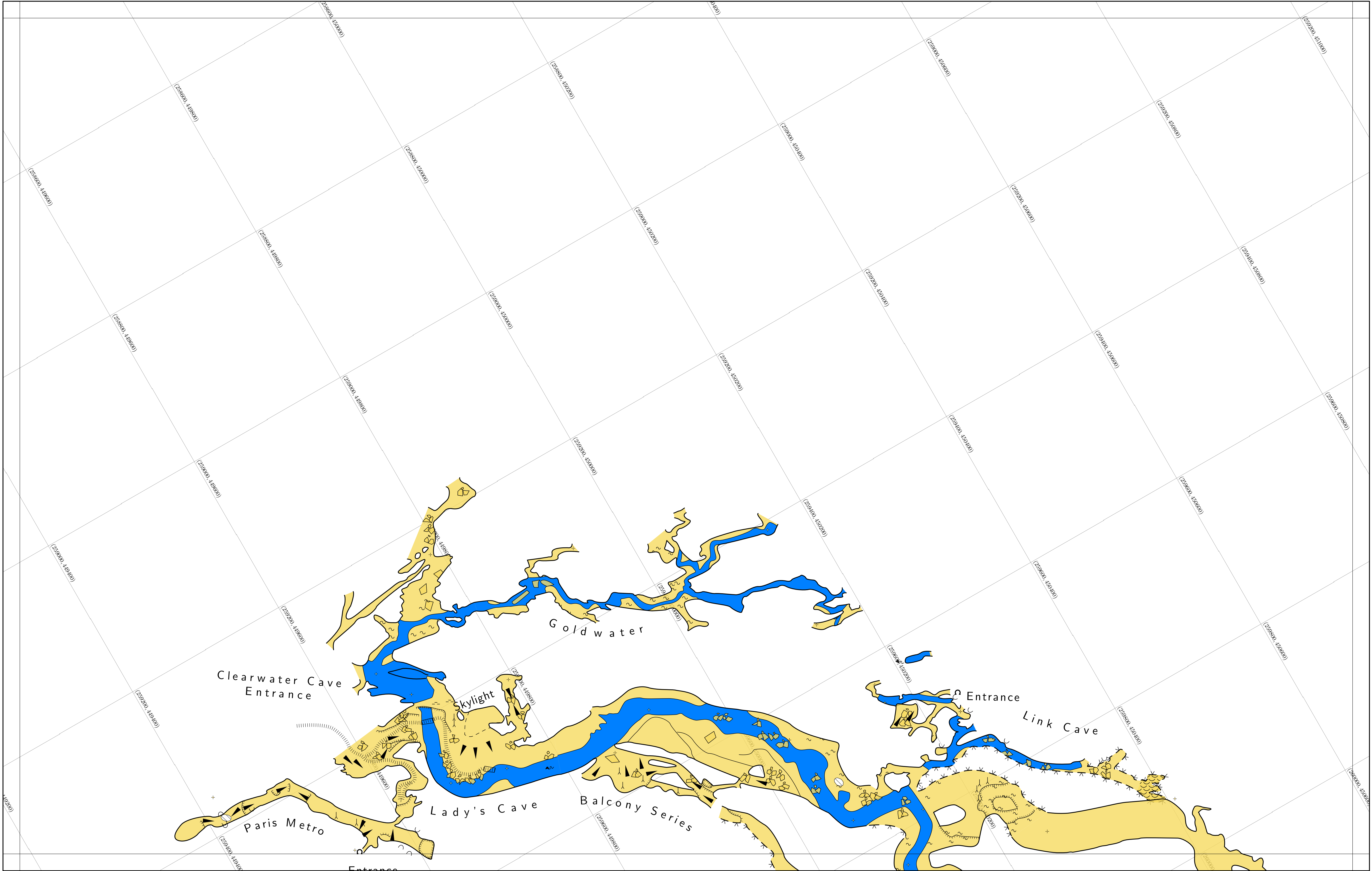
4 -1 (12) clearwater.fake.l2.m

9  
11 



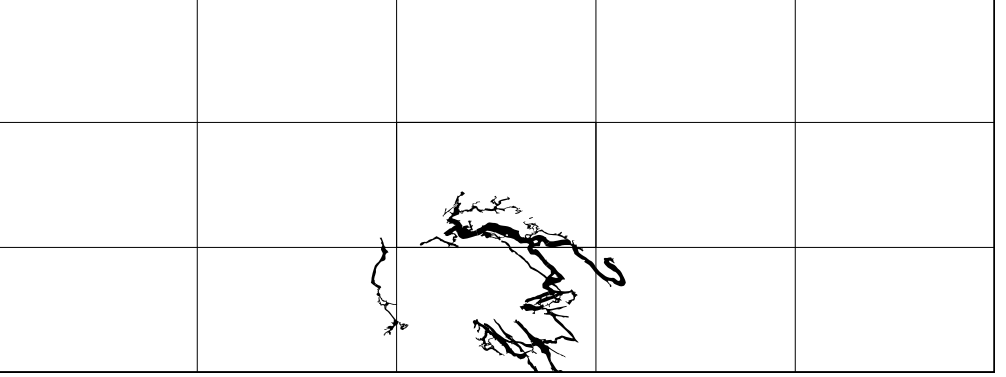







2 -2 (14) clearwater.fake.l1.m

13 15  
17





200 m






2 -1 (15) clearwater.fake.l1.m

14  
18



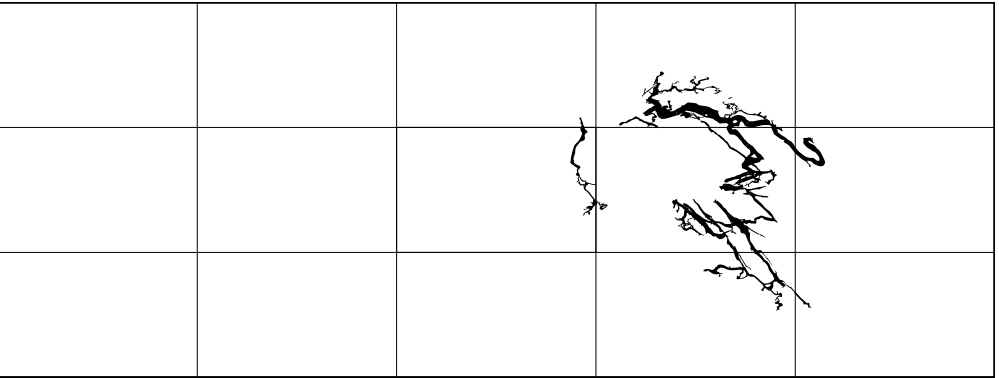

200 m



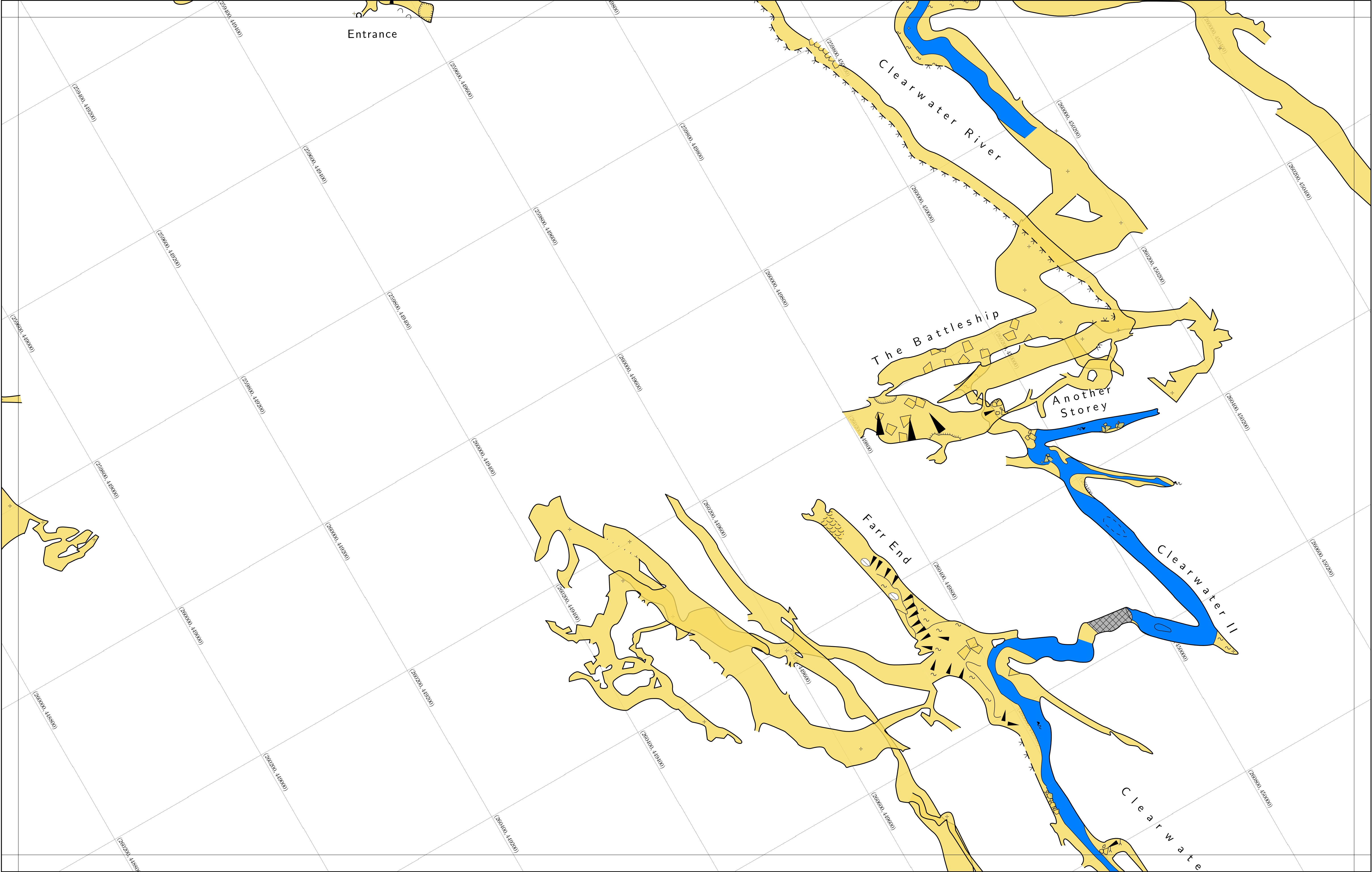
3 -3 (16) clearwater.fake.l1.m

13

17



200 m




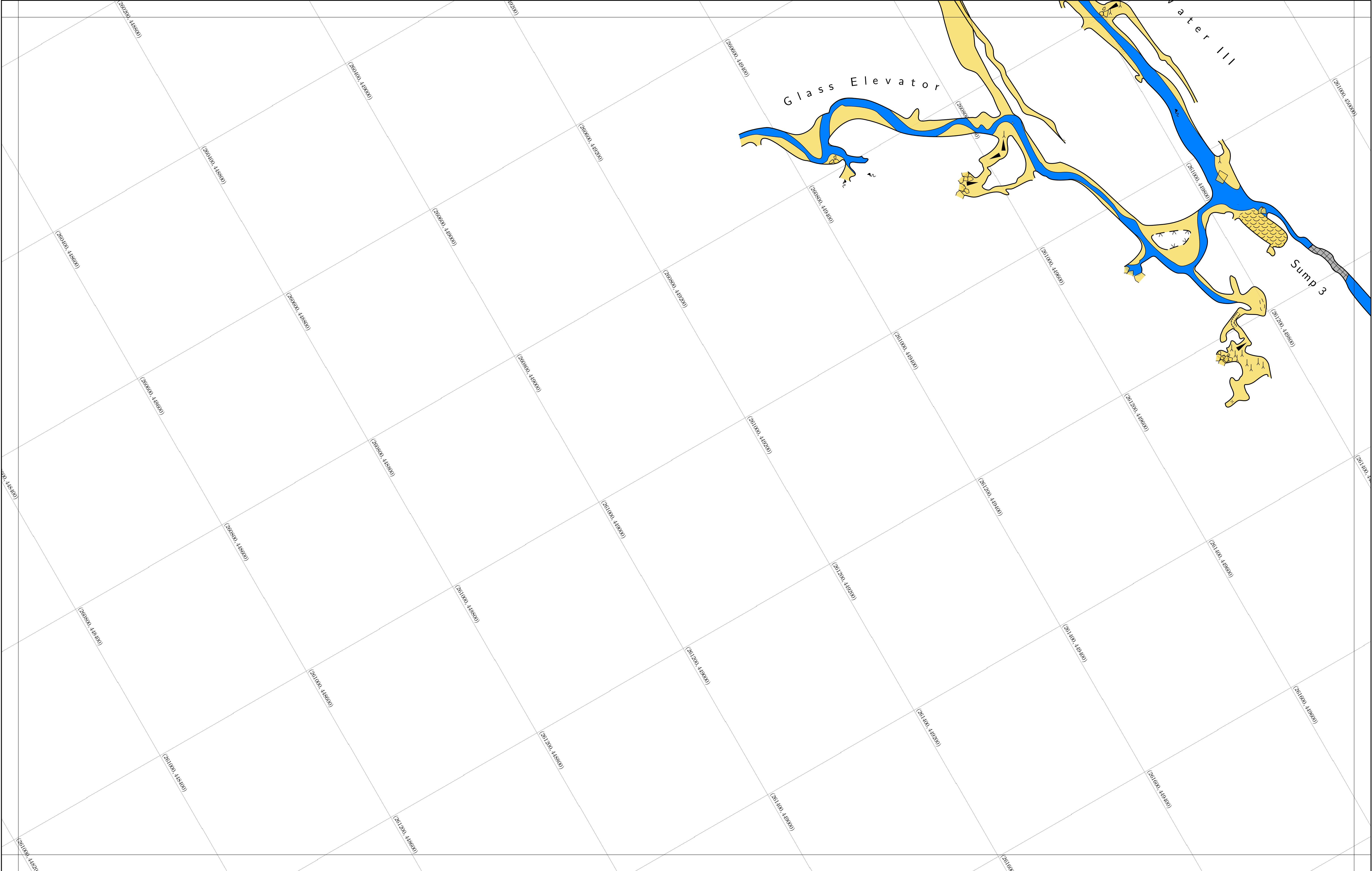
3 -2 (17) clearwater.fake.l1.m

14  
16 ± 18  
19

200 m

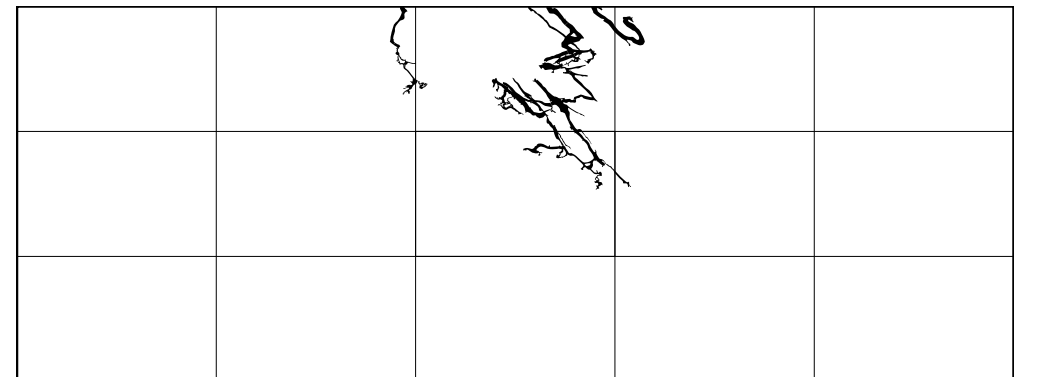







4 -2 (19) clearwater.fake.l1.m

17  
⊕ 20


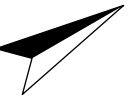


200 m



4 -1 (20) clearwater.fake.l1.m

















18  
19

















200 m



Legend

-  temporary survey station
-  entrance
-  wall
-  underlying wall
-  presumed wall
-  blocks, breakdown
-  air draught
-  floor step
-  floor meander
-  pitch
-  ceiling step
-  chimney
-  gradient/slope
-  rock border
-  blocks, breakdown
-  sand, silt

-  clay, mud
-  water, small pool
-  border
-  water
-  sump
-  sand, silt
-  clay, mud
-  flowstone
-  blocks, breakdown
-  water flow
-  spring
-  sink
-  flowstone
-  stalagmite
-  plankwalk