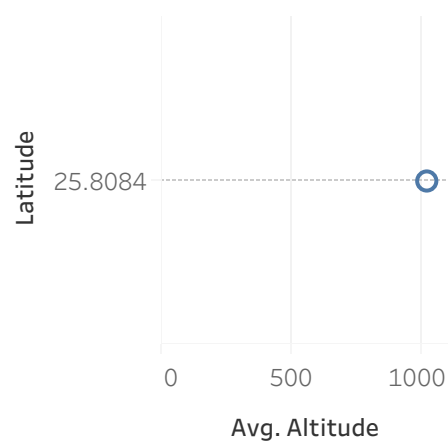
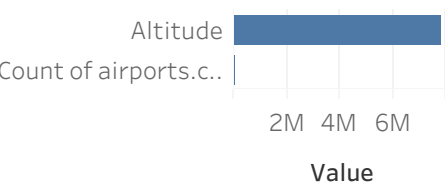


Altitude&Latitude




measure values & names

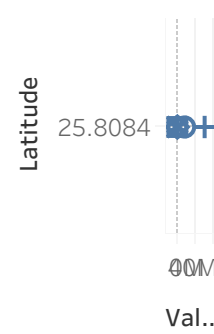


- Measure Names
- Altitude
 - Count of airports.csv
 - + Index
 - × Latitude
 - * Longitude
 - ◇ Timezone

SUM time-
zone &
AVG time-
zone



mesure
values &
latitude



longitude generated &
latitude generated

