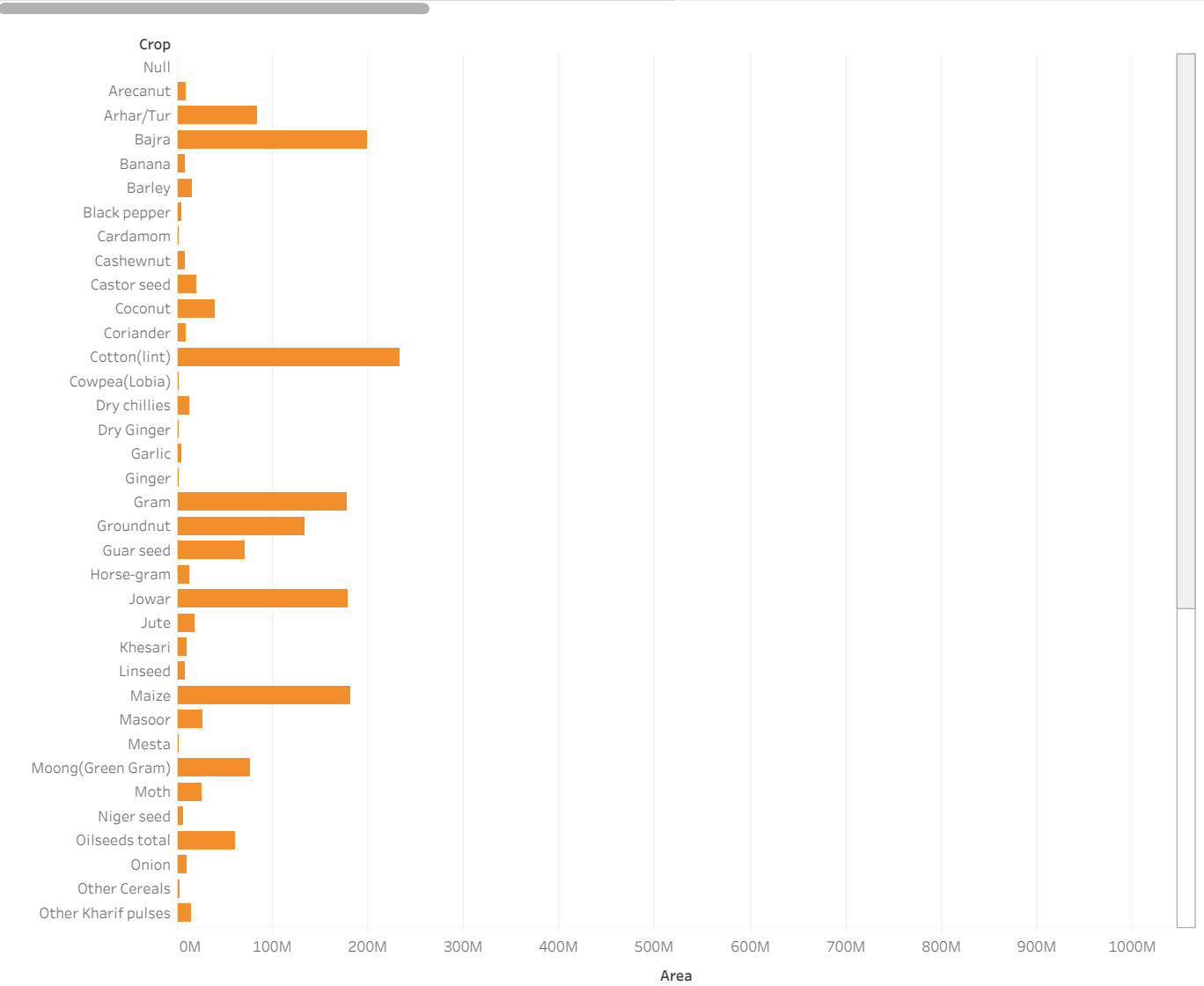


Story 1

It is a surface of land on which a crop is grown. In general the area measures for cadastral purposes includes in addition to the area cultivated headlands ditches and other non-cultivated areas

The harvested production per ha for the area under cultivation and area under cultivation as the area that corresponds to the total sown area

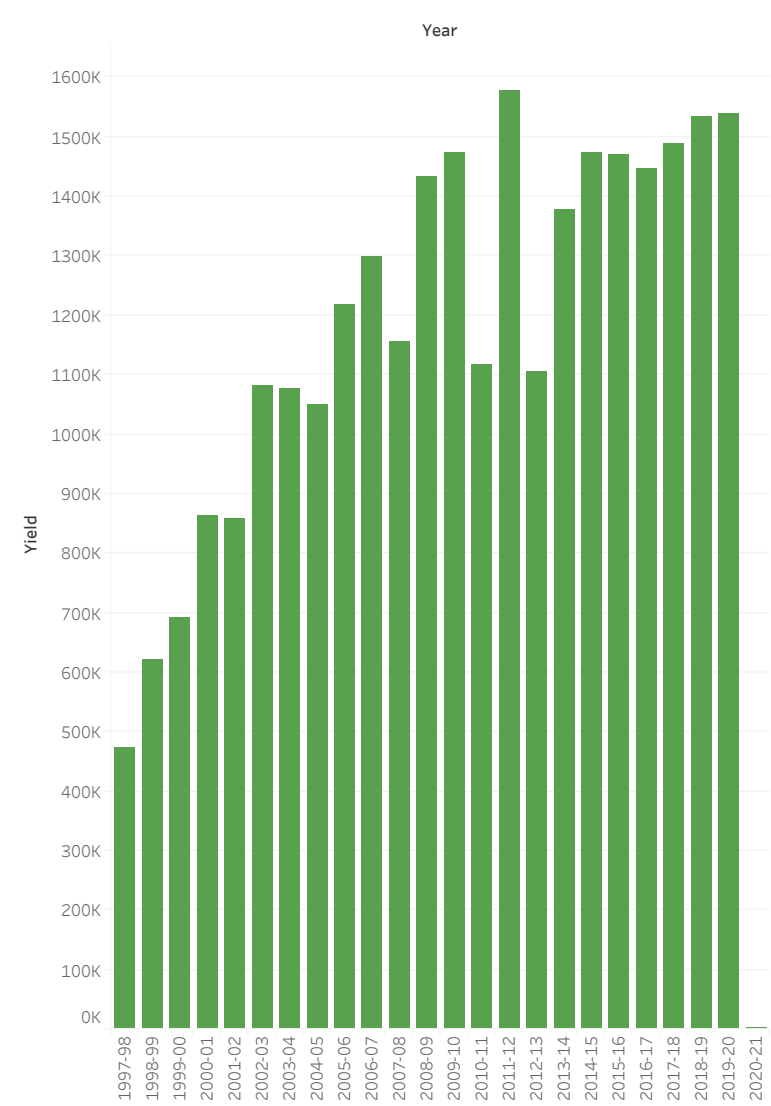


Story 1

It is a surface of land on which a crop is grown.In general the area measures for cadastral purposes i..

The harvested production per ha for the area under cultivation and area under cultivation as the area that corresponds to the total sown area

Latitude and longitude are the units that represents the coordinates at geographic coordinate system to ma..

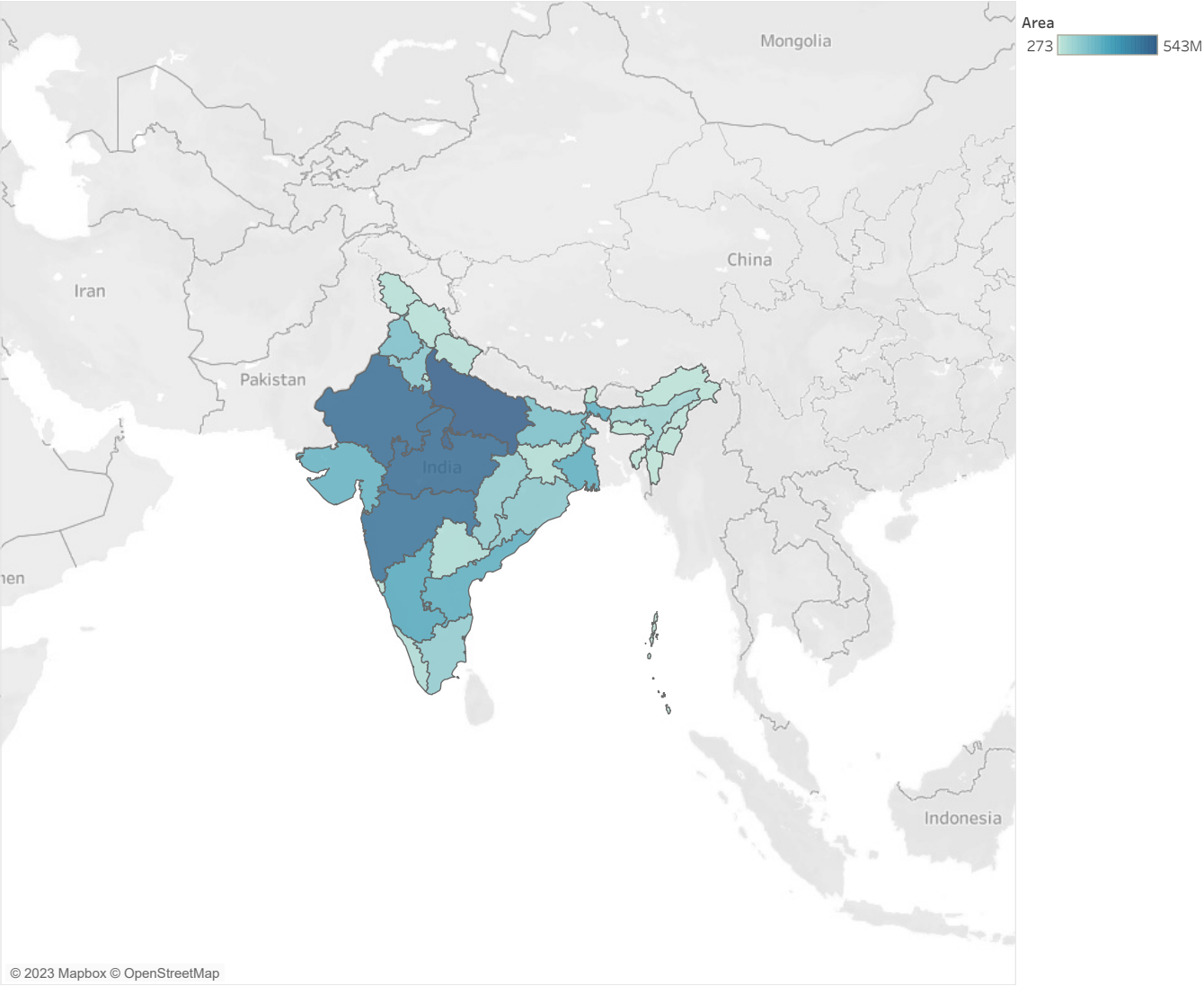


Story 1

The harvested production per ha for the area under cultivation and area under cultivation as the area ..

Latitude and longitude are the units that represents the coordinates at geographic coordinate system to make a search use the name of a place,city,state,or address,or click te location on the map

Seasonal products are products or services which are either not available in the marketplace during certain se..

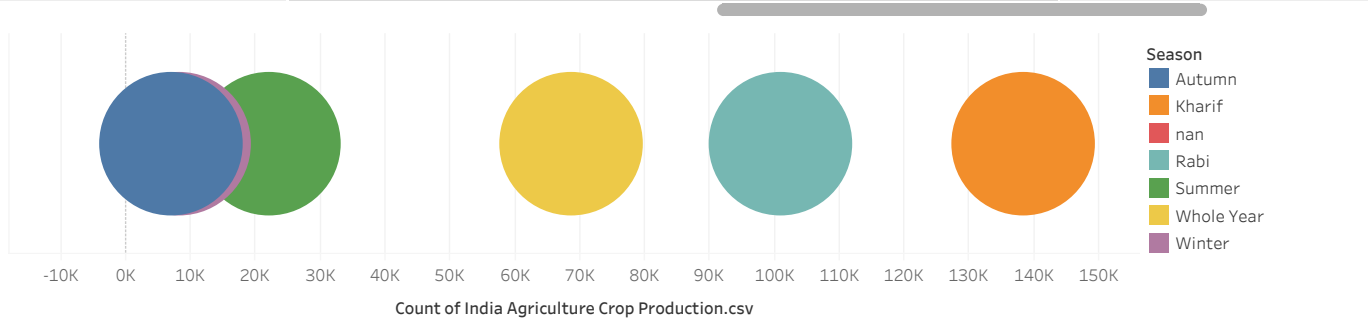


Story 1

Latitude and longitude are the units that represents the coordinates at geographic coordin..

Seasonal products are products or services which are either not available in the marketplace during certain seasons of the year

india is the second largest producer of wheat and rice the world's major food staples India is currently the world s..



Story 1

Seasonal products are products or services which are either not available in the marketplace during certain seasons of the year

india is the second largest producer of wheat and rice the world's major food staples India is currently the world second largest producer of several dry fruits agriculture based textile raw materials

