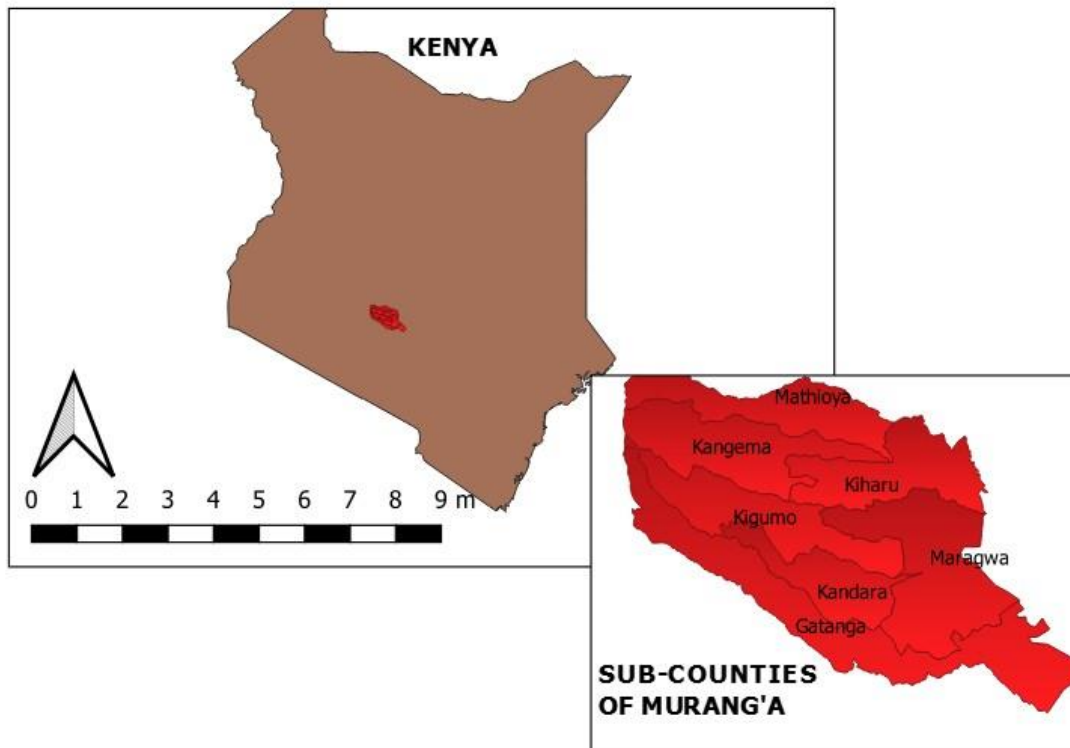


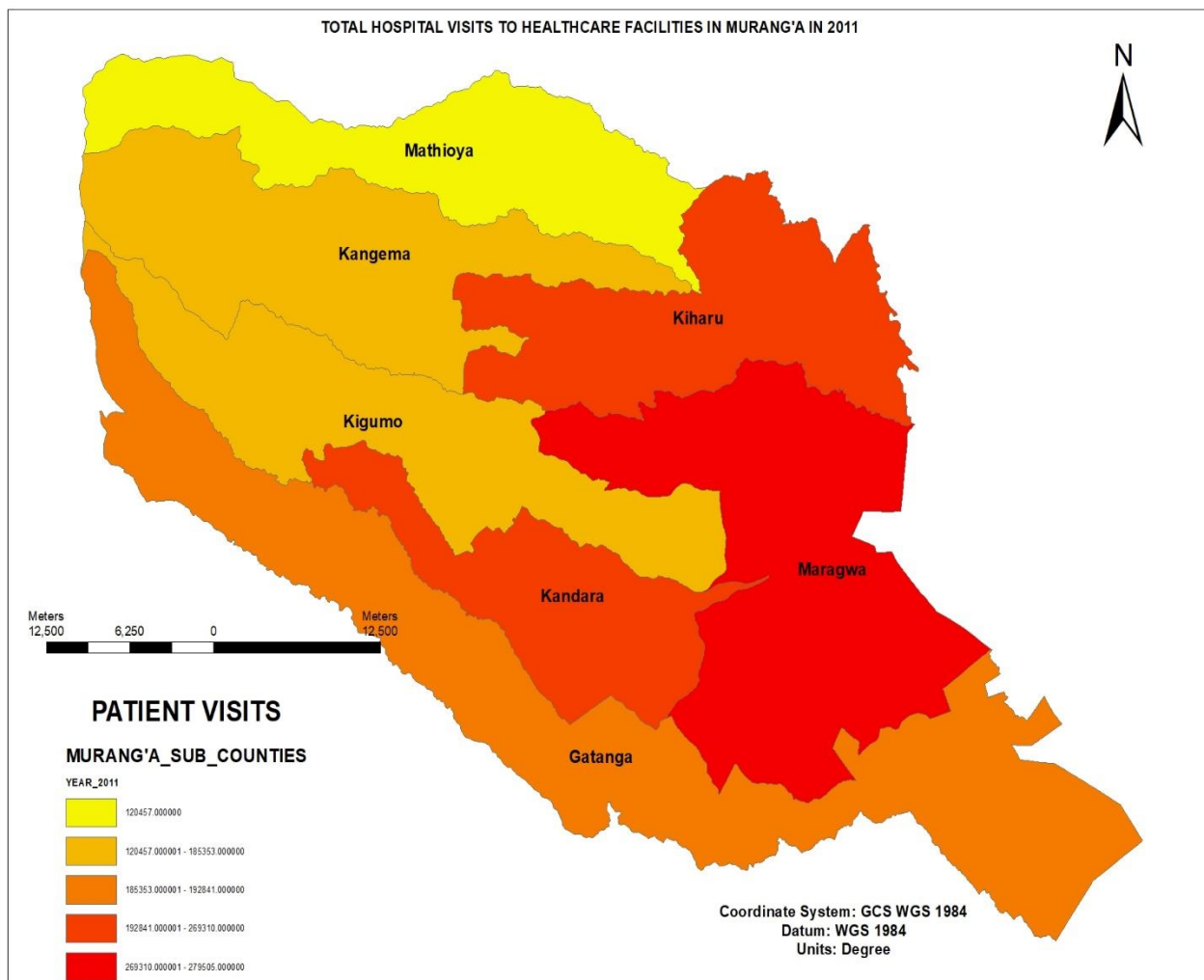
Preparation of our study region



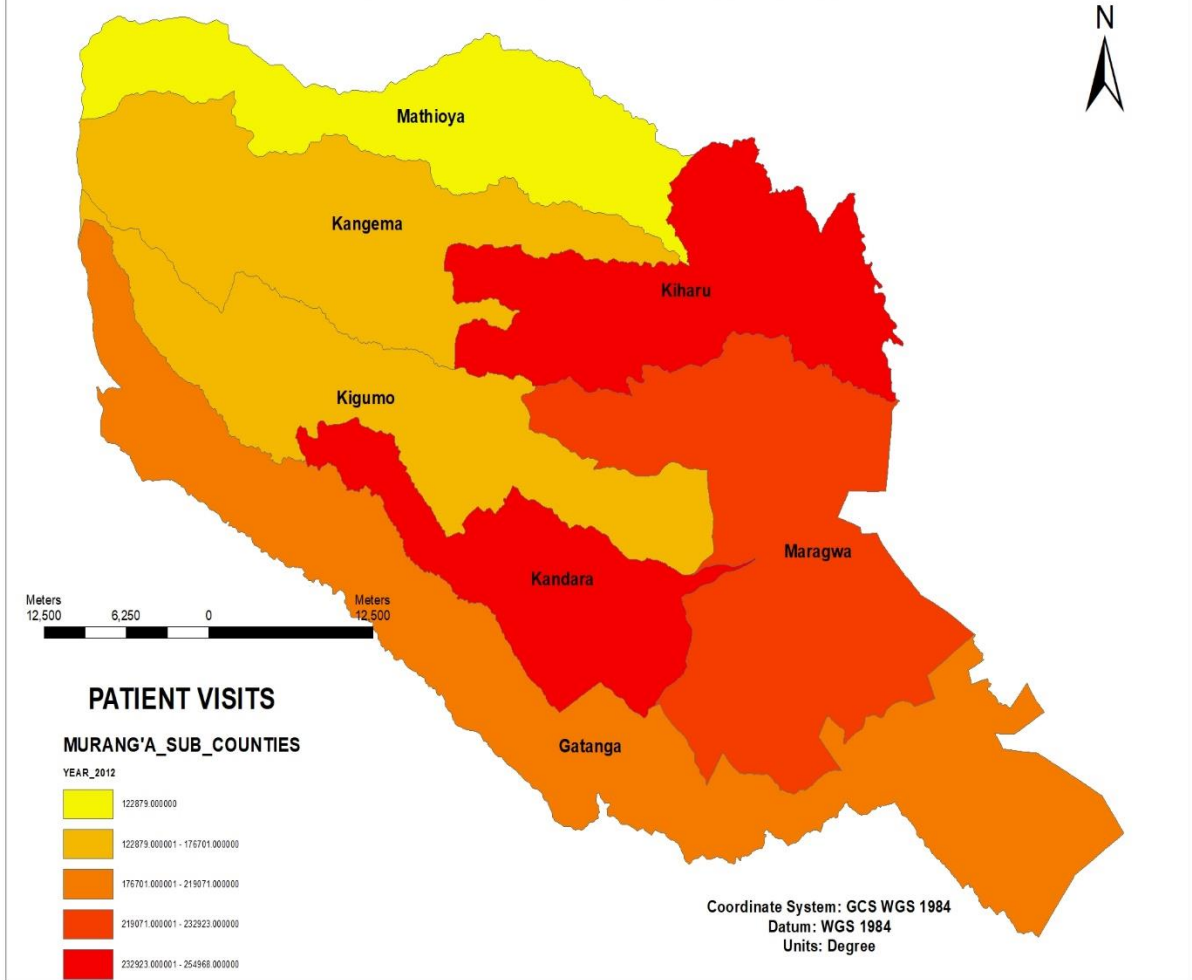
Analysis of total Hospital Visits Based in all the sub-counties of Murang'a

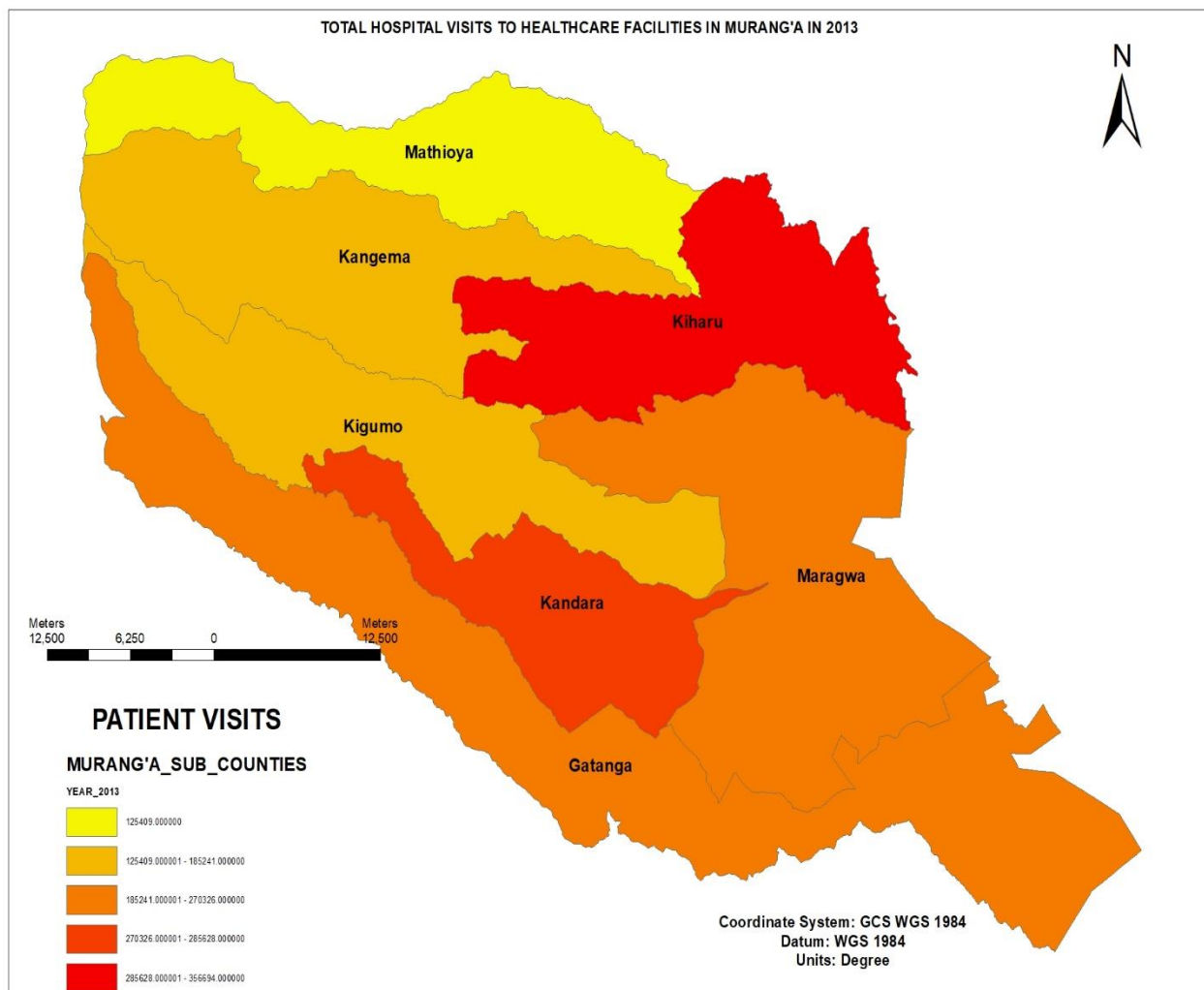
NB-Maragwa is Murang'a South sub-county

(For the years 2011,2012 and 2013)

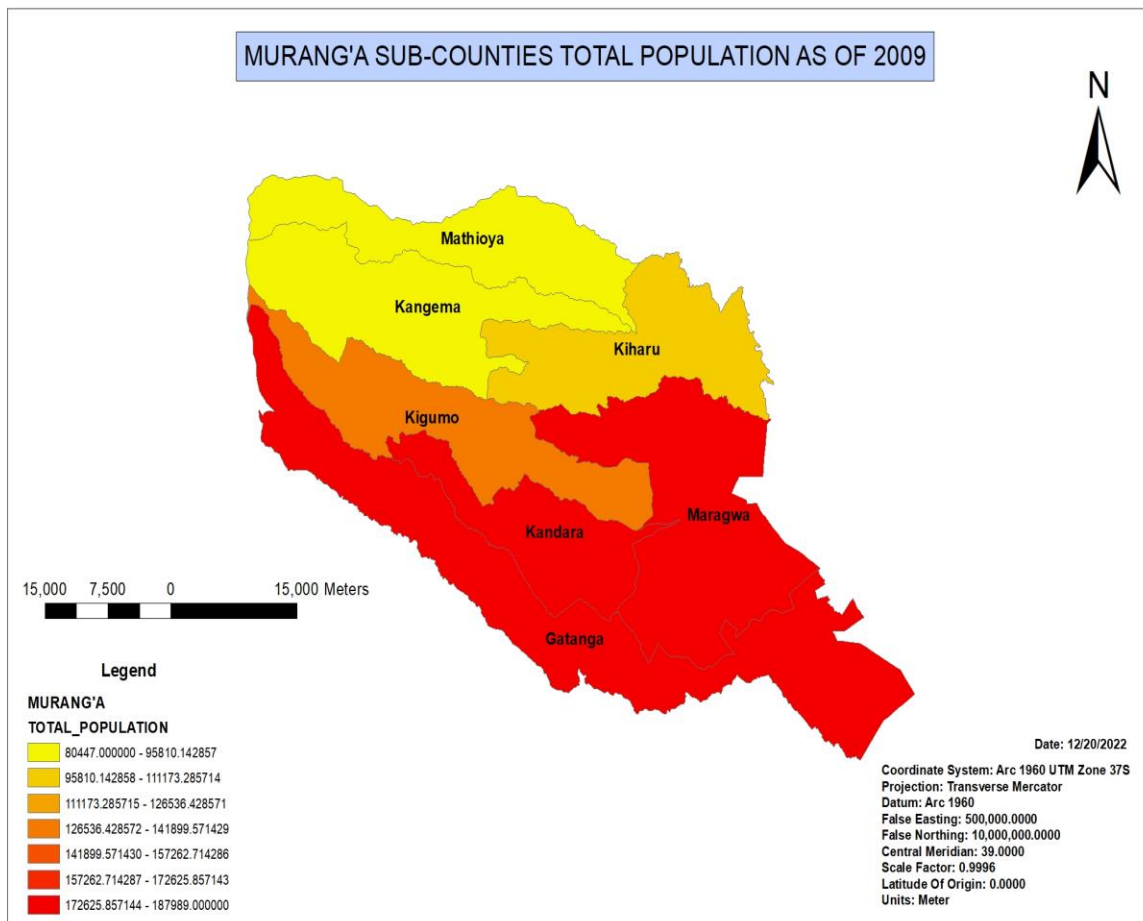


TOTAL HOSPITAL VISITS TO HEALTHCARE FACILITIES IN MURANG'A IN 2012



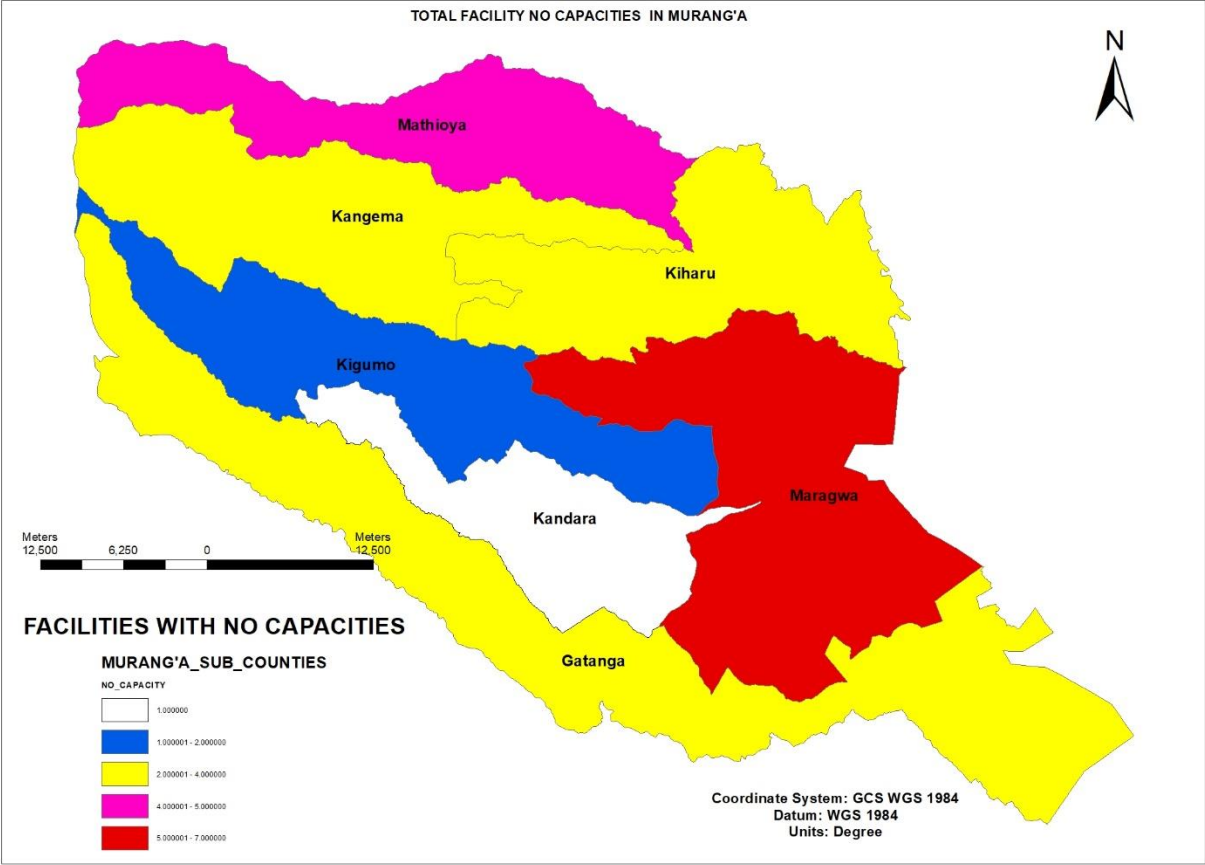


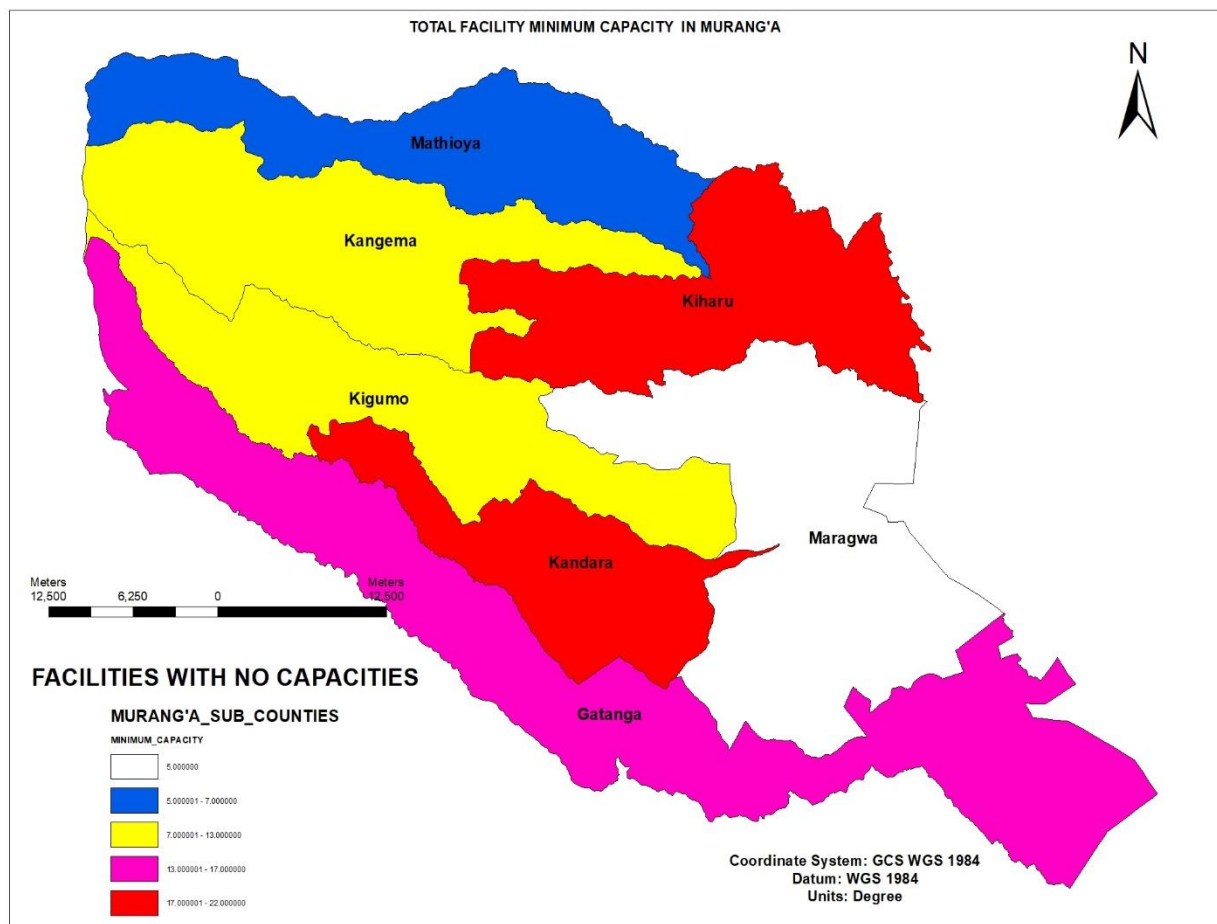
Total population in the Sub-counties as of Murang'a as of 2009 compared with the above total facility visits



Analysis of Facility capacities in all the sub-counties

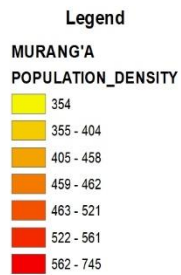
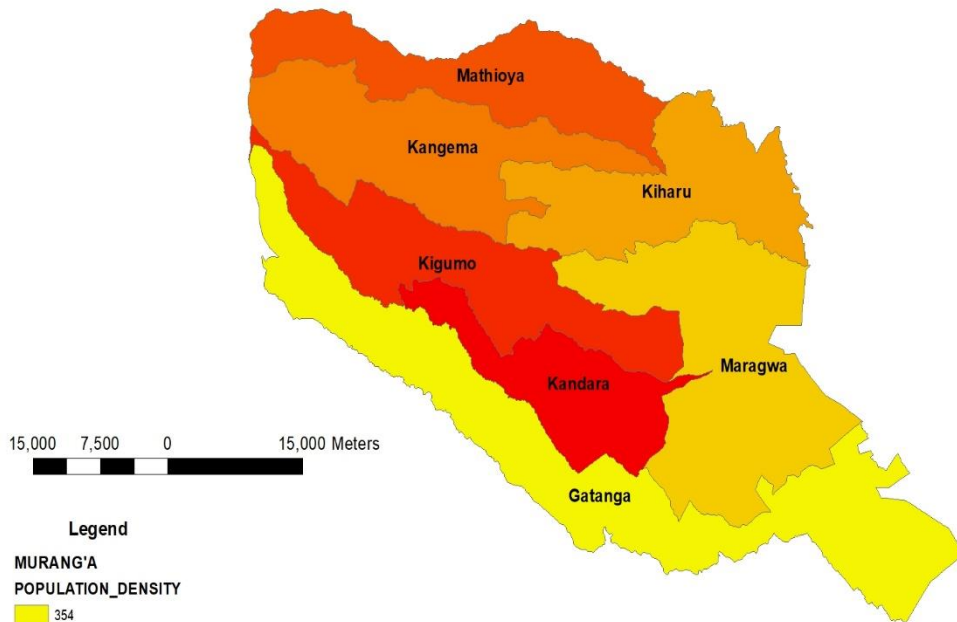
(No capacity, Minimum capacity and Sufficient capacity)





POPULATION DENSITIES OF MURANG'A COUNTY
(USING CENSUS STATISTICS OF 2009)

POPULATION DENSITIES OF THE SUB-COUNTIES OF MURANG'A AS OF 2009



Date: 12/20/2022

Coordinate System: Arc 1960 UTM Zone 37S
 Projection: Transverse Mercator
 Datum: Arc 1960
 False Easting: 500,000.0000
 False Northing: 10,000,000.0000
 Central Meridian: 39.0000
 Scale Factor: 0.9996
 Latitude Of Origin: 0.0000
 Units: Meter

