

OGC™ GeoPose 1.0: TypeScript

Table of Contents

Introduction	1
Use Cases	2
Augmented and Mixed Reality	2
Mobile Autonomy	2
Built Environment	3
Simulations, Replicas, and the Metaverse	3
Image Understanding	4
Goals of this Tutorial	4
Add GeoPose to applications	4
Linkage to WKT parsers and coordinate transformation libraries	4
Experiment with possible new features	5
Template applies to a wide range of object-oriented languages	5
Architecture	5
Eight Steps	5
TypeScript implementation	6
Step 1: Supporting Datatypes and Functions	6
Step 2: Positions	11
Step 3: Frame Transforms	14
Step 4: Orientations	19
Step 5: Abstract GeoPose	25
Step 6: Basic GeoPoses	26
Step 7: Advanced GeoPose	31
Step 8: Local [Geo]Pose	34
Example	37
TypeScript	37
Results	41
Copyright and License (MIT)	49
References	50

Introduction

NOTE

Latest version 7 February 2023. This documentation is maintained by Steve Smyth steve@opensiteplan.org If you have questions, please send them to me and I will answer them and/or add the answer, correction, or clarification to this document.

A frequent question is "How should I implement software that makes or manipulates OGC

GeoPoses?" This tutorial is one answer. It may not describe exactly the software you may need to build but I hope it gives you the necessary building blocks to see how you might proceed.

This tutorial describes one template for developing a software implementation supporting GeoPose 1.0 using any one of many modern object-oriented programming languages. The focus is on a TypeScript implementation but the principles are very similar for most programming languages supporting object-oriented design.

[OGC GeoPose 1.0](#) is a draft international standard for a family of JSON data objects representing the position and orientation of real or virtual entities. There are eight independent forms described in the standard. There are no dependencies between the forms. Each may be implemented independently. There is no requirement to implement any specific form or number of forms.

This tutorial only touches briefly on the **use** of GeoPose - another important topic.

Use Cases

Here are some examples of use cases where GeoPose can play a role.

The GeoPose use cases involve interactions between information systems or between an information system and a storage medium. The essential role of a GeoPose is to convey the position and orientation of a real or virtual object. The possibility of chained transformational relationships and cross-linkages between chains affords representation of complex pose relationships and a way to bring a collection of related GeoPoses in a common geographic reference frame.

Augmented and Mixed Reality

Augmented Reality (AR) integrates synthetic objects or synthetic representations of real objects with a physical environment. Geospatial AR experiences can use GeoPose to position synthetic objects or their representations in the physical environment. The geospatial connection provides a common reference frame to support integration in AR.

- Stored representation of synthetic objects
- Positioning information to support integration of synthetic object data in a representation or visualization of the physical environment
- Report of position and orientation from a mobile device to an AR network service
- Input to visual occlusion calculations
- Input to ray-casting and line-of-sight calculations
- Input to proximity calculations
- Input and output to and from trajectory projection calculations

Mobile Autonomy

Autonomous vehicles are mobile objects that move through water, across a water surface, in the air, through the solid earth (tunnel boring machine), on the land surface, or in outer space without

real-time control by an independent onboard operator. A pose captures the essential information in positioning and orienting a moving object. Sensors attached to mobile elements have their own poses and a chain of reference frame transformations enables common reference frames to be used for data fusion. The possibility of relating the vehicle to other elements of the environment via a common reference frame is essential.

- Provide accurate visual positioning and guidance based on one or more services based on a 3D representation of the real world combined with real time detection and location of real world objects
- Calculate parameters such as distances and routes
- Record the trajectory of a moving vehicle.

Built Environment

The built environment consists of objects constructed by humans and located in physical space. Buildings, roads, dams, railways, and underground utilities are all part of the built environment. The location and orientation of built objects, especially those whose view is occluded by other objects is essential information needed for human interaction with the built environment. A common reference frame tied to the earth's surface facilitates the integration of these objects when their representations are supplied by different sources.

- Specify the position and orientation of visible objects and objects that are underground or hidden within a construction.
- Compactly and consistently specify or share the location and pose of objects in architecture, design and construction.

Simulations, Replicas, and the Metaverse

Synthetic environments contain collections of moving objects, which themselves may be composed of connected and articulated parts, in an animation or simulation environment that contains a fixed background of air, land, water, vegetation, built objects, and other non-moving elements. The assembly is animated over some time period to provide visualizations or analytical results of the evolving state of the modelled environment. Synthetic environments support training, rehearsal, and archival of activities and events. The location and orientation of the movable elements of a scene are the key data controlling animation of in a synthetic environment. Since there may be multiple possible animations consistent with observations, storage of the sequences of poses of the actors, vehicles, and other objects is a direct and compact way of representing the variable aspects of the event. Access to one or more common reference frames through a graph of frame transformations makes a coherent assembly possible.

- Record pose relationships of all mobile elements in an environment
- Track targets from a moving platform
- Control animation of mobile elements in an environment using stored pose time sequences

Image Understanding

3D image understanding is the segmentation of an image or sequence of images into inferred 3D objects in specific semantic categories, possibly determining or constraining their motion and/or geometry. One important application of image understanding is the recognition of moving elements in a time series of images. A pose is a compact representation of the key geometric characteristics of a moving element. In addition to moving elements sensed by an imaging device, it is often useful to know the pose of the sensor or imaging device itself. A common geographic reference frame integrates the objects into a single environment.

- Instantaneous and time series locations and orientations of mobile objects
- Instantaneous and time series location and orientation of an optical and/or depth imaging device using Simultaneous Location And Mapping (SLAM)
- Instantaneous and time series estimation of the changes in location and orientation of an object using an optical imaging device (Visual Odometry)
- Instantaneous and time series location and orientation of an optical imaging device used for photogrammetry

Goals of this Tutorial

The OGC GeoPose 1.0 standard does not specify anything about software design or programming language. The primary goal of this tutorial is to walk through a design and implementation of software that works well with OGC GeoPose 1.0 and which can be integrated in to applications that create or receive GeoPose 1.0 data objects. The only requirement is that the language offer basic object-oriented programming support.

There are several specific goals:

Add GeoPose to applications

An example library makes it less difficult to start quickly and have a level of confidence that the operations are performed correctly. The answers to many practical questions can be found in the code.

Linkage to WKT parsers and coordinate transformation libraries

GeoPose is based on an abstraction of transformations linking pairs of spaces or their associated reference frames. Many of the definitions of reference frames are complex and described in terms specific to a particular discipline, such as geodesy, surveying, or astrophysics. Experts in these disciplines have built specialized databases and transformation software. It is highly desirable to be able to use their work.

One very useful example is the PROJ coordinate transformation library either used by itself or as part of the Geospatial Data Abstraction Library (GDAL) library. This tutorial uses an interface to

PROJ to implement a range of more general transformations.

Many frame specifications follow ISO 19111 and can be expressed as "well-known-text" structures that define datum, coordinate system, and transformation methods. Linkage to mature libraries such as GDAL and PROJ can also eliminate the need to parse and interpret these specialized structures within a GeoPose implementation.

Experiment with possible new features

Having a working implementation of the standardized elements of GeoPose 1.0 makes it easy to experiment with new features that might be proposed for a new version of the standard. I give two examples of how this can be done. First, I have provided three new properties for the Basic and Advanced GeoPoses that have proved to be useful in my GeoPose applications. These additional properties serialize as additional JSON properties, which are explicitly allowed by the standard. Second, I have included the "Local" (Geo)Pose. Local is the closest to the usual concept of a pose in computer graphics. It is designed to allow chains and trees in the space of the rotated local tangent plane, east-north-up Cartesian coordinate system associated with the inner frame of Basic GeoPoses. The Local GeoPose can be expressed as an Advanced GeoPose but creating a simplified version with the frame transformation hardwired makes for clearer programming. I have not done so in this tutorial but it would be possible to configure the JSON serialization to output the Advanced equivalent, rather than a non-standard form.

Template applies to a wide range of object-oriented languages

The design only relies on a few basic O-O concepts and capabilities. These are supported by a wide range of old and new languages. In this and a companion C# post, I will cover **TypeScript 4.9.5** and **C# 11 - .NET 6**. In future posts, I will continue with some or all of C++, Java, Swift, Kotlin, and Python.

Architecture

There are many possible implementations. My primary consideration is a simple and completely hierarchical design - patterned to meet the capabilities of common object-oriented languages. I also wanted to make it possible to consider individual parts in isolation and then to assemble them into a GeoPose inheritance tree.

I describe the parts in reverse order of dependency. By the time you get to the Abstract GeoPose, there will be enough elements to start assembling them into the final structures.

Eight Steps

The development steps outlined here proceed from independent components to three categories of GeoPoses: Basic, Advanced, and Local. Note that Local GeoPoses are within the scope of the GeoPose 1.0 logical model but must be serialized as Advanced GeoPoses to be compliant data objects.

- Step 1: Supporting Datatypes and Functions
- Step 2: Positions
- Step 3: Frame Transforms
- Step 4: Orientations
- Step 5: Abstract GeoPose
- Step 6: Basic GeoPoses
- Step 7: Advanced GeoPose
- Step 8: Local Pose

TypeScript implementation

The following is the sequence of steps for a TypeScript implementation:

Step 1: Supporting Datatypes and Functions

Start here.

There are two simple datatypes that encapsulate an identifier and a time instant: PoseID and TimeValue. They are used in several of the classes. They are separated out because their design is dependent on the application domain and the need to interoperate with other systems. The GeoPose 1.0 standard does not specify any identifier and it defines a "valid Time" for only some of the GeoPose forms. Experience with the GeoPose since the initial publication shows the utility of references to GeoPoses and to having times associated with many individual GeoPoses.

Note that additional (private) properties may be added to most otherwise compliant GeoPose elements.

PoseID

PoseID has a single property - an id string.

UnixTime

UnixTime has a single property - a string representation of the number of Unix time seconds multiplied by 1 000 for millisecond resolution.

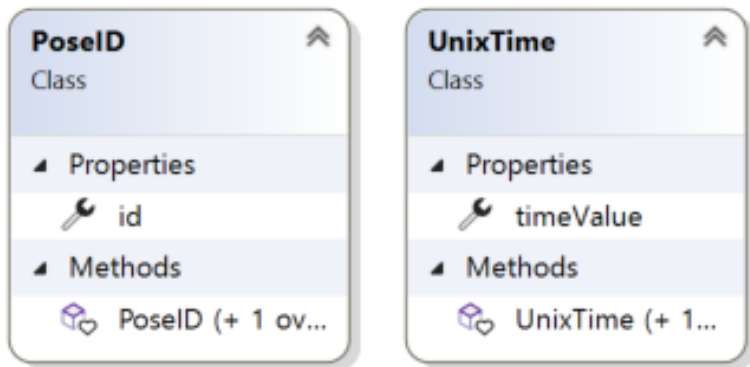


Figure 1. The PoseID and UnixTime Extras Classes

Coordinate conversion

The methods of the LTP_ENU class are needed to support the Basic and Advanced classes' frame transformations. The GeoPose implementations must implement the actual transformations implied or designated by the class or outer and inner frame definitions. This in contrast to the GeoPose data objects, which carry no explicit information about how the transformations should be carried out.

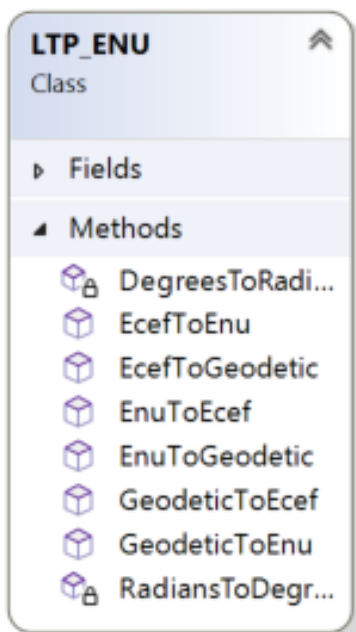


Figure 2. Calculation Support Classes

The calculation support classes are not needed to create or consume GeoPose data objects but they **are** needed to actually use the GeoPoses in an application.

TypeScript implementation:

Datatypes

[Copyright and License \(MIT\)](#)

```
// Implementation step: 1 - start here.
// These classes are non-structural elements.
// These are part of optional elements that are allowed but not standardized.

export class PoseID {
  public constructor(id: string) {
    this.id = id;
  }
  public id: string = "";
}

export class UnixTime {
  // Constructor from long integer count of UNIX Time seconds x 1000
  public constructor(longTime: number) {
    this.timeValue = longTime.toString();
  }
  public timeValue: string = "";
}
```

LTP_ENU coordinate conversion

[Copyright and License \(MIT\)](#)

```
import * as Position from "./Position";

export class LTP_ENU {
  // WGS-84 geodetic constants
  readonly a: number = 6378137.0; // WGS-84 Earth semimajor axis (m)
  readonly b: number = 6356752.314245; // Derived Earth semiminor axis (m)
  readonly f: number = (this.a - this.b) / this.a; // Ellipsoid Flatness
  readonly f_inv: number = 1.0 / this.f; // Inverse flattening
  readonly a_sq: number = this.a * this.a;
  readonly b_sq: number = this.b * this.b;
  readonly e_sq: number = this.f * (2.0 - this.f); // Square of Eccentricity
  readonly toRadians: number = Math.PI / 180.0;
  readonly toDegrees: number = 180.0 / Math.PI;

  // Convert WGS-84 Geodetic point (lat, lon, h) to the
  // Earth-Centered Earth-Fixed (ECEF) coordinates (x, y, z).
  public GeodeticToEcef(
    from: Position.GeodeticPosition,
    to: Position.CartesianPosition
  ): void {
    // Convert to radians in notation consistent with the paper:
    var lambda = from.lat * this.toRadians;
    var phi = from.lon * this.toDegrees;
    var s = Math.sin(lambda);
    var N = this.a / Math.sqrt(1.0 - this.e_sq * s * s);
```



```

var sin_lambda = Math.sin(lambda);
var cos_lambda = Math.cos(lambda);
var cos_phi = Math.cos(phi);
var sin_phi = Math.sin(phi);

to.x = (from.h + N) * cos_lambda * cos_phi;
to.y = (from.h + N) * cos_lambda * sin_phi;
to.z = (from.h + (1 - this.e_sq) * N) * sin_lambda;
}

// Convert the Earth-Centered Earth-Fixed (ECEF) coordinates (x, y, z) to
// (WGS-84) Geodetic point (lat, lon, h).
public EcefToGeodetic(
    from: Position.CartesianPosition,
    to: Position.GeodeticPosition
): void {
    var eps = this.e_sq / (1.0 - this.e_sq);
    var p = Math.sqrt(from.x * from.x + from.y * from.y);
    var q = Math.atan2(from.z * this.a, p * this.b);
    var sin_q = Math.sin(q);
    var cos_q = Math.cos(q);
    var sin_q_3 = sin_q * sin_q * sin_q;
    var cos_q_3 = cos_q * cos_q * cos_q;
    var phi = Math.atan2(
        from.z + eps * this.b * sin_q_3,
        p - this.e_sq * this.a * cos_q_3
    );
    var lambda = Math.atan2(from.y, from.x);
    var v = this.a / Math.sqrt(1.0 - this.e_sq * Math.sin(phi) * Math.sin(phi));
    to.h = p / Math.cos(phi) - v;

    to.lat = phi * this.toDegrees;
    to.lon = lambda * this.toDegrees;
}

// Converts the Earth-Centered Earth-Fixed (ECEF) coordinates (x, y, z) to
// East-North-Up coordinates in a Local Tangent Plane that is centered at the
// (WGS-84) Geodetic point (lat0, lon0, h0).
public EcefToEnu(
    from: Position.CartesianPosition,
    origin: Position.GeodeticPosition,
    to: Position.CartesianPosition
): //double x, double y, double z,
//double lat0, double lon0, double h0,
//out double xEast, out double yNorth, out double zUp):
void {
    // Convert to radians in notation consistent with the paper:
    var lambda = origin.lat * this.toRadians;
    var phi = origin.lon * this.toDegrees;
    var s = Math.sin(lambda);
    var N = this.a / Math.sqrt(1.0 - this.e_sq * s * s);

```

```

var sin_lambda = Math.sin(lambda);
var cos_lambda = Math.cos(lambda);
var cos_phi = Math.cos(phi);
var sin_phi = Math.sin(phi);

var x0: number = (origin.h + N) * cos_lambda * cos_phi;
var y0: number = (origin.h + N) * cos_lambda * sin_phi;
var z0: number = (origin.h + (1 - this.e_sq) * N) * sin_lambda;

var xd: number = from.x - x0;
var yd: number = from.y - y0;
var zd: number = from.z - z0;

// This is the matrix multiplication
to.x = -sin_phi * xd + cos_phi * yd;
to.y =
    -cos_phi * sin_lambda * xd - sin_lambda * sin_phi * yd + cos_lambda * zd;
to.z =
    cos_lambda * cos_phi * xd + cos_lambda * sin_phi * yd + sin_lambda * zd;
}

// Inverse of EcefToEnu. Converts East-North-Up coordinates (xEast, yNorth, zUp) in
a
// Local Tangent Plane that is centered at the (WGS-84) Geodetic point (lat0, lon0,
h0)
// to the Earth-Centered Earth-Fixed (ECEF) coordinates (x, y, z).
public EnuToEcef(
    from: Position.CartesianPosition,
    origin: Position.GeodeticPosition,
    to: Position.CartesianPosition
): void {
    // Convert to radians in notation consistent with the paper:
    var lambda = origin.lat * this.toRadians;
    var phi = origin.lon * this.toRadians;
    var s = Math.sin(lambda);
    var N = this.a / Math.sqrt(1.0 - this.e_sq * s * s);

    var sin_lambda = Math.sin(lambda);
    var cos_lambda = Math.cos(lambda);
    var cos_phi = Math.cos(phi);
    var sin_phi = Math.sin(phi);

    var x0: number = (origin.h + N) * cos_lambda * cos_phi;
    var y0: number = (origin.h + N) * cos_lambda * sin_phi;
    var z0: number = (origin.h + (1.0 - this.e_sq) * N) * sin_lambda;

    var xd: number =
        -sin_phi * from.x -
        cos_phi * sin_lambda * from.y +
        cos_lambda * cos_phi * from.z;

```

```

var yd: number =
    cos_phi * from.x -
    sin_lambda * sin_phi * from.y +
    cos_lambda * sin_phi * from.z;
var zd: number = cos_lambda * from.y + sin_lambda * from.z;

to.x = xd + x0;
to.y = yd + y0;
to.z = zd + z0;
}

// Convert the geodetic WGS-84 coordinated (lat, lon, h) to
// East-North-Up coordinates in a Local Tangent Plane that is centered at the
// (WGS-84) Geodetic point (lat0, lon0, h0).
public GeodeticToEnu(
    from: Position.GeodeticPosition,
    origin: Position.GeodeticPosition,
    to: Position.CartesianPosition
): void //double lat0, double lon0, double h0,
//out double xEast, out double yNorth, out double zUp)
{
    let ecef = new Position.CartesianPosition(0, 0, 0);
    this.GeodeticToEcef(from, ecef);
    this.EcefToEnu(ecef, origin, to);
}

public EnuToGeodetic(
    from: Position.CartesianPosition,
    origin: Position.GeodeticPosition,
    to: Position.GeodeticPosition
): void //double xEast, double yNorth, double zUp,
//double lat0, double lon0, double h0,
//out double lat, out double lon, out double h
{
    let ecef = new Position.CartesianPosition(0, 0, 0);
    this.EnuToEcef(from, origin, ecef);
    this.EcefToGeodetic(ecef, to);
}
}

```

Step 2: Positions

The Position class and its derivatives represent different styles of using three coordinate values to designate a position in a three-dimensional space.

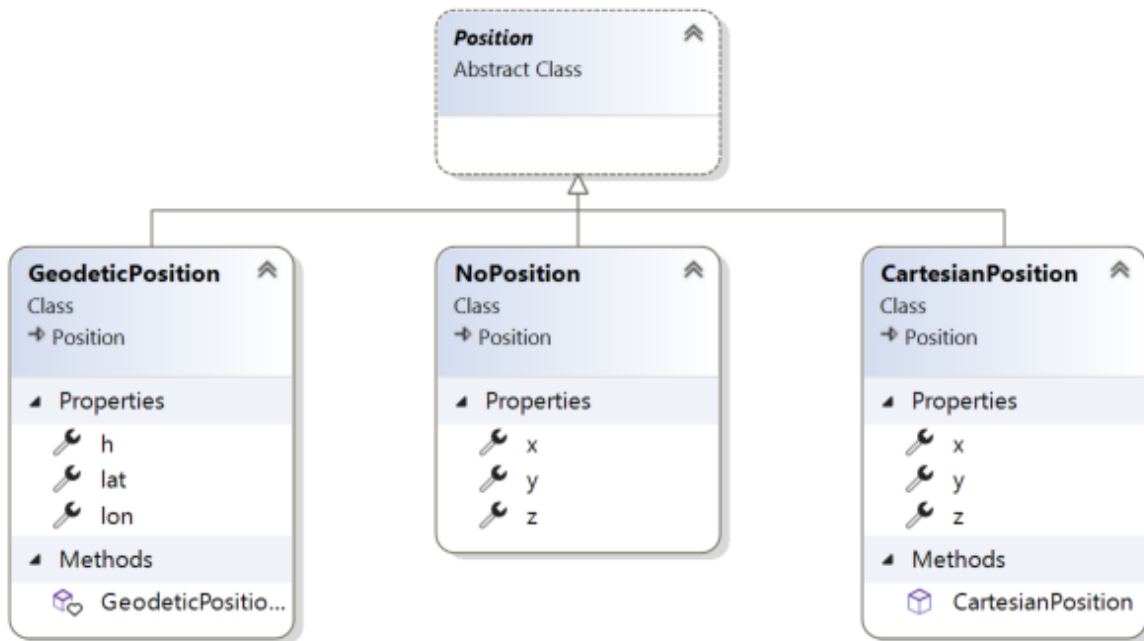


Figure 3. Positions

GeoPose 1.0 supports both a geodetic form and a Cartesian form. These forms are used in both frame transformations and orientation (rotation) transformations, both as quantities to be transformed and, in some cases, as a parameter of a family of transformations. Since some transformations are not possible, due to a mathematical singularity, unavailability of a transformation, or a runtime error in the transformation calculation, the NoPosition position is used as a "null" value. Each of the coordinates of the NoPosition are the IEEE 754 value NaN.

TypeScript implementation:

[Copyright and License \(MIT\)](#)

```

// Implementation step: 2 - follows Extras.
// These classes define positions in a 3D frame using different conventions.

/// <summary>
/// The abstract root of the Position hierarchy.
/// <note>
/// Because these various ways to express Position share no underlying structure,
/// the abstract root class definition is simply an empty shell.
/// </note>
/// </summary>
export abstract class Position {}

/// <summary>
/// GeodeticPosition is a specialization of Position for using two angles and a height
/// for geodetic reference systems.
/// </summary>
export class GeodeticPosition extends Position {
  public constructor(lat: number, lon: number, h: number) {
    super();
  }
}
  
```

```

    this.lat = lat;
    this.lon = lon;
    this.h = h;
}

/// <summary>
/// A latitude in degrees, positive north of equator and negative south of equator.
/// The latitude is the angle between the plane of the equator and a plane tangent
to the ellipsoid at the given point.
/// </summary>
public lat: number;
/// <summary>
/// A longitude in degrees, positive east of the prime meridian and negative west of
prime meridian.
/// </summary>
public lon: number;
/// <summary>
/// A distance in meters, measured with respect to an implied (Basic) or specified
(Advanced) reference surface,
/// positive opposite the direction of the force of gravity,
/// and negative in the direction of the force of gravity.
/// </summary>
public h: number;
}

/// <summary>
/// CartesianPosition is a specialization of Position for geocentric, topocentric, and
engineering reference systems.
/// </summary>
export class CartesianPosition extends Position {
    public constructor(x: number, y: number, z: number) {
        super();
        this.x = x;
        this.y = y;
        this.z = z;
    }

    /// <summary>
    /// A coordinate value in meters, along an axis (x-axis) that typically has origin
at
    /// the center of mass, lies in the same plane as the y axis, and perpendicular to
the y axis,
    /// forming a right-hand coordinate system with the z-axis in the up direction.
    /// </summary>
    public x: number;
    /// <summary>
    /// A coordinate value in meters, along an axis (y-axis) that typically has origin
at
    /// the center of mass, lies in the same plane as the x axis, and perpendicular to
the x axis,
    /// forming a right-hand coordinate system with the z-axis in the up direction.
    /// </summary>

```

```

    public y: number;
    /// <summary>
    /// A coordinate value in meters, along the z-axis.
    /// </summary>
    public z: number;
}

export class NoPosition extends Position {
    public constructor() {
        super();
        this.x = this.y = this.z = NaN;
    }
    /// <summary>
    /// A coordinate value in meters, along an axis (x-axis) that typically has origin
    at
    /// the center of mass, lies in the same plane as the y axis, and perpendicular to
    the y axis,
    /// forming a right-hand coordinate system with the z-axis in the up direction.
    /// </summary>
    public x: number;
    /// <summary>
    /// A coordinate value in meters, along an axis (y-axis) that typically has origin
    at
    /// the center of mass, lies in the same plane as the x axis, and perpendicular to
    the x axis,
    /// forming a right-hand coordinate system with the z-axis in the up direction.
    /// </summary>
    public y: number;
    /// <summary>
    /// A coordinate value in meters, along the z-axis.
    /// </summary>
    public z: number;
}

```

Step 3: Frame Transforms

The frame transform is the first of the two key elements of a GeoPose. It is a function that transforms a Position defined by three coordinates in a starting reference frame - the **outer** frame - to a Position in a destination reference frame - the ***inner** frame. The GeoPose 1.0 structure holds an explicit (Advanced form) or an implicit (Basic form) specification of the outer frame, the transformation, and the inner frame.

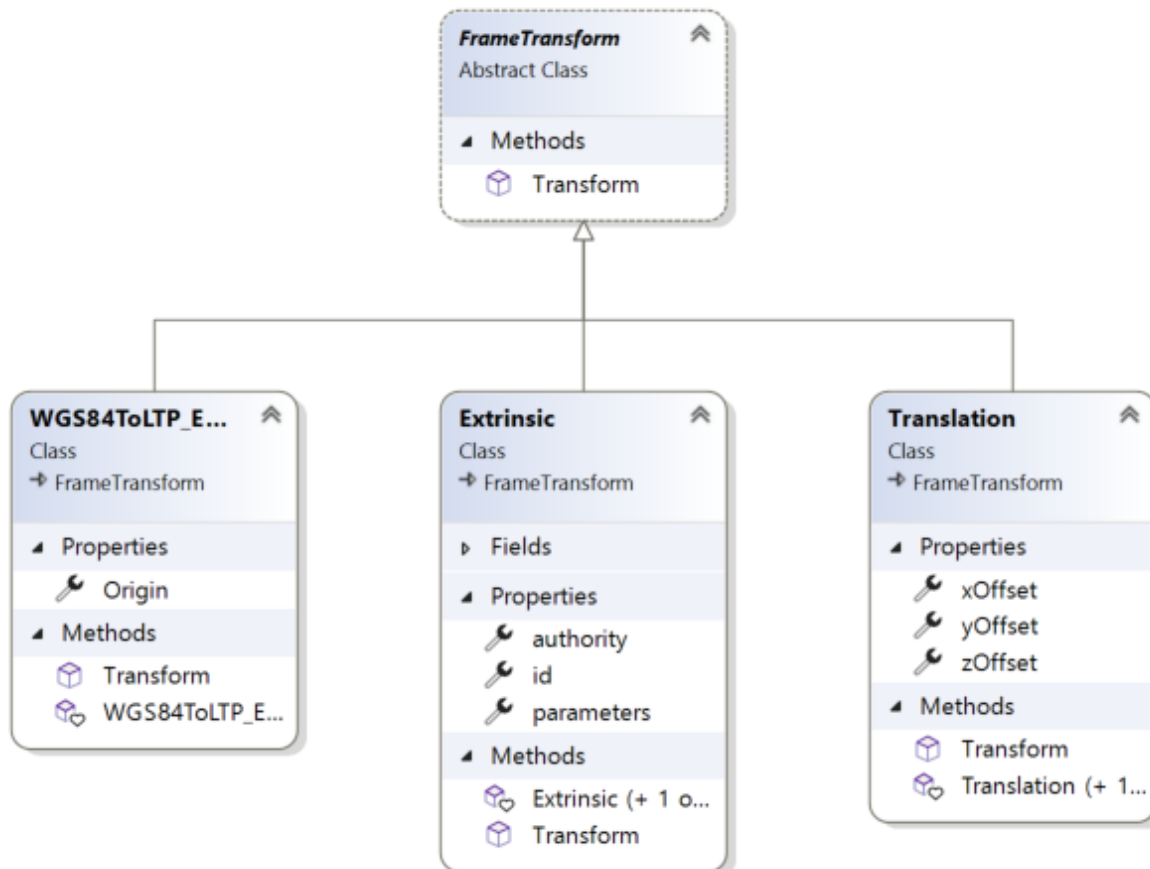


Figure 4. Frame Transform

The Basic form uses an implicit specification of an outer frame based on the WGS84 datum and geodetic coordinates, a transformation to a Cartesian tangent plane coordinate system in the inner frame. The outer frame is the EPSG 4979, the transformation is EPSG 9837, and the inner frame is EPSG 5819.

The Advanced form uses three strings - **authority**, **id**, and **parameters** to provide a linkage between the GeoPose structure and an external method of denoting either

- an outer frame (datum) and Position + transformation,
- an outer frame, and an inner frame with an implicit transformation, or
- an outer frame, a transformation, and an inner frame.

The usage of these three fields to provide the linkage **is determined by the software provider** since GeoPose is independent of the external organizations and correspondingly, the external organizations are not aware of GeoPose. One example linkage is provided in the included code, linking to the PROJ library for JavaScript (ProjJS).

The Local form uses an implicit Translation transformation between outer and inner frames, where Positions in both are expressed as Cartesian coordinates.

It is important to note that the GeoPose implementation not only contains the references needed to define outer frame, transformation, and inner frame but also must **implement** the transformation.

TypeScript implementation:

Copyright and License (MIT)

```
import * as proj4 from "proj4";
import * as Position from "../Position";

// Implementation step: 3 - follows Position.
// These classes define transformations of a Position in one 3D frame to a Position in
// another 3D frame.

/// <summary>
/// A FrameTransform is a generic container for information that defines mapping
/// between reference frames.
/// Most transformation have a context with necessary ancillary information
/// that parameterizes the transformation of a Position in one frame to a
/// corresponding Position in another.
/// Such context may include, for example, some or all of the information that may be
/// conveyed in an ISO 19111 CRS specification
/// or a proprietary naming, numbering, or modelling scheme as used by EPSG, NASA
/// Spice, or SEDRIS SRM.
/// Subclasses of FrameTransform exist precisely to hold this context in conjunction
/// with code
/// implementing a Transform function.
/// <remark>
/// </remark>
/// </summary>
export abstract class FrameTransform {
    public abstract Transform(point: Position.Position): Position.Position;
}

/// <summary>
/// A FrameSpecification is a generic container for information that defines a
/// reference frame.
/// <remark>
/// A FrameSpecification can be abstracted as a Position:
/// The origin of the coordinate system associated with the frame is a Position and
/// serves in that role
/// in the Advanced GeoPose.
/// The origin, is in fact the *only* distinguished Position associated with the
/// coordinate system.
/// </remark>
/// </summary>
export class Extrinsic extends FrameTransform {
    public constructor(authority: string, id: string, parameters: string) {
        super();
        this.authority = authority;
        this.id = id;
        this.parameters = parameters;
    }
}
```



```

/// <summary>
/// The core function of a transformation is to implement a specific frame
transformation
/// i.e. the transformation of a triple of point coordinates in the outer frame to a
triple of point coordinates in the inner frame.
/// When this is not possible due to lack of an appropriate transformation
procedure,
/// the triple (NaN, NaN, NaN) [three IEEE 574 not-a-number vales] is returned.
/// Note that an "authority" is not necessarily a standards organization but rather
an entity that provides
/// a register of some kind for a category of frame- and/or frame transform
specifications that is useful and stable enough
/// for someone to implement transformation functions.
/// An implementation need not implement all possible transforms.
/// </summary>
/// <note>
/// This would be a good element to implement as a set of plugin.
/// </note>
/// <param name="point"></param>
/// <returns></returns>
public override Transform(point: Position.Position): Position.Position {
    let uri = this.authority.toLowerCase().replace("//www.", "");
    if (uri == "https://proj.org" || uri == "https://osgeo.org") {
        var outer = proj4.Proj("EPSG:4326"); //source coordinates will be in
Longitude/Latitude, WGS84
        var inner = proj4.Proj("EPSG:3785"); //destination coordinates in meters, global
spherical mercator
        var cp = point as Position.CartesianPosition;
        let p = proj4.Point(cp.x, cp.y, cp.z);
        proj4.transform(outer, inner, p);
        // convert points from one coordinate system to another
        let outP = new Position.CartesianPosition(p.x, p.y, p.z);
        return outP;
    } else if (uri == "https://epsg.org") {
        return Position.NoPosition;
    } else if (uri == "https://iers.org") {
        return Position.NoPosition;
    } else if (uri == "https://naif.jpl.nasa.gov") {
        return Position.NoPosition;
    } else if (uri == "https://sedris.org") {
        return Position.NoPosition;
    } else if (uri == "https://iau.org") {
        return Position.NoPosition;
    }
    return Position.NoPosition;
}
/// <summary>
/// The name or identification of the definer of the category of frame
specification.
/// A Uri that usually but not always points to a valid web address.
/// </summary>

```

```

public authority: string;
/// <summary>
/// A string that uniquely identifies a frame type.
/// The interpretation of the string is determined by the authority.
/// </summary>
public id: string;
/// <summary>
/// A string that holds any parameters required by the authority to define a frame
of the given type as specified by the id.
/// The interpretation of the string is determined by the authority.
/// </summary>
public parameters: string;
public static noTransform: Position.Position = new Position.NoPosition();
}
/// <summary>
/// A specialized specification of the WGS84 (EPSG 4326) geodetic frame to a local
tangent plane East, North, Up frame.
/// <remark>
/// The origin of the coordinate system associated with the frame is a Position - the
origin -
/// which is the only distinguished Position associated with the coordinate system
associated with the inner frame (range).
/// </remark>
/// </summary>
export class WGS84ToLTPENU extends FrameTransform {
    public constructor(origin: Position.GeodeticPosition) {
        super();
        this.Origin = origin;
    }
    public override Transform(point: Position.Position): Position.Position {
        let geoPoint = point as Position.GeodeticPosition;
        let outPoint: Position.CartesianPosition;
        GeodeticToEnu(this.Origin, geoPoint, outPoint);
        return outPoint;
    }

    /// <summary>
    /// A single geodetic position defines the tangent point for a transform to LTP-ENU.
    /// </summary>
    public Origin: Position.GeodeticPosition;
}

export function GeodeticToEnu(
    origin: Position.GeodeticPosition,
    geoPoint: Position.GeodeticPosition,
    enuPoint: Position.CartesianPosition
) {
    let out = new Position.CartesianPosition(0, 0, 0);
    return out;
}

```

```
// A simple translation frame transform.
// The FrameTransform is created with an offset.
// The Transform adds the offset of an input Cartesian Position and returns a Cartesian
Position
export class Translation extends FrameTransform {
  public constructor(xOffset: number, yOffset: number, zOffset: number) {
    super();
    this.xOffset = xOffset;
    this.yOffset = yOffset;
    this.zOffset = zOffset;
  }
  public override Transform(point: Position.Position): Position.Position {
    let cp = point as Position.CartesianPosition;
    let p = new Position.CartesianPosition(
      cp.x + this.xOffset,
      cp.y + this.yOffset,
      cp.z + this.zOffset
    );
    return p;
  }
  public xOffset: number;
  public yOffset: number;
  public zOffset: number;
}
```

Step 4: Orientations

The Orientation is the second key GeoPose element. The Orientation is a rotational transformation that takes a (any) Position in the inner frame and rotates it to a new position. It is best thought of as a rotation of the inner frame.

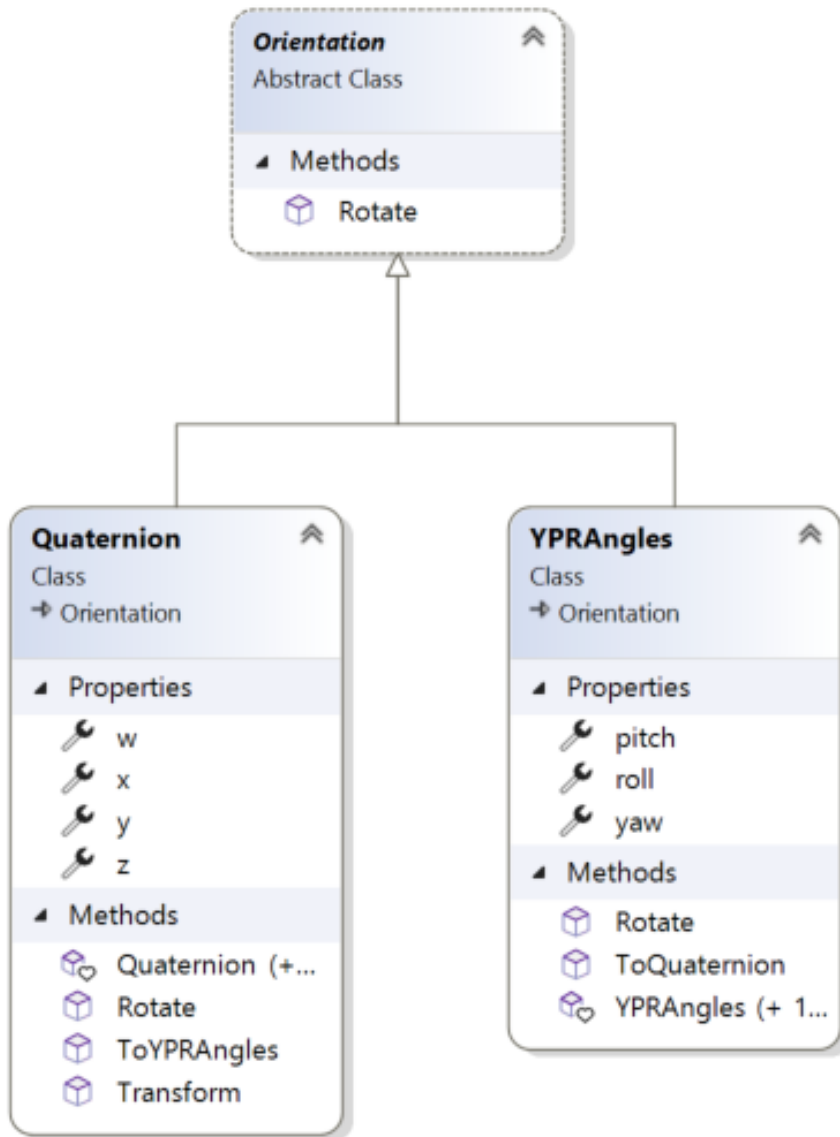


Figure 5. Orientations

There are several possible ways to specify a rotation.

One approach is to use consecutive rotations about each of the three axes. This is the easiest for human interpretation at a glance, but suffers from four difficulties, which may or may not outweigh the human-friendliness of successive rotations:

- there is an arbitrary choice of the order of axes about which to rotate,
- there is an arbitrary choice of whether the axes of rotation are the original unrotated axes or the new local axes are to be used after each rotation,
- there are singularities for rotation of a multiple of half of a circle, and
- interpolation of angular rotations is not uniform.

A second approach is to use a unit quaternion, which cannot be easily visualized but which offers good interpolation properties and an unambiguous interpretation.

As with the `FrameTransform`, `Orientation` classes must implement the actual rotational transformation.

Yaw, Pitch, Roll

yaw, pitch, and roll angles are one choice for a representation based on successive rotations about the z, y, and x axes, the axes being the local rotated axes after previous rotations.

Unit Quaternions

Unit quaternions have four components, the square root of the sum of the squares of which is 1.0.

TypeScript implementation:

[Copyright and License \(MIT\)](#)

```
import * as Position from "./Position";

// Implementation step: 4 - follows FrameTransform.
// These classes define rotations of a 3D frame transforming a Position to a rotated
// Position.

/// <summary>
/// The abstract root of the Orientation hierarchy.
/// <note>
/// An Orientation is a generic container for information that defines rotation within
/// a coordinate system associated with a reference frame.
/// An Orientation may have a specialized context with necessary ancillary information
/// that parameterizes the rotation.
/// Such context may include, for example, part of the information that may be
/// conveyed in an ISO 19111 CRS specification
/// or a proprietary naming, numbering, or modelling scheme as used by EPSG, NASA
/// Spice, or SEDRIS SRM.
/// Subclasses of Orientation exist precisely to hold this context in conjunction with
/// code
/// implementing a Rotate function.
/// </note>
/// </summary>
export abstract class Orientation {
    abstract Rotate(point: Position.CartesianPosition): Position.Position;
}

/// <summary>
/// A specialization of Orientation using Yaw, Pitch, and Roll angles measured in
/// degrees.
/// <remark>
/// This style of Orientation is best for easy human interpretation.
/// It suffers from some computational inefficiencies, awkward interpolation, and
/// singularities.
/// </remark>
/// </summary>
export class YPRAngles extends Orientation {
    public constructor(yaw: number, pitch: number, roll: number) {
```

```

    super();
    this.yaw = yaw;
    this.pitch = pitch;
    this.roll = roll;
}

/// <summary>
/// The function is to apply a YPR transformation
/// </summary>
public override Rotate(point: Position.CartesianPosition): Position.Position {
    // convert to quaternion and use quaternion rotation
    let q = YPRAngles.ToQuaternion(this.yaw, this.pitch, this.roll);
    return Quaternion.Transform(point, q);
}

public static ToQuaternion(
    yaw: number,
    pitch: number,
    roll: number
): Quaternion {
    // GeoPose angles are measured in degrees for human readability
    // Convert degrees to radians.
    yaw *= Math.PI / 180.0;
    pitch *= Math.PI / 180.0;
    roll *= Math.PI / 180.0;

    let cosRoll = Math.cos(roll * 0.5);
    let sinRoll = Math.sin(roll * 0.5);
    let cosPitch = Math.cos(pitch * 0.5);
    let sinPitch = Math.sin(pitch * 0.5);
    let cosYaw = Math.cos(yaw * 0.5);
    let sinYaw = Math.sin(yaw * 0.5);

    let w = cosRoll * cosPitch * cosYaw + sinRoll * sinPitch * sinYaw;
    let x = sinRoll * cosPitch * cosYaw - cosRoll * sinPitch * sinYaw;
    let y = cosRoll * sinPitch * cosYaw + sinRoll * cosPitch * sinYaw;
    let z = cosRoll * cosPitch * sinYaw - sinRoll * sinPitch * cosYaw;

    let norm = Math.sqrt(x * x + y * y + z * z + w * w);
    let q = new Quaternion(x, y, z, w);
    if (norm > 0.0) {
        q.x = q.x / norm;
        q.y = q.y / norm;
        q.z = q.z / norm;
        q.w = q.w / norm;
    }
    return q;
}

/// <summary>
/// A left-right angle in degrees.
/// </summary>
public yaw: number;

```

```

/// <summary>
/// A forward-looking up-down angle in degrees.
/// </summary>
public pitch: number;
/// <summary>
/// A side-to-side angle in degrees.
/// </summary>
public roll: number;
}
/// <summary>
/// Quaternion is a specialization of Orientation using a unit quaternion.
/// </summary>
/// <remark>
/// This style of Orientation is best for computation.
/// It is not easily interpreted or visualized by humans.
/// </remark>
export class Quaternion extends Orientation {
    public constructor(x: number, y: number, z: number, w: number) {
        super();
        this.x = x;
        this.y = y;
        this.z = z;
        this.w = w;
    }
    public override Rotate(point: Position.CartesianPosition): Position.Position {
        return Quaternion.Transform(point, this);
    }
    public ToYPRAngles(q: Quaternion): YPRAngles {
        // roll (x-axis rotation)
        let sinRollCosPitch = 2.0 * (q.w * q.x + q.y * q.z);
        let cosRollCosPitch = 1.0 - 2.0 * (q.x * q.x + q.y * q.y);
        let roll = Math.atan2(sinRollCosPitch, cosRollCosPitch) * (180.0 / Math.PI); // in
degrees

        // pitch (y-axis rotation)
        let sinPitch = Math.sqrt(1.0 + 2.0 * (q.w * q.y - q.x * q.z));
        let cosPitch = Math.sqrt(1.0 - 2.0 * (q.w * q.y - q.x * q.z));
        let pitch =
            (2.0 * Math.atan2(sinPitch, cosPitch) - Math.PI / 2.0) *
            (180.0 / Math.PI); // in degrees

        // yaw (z-axis rotation)
        let sinYawCosPitch = 2.0 * (q.w * q.z + q.x * q.y);
        let cosYawCosPitch = 1.0 - 2.0 * (q.y * q.y + q.z * q.z);
        let yaw = Math.atan2(sinYawCosPitch, cosYawCosPitch) * (180.0 / Math.PI); // in
degrees
        let yprAngles = new YPRAngles(yaw, pitch, roll);
        return yprAngles;
    }
    public static Transform(
        inPoint: Position.CartesianPosition,

```

```

rotation: Quaternion
): Position.CartesianPosition {
    let point = new Position.CartesianPosition(inPoint.x, inPoint.y, inPoint.z);
    let x2 = rotation.x + rotation.x;
    let y2 = rotation.y + rotation.y;
    let z2 = rotation.z + rotation.z;

    let wx2 = rotation.w * x2;
    let wy2 = rotation.w * y2;
    let wz2 = rotation.w * z2;
    let xx2 = rotation.x * x2;
    let xy2 = rotation.x * y2;
    let xz2 = rotation.x * z2;
    let yy2 = rotation.y * y2;
    let yz2 = rotation.y * z2;
    let zz2 = rotation.z * z2;

    let p = new Position.CartesianPosition(
        point.x * (1.0 - yy2 - zz2) +
        point.y * (xy2 - wz2) +
        point.z * (xz2 + wy2),
        point.x * (xy2 + wz2) +
        point.y * (1.0 - xx2 - zz2) +
        point.z * (yz2 - wx2),
        point.x * (xz2 - wy2) +
        point.y * (yz2 + wx2) +
        point.z * (1.0 - xx2 - yy2)
    );
    return p;
}
/// <summary>
/// The x component.
/// </summary>
public x: number;
/// <summary>
/// The y component.
/// </summary>
public y: number;
/// <summary>
/// The z component.
/// </summary>
public z: number;
/// <summary>
/// The w component.
/// </summary>
public w: number;
}

```


Step 5: Abstract GeoPose

The Abstract GeoPose is the root of the inheritance hierarchy. The distinction between GeoPose forms is determined by overriding implementations of the two elements of type FrameTransform and Orientation, respectively.

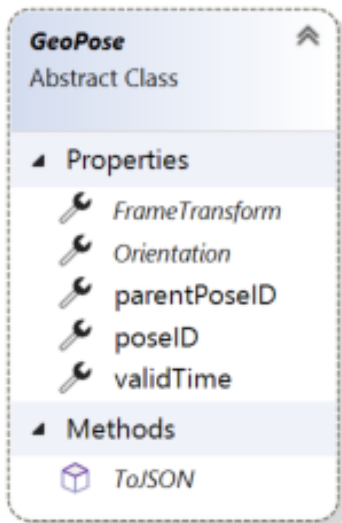


Figure 6. GeoPose

The three properties PoseID, parentPoseID, and validTime are additional properties not define by GeoPose 1.0 but allowed as additional properties in the serialized JSON data objects.

TypeScript implementation:

[Copyright and License \(MIT\)](#)

```

import * as Extras from "./Extras";
import * as FrameTransform from "./FrameTransform";
import * as Orientation from "./Orientation";

// Implementation step: 5 - follows Orientation.
// This is the root of the GeoPose inheritance hierarchy.

/// <summary>
/// A GeoPose has a position and an orientation.
/// The position is abstracted as a transformation between one reference frame (outer
frame)
/// and another (inner frame).
/// The position is the origin of the coordinate system of the inner frame.
/// The orientation is applied to the coordinate system of the inner frame.
/// <remark>
/// See the OGS GeoPose 1.0 standard for a full description.
/// </remark>
/// <remark>
/// This implementation includes some optional properties not define in the 1.0
standard
/// but allowed by JSON serializations of all but the Basic-Quaternion(Strict)
standardization target.
/// The optional properties are identifiers and time values that are useful in
practice.
/// They may be part of a future version of the standard but, as of February 2023,
they are optional add-ons.
/// </remark>
/// </summary>
export abstract class GeoPose {
    // Optional and non-standard but conforming added property:
    // an identifier unique within an application.
    public poseID: Extras.PoseID;

    // Optional and non-standard but conforming added property:
    // a PoseID type identifier of another GeoPose in the direction of the root of a
pose tree.
    public parentPoseID: Extras.PoseID;

    // Optional and non-standard (except in Advanced) but conforming added property:
    // a validTime with milliseconds of Unix time.
    public validTime: number;
    abstract FrameTransform: FrameTransform.FrameTransform;
    abstract Orientation: Orientation.Orientation;
}

```

Step 6: Basic GeoPoses

Basic GeoPoses are a family where the FrameTransform is a transform from a WGS84 geodetic system to a local tangent plane, east-north-up inner frame.

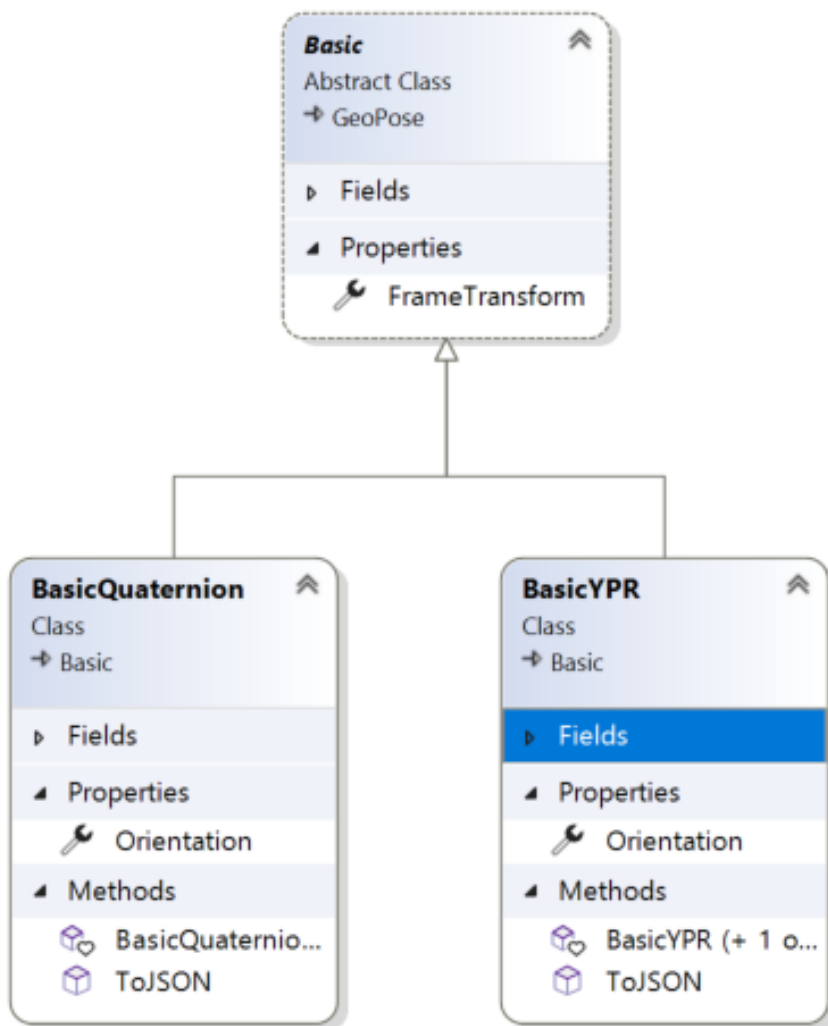


Figure 7. Basic

The two members of the Basic family are distinguished by the rotational transformation implementing the Orientation: BasicYPR and BasicQuaternion.

TypeScript implementation:

[Copyright and License \(MIT\)](#)

```

// Implementation step: 6 - follows GeoPose.
// Basic is the simplest family of GeoPoses - the 80% part of a 80/20 solution.

/// <summary>
/// The Basic GeoPoses share the use of a local tangent plane, east-north-up frame
transform.
/// The types of Basic GeoPose are distinguished by the method used to specify
orientation of the inner frame.
/// </summary>
export abstract class Basic extends GeoPose.GeoPose {
    /// <summary>
    /// A Position specified in geographic coordinates with height above a reference
surface -
  
```

```

    /// usually an ellipsoid of revolution or a gravitational equipotential surface is
    /// transformed to a local Cartesian frame, suitable for use over an extent of a few
    km.
    /// </summary>
    public override FrameTransform: FrameTransform.WGS84ToLTPENU;
}

/// <summary>
/// A Basic-YPR GeoPose uses yaw, pitch, and roll angles measured in degrees to define
the orientation of the inner frame..
/// </summary>
export class BasicYPR extends Basic {
    public constructor(
        id: string,
        tangentPoint: Position.GeodeticPosition,
        yprAngles: Orientation.YPRAngles
    ) {
        super();
        this.poseID = new Extras.PoseID(id);
        this.FrameTransform = new FrameTransform.WGS84ToLTPENU(tangentPoint);
        this.Orientation = yprAngles;
    }
    /// <summary>
    /// An Orientation specified as three successive rotations about the local Z, Y, and
X axes, in that order..
    /// </summary>
    public override Orientation: Orientation.YPRAngles;

    /// <summary>
    /// This function returns a Json encoding of a Basic-YPR GeoPose
    /// </summary>
    public toJSON(): string {
        let indent: string = "";
        let sb: string[] = [];
        if (FrameTransform != null && Orientation != null) {
            sb.push("{\r\n  " + indent);
            if (this.validTime != null) {
                sb.push(
                    '"validTime": ' + this.validTime.toString() + ",\r\n" + indent + "  "
                );
            }
            if (this.poseID != null && this.poseID.id != "") {
                sb.push('"poseID": "' + this.poseID.id + '",\r\n' + indent + "  ");
            }
            if (this.parentPoseID != null && this.parentPoseID.id != "") {
                sb.push(
                    '"parentPoseID": "' + this.parentPoseID.id + '",\r\n' + indent + "  "
                );
            }
            sb.push(
                '"position": \r\n  {\r\n    ' +

```

```

        indent +
        '"lat": ' +
        (this.FrameTransform as FrameTransform.WGS84ToLTPENU).Origin.lat +
        ",\r\n    " +
        indent +
        '"lon": ' +
        (this.FrameTransform as FrameTransform.WGS84ToLTPENU).Origin.lon +
        ",\r\n    " +
        indent +
        '"h": ' +
        (this.FrameTransform as FrameTransform.WGS84ToLTPENU).Origin.h
    );
    sb.push("\r\n    " + indent + "},");
    sb.push("\r\n    " + indent);
    sb.push(
        '"angles": \r\n    {\r\n        ' +
        indent +
        '"yaw": ' +
        (this.Orientation as Orientation.YPRAngles).yaw +
        ",\r\n    " +
        indent +
        '"pitch": ' +
        (this.Orientation as Orientation.YPRAngles).pitch +
        ",\r\n    " +
        indent +
        '"roll": ' +
        (this.Orientation as Orientation.YPRAngles).roll
    );
    sb.push("\r\n    " + indent + "}");
    sb.push("\r\n" + indent + "}");
}
return sb.join("");
}
}

/// <summary>
/// A Basic-Quaternion GeoPose uses a unit quaternions to define the orientation of
the inner frame..
/// <remark>
/// See the OGS GeoPose 1.0 standard for a full description.
/// </remark>
/// </summary>
export class BasicQuaternion extends Basic {
    public constructor(
        id: string,
        tangentPoint: Position.GeodeticPosition,
        quaternion: Orientation.Quaternion
    ) {
        super();
        this.poseID = new Extras.PoseID(id);
        this.FrameTransform = new FrameTransform.WGS84ToLTPENU(tangentPoint);
    }
}

```

```

    this.Orientation = quaternion;
}

/// <summary>
/// An Orientation specified as a unit quaternion.
/// </summary>
public override Orientation: Orientation.Quaternion;

/// <summary>
/// This function returns a Json encoding of a Basic-Quaternion GeoPose
/// </summary>
public toJSON(): string {
    let indent: string = "";
    let sb: string[] = [];
    if (
        (this.FrameTransform as FrameTransform.WGS84ToLTPENU).Origin != null &&
        (this.Orientation as Orientation.Quaternion) != null
    ) {
        sb.push("{\r\n  " + indent);
        if (this.validTime != null) {
            sb.push(
                '"validTime": ' + this.validTime.toString() + ",\r\n" + indent + "  "
            );
        }
        if (this.poseID != null && this.poseID.id != "") {
            sb.push('"poseID": "' + this.poseID.id + '",\r\n' + indent + "  ");
        }
        if (this.parentPoseID != null && this.parentPoseID.id != "") {
            sb.push(
                '"parentPoseID": "' + this.parentPoseID.id + '",\r\n' + indent + "  "
            );
        }
        sb.push(
            '"position": \r\n  {\r\n    ' +
            indent +
            '"lat": ' +
            (this.FrameTransform as FrameTransform.WGS84ToLTPENU).Origin.lat +
            ",\r\n    " +
            indent +
            '"lon": ' +
            (this.FrameTransform as FrameTransform.WGS84ToLTPENU).Origin.lon +
            ",\r\n    " +
            indent +
            '"h": ' +
            (this.FrameTransform as FrameTransform.WGS84ToLTPENU).Origin.h
        );
        sb.push("\r\n  " + indent + "},");
        sb.push("\r\n  " + indent);
        sb.push(
            '"quaternion": \r\n  {\r\n    ' +
            indent +

```

```

        "x": ' ' +
        (this.Orientation as Orientation.Quaternion).x +
        ",\r\n        " +
        indent +
        "y": ' ' +
        (this.Orientation as Orientation.Quaternion).y +
        ",\r\n        " +
        indent +
        "z": ' ' +
        (this.Orientation as Orientation.Quaternion).z +
        ",\r\n        " +
        indent +
        "w": ' ' +
        (this.Orientation as Orientation.Quaternion).w
    );
    sb.push("\r\n    " + indent + "}");
    sb.push("\r\n" + indent + "}");
    return sb.join("");
}
}
}

```

Step 7: Advanced GeoPose

The Advanced GeoPose provides an interface to external repositories and libraries supporting

- definition of coordinate reference systems
- definition of coordinate systems
- transformations between reference frames

This interface is defined in the Advanced class by the creation of the Extrinsic FrameTransform. The Extrinsic FrameTransform is a contained for a three element interface, each a string, and named **authority**, **id**, and **parameters**. The usage of the interface is outside the scope of the GeoPose 1.0 standard. It can vary between external sources and the **final definition and interface protocol is determined by the implementer of the Advanced class**.

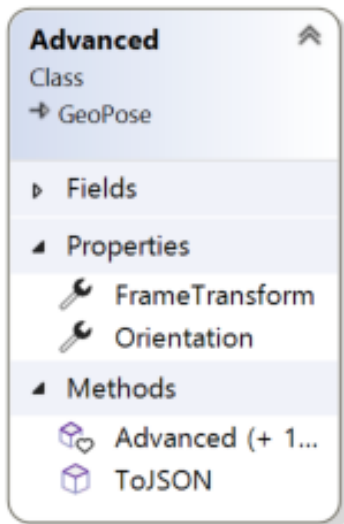


Figure 8. The Advanced Class

The Advanced class should implement each of the frame transforms, where validity is determined by the implementer. Presentation of an invalid frame specification via the Extrinsic interface should result in a returned NoPosition value. Note that these are suggestions to the implementer, not requirements.

TypeScript implementation:

[Copyright and License \(MIT\)](#)

```
import * as Extras from "./Extras";
import * as FrameTransform from "./FrameTransform";
import * as Orientation from "./Orientation";
import * as GeoPose from "./GeoPose";

// Implementation step: 7 - follows Basic GeoPose.
// This is the most general GeoPose - the largest part of the 20% part of a 80/20
// solution.
// The difficult implementation is creating the interface layer between the
// Extrinsic specification and external authorities and data sources.

/// <summary>
/// Advanced GeoPose.
/// </summary>
export class Advanced extends GeoPose.GeoPose {
  public constructor(
    id: string,
    frameTransform: FrameTransform.Extrinsic,
    orientation: Orientation.Quaternion
  ) {
    super();
    this.poseID = new Extras.PoseID(id);
    this.FrameTransform = frameTransform;
    this.Orientation = orientation;
  }
}
```



```

}

/// <summary>
/// A Frame Specification defining a frame with associated coordinate system whose
Position is the origin.
/// </summary>
public override FrameTransform: FrameTransform.Extrinsic;

/// <summary>
/// An Orientation specified as a unit quaternion.
/// </summary>
public override Orientation: Orientation.Quaternion;

/// <summary>
/// This function returns a Json encoding of an Advanced GeoPose
/// </summary>
public toJSON(): string {
    let indent: string = "";
    let sb: string[] = [];
    {
        sb.push("{\r\n" + indent + " ");
        if (this.validTime != null) {
            sb.push(
                '"validTime": ' + this.validTime.toString() + ",\r\n" + indent + " ";
            );
        }
        if (this.poseID != null && this.poseID.id != "") {
            sb.push('"poseID": "' + this.poseID.id + '",\r\n' + indent + " ");
        }
        if (this.parentPoseID != null && this.parentPoseID.id != "") {
            sb.push(
                '"parentPoseID": "' + this.parentPoseID.id + '",\r\n' + indent + " ";
            );
        }
    }
    sb.push(
        '"frameSpecification":\r\n' +
        indent +
        " " +
        "{\r\n" +
        indent +
        '    "authority": "' +
        (this.FrameTransform as FrameTransform.Extrinsic).authority.replace(
            '"',
            '\\"'
        ) +
        ",\r\n" +
        indent +
        '    "id": "' +
        (this.FrameTransform as FrameTransform.Extrinsic).id.replace(
            '"',
            '\\"'
        ) +
    );
}

```

```

    ) +
    '"\r\n' +
    indent +
    '    "parameters": "' +
    (this.FrameTransform as FrameTransform.Extrinsic).parameters.replace(
        '"',
        '\\\''
    ) +
    '"\r\n' +
    indent +
    "  },\r\n" +
    indent +
    "  "
);
sb.push(
    '"quaternion":\r\n' +
    indent +
    "  {\r\n" +
    indent +
    '    "x":' +
    (this.Orientation as Orientation.Quaternion).x +
    ', "y":' +
    (this.Orientation as Orientation.Quaternion).y +
    ', "z":' +
    (this.Orientation as Orientation.Quaternion).z +
    ', "w":' +
    (this.Orientation as Orientation.Quaternion).w
);
sb.push("\r\n" + indent + "  }\r\n" + indent + "}\r\n");
return sb.join("");
}
}
}

```

Step 8: Local [Geo]Pose

The Local GeoPose is in essence, an implementation of the pose concept from computer graphics. It can be implemented as an Advanced geoPose but a lightweight implementation for operations within a local Cartesian coordinate system is often useful. I hope that a future version of OGC GeoPose has something like the Local form. Until then, there are three alternatives

- use a non-standard serialized form,
- serialize this class structure as an Advanced and compliant data object, or
- rely on the Advanced form.

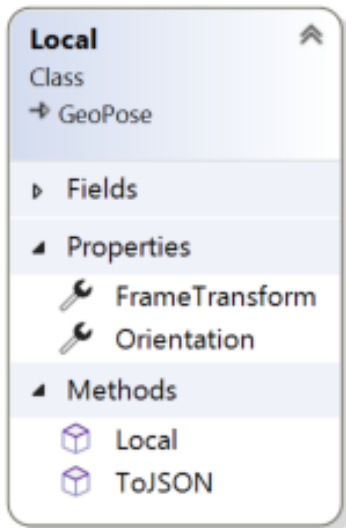


Figure 9. Local

The FrameTransform supported by the Local GeoPose is Translation.

TypeScript implementation:

[Copyright and License \(MIT\)](#)

```
// Implementation step: 8 -a useful GeoPose for working within a local Cartesian (i.e.
// engineering) frame.
// Local can be expressed as an Advanced form, but the Advanced form is more complex
// and this implementation is a shortcut.

/// <summary>
/// Local GeoPose is a derived pose within an engineering CRS with a Cartesian
/// coordinate system.
/// This form is the closest to the classical computer graphics pose concept.
/// <remark>
/// WARNING: Local is not (yet) part of the OGC GeoPose standard and not backwards-
/// compatible.
/// Useful when operating within a local Cartesian frame defined by a Basic (or other)
/// GeoPose.
/// It is possible to define Local via the Advanced GeoPose with
///   "authority": "steve@opensiteplan.org-experimental", "id": "translation",
///   "parameters": {<dx>, <dy>, <dz> }
/// </remark>
/// </summary>
export class Local extends GeoPose.GeoPose {
    public constructor(
        id: string,
        frameTransform: FrameTransform.Translation,
        orientation: Orientation.YPRAngles
    ) {
        super();
        this.poseID = new Extras.PoseID(id);
        this.FrameTransform = frameTransform;
    }
}
```

```

    this.Orientation = orientation;
}
/// <summary>
/// The xOffset, yOffset, zOffset from the origin of the rotated inner frame of a
"parent" GeoPose.
/// </summary>
public override FrameTransform: FrameTransform.Translation;

/// <summary>
/// An Orientation specified as three rotations.
/// </summary>
public override Orientation: Orientation.YPRAngles;

/// <summary>
/// This function returns a Json encoding of an Advanced GeoPose
/// </summary>
public toJSON(): string {
    let indent: string = "";
    let sb: string[] = [];
    {
        sb.push("{\r\n ");
        if (this.validTime != null) {
            sb.push(
                '"validTime": ' + this.validTime.toString() + ",\r\n" + indent + " ";
            );
        }
        if (this.poseID != null && this.poseID.id != "") {
            sb.push('"poseID": "' + this.poseID.id + '",\r\n' + indent + " ");
        }
        if (this.parentPoseID != null && this.parentPoseID.id != "") {
            sb.push(
                '"parentPoseID": "' + this.parentPoseID.id + '",\r\n' + indent + " ";
            );
        }
        sb.push(
            '"position": \r\n {\r\n     ' +
            '"x": ' +
            (this.FrameTransform as FrameTransform.Translation).xOffset +
            ",\r\n     " +
            '"y": ' +
            (this.FrameTransform as FrameTransform.Translation).yOffset +
            ",\r\n     " +
            '"z": ' +
            (this.FrameTransform as FrameTransform.Translation).zOffset
        );
        sb.push("\r\n " + "},");
        sb.push("\r\n ");
        sb.push(
            '"angles": \r\n {\r\n     ' +
            '"yaw": ' +
            (this.Orientation as Orientation.YPRAngles).yaw +

```

```

        ",\r\n    " +
        '"pitch": ' +
        (this.Orientation as Orientation.YPRAngles).pitch +
        ",\r\n    " +
        '"roll": ' +
        (this.Orientation as Orientation.YPRAngles).roll
    );
    sb.push("\r\n    " + "}");
    sb.push("\r\n" + "}\r\n");

    return sb.join("");
}
}
}

```

Example

The following example uses each of the GeoPose forms to show different pose relationships can be modelled.

The example starts out with a helper class to display the current pose status of a "Space Train" that is somewhere in interplanetary space, possibly headed to Mars. Then there is a check of PROJ and finally the model of the Space Train itself.

TypeScript

[Copyright and License \(MIT\)](#)

```

import { stdin as input } from 'node:process';
import * as proj4 from 'proj4';
import * as GeoPose from './GeoPose';
import * as Position from './Position';
import * as Orientation from './Orientation';
import * as LTPENU from './WGS84ToLTPENU';
import * as Basic from './Basic';
import * as Advanced from './Advanced';
import * as Local from './Local';
import * as FrameTransform from './FrameTransform';
import * as Extras from './Extras';

class Display {
    public static Output(spaceTrain: GeoPose.GeoPose, trainWagons: GeoPose.GeoPose[],
trainPassengers: GeoPose.GeoPose[]): void {
        console.log("\r\n===== Space Train at Local Clock UNIX Time " +
spaceTrain.validTime.toString() + "=====\r\n");
        console.log(spaceTrain.toJSON());
        trainWagons.forEach(function (wagon) {

```

```

        console.log("----- Wagon -----: " + wagon.poseID.id.substring(1
+ wagon.poseID.id.lastIndexOf('/') + "\r\n");
        console.log(wagon.toJSON());
        trainPassengers.forEach(function (passenger) {

            if (passenger.parentPoseID.id == wagon.poseID.id) {
                console.log("----- Passenger -----: " +
passenger.poseID.id.substring(1 + passenger.poseID.id.lastIndexOf('/')) + "\r\n");
                console.log(passenger.toJSON());
            }
        })
    })
}

// - Verify that PROJ is configured and working
console.log("===== Checking PROJ =====");
// Source coordinates will be in Longitude/Latitude, WGS84
var source = proj4.Proj('EPSG:4326');
// Destination coordinates in meters, global spherical mercators projection
var dest = proj4.Proj('EPSG:3785');

// - Transform point coordinates
var p = proj4.toPoint([-76.0, 45.0, 11.0]);
let q = proj4.transform(source, dest, p);
let r = proj4.transform(dest, source, q);
console.log("X : " + p.x + " \nY : " + p.y + " \nZ : " + p.z);
console.log("X : " + q.x + " \nY : " + q.y + " \nZ : " + q.z);
console.log("X : " + r.x + " \nY : " + r.y + " \nZ : " + r.z);

let d = new LTPENU.LTP_ENU();
let from = new Position.GeodeticPosition(-1.0, 52.0, 15.0);
let origin = new Position.GeodeticPosition(-1.00005, 52.0, 15.3);
let to = new Position.CartesianPosition(0, 0, 0);
d.GeodeticToEnu(from, origin, to);
console.log('from: lat: ' + from.lat.toString() + " lon: " + from.lon.toString() + "
h: " + from.h.toString());
console.log(' to: x: ' + to.x.toString() + " y: " + to.y.toString() + " z: " +
to.z.toString());

// - Display some example GeoPoses
console.log("===== Example GeoPoses =====");
let myYPRLocal = new Basic.BasicYPR("OS_GB: BasicYPR",
    new Position.GeodeticPosition(51.5, -1.5, 12.3),
    new Orientation.YPRAngles(1, 2, 3));
let json = myYPRLocal.toJSON();
console.log(json);
let myQLocal = new Basic.BasicQuaternion("OS_GB: BasicQ",
    new Position.GeodeticPosition(51.5, -1.5, 23.4),
    new Orientation.Quaternion(0.1, 0.2, 0.3, 1.0));
json = myQLocal.toJSON();

```

```

console.log(json);
let myALocal = new Advanced.Advanced("OS_GB: Advanced",
    new FrameTransform.Extrinsic("epsg", "5819", "[1.5, -1.5, 23.4]"),
    new Orientation.Quaternion(0.1, 0.2, 0.3, 1.0));
json = myALocal.toJSON();
console.log(json);
let myLLocal = new Local.Local("OS_GB: Local",
    new FrameTransform.Translation(9.0, 8.7, 7.6),
    new Orientation.YPRAngles(1, 2, 3));
json = myLLocal.toJSON();
console.log(json);

// - A "Space Train" example with interpose linkages
console.log("===== Space Train =====");
// Create Mars Express in the current International Celestial Reference Frame ICRF2
let marsExpress = new Advanced.Advanced("https://example.com/nodes/MarsExpress/1",
    new FrameTransform.Extrinsic("https://www.iers.org/",
        "icrf3",
        "{ \"x\": 1234567890.9876, \"y\": 2345678901.8765, \"z\": 3456789012.7654 }"),
    new Orientation.Quaternion(0, 0, 0, 1));
marsExpress.validTime = 1674767748003;

// - Create four 10 m long wagons with identical seat layouts in frames local to Mars Express
//   and remember them in a wagons array
let wagons: Local.Local[] = [];
let wagon1 = new Local.Local("https://example.com/nodes/MarsExpress/1/Wagons/1",
    new FrameTransform.Translation(2.2, 0.82, -7.0),
    new Orientation.YPRAngles(0.2, 0.0, 23.0));
wagon1.parentPoseID = marsExpress.poseID;
wagons.push(wagon1);
let wagon2 = new Local.Local("https://example.com/nodes/MarsExpress/1/Wagons/2",
    new FrameTransform.Translation(12.2, 0.78, -7.0),
    new Orientation.YPRAngles(0.2, 0.0, 23.0));
wagon2.parentPoseID = marsExpress.poseID;
wagons.push(wagon2);
let wagon3 = new Local.Local("https://example.com/nodes/MarsExpress/1/Wagons/3",
    new FrameTransform.Translation(22.5, 0.77, -7.0),
    new Orientation.YPRAngles(0.2, 0.0, 23.0));
wagon3.parentPoseID = marsExpress.poseID;
wagons.push(wagon3);
let wagon4 = new Local.Local("https://example.com/nodes/MarsExpress/1/Wagons/4",
    new FrameTransform.Translation(33.2, 0.74, -7.0),
    new Orientation.YPRAngles(0.2, 0.0, 23.0));
wagon4.parentPoseID = marsExpress.poseID;
wagons.push(wagon4);

// - Create passengers from the Cryptography Example Family (Alice, Bob, Carol, and Charlie)
//   in wagons 1 and 3 in local frames local to specific wagons and
//   remember them in a passenger list

```

```

let passengers: GeoPose.GeoPose[] = [];

// - Alice is a clever thinker who has many questions and good ideas
let Alice = new
Local.Local("https://example.com/nodes/MarsExpress/1/Passengers/Alice", new
FrameTransform.Translation(2.2, 0.8, -7.0), new Orientation.YPRAngles(180.0, 1.0,
0.0));
Alice.parentPoseID = wagon1.poseID;
passengers.push(Alice);

// - Bob is a nice fellow who guided us toward the frame transform in the early days
let Bob = new Local.Local("https://example.com/nodes/MarsExpress/1/Passengers/Bob",
new FrameTransform.Translation(2.0, 0.8, -6.0), new Orientation.YPRAngles(180.0, 2.0,
0.0));
Bob.parentPoseID = wagon1.poseID;
passengers.push(Bob);

// - Carol thinks that the Local GeoPose is needed and should be added to version
1.1.0
let Carol = new
Local.Local("https://example.com/nodes/MarsExpress/1/Passengers/Carol", new
FrameTransform.Translation(-5.0, 0.82, 6.0), new Orientation.YPRAngles(-2.0, 1.5,
0.0));
Carol.parentPoseID = wagon3.poseID;
passengers.push(Carol);

// - Charlie is one of Carol's multiple personalities. Charlie does not believe in
using any GeoPose not in the 1.0.0 standard
let Charlie =
    new Advanced.Advanced("https://charlie.com",
        new FrameTransform.Extrinsic(
            "https://ogc.org",
            "PROJCRS[\"GeoPose
Local\",+GEOGCS[\"None\"]+CS[Cartesian,3],+AXIS[\"x\",,ORDER[1],LENGTHUNIT[\"metre\",
1]],+AXIS[\"y\",,ORDER[2],LENGTHUNIT[\"metre\",1]],+AXIS[\"z\",,ORDER[3],LENGTHUNIT[\"
metre\",1]]+USAGE[AREA[\"+/-1000 m\"],BBOX[-1000,-
1000,1000,1000],ID[\"GeoPose\",Local]]",
            "{\"x\": 1234567890.9876,\"y\": 2345678901.8765, \"z\":
3456789012.7654}"),
        new Orientation.Quaternion(0.0174509, 0.0130876, -0.0002284, 0.9997621));
Charlie.parentPoseID = wagon3.poseID;

// - Charlie is going to do something time-dependent so we need to timestamp the
current info
Charlie.validTime = marsExpress.validTime; // Use the Mars Express local clock
passengers.push(Charlie);

// - Display the pose tree
Display.Output(marsExpress, wagons, passengers);

// - After a minute, the Charlie personality decides that he must split from the

```



```

Carol personality and
//   moves to the same seat in wagon 4.
//   Charlie's clock has an error of 327 millisecond with respect to marsExpress'
clock
marsExpress.validTime = 1674767748003 + 60 * 1000;
Charlie.parentPoseID = wagon4.poseID;
// - Charlie moved so we need to update his clock
Charlie.validTime = marsExpress.validTime + 327; // Use the Mars Express local clock

// - Display new pose tree
Display.Output(marsExpress, wagons, passengers);

// - Done
console.log("Enter to exit")
input.read();

```

Results

Here is the console log when running the Space Train example with node.js:

```

===== Checking PROJ =====

X : -76
Y : 45
Z : 11
X : -8460281.300288793
Y : 5621521.486192066
Z : 11
X : -76.00000000000001
Y : 44.99999999999999
Z : 11
from: lat: -1 lon: 52 h: 15
    to: x: -4.058880592738845e-10 y: 5.528743791653243 z: -0.3000024121489482

===== Example GeoPoses =====
{
  "poseID": "OS_GB: BasicYPR",
  "position":
  {
    "lat": 51.5,
    "lon": -1.5,
    "h": 12.3
  },
  "angles":
  {
    "yaw": 1,
    "pitch": 2,
    "roll": 3
  }
}

```

```

}
{
  "poseID": "OS_GB: BasicQ",
  "position":
  {
    "lat": 51.5,
    "lon": -1.5,
    "h": 23.4
  },
  "quaternion":
  {
    "x": 0.1,
    "y": 0.2,
    "z": 0.3,
    "w": 1
  }
}
{
  "poseID": "OS_GB: Advanced",
  "frameSpecification":
  {
    "authority": "epsg",
    "id": "5819",
    "parameters": "[1.5, -1.5, 23.4]"
  },
  "quaternion":
  {
    "x":0.1,"y":0.2,"z":0.3,"w":1
  }
}

{
  "poseID": "OS_GB: Local",
  "position":
  {
    "x": 9,
    "y": 8.7,
    "z": 7.6
  },
  "angles":
  {
    "yaw": 1,
    "pitch": 2,
    "roll": 3
  }
}

===== Space Train =====

===== Space Train at Local Clock UNIX Time 1674767748003=====

```

```
{
  "validTime": 1674767748003,
  "poseID": "https://example.com/nodes/MarsExpress/1",
  "frameSpecification":
  {
    "authority": "https://www.iers.org/",
    "id": "icrf3",
    "parameters": "{\"x\": 1234567890.9876, \"y\": 2345678901.8765, \"z\": 3456789012.7654}"
  },
  "quaternion":
  {
    "x":0,"y":0,"z":0,"w":1
  }
}
```

===== Wagon =====: 1

```
{
  "poseID": "https://example.com/nodes/MarsExpress/1/Wagons/1",
  "parentPoseID": "https://example.com/nodes/MarsExpress/1",
  "position":
  {
    "x": 2.2,
    "y": 0.82,
    "z": -7
  },
  "angles":
  {
    "yaw": 0.2,
    "pitch": 0,
    "roll": 23
  }
}
```

----- Passenger -----: Alice

```
{
  "poseID": "https://example.com/nodes/MarsExpress/1/Passengers/Alice",
  "parentPoseID": "https://example.com/nodes/MarsExpress/1/Wagons/1",
  "position":
  {
    "x": 2.2,
    "y": 0.8,
    "z": -7
  },
  "angles":
  {
    "yaw": 180,
    "pitch": 1,
    "roll": 0
  }
}
```

```

}

----- Passenger -----: Bob

{
  "poseID": "https://example.com/nodes/MarsExpress/1/Passengers/Bob",
  "parentPoseID": "https://example.com/nodes/MarsExpress/1/Wagons/1",
  "position":
  {
    "x": 2,
    "y": 0.8,
    "z": -6
  },
  "angles":
  {
    "yaw": 180,
    "pitch": 2,
    "roll": 0
  }
}

```

===== Wagon =====: 2

```

{
  "poseID": "https://example.com/nodes/MarsExpress/1/Wagons/2",
  "parentPoseID": "https://example.com/nodes/MarsExpress/1",
  "position":
  {
    "x": 12.2,
    "y": 0.78,
    "z": -7
  },
  "angles":
  {
    "yaw": 0.2,
    "pitch": 0,
    "roll": 23
  }
}

```

===== Wagon =====: 3

```

{
  "poseID": "https://example.com/nodes/MarsExpress/1/Wagons/3",
  "parentPoseID": "https://example.com/nodes/MarsExpress/1",
  "position":
  {
    "x": 22.5,
    "y": 0.77,
    "z": -7
  },

```

```

"angles":
{
  "yaw": 0.2,
  "pitch": 0,
  "roll": 23
}
}

----- Passenger -----: Carol

{
  "poseID": "https://example.com/nodes/MarsExpress/1/Passengers/Carol",
  "parentPoseID": "https://example.com/nodes/MarsExpress/1/Wagons/3",
  "position":
  {
    "x": -5,
    "y": 0.82,
    "z": 6
  },
  "angles":
  {
    "yaw": -2,
    "pitch": 1.5,
    "roll": 0
  }
}

----- Passenger -----: charlie.com

{
  "validTime": 1674767748003,
  "poseID": "https://charlie.com",
  "parentPoseID": "https://example.com/nodes/MarsExpress/1/Wagons/3",
  "frameSpecification":
  {
    "authority": "https://ogc.org",
    "id": "PROJCRS[\"GeoPose
Local\",+GEOGCS[\"None\")]+CS[Cartesian,3],+AXIS[\"x\",,ORDER[1],LENGTHUNIT[\"metre\",1]],+AX
IS[\"y\",,ORDER[2],LENGTHUNIT[\"metre\",1]],+AXIS[\"z\",,ORDER[3],LENGTHUNIT[\"metre\",1]]+USA
GE[AREA[\"+/-1000 m\"],BBOX[-1000,-1000,1000,1000],ID[\"GeoPose\",Local]]\",
    "parameters": "{\"x\": 1234567890.9876,\"y\": 2345678901.8765, \"z\": 3456789012.7654}"
  },
  "quaternion":
  {
    "x":0.0174509,"y":0.0130876,"z":-0.0002284,"w":0.9997621
  }
}

===== Wagon =====: 4

{

```

```

"poseID": "https://example.com/nodes/MarsExpress/1/Wagons/4",
"parentPoseID": "https://example.com/nodes/MarsExpress/1",
"position":
{
  "x": 33.2,
  "y": 0.74,
  "z": -7
},
"angles":
{
  "yaw": 0.2,
  "pitch": 0,
  "roll": 23
}
}

```

===== Space Train at Local Clock UNIX Time 1674767808003=====

```

{
  "validTime": 1674767808003,
  "poseID": "https://example.com/nodes/MarsExpress/1",
  "frameSpecification":
  {
    "authority": "https://www.iers.org/",
    "id": "icrf3",
    "parameters": "{\"x\": 1234567890.9876, \"y\": 2345678901.8765, \"z\": 3456789012.7654}"
  },
  "quaternion":
  {
    "x": 0, "y": 0, "z": 0, "w": 1
  }
}

```

----- Wagon -----: 1

```

{
  "poseID": "https://example.com/nodes/MarsExpress/1/Wagons/1",
  "parentPoseID": "https://example.com/nodes/MarsExpress/1",
  "position":
  {
    "x": 2.2,
    "y": 0.82,
    "z": -7
  },
  "angles":
  {
    "yaw": 0.2,
    "pitch": 0,
    "roll": 23
  }
}

```

```

}

----- Passenger -----: Alice

{
  "poseID": "https://example.com/nodes/MarsExpress/1/Passengers/Alice",
  "parentPoseID": "https://example.com/nodes/MarsExpress/1/Wagons/1",
  "position":
  {
    "x": 2.2,
    "y": 0.8,
    "z": -7
  },
  "angles":
  {
    "yaw": 180,
    "pitch": 1,
    "roll": 0
  }
}

----- Passenger -----: Bob

{
  "poseID": "https://example.com/nodes/MarsExpress/1/Passengers/Bob",
  "parentPoseID": "https://example.com/nodes/MarsExpress/1/Wagons/1",
  "position":
  {
    "x": 2,
    "y": 0.8,
    "z": -6
  },
  "angles":
  {
    "yaw": 180,
    "pitch": 2,
    "roll": 0
  }
}

===== Wagon =====: 2

{
  "poseID": "https://example.com/nodes/MarsExpress/1/Wagons/2",
  "parentPoseID": "https://example.com/nodes/MarsExpress/1",
  "position":
  {
    "x": 12.2,
    "y": 0.78,
    "z": -7
  },

```

```

"angles":
{
  "yaw": 0.2,
  "pitch": 0,
  "roll": 23
}
}

===== Wagon =====: 3

{
  "poseID": "https://example.com/nodes/MarsExpress/1/Wagons/3",
  "parentPoseID": "https://example.com/nodes/MarsExpress/1",
  "position":
  {
    "x": 22.5,
    "y": 0.77,
    "z": -7
  },
  "angles":
  {
    "yaw": 0.2,
    "pitch": 0,
    "roll": 23
  }
}

----- Passenger -----: Carol

{
  "poseID": "https://example.com/nodes/MarsExpress/1/Passengers/Carol",
  "parentPoseID": "https://example.com/nodes/MarsExpress/1/Wagons/3",
  "position":
  {
    "x": -5,
    "y": 0.82,
    "z": 6
  },
  "angles":
  {
    "yaw": -2,
    "pitch": 1.5,
    "roll": 0
  }
}

===== Wagon =====: 4

{
  "poseID": "https://example.com/nodes/MarsExpress/1/Wagons/4",
  "parentPoseID": "https://example.com/nodes/MarsExpress/1",

```



```

"position":
{
  "x": 33.2,
  "y": 0.74,
  "z": -7
},
"angles":
{
  "yaw": 0.2,
  "pitch": 0,
  "roll": 23
}
}

----- Passenger -----: charlie.com

{
  "validTime": 1674767808330,
  "poseID": "https://charlie.com",
  "parentPoseID": "https://example.com/nodes/MarsExpress/1/Wagons/4",
  "frameSpecification":
  {
    "authority": "https://ogc.org",
    "id": "PROJCRS[\"GeoPose
Local\",+GEOGCS[\"None\")]+CS[Cartesian,3],+AXIS[\"x\",,ORDER[1],LENGTHUNIT[\"metre\",1]],+AX
IS[\"y\",,ORDER[2],LENGTHUNIT[\"metre\",1]],+AXIS[\"z\",,ORDER[3],LENGTHUNIT[\"metre\",1]]+USA
GE[AREA[\"+/-1000 m\"],BBOX[-1000,-1000,1000,1000],ID[\"GeoPose\",Local]]\",
    "parameters": "{\"x\": 1234567890.9876, \"y\": 2345678901.8765, \"z\": 3456789012.7654}"
  },
  "quaternion":
  {
    "x":0.0174509,"y":0.0130876,"z":-0.0002284,"w":0.9997621
  }
}

Enter to exit

```

Copyright and License (MIT)

The following (MIT) license applies to all software and data in this document:

Copyright (c) 2023 The Dani Elenga Foundation

Permission is hereby granted, free of charge, to any person obtaining a copy of this software and associated documentation files (the "Software"), to deal in the Software without restriction, including without limitation the rights to use, copy, modify, merge, publish, distribute, sublicense, and/or sell copies of the Software, and to permit persons to whom the Software is furnished to do so, subject to the following conditions:

The above copyright notice and this permission notice shall be included in all copies or substantial portions of the Software.

THE SOFTWARE IS PROVIDED "AS IS", WITHOUT WARRANTY OF ANY KIND, EXPRESS OR IMPLIED, INCLUDING BUT NOT LIMITED TO THE WARRANTIES OF MERCHANTABILITY, FITNESS FOR A PARTICULAR PURPOSE AND NONINFRINGEMENT. IN NO EVENT SHALL THE AUTHORS OR COPYRIGHT HOLDERS BE LIABLE FOR ANY CLAIM, DAMAGES OR OTHER LIABILITY, WHETHER IN AN ACTION OF CONTRACT, TORT OR OTHERWISE, ARISING FROM, OUT OF OR IN CONNECTION WITH THE SOFTWARE OR THE USE OR OTHER DEALINGS IN THE SOFTWARE.

References

[C++: standard](#) and [GitHub repo](#)

[C# 6 standard](#) and [C# 11 features](#)

[EPSG](#):International Association of Oil & Gas Producers geodetic parameter dataset

[OGC GeoPose 1.0](#)

[IEEE 754-2019 IEEE standard](#) for floating point arithmetic

[Java Platform SE 8](#)

[JavaScript](#) programming language

[Kotlin](#) programming language

NASA [SPICE](#) system

[The .NET open source ecosystem](#), including .NET 6 and later.

[Open Geospatial Consortium](#) (OGC)

[Python](#) programming language

[SEDRI](#)S Spatial Reference Model

[Structure from Motion](#) (SfM)

[Simultaneous Localization and mapping](#) (SLAM)

[Swift](#) programming language

[TypeScript](#) programming language