


1973 WING  
(70BLDG)

THESE MATERIALS ARE SUPPLIED BY  
THE UNIVERSITY OF PENNSYLVANIA  
DIVISION OF FACILITIES & REAL ESTATE  
SERVICES AS A STARTING POINT  
FOR MEASUREMENT AND VERIFICATION  
OF THE DATA PRESENTED. THE  
UNIVERSITY OF PENNSYLVANIA MAKES  
NO REPRESENTATIONS OR WARRANTIES,  
WHETHER EXPRESS OR IMPLIED AS TO  
THE ACCURACY OF INFORMATION THAT  
HAS BEEN SUPPLIED, WHETHER BY CAD  
FILES OR OTHERWISE. IT IS THE  
CONTRACTOR'S, ARCHITECT'S AND/OR  
ENGINEER'S RESPONSIBILITY TO VERIFY  
THE ACCURACY AND COMPLETENESS  
OF ALL SUPPLIED INFORMATION.

LEGEND - ROOM TAGS

ROOM NUMBER  
ARCH USE CODE  
NET SQUARE FOOTAGE  
ORG CODE

ORG ASSIGNMENTS MAY NOT BE CURRENT.  
PLEASE REQUEST UPDATED ROOM TAGS  
IF REQUIRED.



DRAWING NAME:  
OFLRB.DWG

D/ZIP/3.5"

FOR PLANNING USE ONLY.  
DIMENSIONS MAY VARY  
FROM FIELD CONDITIONS.

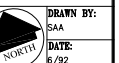
## DIVISION OF FACILITIES AND REAL ESTATE SERVICES

101 WALNUT ST.  
PHILADELPHIA, PA.  
215-598-6289

UNIVERSITY OF  
PENNSYLVANIA

# CHEMISTRY COMPLEX

## BASEMENT



**As Noted**

0' 4' 16'

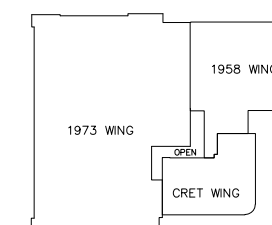
2' 12' 18'

By:	By:
27/95	MP
13/10	CLS
9-12	DRY
8.12	CLS
13/13	CLS

VISION APPROVED:

**SHEET NUMBER:**

A-7



KEY PLAN