

Pedway here is on 2nd level with sky bridges.

77 W. WACKER
201 N. CLARK
203 N. LaSALLE
200 N. DEARBORN

INTERESTING FOOD COURT

Options include fresh roasted turkey, korean tacos, and 2 for 1 sushi after 2pm.

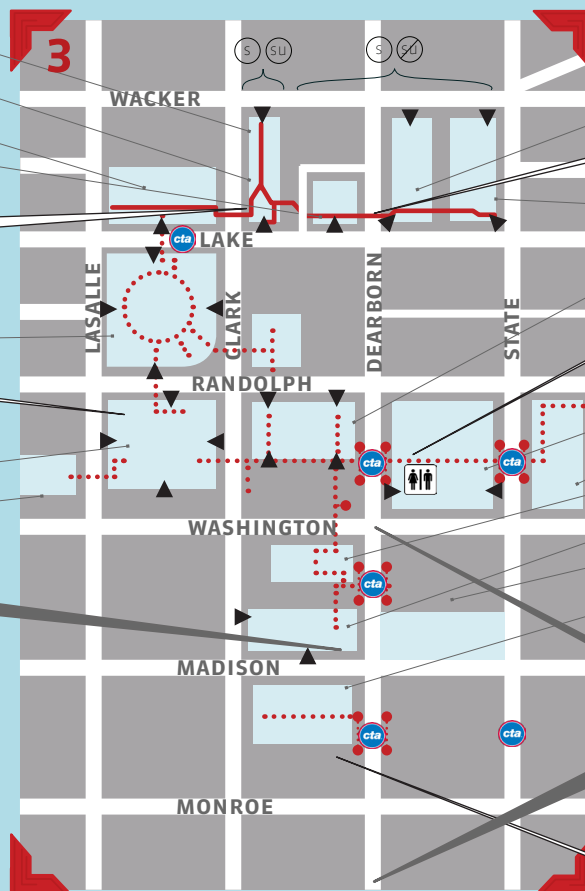
JAMES R. THOMPSON CENTER

These three separate Pedways do not directly connect. All are accessible via street level.

CITY HALL/COUNTY BUILDING

120 N. LaSALLE

Abandoned Pedway: First National Bank Building, now called "Chase Tower," once had Pedway here connecting with Three First National Plaza.



LEO BURNETT BUILDING

Peek out on this bridge for a cool view of Marina Towers.

RENAISSANCE HOTEL

RICHARD J. DALEY CENTER

STARFRUIT CAFE

All natural frozen kefir yogurt.

BLOCK 37

MACY'S

COOK COUNTY OFFICES

THREE FIRST NATIONAL PLAZA




ONE N. DEARBORN

CHASE TOWER

Contested section of Pedway: If you enter the red or blue line CTA stations between Washington and Jackson (just south of Monroe), the underground platforms continue the entire length of 3 blocks.

The basement of Chase Tower has both a large cafeteria and an auditorium, which hosts NPR's "Wait, Wait, Don't Tell Me" history quiz show.

PEDWAY KEY

- UNDERGROUND PEDWAY PASSAGE (dotted red line)
- STREET LEVEL OR ABOVE PASSAGE ——— (solid red line)
- UNDERGROUND STRUCTURE THAT IS NOT SEEN ON STREET LEVEL [] (dashed box)
- ENTRANCE TO BUILDING w/ PEDWAY ACCESS ▼ (black triangle)
- STREET PEDWAY ACCESS • (red dot)
- ELEVATED OR UNDERGROUND CTA TRAIN STATION 
- COMMUTER RAIL STATION 
- OPEN SATURDAY/SUNDAY (S) (SU) (circles with S and SU)
- CLOSED SATURDAY/SUNDAY (X) (X) (circles with X)
- OPEN 24 HOURS (24) (circle with 24)
- PUBLIC RESTROOM 


PEDWAY HOURS

Open hours depend on the hours of the building attached to the passage. Roughly half of the Pedway is closed on the week-end, and open sections are indicated on this map. **Unless otherwise marked, assume Mon-Fri 7am-7pm, closed Sat and Sun**, with Pedway in government buildings open Mon-Fri 6am-6pm.



TIPS ON NAVIGATING

- The access points, which are inside buildings or from the sidewalk, will help you understand how to find the passages.
- If going inside a building, you usually need to go underground. Look for an elevator or escalator which is almost always marked with the word "Pedway" or the Pedway symbol, pictured here.
- Remember that in Section 1 it is impossible to clarify street level or underground because the ground level itself changes.
- Remember that Sunday is not a great day for Pedway wanderings.



CHICAGO
DETOURS

FOR
CURIOUS
PEOPLE

Chicago Pedway Map

WWW.CHICAGODETOURS.COM

