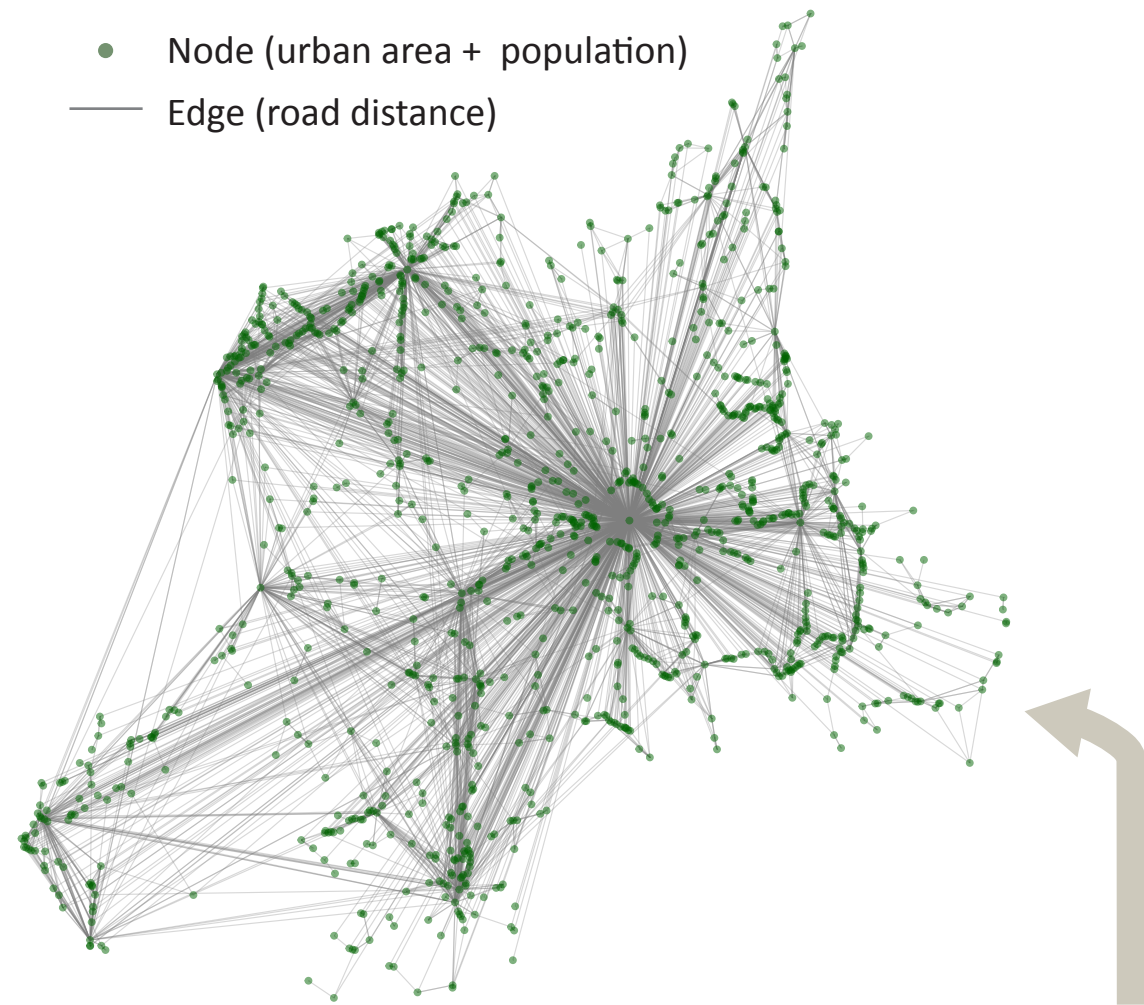
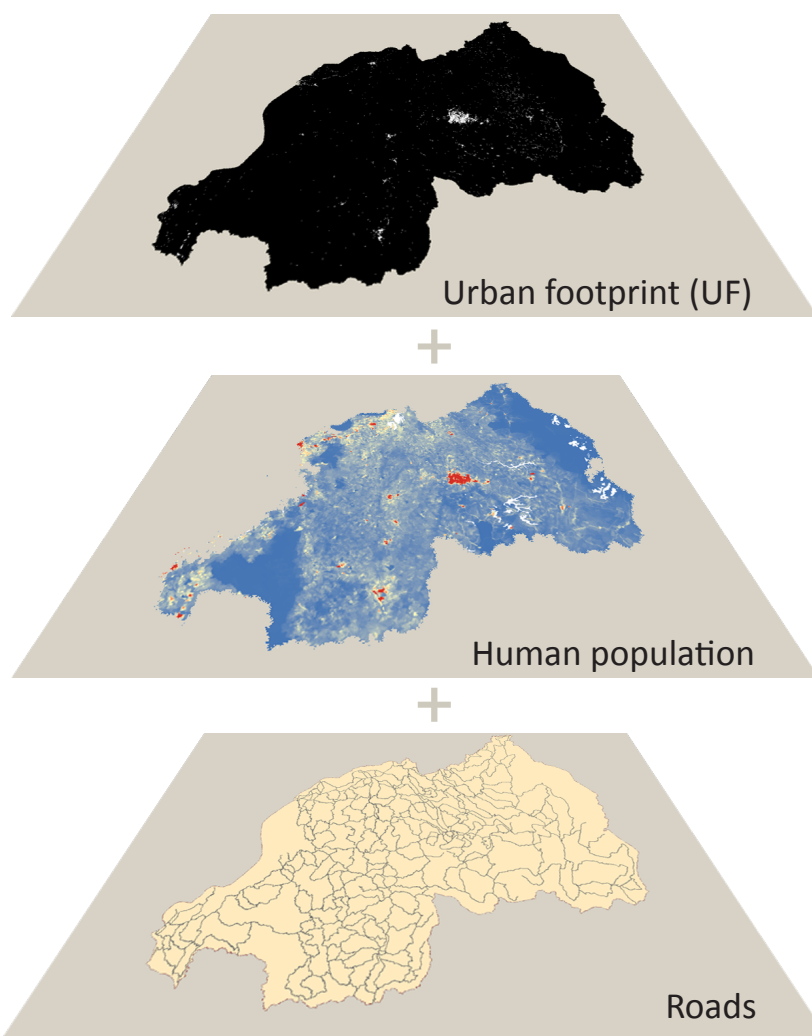


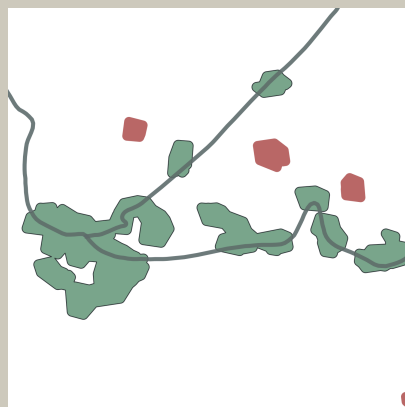
● Node (urban area + population)
— Edge (road distance)



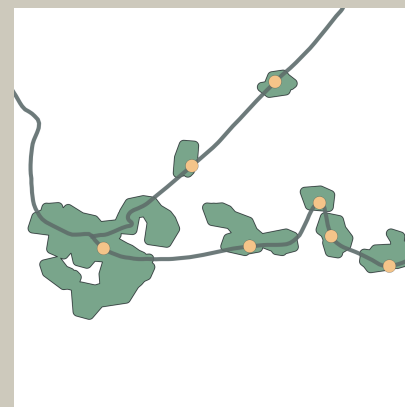
a. Urban footprint/areas (UF) in raster form



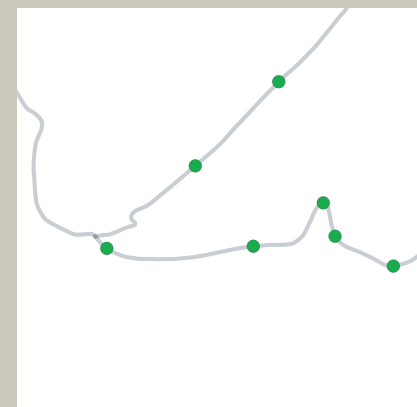
b. UF polygon with 25m buffer and population



c. UF within 100m of roads (green)



d. UF to nearest point on road



e. UF points on road network