

# Crime Analysis

## Wireframe Documentation

**473K**  
Crimes

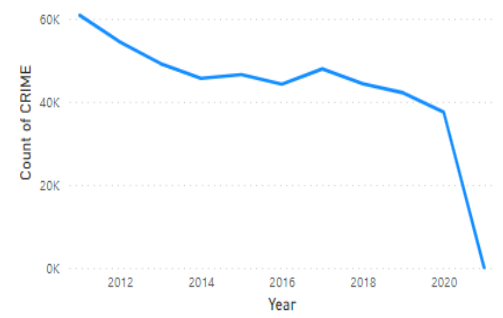
COMMITTED OR ATTEMPTED



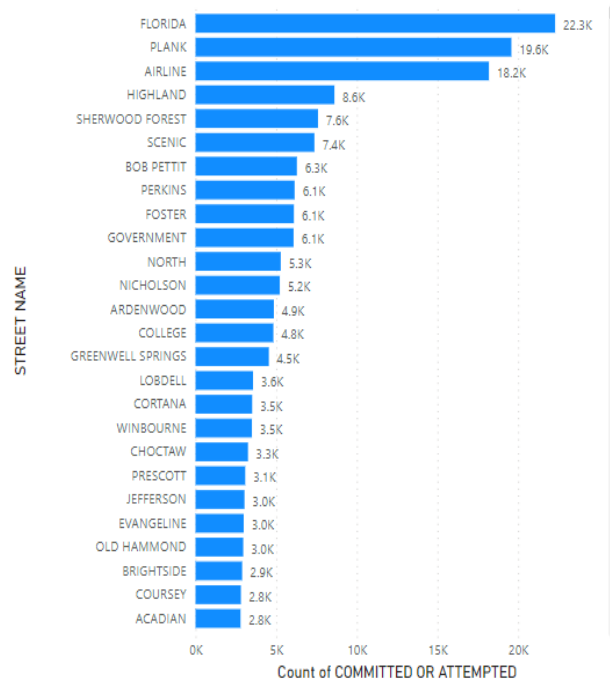
ZONE

- A
- B
- C
- D
- E
- F
- G
- H
- T

Count of CRIME by year



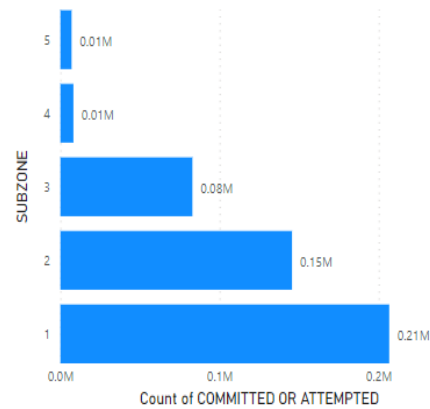
Count of COMMITTED OR ATTEMPTED by STREET NAME



STREET DIRECTION

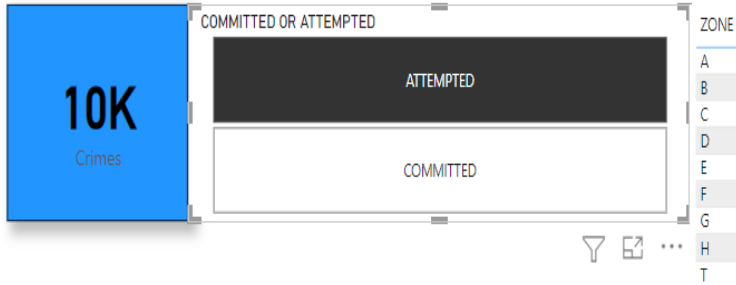
- E
- N
- S
- W

Count of COMMITTED OR ATTEMPTED by SUBZONE

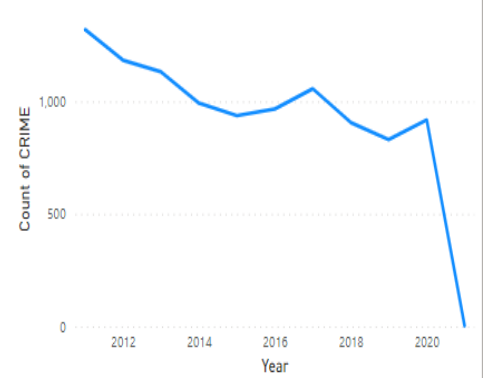


CRIME

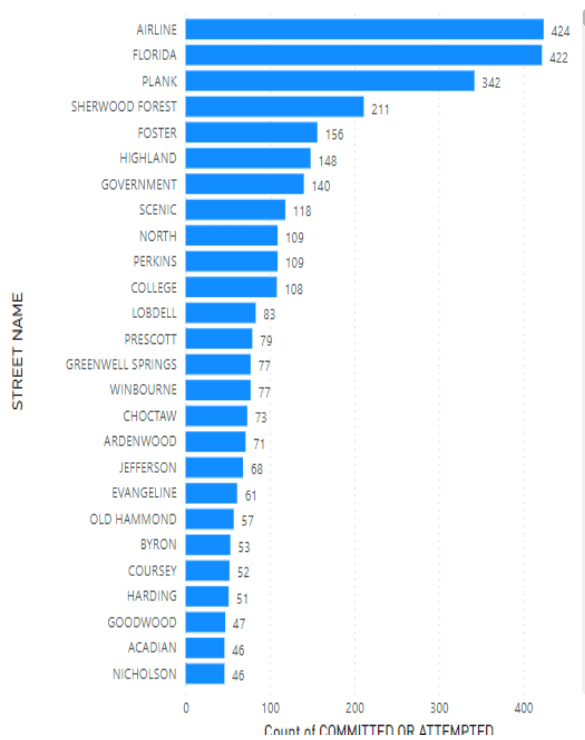
- ASSAULT
- BATTERY
- BUSINESS ROBBERY
- CRIMINAL DAMAGE TO PROPERTY
- FIREARM
- HOMICIDE
- INDIVIDUAL ROBBERY
- NARCOTICS
- NON-RESIDENTIAL BURGLARY
- NUISANCE
- OTHER
- RESIDENTIAL BURGLARY
- THEFT
- VEHICLE BURGLARY
- VICE



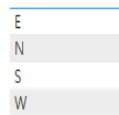
Count of CRIME by Year



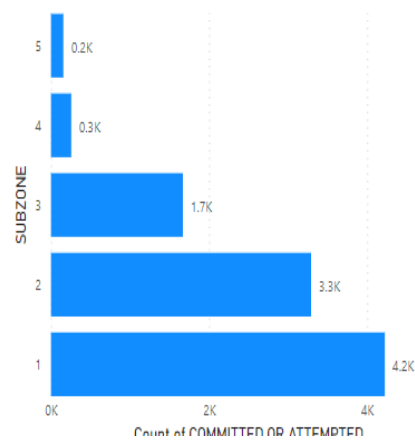
Count of COMMITTED OR ATTEMPTED by STREET NAME




STREET DIRECTION



Count of COMMITTED OR ATTEMPTED by SUBZONE



CRIME





166  
Crimes

COMMITTED OR ATTEMPTED

ATTEMPTED

COMMITTED

ZONE

A

B

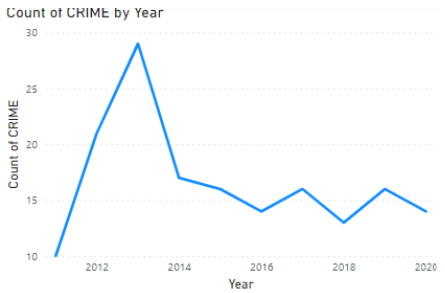
C

D

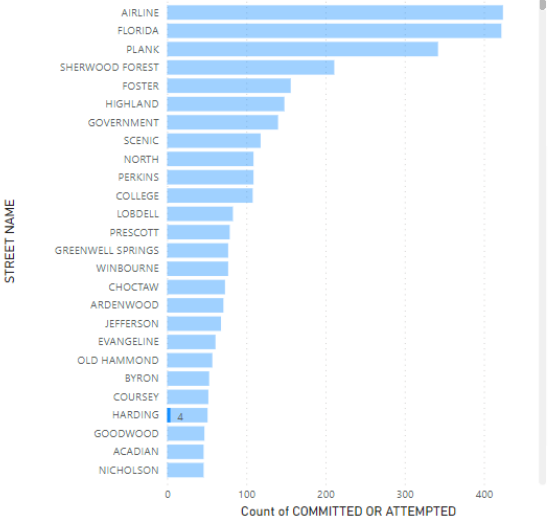
E

F

G



Count of COMMITTED OR ATTEMPTED by STREET NAME



STREET DIRECTION

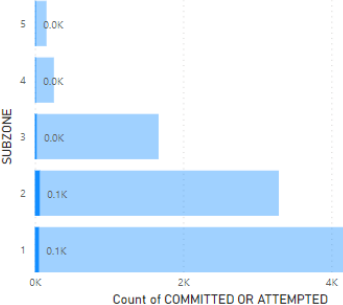
E

N

S

W

Count of COMMITTED OR ATTEMPTED by SUBZONE



- CRIME
- ASSAULT
  - BATTERY
  - BUSINESS ROBBERY
  - CRIMINAL DAMAGE TO PROPERTY
  - FIREARM
  - HOMICIDE
  - INDIVIDUAL ROBBERY
  - NON-RESIDENTIAL BURGLARY
  - OTHER
  - RESIDENTIAL BURGLARY
  - THEFT
  - VEHICLE BURGLARY