

නායයෑම් පිළිබඳ පෙර අනතුරු ඇඟවීම

First warning issued date: 17-11-2025



மண்சரிவு முன்னெச்சரிக்கை

Landslide Early Warning

Message ID: LEWM-03-12-2025-1600-23

Update: 23rd update

Validity Period: From 16:00 hrs on 03.12.2025 To 16:00 hrs on 04.12.2025



Locations for Potential Risk

නායයූමේ අවදානම පැවතිය හැකි ප්‍රදේශ கனதியான அபாயமுள்ள இடங்கள்

District	Level 1 (Yellow)	Level 2 (Amber)	Level 3 (Red)
Badulla		↓ Uva Paranagama, ↓ Soranathota, ↓ Hali_Ela, ↓ Meegahakivula, ↓ Badulla, ↓ Kandeketiya, ↓ Bandarawela, ↓ Ella, ↓ Welimada, ↓ Haputhale, ↓ Lunugala, ↓ Passara and ↓ Haldummulla Divisional Secretariat Division(s) (DSD) and surrounding areas.	
Colombo	Padukka and Seethawaka Divisional Secretariat Division(s) (DSD) and surrounding areas.		
Gampaha	Attanagalla Divisional Secretariat Division(s) (DSD) and surrounding areas.		
Kalutara	↓ Horana, ↓ Ingiriya and ↓ Bulathsinhala Divisional Secretariat Division(s) (DSD) and surrounding areas.		
Kandy			Panvila, Doluwa, Kundasale, Gangawata Korale, Minipe, Deltota, Pathahewaheta, Pasbage Korale, Udunuwara, Pathadumbara, Akurana, Medadumbara, Ududumbara, Poojapitiya,

			Hatharaliyadda, Yatinuwara, Udapalatha, Ganga Ihala Korale, Thumpane and Harispattuwa Divisional Secretariat Division(s) (DSD) and surrounding areas.
Kegalle		↓ Dehiowita, ↓ Deraniyagala and ↓ Ruwanwella Divisional Secretariat Division(s) (DSD) and surrounding areas.	Mawanella, Warakapola, Kegalle, Bulathkohupitiya, Aranayaka, Yatinyanthota, Rambukkana and Galigamuwa Divisional Secretariat Division(s) (DSD) and surrounding areas.
Kurunegala		↓ Polgahawela, ↓ Narammala, ↓ Mallawapitiya, ↓ Mawathagama and ↓ Alawwa Divisional Secretariat Division(s) (DSD) and surrounding areas.	Rideegama Divisional Secretariat Division(s) (DSD) and surrounding areas.
Matale			Ukuwela, Laggala Pallegama, Rattota, Yatawatta, Ambanganga Korale, Matale, Wilgamuwa, Naula and Pallepola Divisional Secretariat Division(s) (DSD) and surrounding areas.
Monaragala	↓ Bibila Divisional Secretariat Division(s) (DSD) and surrounding areas.		
Moneragala	↓ Medagama Divisional Secretariat Division(s) (DSD) and surrounding areas.		

Nuwara Eliya		↓ Kotmale West, Kotmale East ↓ Hanguranketha, Mathurata ↓ Ambagamuwa, Norwood ↓ Walapane, Nildandahinna, Thalawakele and ↓ Nuwara Eliya Divisional Secretariat Division(s) (DSD) and surrounding areas.	
Ratnapura	Openayake, Imbulpe, Kalawana, Pelmadulla, Kuruwita, Kiriella, Balangoda, Ayagama, Kahawaththa, Eheliyagoda, Ratnapura, Godakawela, Elapatha, Kolonna and Nivithigala Divisional Secretariat Division(s) (DSD) and surrounding areas.		

Note: ↑shifted one level up, ↑↑shifted two levels up, ↓shifted one level down, ↓↓shifted two levels down.

*Newly added with the last update

Special Note: These warning levels are issued based on the cumulative rainfall received to respective areas and given weather forecast by meteorological department of Sri Lanka

Areas and places which need special attention

All mountainous areas, manmade cut slopes and roads within the relevant DS divisions


අදාළ ප්‍රාදේශීය ලේකම් කොට්ඨාශ තුළ පිහිටි කඳුකර බෑවුම් හා ඒ ආශ්‍රිත ප්‍රදේශ තුළ පිහිටි නිර්මිත

பிரதேச செயலக பிரிவினுள்ளான சகல மலைப்பாங்கான பகுதிகள் மற்றும் வெட்டப்பட்ட நிலச் சாய்வுகள்

Specially: All the landslide susceptible areas previously identified by NBRO.

විශේෂ: ජාතික ගොඩනැගිලි පර්යේෂණ සංවිධානය විසින් නායයෑමේ අවදානමක් ඇති ලෙස පූර්වයෙන් හඳුනාගෙන ඇති ප්‍රදේශ

விசேடமாக: லேசுமூவினால் முன்னர் அடையாளப்படுத்தப்பட்ட மண்சரிவுக்கான ஏதநிலையுள்ள சகல பிரதேசங்கள்.



Previous Message ID: LEWM-02-12-2025-1600-22

<p>Issued by:</p>  <p>Duty Officer</p>	<p>Approved by:</p>  <p>Director - LRRMD</p>	<p>03-12-2025, 16:00 hrs</p> <p>Date and time issued</p>
<p>Landslide Research and Risk Management Division</p> <p>National Building Research Organisation</p>		

