




3D TOPOGRAPHIC MAP



LEGEND

-  Case Study area
- Elevation (m)
 -  294.006226
 -  254.456436

740600.000

740600.000

739600.000

739600.000

0 100 200 m

649800.000

650800.000

COORD SYS.: UTM zone 30N