




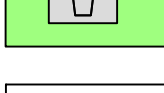
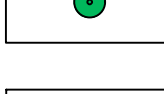



LEGENDE

-  Residential area
-  Mixed use area
-  Traffic area with special function
-  Traffic area
-  Park
-  Playground
-  Tree
-  Building setback line
-  Public waste disposal area

Stadt Bonn - Endenich
Land Management

BINDING LAND USE PLAN



Institut für Geodäsie und Geoinformation
Professur für Städtebau und Bodenordnung
Prof. Dr.-Ing. Theo Kötter

SETH OPOKU AKOMEAH

Bonn, im Juni 2020