



Castle in the Clouds Half Marathon Moultonborough, New Hampshire



CASTLE IN THE CLOUDS HALF MARATHON
USATF CERTIFICATE NH14023TY
EFFECTIVE 4-21-14 TO 12-31-24

Start, Finish and Turnaround, and all mile markers are marked with White Paint and P-K Nails. (UP = Utility Pole)

Start: In the middle of Castle Rd, even with the center of Storm Grate on south side of Castle Rd, 17' E of "No Foot Traffic" sign & 23'11" SE of Oak Tree with 3 main trunks.

Mile 1: On the left side (going up) of Pamela's Terrace, in the middle of a bend in the road.

Mile 2: On the left side (going up) of Pamela's Terrace, 245' 9" E of the east edge of the Castle in the Clouds Gatehouse.

Mile 3: On south side of Old Mountain Rd, 67' W of yellow "Speed Limit 40" sign on same side.

Mile 4: On east side of Sodom Rd, 37' 9" S of UP (NHE Co-op 166 42 2-42) on opposite side.

Mile 5: On west side of Sodom Rd, 57' 7" S of UP (NHE Co-op 29 183N NHE Co-op 16604 15) on opposite side.

Mile 6: On north side of County Rd, 63' W of UP (NHE Co-op 16602 14 312) on opposite side.

Mile 7: On north side of Governor John Wentworth Hwy, 5' 6" W of west edge of the front steps of 487 Governor John Wentworth Hwy on same side.

Mile 8: On northeast side of County Rd, 28' 3" SE of UP (NHE Co-op 16501 1 CVT Co 313 1) on opposite side & in front of 1 County Rd on opposite side.

Mile 9: On northeast side of Governor John Wentworth Hwy, 79' 8" NW of yellow "Bald Peak Dr" turn sign on opposite side.

Mile 10: On south side of Severance Rd, 45' 10" W of UP (NHE Co-op 160 2 CVT Co 6 24) on opposite side.

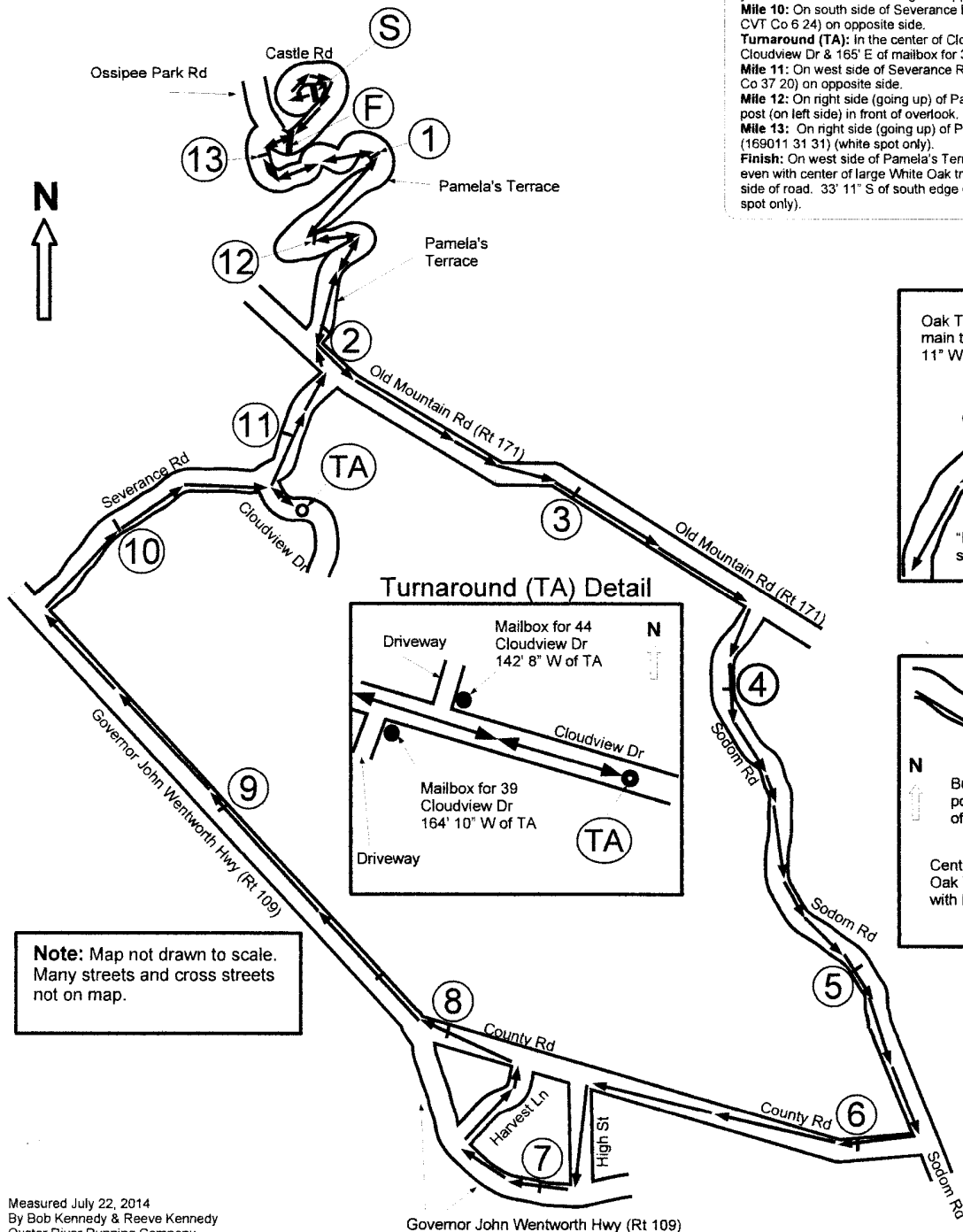
Turnaround (TA): In the center of Cloudview Dr, 142' 8" E of mailbox for 44 Cloudview Dr & 165' E of mailbox for 39 Cloudview Dr.

Mile 11: On west side of Severance Rd, 5' N of UP (NHE Co-op 16002 20 CVT Co 37 20) on opposite side.

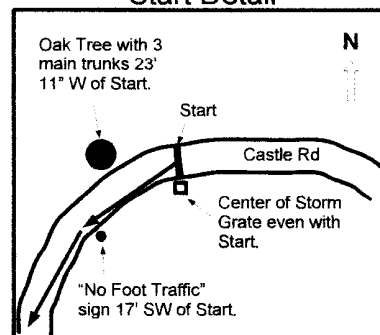
Mile 12: On right side (going up) of Pamela's Terrace, 42' 9" NE of first wooden post (on left side) in front of overlook.

Mile 13: On right side (going up) of Pamela's Terrace, About 100ft south of UP (169011 31 31) (white spot only).

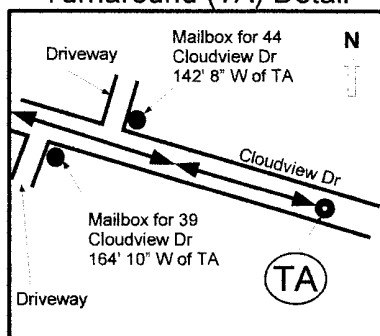
Finish: On west side of Pamela's Terrace, 8' 8" S of gray Buried Cable post, even with center of large White Oak tree with "Handicapped Only" sign on right side of road. 33' 11" S of south edge of Castle in the Clouds Gift Shop (white spot only).



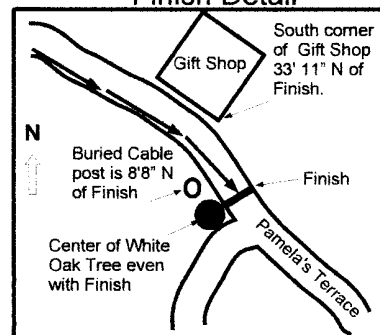
Start Detail



Turnaround (TA) Detail



Finish Detail



Note: Map not drawn to scale.
Many streets and cross streets
not on map.