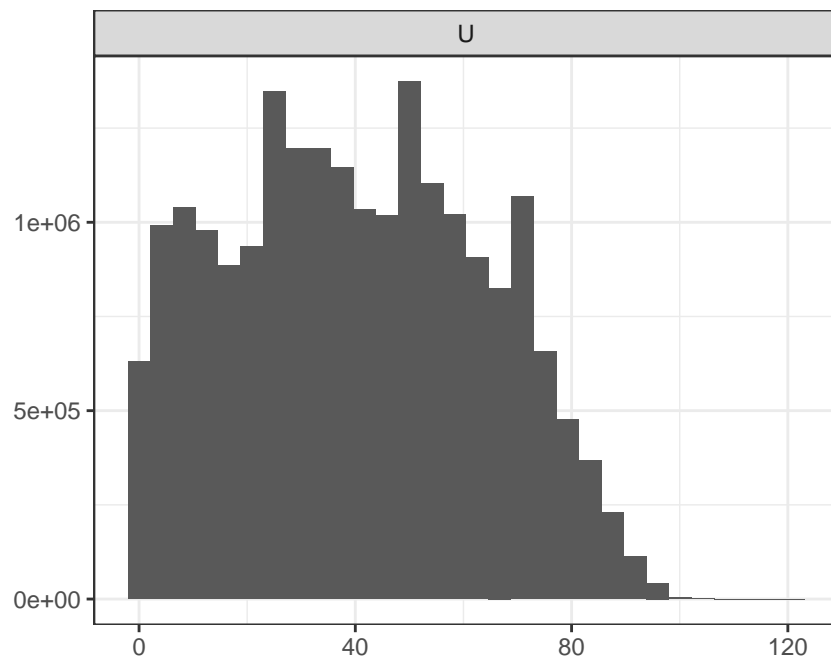
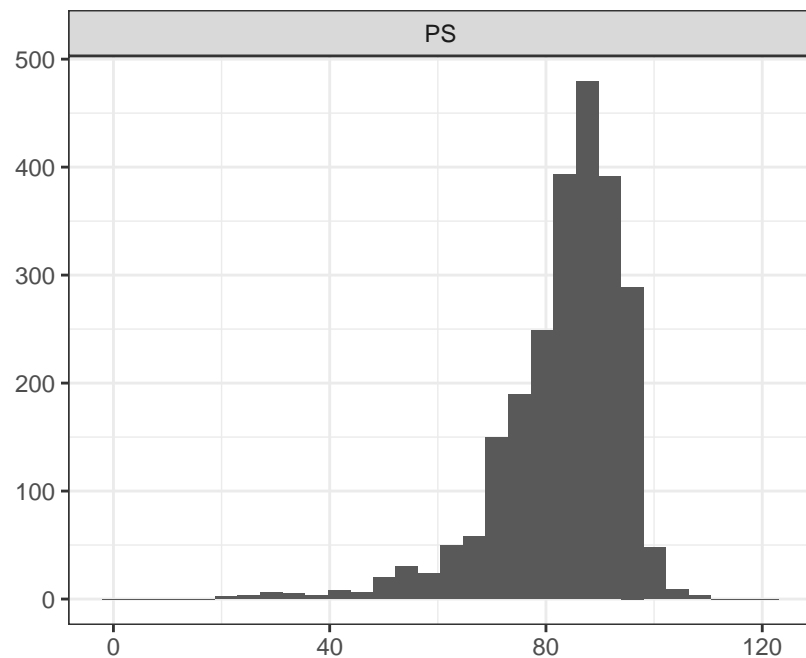
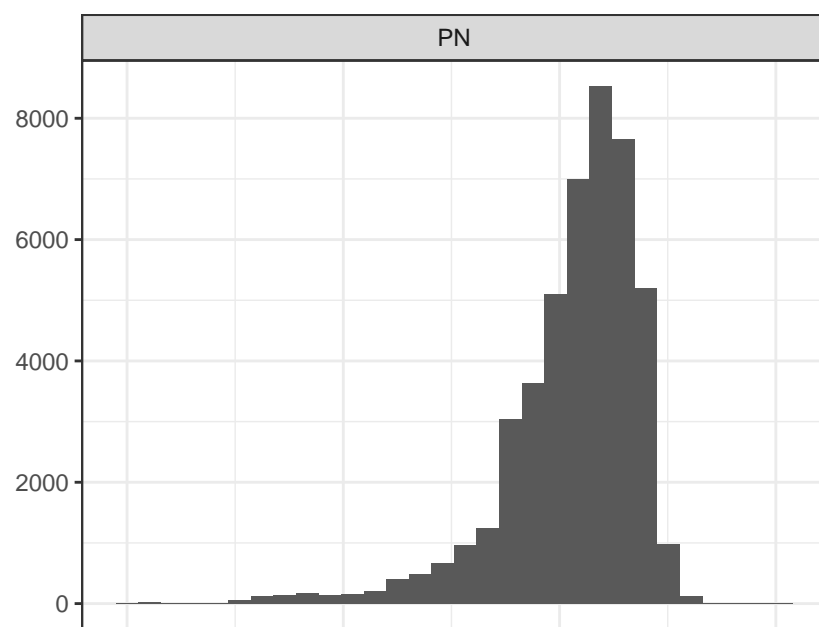
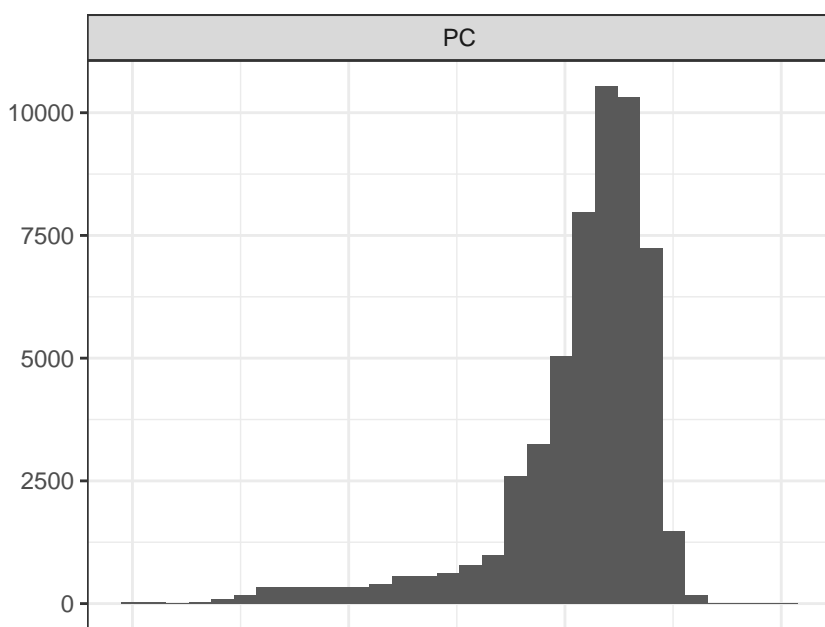
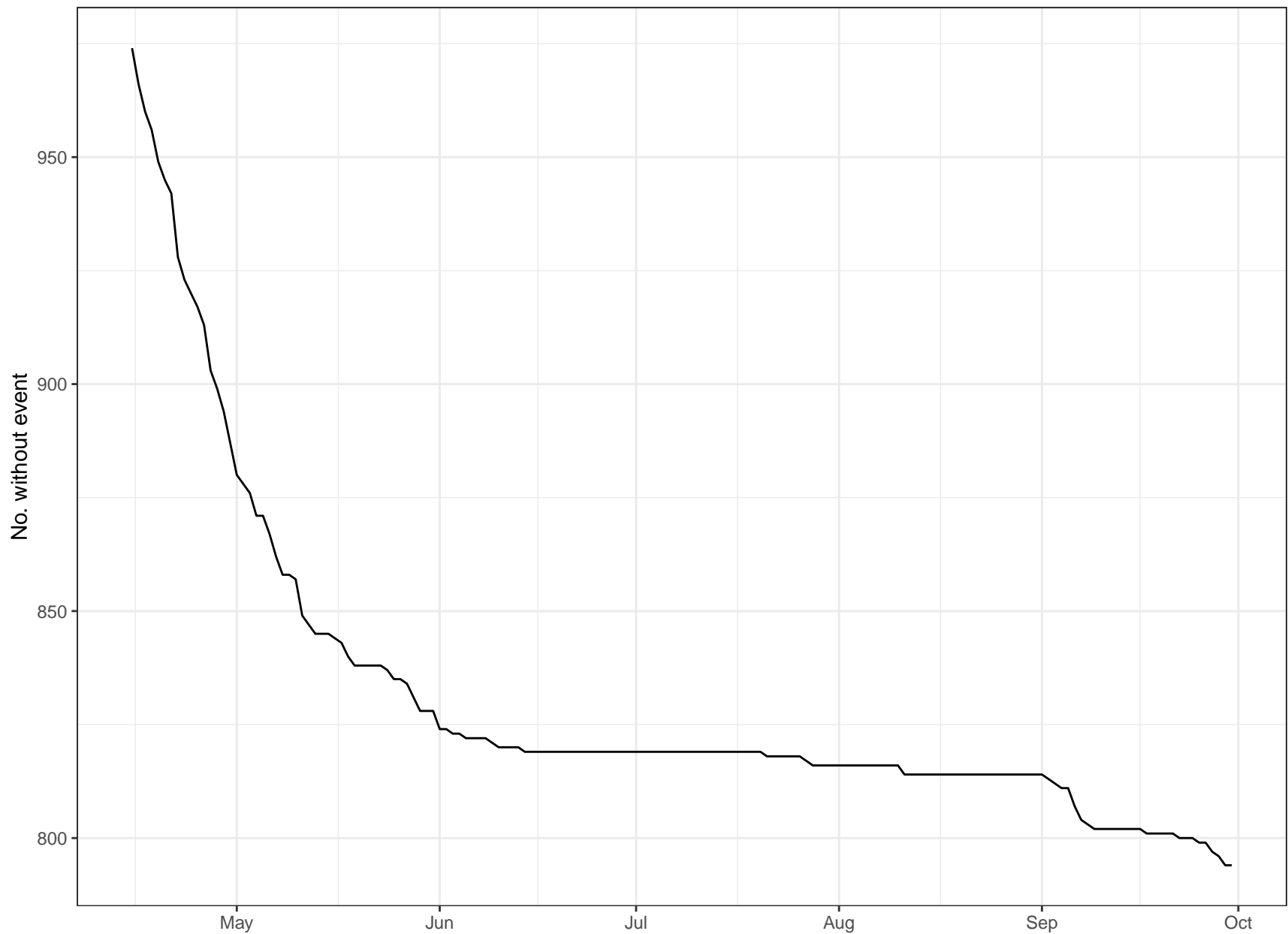


count

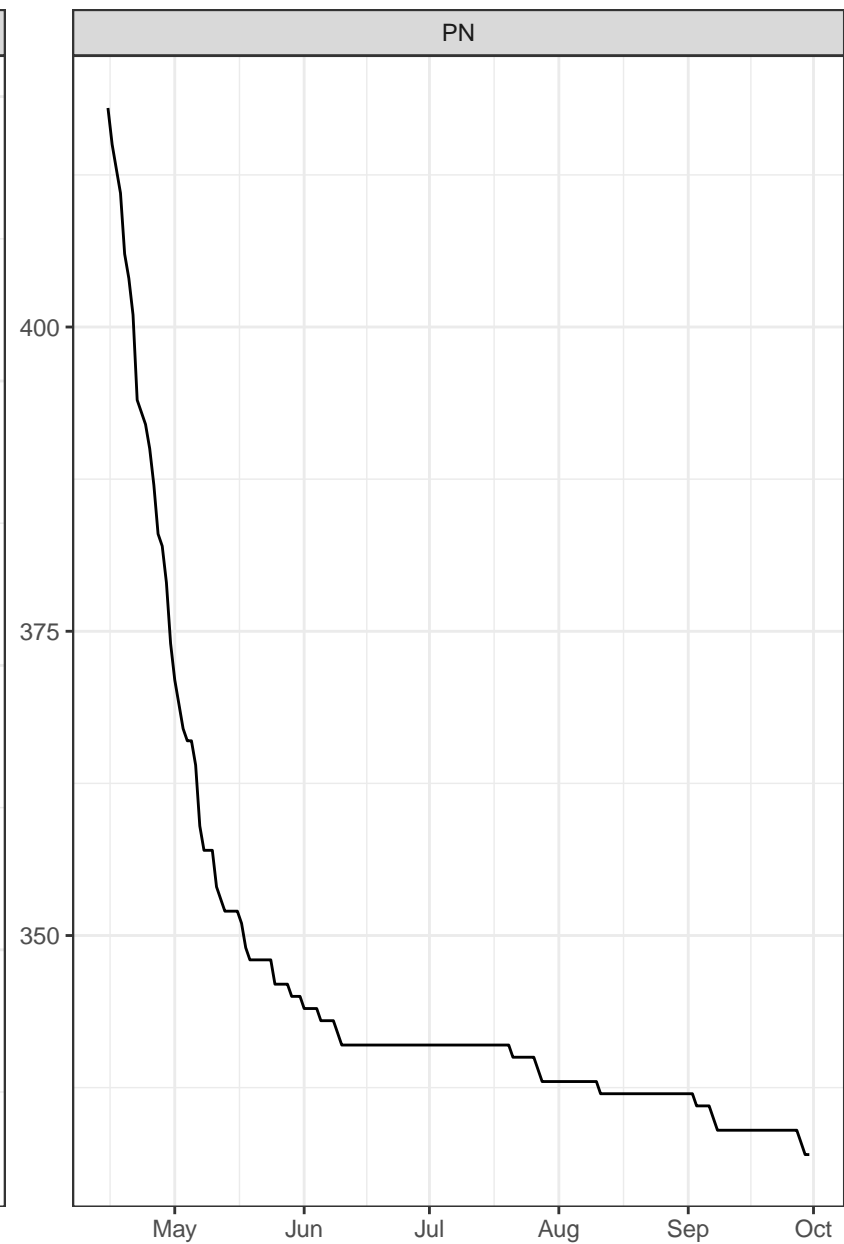
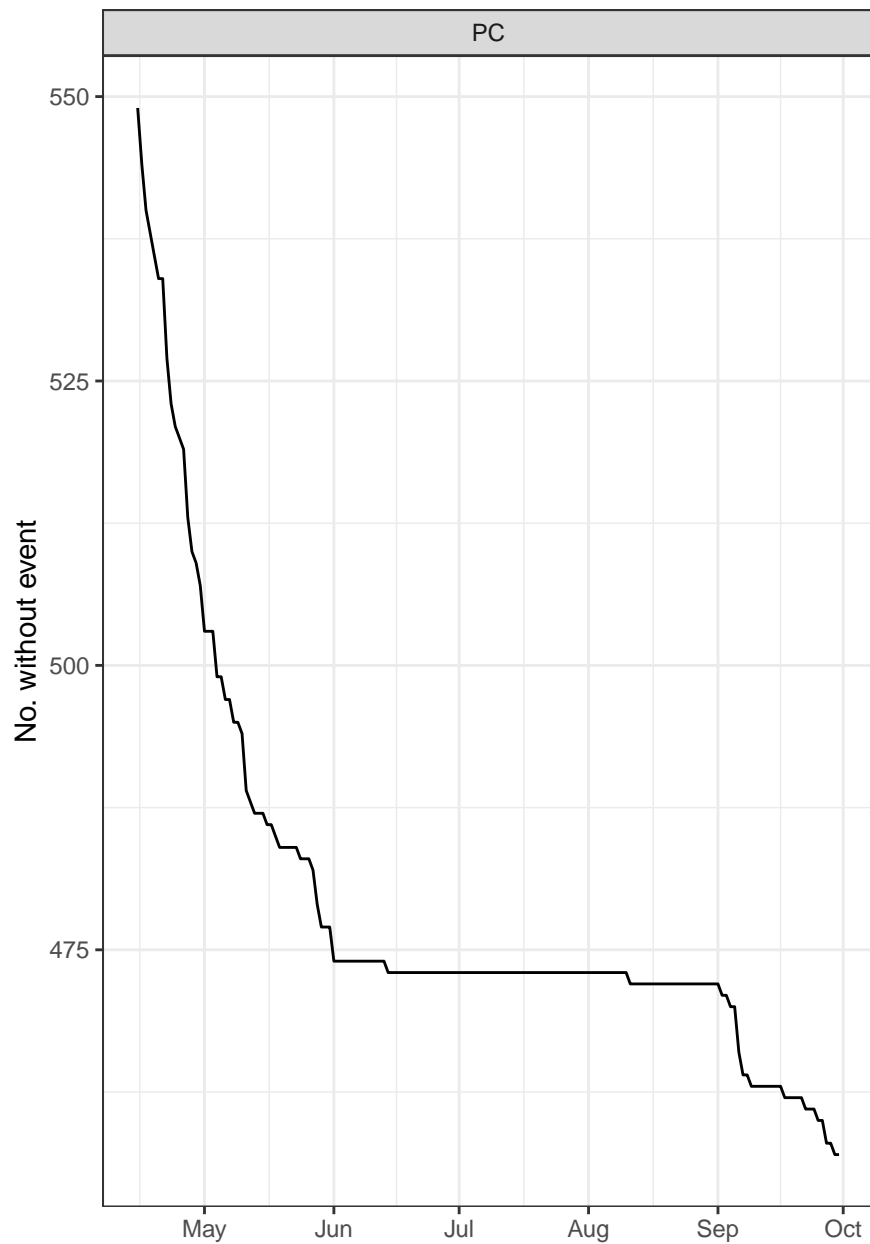


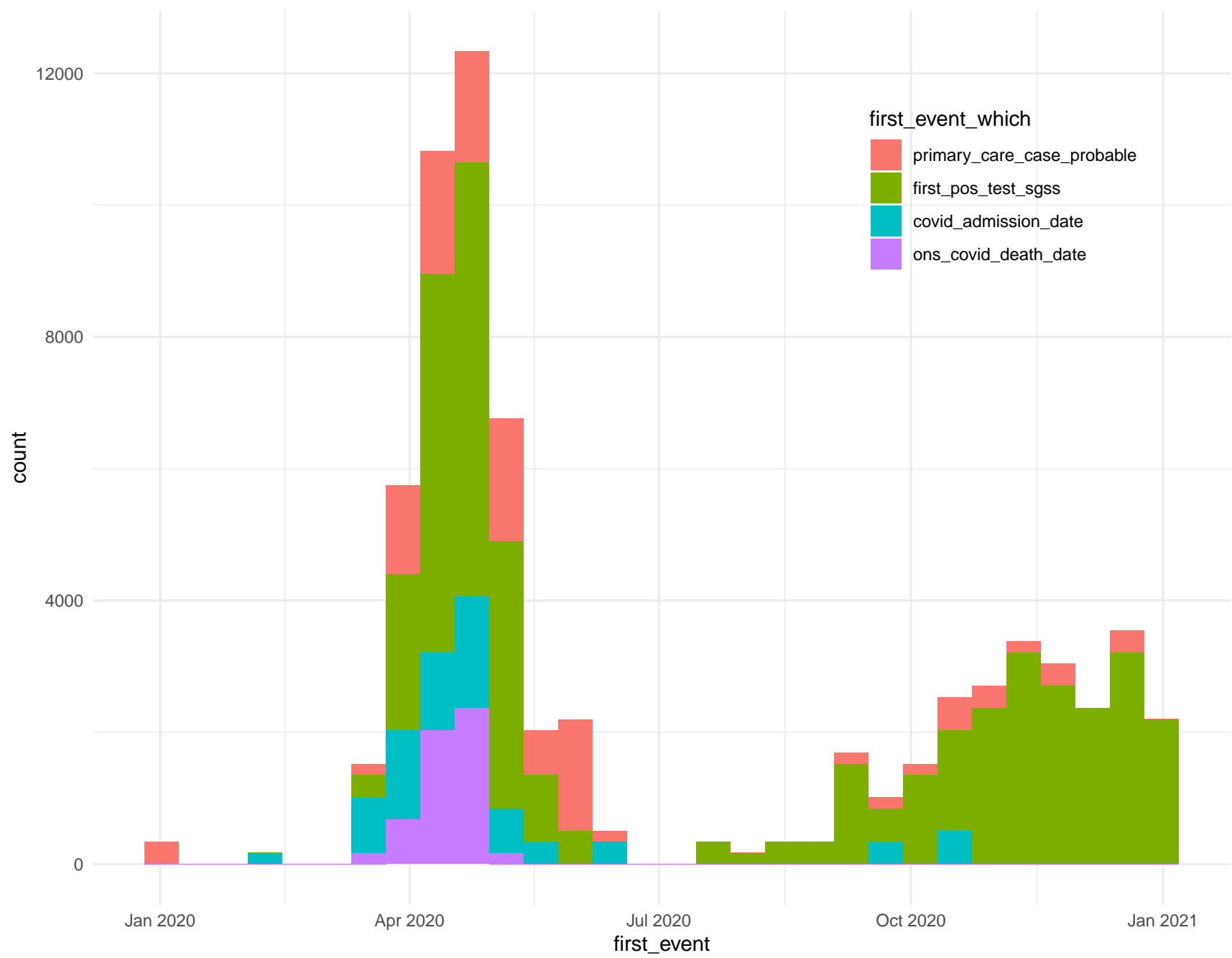
age

Survival of care homes from COVID-19 introduction

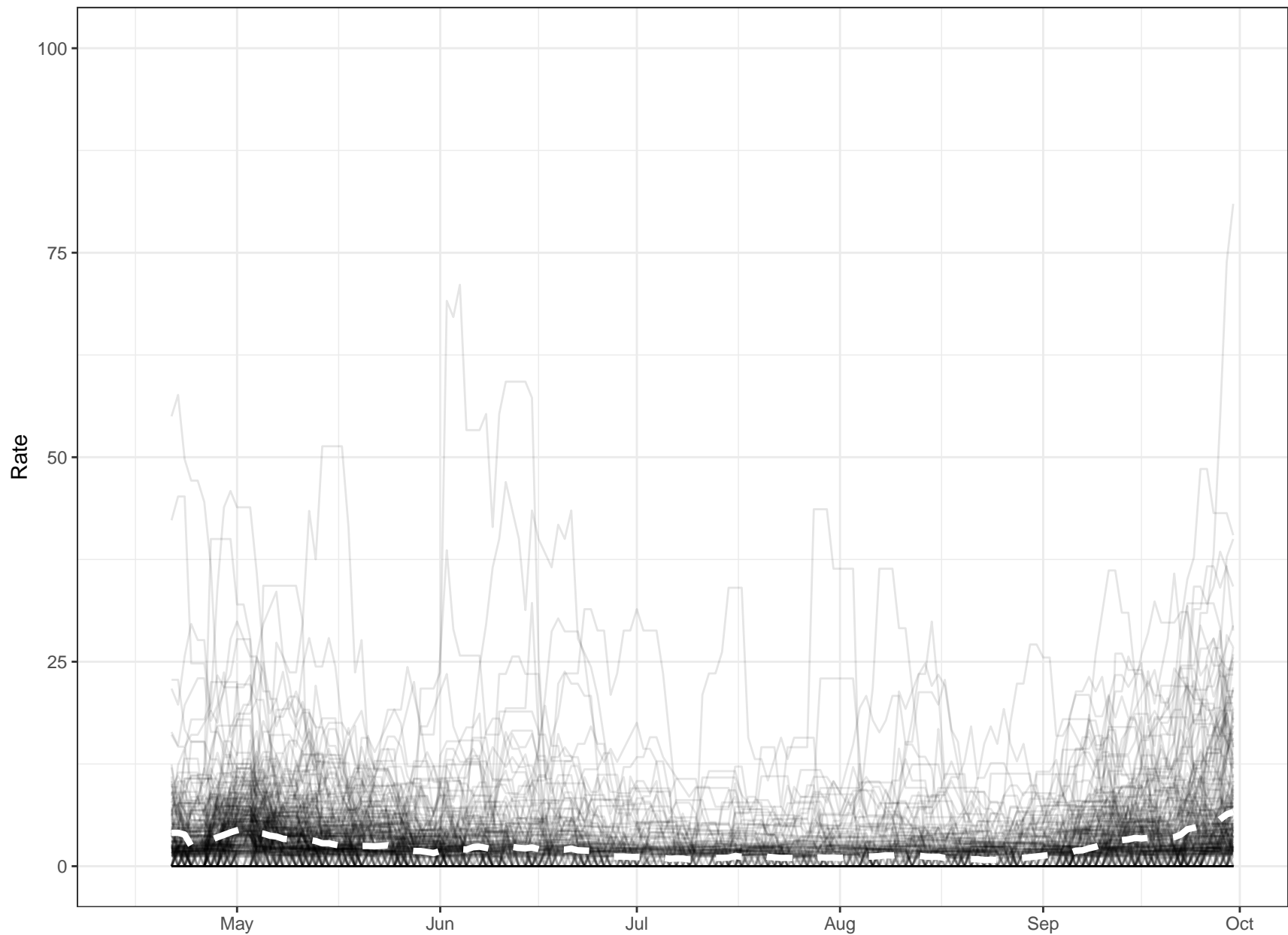


Survival of care homes from COVID-19 introduction – by type

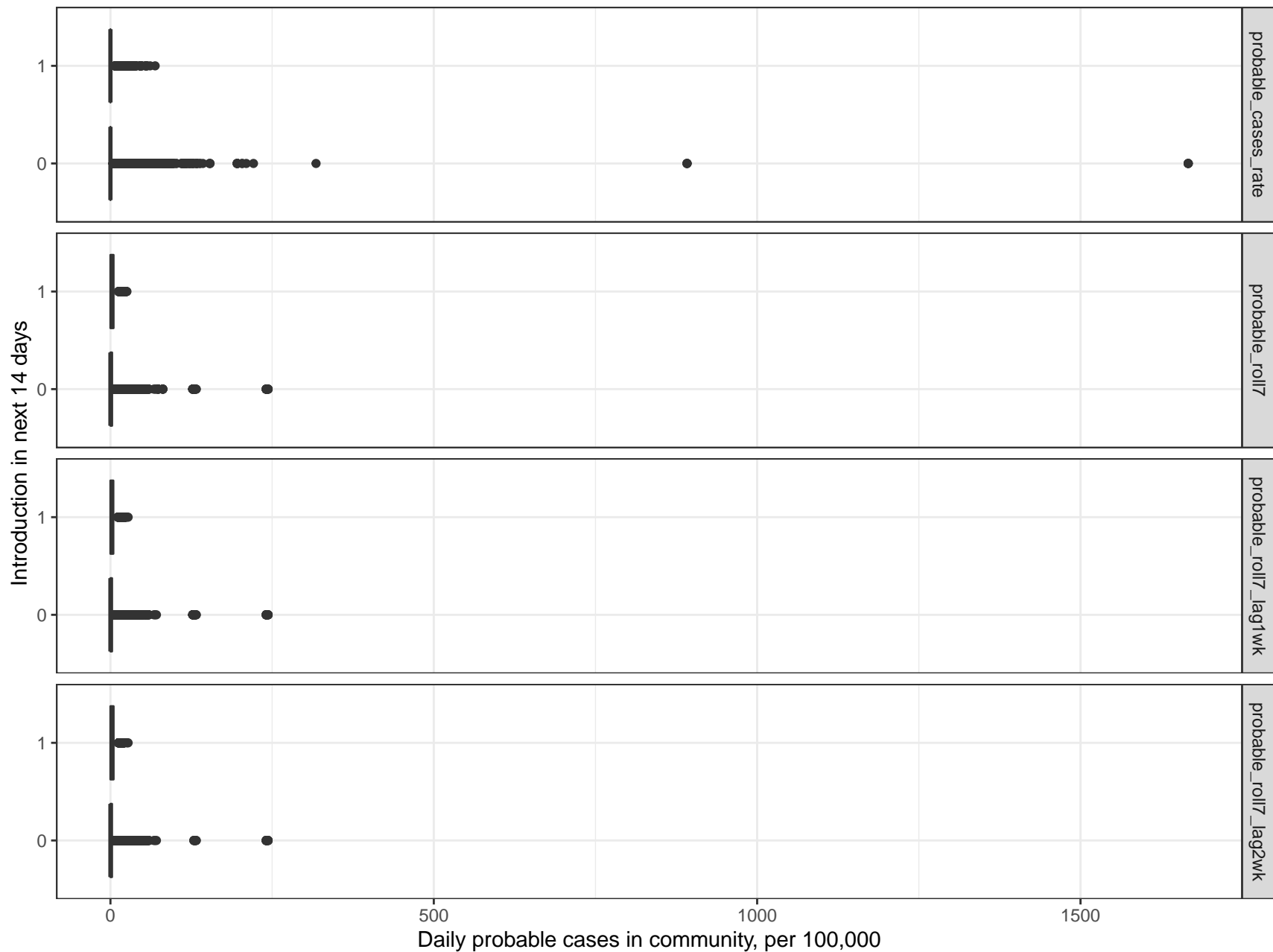




Probable cases per 100,000, by MSOA



Community incidence versus 14-day-ahead introduction



Daily probable cases identified through primary care

