





















Mapbox Studio Components	Zoom Levels	Form	Color	Type	Texture
<b>Administrative Boundaries</b> <ul style="list-style-type: none"> <li>• <i>admin-0-boundary</i></li> <li>• <i>admin-1-boundary</i></li> <li>• <i>admin-0-boundary-disputed</i></li> </ul>	International boundaries visible at all zoom levels, subnational only when zoomed in	Uneven, pencil-like lines			Fuzzy, rough 
<b>Buildings (including labels)</b> <ul style="list-style-type: none"> <li>• <i>block-number-label</i></li> <li>• <i>building-number-label</i></li> <li>• <i>building</i></li> <li>• <i>building-extrusion</i></li> <li>• <i>building-underground</i></li> </ul>	Only visible at high zoom levels	Fuzzy, black outline 	DBA165 		Fuzzy (ignore the lines) 
<b>Land &amp; Water</b> <ul style="list-style-type: none"> <li>• <i>land</i></li> <li>• <i>landcover</i></li> <li>• <i>national-parks</i></li> <li>• <i>landuse</i></li> </ul>	Visible at all zoom levels	Fuzzy, black outline 	83712C 		Fuzzy  Repeating faint flowers 
<b>Land &amp; Water</b> <ul style="list-style-type: none"> <li>• <i>water</i> (+ shadowing)</li> <li>• <i>waterway</i> (+ shadowing)</li> <li>• <i>land-structure</i> (structures on the coastlines; lines and polygons)</li> </ul>	Visible at all zoom levels		513985 		Fuzzy, repeating swirls 
<b>Natural Features (Labels)</b> <ul style="list-style-type: none"> <li>• <i>water-point-label</i></li> <li>• <i>water-line-label</i></li> <li>• <i>natural-point-label</i></li> <li>• <i>natural-line-label</i></li> <li>• <i>waterway-label</i></li> </ul>	Smaller features visible at higher zoom levels  Ocean labels: visible at all zoom levels  Other water labels: visible at higher zoom levels		Natural labels (2D260D)   Water labels (231543) 	<i>Palatino Linotype Italic</i>  Ocean labels: <i>Roethlisdy QT Double (Adobe Fonts)</i> Other water labels: <i>Palatino Linotype Italic</i>	
<b>Place Labels</b> <ul style="list-style-type: none"> <li>• <i>country-label</i></li> <li>• <i>state-label</i></li> <li>• <i>settlement-major-label</i></li> <li>• <i>settlement-minor-label</i></li> <li>• <i>settlement-subdivision-label</i></li> </ul>	Smaller features visible at higher zoom levels		D88442 	Country labels: <i>Roethlisdy QT Double (Adobe Fonts)</i>  Admin boundaries: <b>Palatino Linotype Bold</b>  Settlements: <i>Palatino Linotype</i>	

<b>Points of Interest</b> <ul style="list-style-type: none"> <li>• <i>poi-label</i> (text or icon; Maki is used by default)</li> </ul>	Visible at medium zoom levels	Point icons (coffee cup or running guy) 			
--	-------------------------------	--	--	--	--

Mapbox Studio Components	Zoom Levels	Form	Color	Type	Texture
<b>Road Network (including labels)</b> Complex hierarchy avail within the following categories: <ul style="list-style-type: none"> <li>• <i>road-labels</i></li> <li>• <i>bridge</i></li> <li>• <i>turning-feature</i> (e.g., one-way)</li> <li>• <i>road</i></li> <li>• <i>tunnel</i></li> </ul>	Smaller roads only visible at higher zoom levels	Lines, decreasing line weights as roads become less significant	723824 	Palatino Linotype	Fuzzy, rough 
<b>Satellite Imagery</b> <ul style="list-style-type: none"> <li>• <i>satellite</i> (can fade in a largest zoom level)</li> <li>• <i>background</i></li> </ul>					
<b>Terrain</b> <ul style="list-style-type: none"> <li>• <i>hillshade</i></li> <li>• <i>cliffs</i></li> <li>• <i>contours</i></li> </ul>	Visible at medium zoom levels		726122 		Fuzzy, increasing fuzziness as contours/elevation differences increase
<b>Transit (including labels)</b> <ul style="list-style-type: none"> <li>• <i>aerialway</i></li> <li>• <i>bridge-raile-tracks</i></li> <li>• <i>bridge-rail</i></li> <li>• <i>road-rail-tracks</i></li> <li>• <i>road-rail</i></li> <li>• <i>ferry-auto</i></li> <li>• <i>ferry</i></li> <li>• <i>aeroway-line</i></li> <li>• <i>aeroway-polygon</i></li> </ul>	Only visible at high zoom levels				Multi-colored zigzag lines 
<b>Walking, Cycling (including labels)</b> <ul style="list-style-type: none"> <li>• <i>bridge-pedestrian</i> (+ many related categories)</li> <li>• <i>golf-hole-line</i></li> </ul>					

<ul style="list-style-type: none"><li>• <i>road-pedestrian</i> (+ many related categories)</li><li>• <i>tunnel-pedestrian</i> (+ many related categories)</li></ul>					
<b>Custom Datasets</b> Mapbox Studio supports csv, geojson, kml, gpx, shapefile, and geotiff formats. All custom datasets must first be reprojected into Web Mercator (EPSG:3857)					
<b>Background Layer</b>					