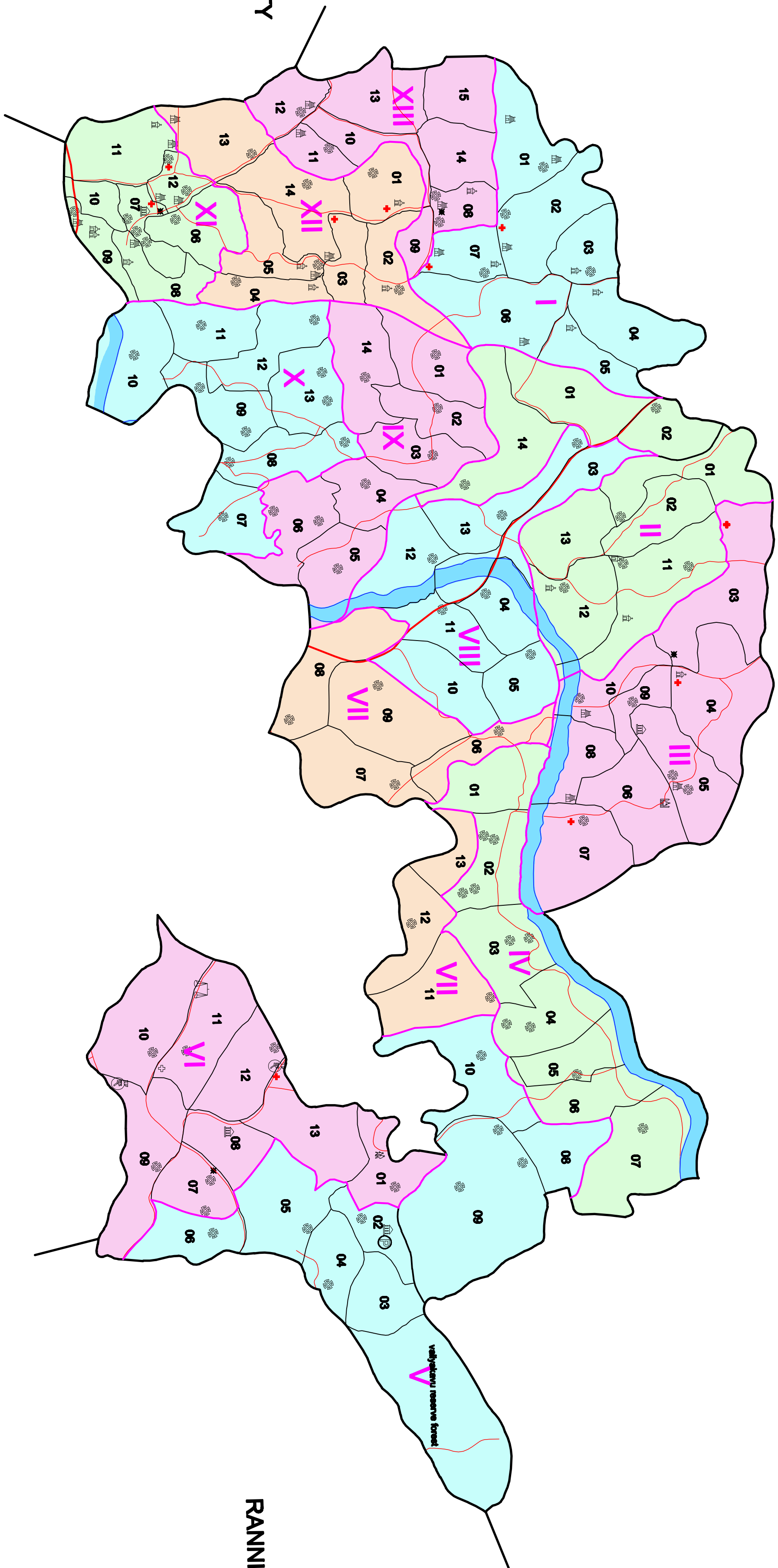





































**DISTRICT : PATHANAMTHITTA**  
**BLOCK PANCHAYATH : MALLAPPALLY**

**Scale 1 Cm = 500 Metres  
(FOR ELECTION PURPOSE ONLY)**










**KOTTAYAM DISTRICT**



**THIRUVALLA MUNICIPALITY**

| LEGEND                |   |                       |   |
|-----------------------|---|-----------------------|---|
| Educational Institute |  | State Headquarters    |  |
| Temple                |  | District Headquarters |  |
| Church                |  | Taluk Headquarters    |  |
| Mosque                |  | Panchayath Office     |  |
| KSRTC                 |  | Village Office        |  |
| Railway               |  | Municipality          |  |
| Government Office     |  | Corporation           |  |
| Street Lamp           |  | Bank                  |  |
| Light House           |  | Market                |  |
| Well                  |  | Petrol Pump           |  |
| Fort                  |  | Samskarika Nilayam    |  |
| Boat Jetty            |  | Police Station        |  |
| Factory               |  | Post office           |  |
| Anganwadi             |  | Stadium               |  |
| Polling Station       |  | Ashraya               |  |
| Veterinary Hospital   |  | Library               |  |
| Health Center         |  | Tank                  |  |
| Pond                  |  |                       |   |

## LEGEND

|                       |   |
|-----------------------|---|
| Block Boundary        |  |
| Panchayath Boundary   |  |
| Ward Boundary         |  |
| National Highway      |  |
| State Highway         |  |
| Other Roads           |  |
| Railway Line          |  |
| River and Stream      |  |
| Block Panchayath Ward |  |

|              |    |                        |  |
|--------------|----|------------------------|--|
| ANIKAD       | 1  | Nalloorpaddav          |  |
|              | 2  | Valliyakulam           |  |
|              | 3  | Anikkad                |  |
|              | 4  | Nooroomavu             |  |
|              | 5  | Punnaveil              |  |
|              | 6  | Kunnamveil             |  |
|              | 7  | Vaypooru               |  |
|              | 8  | Nalloorpaddav          |  |
|              | 9  | Pulikkamala            |  |
|              | 10 | Pullukuthi             |  |
|              | 11 | Pozvappara             |  |
|              | 12 | Parthickad             |  |
|              | 13 | Marikol                |  |
|              |    |                        |  |
| KAVYOOR      | 1  | Ikuzhi                 |  |
|              | 2  | Mundiyappalli          |  |
|              | 3  | Punilam                |  |
|              | 4  | Nathippara             |  |
|              | 5  | Kottu                  |  |
|              | 6  | Marthimala             |  |
|              | 7  | Kavyoor                |  |
|              | 8  | Nal Bhagam             |  |
|              | 9  | Thottabhagam           |  |
|              | 10 | Maalakkethira          |  |
|              | 11 | Padijatumsisseri       |  |
|              | 12 | Polathira              |  |
|              | 13 | Makarthikavala         |  |
|              | 14 | Elavinal               |  |
|              |    |                        |  |
| KOTTANAD     | 1  | Athyal                 |  |
|              | 2  | Peunpetti              |  |
|              | 3  | Chittuman              |  |
|              | 4  | Kariyampalav           |  |
|              | 5  | Kandampereoor          |  |
|              | 6  | Kanampala              |  |
|              | 7  | Vundavanam             |  |
|              | 8  | Madathumthai           |  |
|              | 9  | Theevadikkal           |  |
|              | 10 | Vellayil               |  |
|              | 11 | Chandolin              |  |
|              | 12 | Chalappalli            |  |
|              | 13 | Pullolil               |  |
|              |    |                        |  |
| KALLOOPPARA  | 1  | Chengaroor             |  |
|              | 2  | Kanjirathinkal         |  |
|              | 3  | Madukkol               |  |
|              | 4  | Thundiyankulam         |  |
|              | 5  | Thuruthikkad           |  |
|              | 6  | Kumbhamala             |  |
|              | 7  | Kombathubhagam         |  |
|              | 8  | Madathumthibhagam Vade |  |
|              | 9  | Cherumutha             |  |
|              | 10 | Kallur                 |  |
|              | 11 | Chakkombhigam          |  |
|              | 12 | Kadamankulam           |  |
|              | 13 | Sasanthkal             |  |
|              | 14 | Puthusseri             |  |
|              |    |                        |  |
| KOTTANGAL    | 1  | Melevadaman            |  |
|              | 2  | Sasthamkoyikkal        |  |
|              | 3  | Vaypooru               |  |
|              | 4  | Kulathurmoozhi         |  |
|              | 5  | Malampara              |  |
|              | 6  | Kottangal Padijatu     |  |
|              | 7  | Kottangal Kithaku      |  |
|              | 8  | Chunnapara Vadekku     |  |
|              | 9  | Chunnapara Thekku      |  |
|              | 10 | Keralapuram            |  |
|              | 11 | Kumbiluvell            |  |
|              | 12 | Ootrukulam             |  |
|              | 13 | Peunpara               |  |
|              |    |                        |  |
| KUNNAMTHANAM | 1  | Vayikkad               |  |
|              | 2  | Vaitorumnu             |  |
|              | 3  | Prakkathakadi          |  |
|              | 4  | Karakad                |  |
|              | 5  | Mukkur                 |  |
|              | 6  | Pujithanam             |  |
|              | 7  | Nadakkal               |  |
|              | 8  | Kunnamthanam           |  |
|              | 9  | Madakkaman             |  |
|              | 10 | Prakkuzhi              |  |
|              | 11 | Kottu                  |  |
|              | 12 | Anjilithanam           |  |
|              | 13 | Malaman                |  |
|              | 14 | Thottappadi            |  |
|              | 15 | Marthanam              |  |
|              |    |                        |  |
| MALAPPALLY   | 1  | Marakuzhi              |  |
|              | 2  | Marathanam             |  |
|              | 3  | Malappally Town        |  |
|              | 4  | Marathuman             |  |
|              | 5  | Murai                  |  |
|              | 6  | Prakkalathanam         |  |
|              | 7  | Marakhalai             |  |
|              | 8  | Keezhavaiyoor South    |  |
|              | 9  | Kizhakekkara           |  |
|              | 10 | Keezhavaiyoor East     |  |
|              | 11 | Punnamattom            |  |
|              | 12 | Parayam                |  |
|              | 13 | Malappally West        |  |
|              | 14 | Nellimoodu             |  |

|       |      |              |
|-------|------|--------------|
| BLOCK | 1    | Mukkoor      |
|       | II   | Anicadu      |
|       | III  | Punnaveli    |
|       | IV   | Kottangal    |
|       | V    | Kottanad     |
|       | VI   | Chalappally  |
|       | VII  | Keezhvaipur  |
|       | VIII | Mallappally  |
|       | IX   | Madukkoli    |
|       | X    | Kallooppara  |
|       | XI   | Kavyoor      |
|       | XII  | Kottoor      |
|       | XIII | Kunnamthanam |