

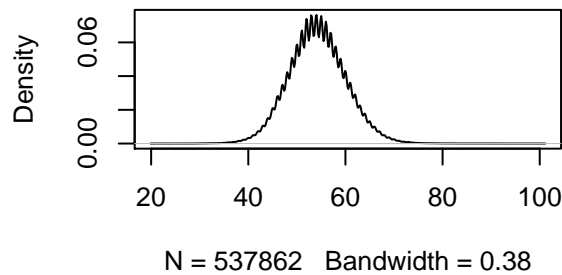
# Multi-Temporal Analytics

*Ibex Aegis LLC*

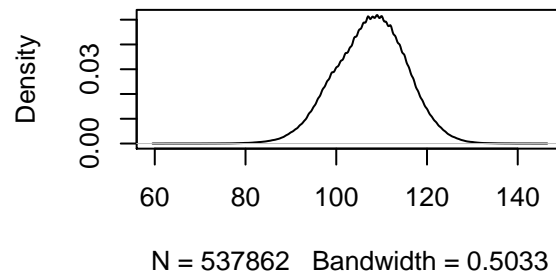
*June 2017*

```
## Loading required package: sp
## Loading required package: rgdal
## rgdal: version: 1.2-7, (SVN revision 660)
##   Geospatial Data Abstraction Library extensions to R successfully loaded
##   Loaded GDAL runtime: GDAL 2.1.3, released 2017/20/01
##   Path to GDAL shared files: /usr/share/gdal/2.1
##   Loaded PROJ.4 runtime: Rel. 4.9.2, 08 September 2015, [PJ_VERSION: 492]
##   Path to PROJ.4 shared files: (autodetected)
##   Linking to sp version: 1.2-4
## Loading required package: raster
## Loading required package: ggplot2
```

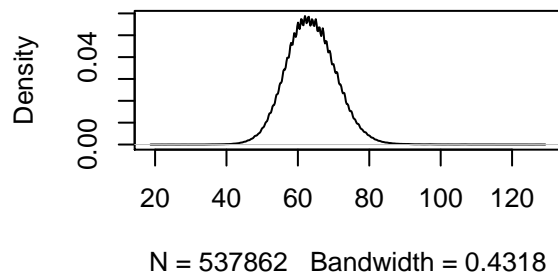
**Blue**



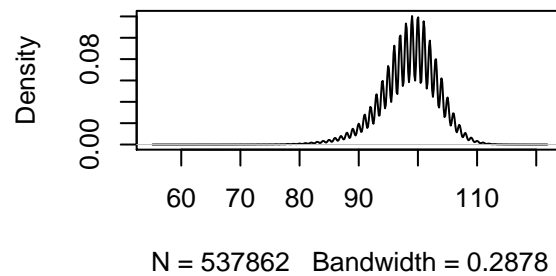
**Green**



**Red**



**Near.Infrared**



## RGB Raster Chip


5.16644  
5.16640  
5.16635  
5.16625



-106.6679

## CIR Raster Chip

5.16644  
5.16640  
5.16635  
5.16625



-106.6679

