

2020



deforestation\_text

Encroachment risk is low

2021



Deforestation risk is low

Encroachment risk is low

2022



Deforestation risk is low

Encroachment risk is low

2023



Deforestation risk is low




Encroachment risk is low

Area Information

|   |  |
|---|--|
| Total Area<br>total_area_val            | Inters. - Potec.<br>Areas<br>potec_val |
| Inters. - Deforested<br>Area<br>def_val | Eligible Area<br>eligible_area_val     |

Legend

Risk Level

-  No Risk Area
-  Medium Risk Area
-  High Risk Area



"Go" : Protected Area where certain regulated economic and agricultural activities are allowed under specific conditions (specified in the applicable law)



"No Go" : strictly protected high conservation area. Agricultural production is not allowed under applicable law.

Deforested Areas



Areas with tree cover loss

Data Source

Images: Google Earth

Land use identification: Sentinel Hub and satellite data

Land use classification: Hansen,M.C.,etal.2013.High-Resolution Global Maps of 21st-Century Forest Cover Change.

Protected Area: IUCN and UNEP-WCMC(2023),The World Database on Protected Areas(WDPA),Cambridge,UK:UNEP-WCMC.[www.protectedplanet.net](http://www.protectedplanet.net).

Technical Data



Powered "CarbonEngen" by Engenuity Ai