

**Directions to Maseru Golf Club**

Lesotho

404 km – about 5 hours 35 mins

Our address is: Flat 102, Lesotho Bank Flats, Griffith Hill, Maseru.

LESOTHO IMMIGRATION

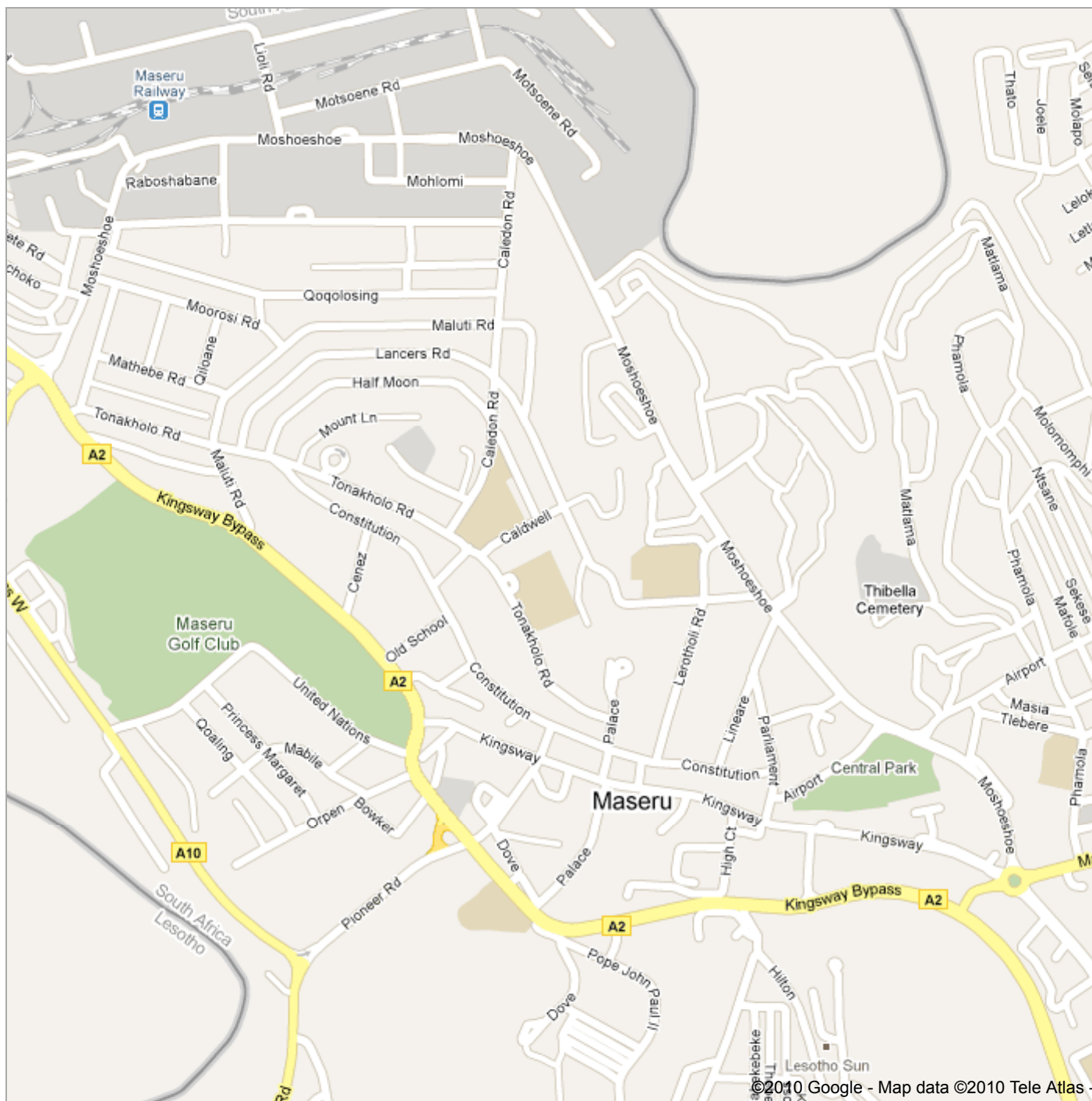
Cross the bridge and pass Lesotho customs.


Before the barriers for the bridge toll (R 20.00) park up on the right and go into a building to fill in forms and get a stamp.


(Not everyone will be stopping there but you must.)


Getting to ours is a 10 minute drive. Directions:

- Drive up from the border on the main road for about 3 km.
- Go straight at two sets of traffic lights, the second is near the RSA embassy.
- Then take the second turning left heading into the centre of town, signposted "Kingsway". You will find the Basotho Hat building on your right.
- Head down the main street, straight at the first traffic lights, past the post office on the left and then the Maseru Book Centre on the right.
- At the second traffic lights (with the Nedbank on your right) turn right. If you have gone past the library or the FNB bank you have gone too far.
- Once you have turned right our flats are through the second gate on the left, after about 20 metres. The first set of gates is at the back of the library/state archives. If you head up the road too far you will come up to a gate at the PM's office and they may not let you through!!



 the royal country inn
61 Victoria St, Dundee 3000, South Africa

1. Head **southwest** on **Victoria St/R68** go 65 m
total 65 m
2. At the roundabout, take the **3rd** exit onto **Karel Landman St/R68** go 1.9 km
total 1.9 km
About 2 mins
-  3. Turn **left** at **P614** go 2.6 km
total 4.6 km
About 3 mins
-  4. Turn **left** at **Main** go 4.8 km
total 9.4 km
About 6 mins
5. Continue onto **R602** go 35.6 km
total 45.0 km
About 29 mins
-  6. Turn **left** at **N11** go 23.8 km
total 68.8 km
About 19 mins
-  7. Turn **right** at **King/P31** go 3.3 km
total 72.1 km
Continue to follow P31
About 5 mins
8. Continue onto **Harrismith/R103** go 25.5 km
total 97.5 km
Continue to follow R103
About 21 mins
-  9. **R103** turns slightly **left** and becomes **N3** go 51.9 km
total 149 km
About 34 mins
-  10. Take the exit toward **N5** go 500 m
total 150 km
-  11. Turn **right** at **N5** go 98 m
total 150 km
About 1 min
-  12. Turn **left** to stay on **N5** go 4.7 km
total 155 km
About 4 mins
-  13. Turn **left** at **R712** go 86.4 km
total 241 km
About 1 hour 10 mins
-  14. Turn **left** at **R711** go 35.0 km
total 276 km
About 29 mins
-  15. Slight **left** at **R26** go 115 km
total 391 km
About 1 hour 38 mins
-  16. Turn **left** at **N8** go 11.6 km
total 402 km
About 9 mins
-  17. Slight **left** go 1.0 km
total 403 km
About 2 mins
-  18. Turn **right** go 300 m
total 404 km
About 1 min

 Maseru Golf Club
Lesotho

These directions are for planning purposes only. You may find that construction projects, traffic, weather, or other events may cause conditions to differ from the map results, and you should plan your route accordingly. You must obey all signs or notices regarding your route.

Map data ©2010 AfriGIS (Pty) Ltd, Tele Atlas, Tracks4Africa