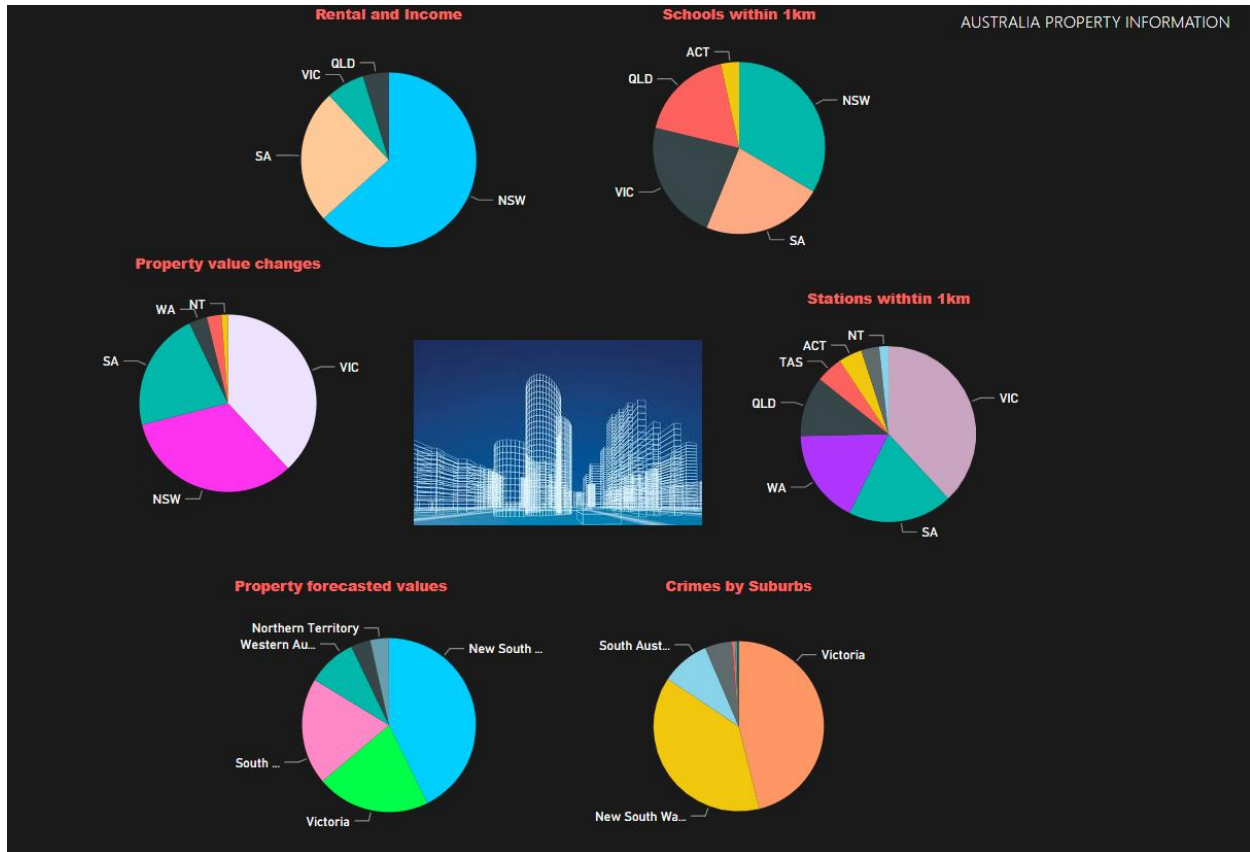


SCREENSHOTS

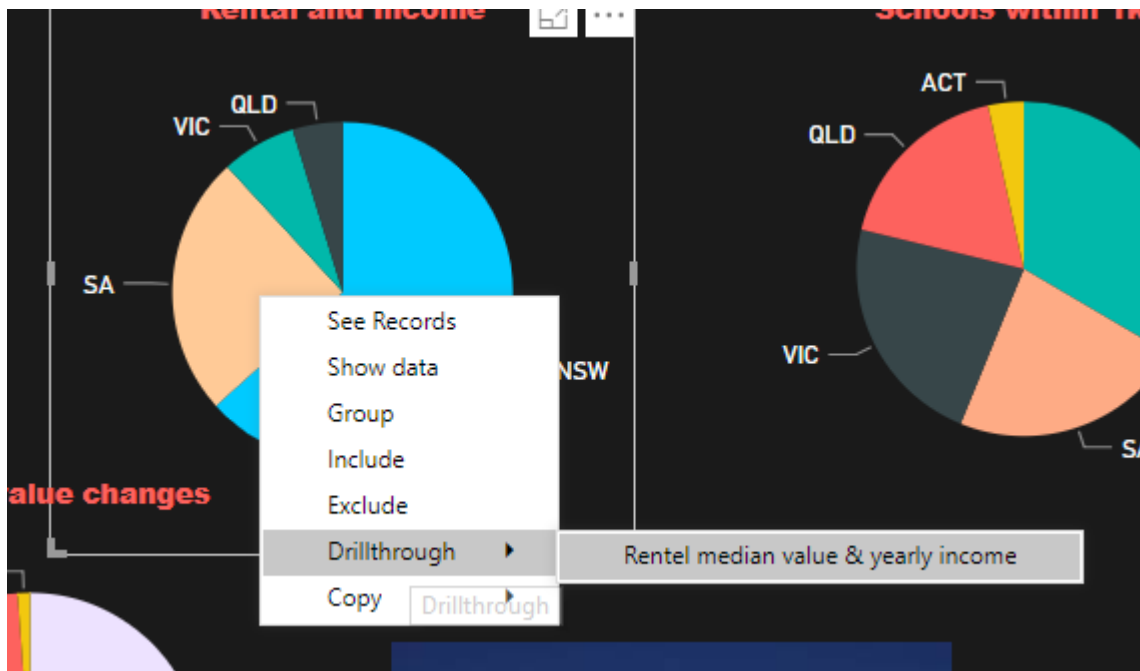
AdvancedTasks: Power BI - Designed DATA WAREHOUSE

Peter Nguyen – Sept 16th intern

Master page



Task 25 – Rental and Income



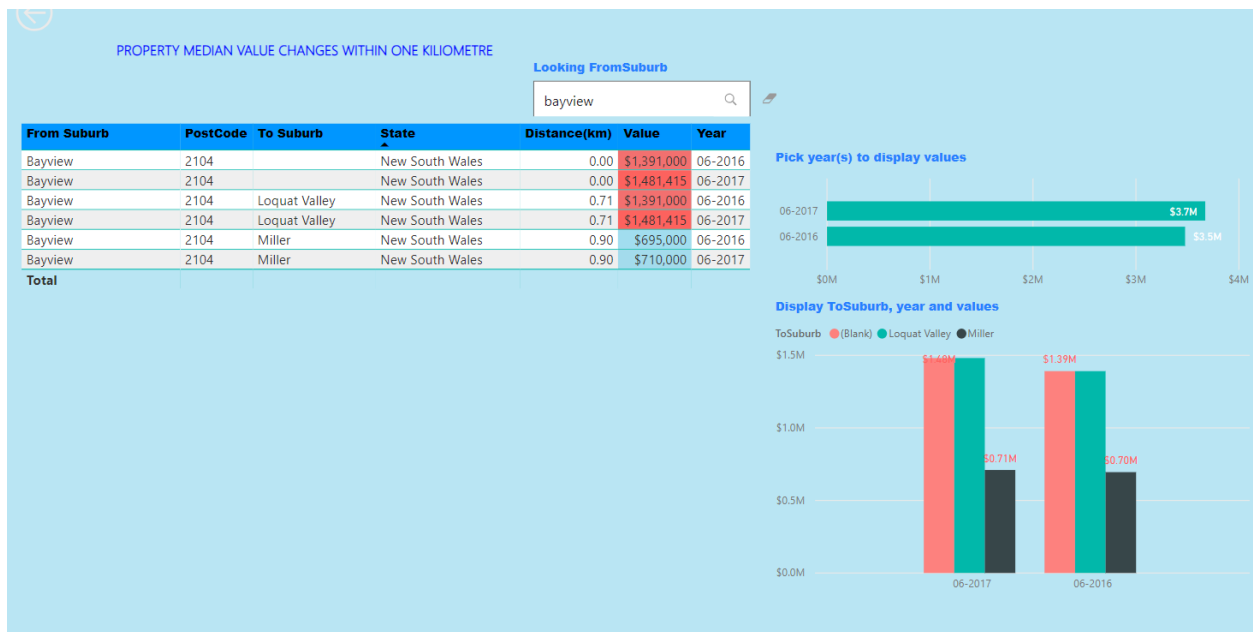
Right click on a State to show its suburbs

And type a suburb in the search box to show data of suburbs within 1km radius

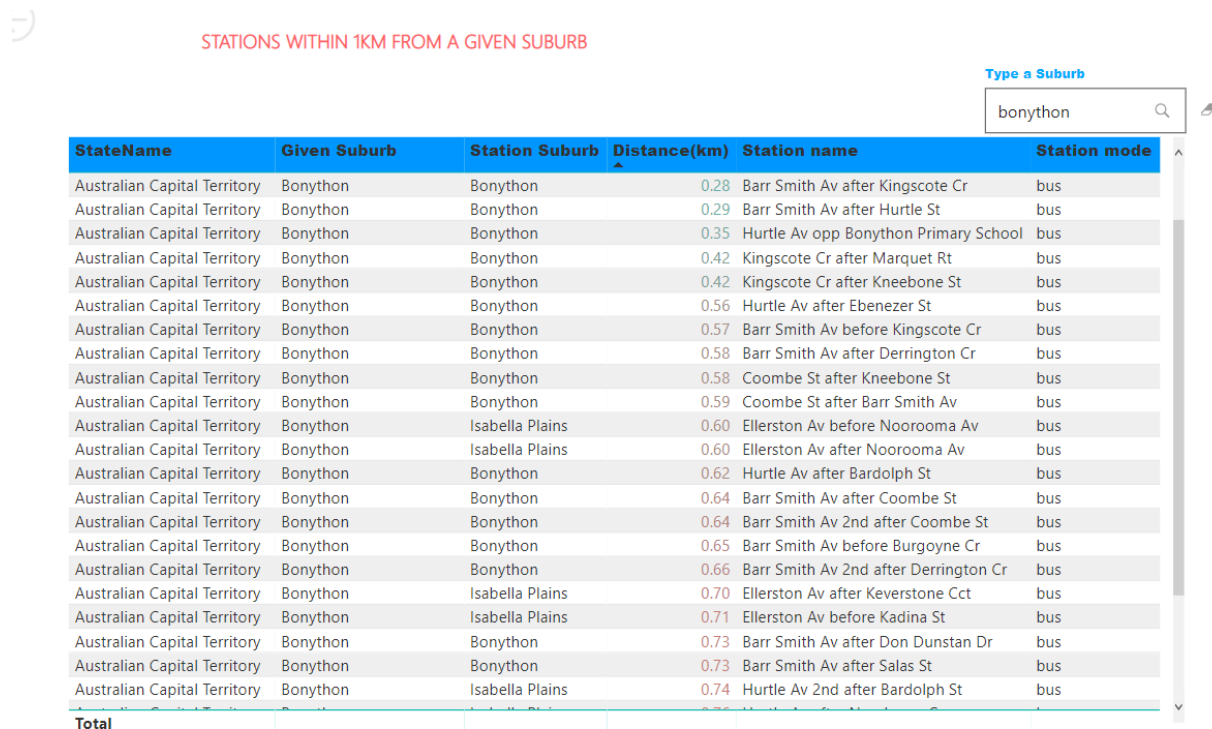


Task 25 – Property value changes

Similarly, type a suburb in the search box to show data property median value changes within 1km radius



Task 26 – Display public transports within 1km radius



Task 27 – Display schools within 1km radius



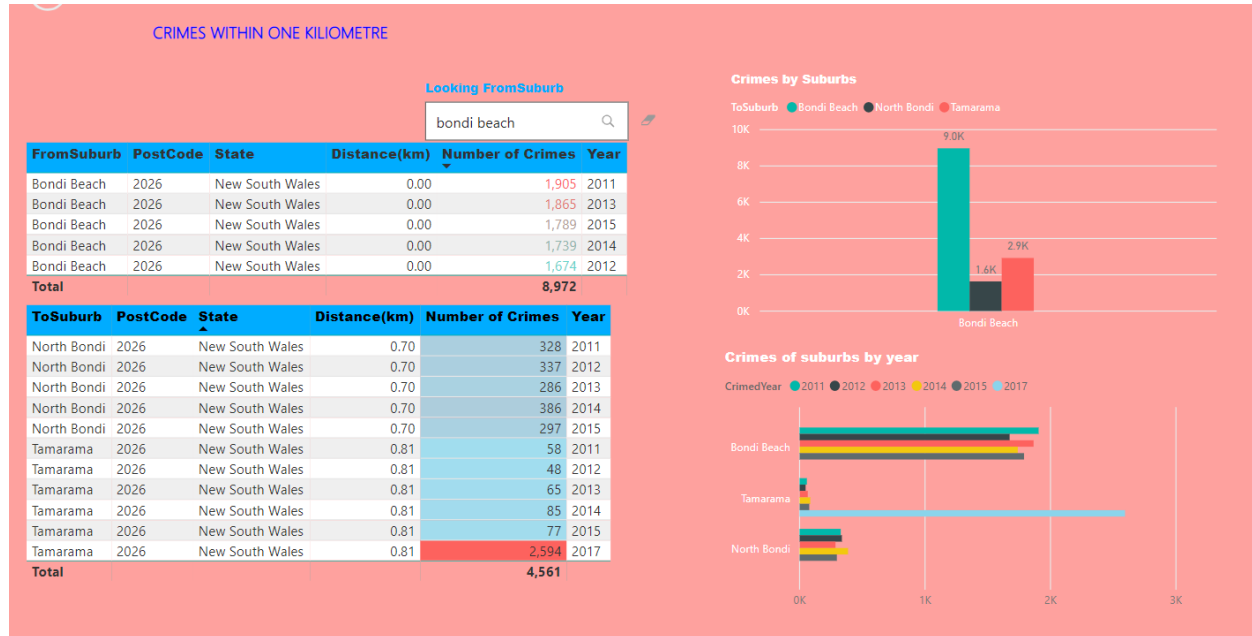
SCHOOLS WITHIN 1KM FROM A GIVEN SUBURB

Type a Suburb



State	Given Suburb	School Suburb	Distance(km)	School name	Address
Victoria	Melbourne University	Carlton	0.97	Carlton Gardens Primary School	215 Rathdowne Street
Victoria	Melbourne University	Carlton	0.80	Carlton Primary School	Cnr Palmerston & Drummond Sts
Victoria	Melbourne University	North Melbourne	0.97	North Melbourne Primary School	210 Errol Street
Victoria	Melbourne University	Parkville	0.94	Royal Childrens Hospital Education Institute	Suite 1.4, Level 1
Victoria	Melbourne University	Parkville	0.51	University High School	77 Story Street

Task 28 - Crimes



Task 29 – property value forecast



PROPERTY VALUE FORECAST FOR 1, 5 AND 10 YEARS

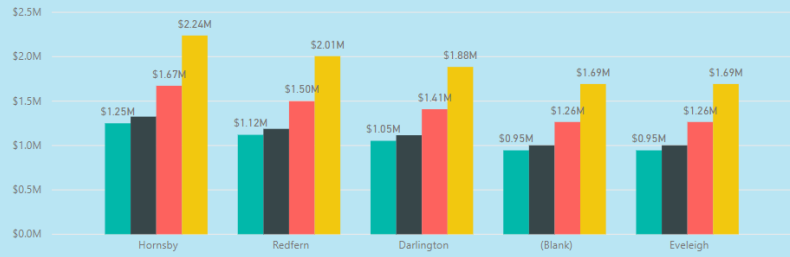
Looking for Suburb



Suburb	ToSuburb	Distance(km)	StateName
Alexandria			New South Wales
Alexandria	Darlington	0.80	New South Wales
Alexandria	Eveleigh	0.89	New South Wales
Alexandria	Hornsby	0.90	New South Wales
Alexandria	Redfern	0.94	New South Wales

Current value, Forecasted 1 year value, Forecasted 5 year value and Forecasted 10 years value by ToSuburb

● Current value ● Forecasted 1 year value ● Forecasted 5 year value ● Forecasted 10 years value



Current value, Forecasted 1 year value, Forecasted 5 year value and Forecasted 10 years value by ToSuburb

● Current value ● Forecasted 1 year value ● Forecasted 5 year value ● Forecasted 10 years value

