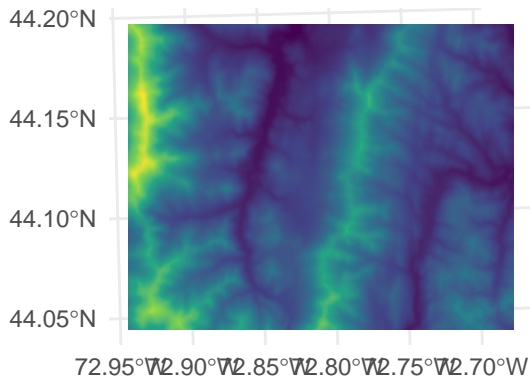



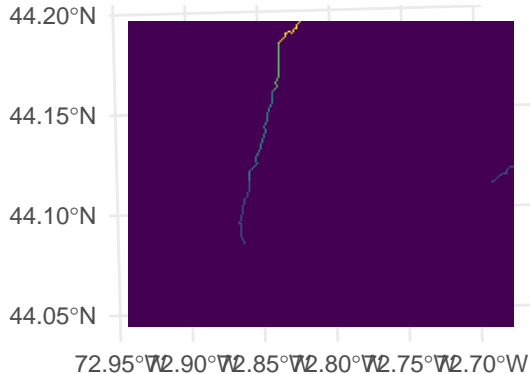
a) Corrected DEM



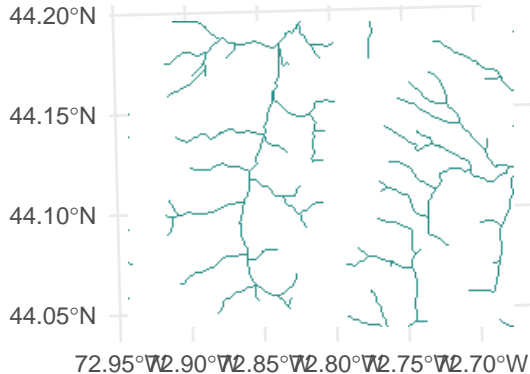
b) D8 Pointer



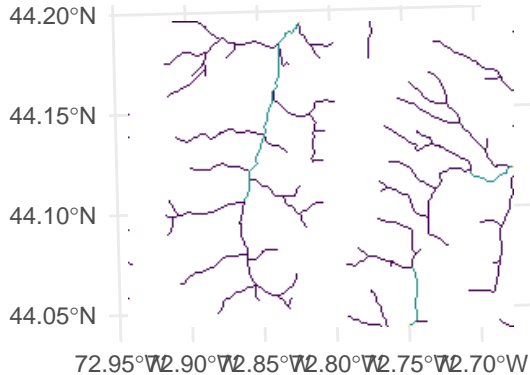
c) Flow Accumulation



d) Identified Streams



d) Strahler Order



d) Watershed

