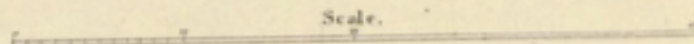


DEPARTMENT OF THE INTERIOR
U. S. GEOLOGICAL AND GEOGRAPHICAL SURVEY OF THE TERRITORIES
F. V. HAYDEN, U. S. GEOLOGIST IN CHARGE.

TRIANGULATION MAP OF COLORADO

By J. T. Gardner and A. D. Wilson.

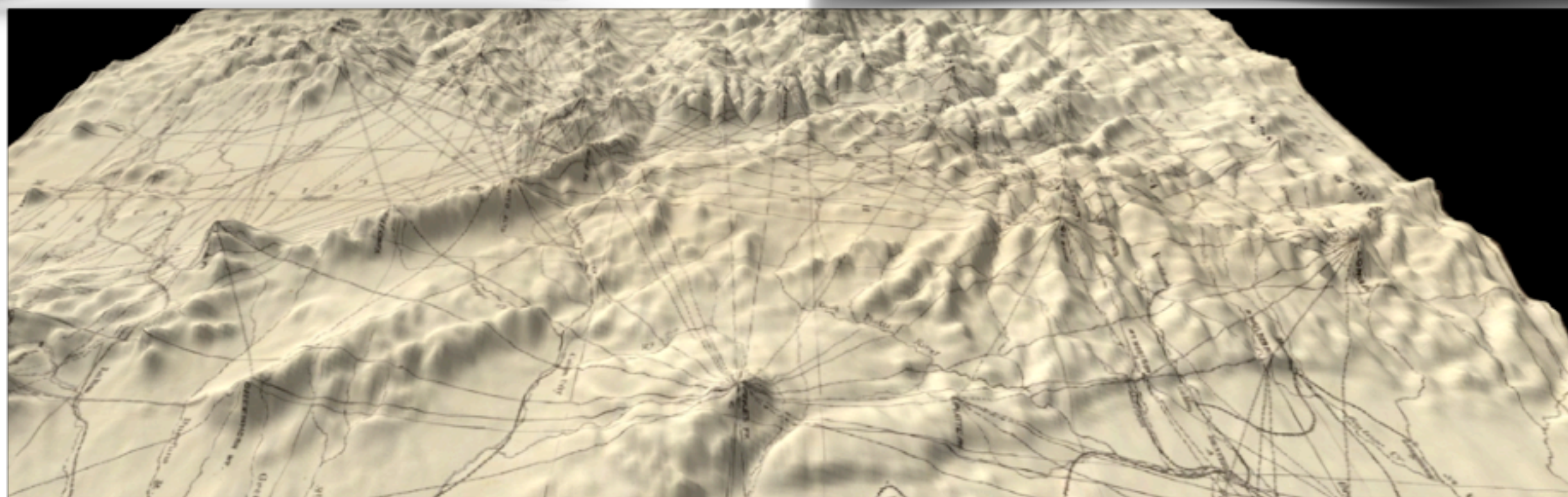




EXPLANATION.

- Observed lines between Primary Stations
- Unobserved angles
- Observed secondary lines
- A. Astronomical Station
- Z. Azimuth Station

Check it out:

<http://bit.do/hayden-colorado>



Check it out:

<http://bit.do/hayden-colorado>

