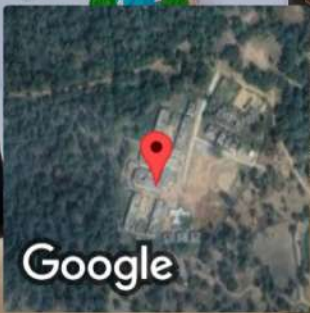




GPS Map Camera



Kondagaon, Chhattisgarh, India

Cjc2+whj, Chhattisgarh 494010, India, Kondagaon,

Chhattisgarh 494010, India

Lat 19.422627° Long 81.601181°

22/04/2025 05:01 PM GMT +05:30



GPS Map Camera



Kondagaon, Chhattisgarh, India

Cjc2+whj, Chhattisgarh 494010, India, Kondagaon,
Chhattisgarh 494010, India

Lat 19.421985° Long 81.602215°

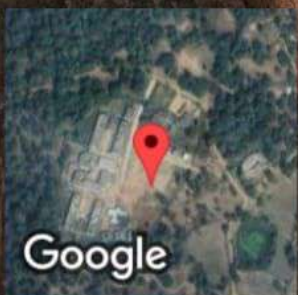
30/04/2025 05:17 PM GMT +05:30



MOREBER BSGM

NO LOITERING
DISPRATY

GPS Map Camera




Kondagaon, Chhattisgarh, India

Cjf2+8w9, Chhattisgarh 494010, India, Kondagaon,
Chhattisgarh 494010, India

Lat 19.422732° Long 81.602082°

30/04/2025 05:22 PM GMT +05:30

Google



GPS Map Camera

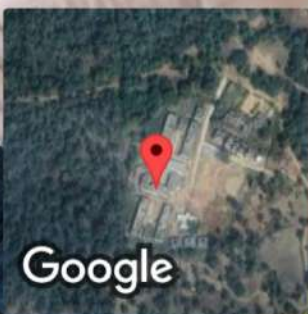
Kondagaon, Chhattisgarh, India

Cjc2+whj, Chhattisgarh 494010, India, Kondagaon,

Chhattisgarh 494010, India

Lat 19.422652° Long 81.60106°

22/04/2025 04:29 PM GMT +05:30



Google



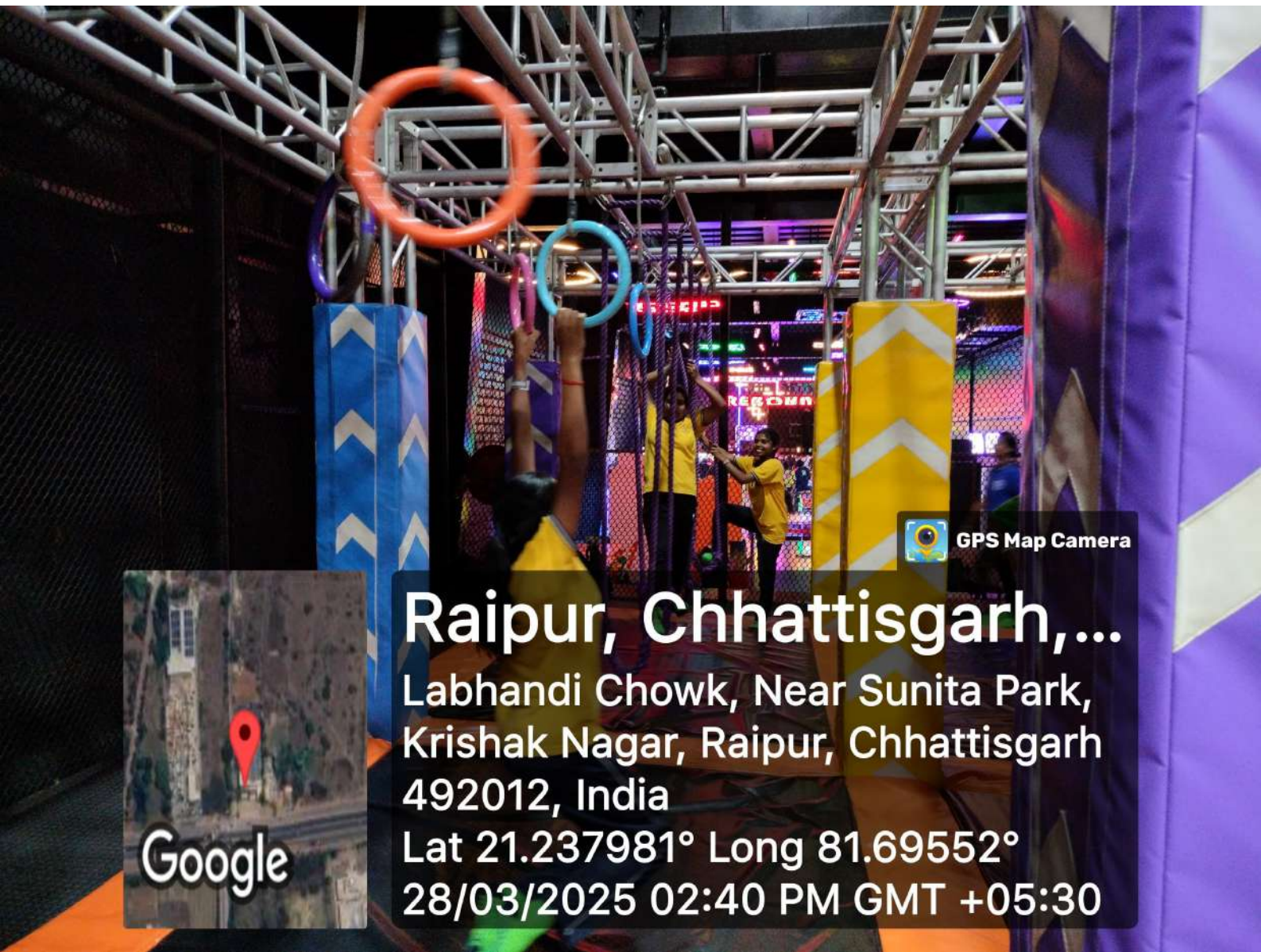













GPS Map Camera

Raipur, Chhattisgarh,...

Labhandi Chowk, Near Sunita Park,
Krishak Nagar, Raipur, Chhattisgarh
492012, India


Lat 21.237981° Long 81.69552°

28/03/2025 02:40 PM GMT +05:30





















माँ दन्तेश्वरी हवाईअड्डा, ज

