




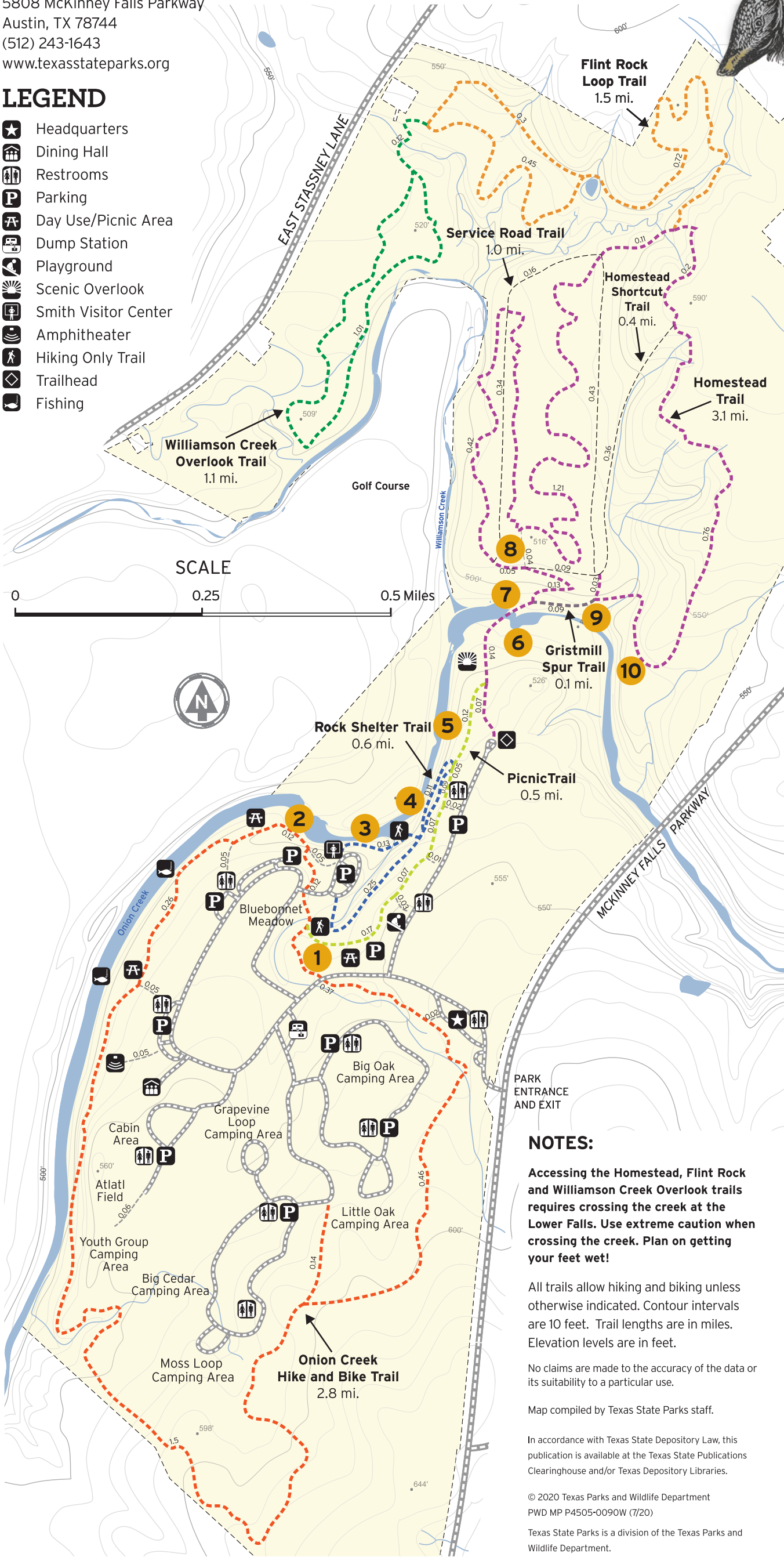
McKinney Falls State Park

Trails Map

5808 McKinney Falls Parkway
Austin, TX 78744
(512) 243-1643
www.texasstateparks.org

LEGEND

- ★ Headquarters
- 🏠 Dining Hall
- 🚻 Restrooms
- P Parking
- 🏖️ Day Use/Picnic Area
- 🗑️ Dump Station
- 🎡 Playground
- 🌅 Scenic Overlook
- 🏠 Smith Visitor Center
- 🎪 Amphitheater
- 🚶 Hiking Only Trail
- 📍 Trailhead
- 🎣 Fishing



Nine-banded Armadillo

POINTS OF INTEREST

(GPS coordinates shown in decimal degrees)

- HORSE TRAINER'S CABIN**
30.1818° -97.7253°
Remains of the former residence of John Von Hagen, Thomas McKinney's horse trainer.
- UPPER FALLS**
30.1845° -97.7256°
Water cascades through natural channels within a massive bed of exposed limestone and volcanic ash. Note: Be safe around water!
- OLD BALDY**
30.1841° -97.7237°
This 100' tall bald cypress tree sprouted here as Leonardo Da Vinci finished the *Mona Lisa* over 500 years ago. Voted Austin's Tree of the Year in 2012.
- PREHISTORIC ROCK SHELTER**
30.1847° -97.7230°
Listed on the National Register of Historic Places, this limestone overhang provided shelter for Native Americans for more than 8,000 years.
- BOULDERING ROCKS**
30.1865° -97.7222°
A great place for a type of rock climbing performed without ropes or harnesses. Use only with a bouldering mat and practice safety.
- EL CAMINO REAL**
30.1880° -97.7209°
The limestone beneath your feet is part of a 2,500-mile road stretching from Mexico to Louisiana called El Camino Real de los Tejas. This area has been an important river crossing for over 400 years.
- LOWER FALLS**
30.1884° -97.7210°
Relax to the sounds of Onion Creek as it flows over limestone ledges to the pool below. Note: Be safe around water!
- MCKINNEY HOMESTEAD**
30.1897° -97.7207°
These stone walls hold the stories of a crumbling personal empire, slavery, emancipation, farming, and family life from 1850-1940. Enslaved people built this homestead for Thomas McKinney, a racehorse breeder and one of Stephen F. Austin's original colonists.
- GRISTMILL**
30.1888° -97.7194°
Powered by Onion and Williamson creeks, bread lovers rejoiced when Thomas McKinney established one of the first flour mills in the region here in 1852.
- SMITH FAMILY PICNIC AREA**
30.1880° -97.7183°
Have a picnic at the table of the Smith family, who purchased McKinney's land in 1885 and donated over 600 acres to the state of Texas and all of you in the 1970s.

NOTES:

Accessing the Homestead, Flint Rock and Williamson Creek Overlook trails requires crossing the creek at the Lower Falls. Use extreme caution when crossing the creek. Plan on getting your feet wet!

All trails allow hiking and biking unless otherwise indicated. Contour intervals are 10 feet. Trail lengths are in miles. Elevation levels are in feet.

No claims are made to the accuracy of the data or its suitability to a particular use.

Map compiled by Texas State Parks staff.

In accordance with Texas State Depository Law, this publication is available at the Texas State Publications Clearinghouse and/or Texas Depository Libraries.

© 2020 Texas Parks and Wildlife Department
PWD MP P4505-0090W (7/20)

Texas State Parks is a division of the Texas Parks and Wildlife Department.

TPWD receives funds from the USFWS. TPWD prohibits discrimination on the basis of race, color, religion, national origin, disability, age, and gender, pursuant to state and federal law. To request an accommodation or obtain information in an alternative format, please contact TPWD on a Text Telephone (TTY) at (512) 389-8915 or by Relay Texas at 7-11 or (800) 735-2989 or by email at accessibility@tpwd.texas.gov. If you believe you have been discriminated against by TPWD, please contact TPWD, 4200 Smith School Road, Austin, TX 78744, or the U.S. Fish and Wildlife Service, Office for Diversity and Workforce Management, 5275 Leesburg Pike, Falls Church, VA 22041.

McKinney Falls State Park

FOR EMERGENCIES, PLEASE CALL 9-1-1.



Find solitude and beauty in Austin’s city limits.

Discover wilderness in the city at McKinney Falls State Park where prairie meets plateau. Hike or bike the winding trails through the woods or head to Onion Creek to relax near the falls. Watch for wildlife and keep your eyes open for remnants of the past that tell stories of those who’ve come before us.

STAYING SAFE

KNOW YOUR LIMITS. Prepare for sun and heat. Wear sunscreen, insect repellent and appropriate clothing/hiking shoes.

DRINK PLENTY OF WATER. Your body quickly loses fluids when you’re on the trail. Bring a quart of water per hour of activity. Don’t forget water for your dog, too!

TELL OTHERS WHERE YOU’LL BE. If possible, avoid exploring alone. Tell someone where you are going and when you plan to return.

WEAR A HELMET. When biking, check with park HQ to match the ride to your skill level. Wear a helmet to protect yourself in case of a crash. No biking is permitted on the Picnic or Rock Shelter trails.








WEAR A LIFE JACKET. Rivers and creeks can be unpredictable. We strongly suggest that all swimmers wear a life jacket to prevent drowning.

POTENTIALLY HARMFUL PLANTS AND ANIMALS LIVE HERE. You’ll see them more easily if you stay on trails.

STICK TO THE TRAIL. Leaving the trail makes it harder for future hikers to pick the right path, and hurts habitat for plants and animals.



Poison Ivy:
Leaves of three, let it be.

TRAIL	DISTANCE	TIME	DIFFICULTY	DESCRIPTION
 ROCK SHELTER TRAIL	0.6 mi.	15 min	Easy	Enjoy variety along this hiking-only trail! You’ll get great views of Onion Creek, walk by the huge bald cypress tree named “Old Baldy,” and feel the cooler temperatures of the prehistoric limestone Rock Shelter.
 ONION CREEK HIKE AND BIKE TRAIL	2.8 mi.	1.5 hrs.	Easy	This improved surface trail for hiking and biking parallels Onion Creek, before winding through the forest around the campground areas. Great for seeing wildlife like white-tailed deer and maybe even a coyote.
 PICNIC TRAIL	0.5 mi.	15 min.	Easy	Only hiking is allowed on this short family-friendly trail. After picnicking, you can stroll over to check out great views at the Lower Falls.
 HOMESTEAD TRAIL	3.1 mi.	1.5 hrs.	Moderate	This hike and bike trail is one of the best places in the park to discover the past. Check out the McKinney Homestead, Gristmill and Smith Family Picnic Table. The only way to get to this trail is to cross the creek. Prepare to get your feet wet and exercise caution.
 FLINT ROCK LOOP TRAIL	1.5 mi.	1 hr.	Moderate	Rocky terrain leads into a quiet hardwood bottomland where you feel like you're truly away from it all. Requires creek crossing to access trail. Exercise caution! Don't forget to bring water for you and your dog on this primitive trail.
 WILLIAMSON CREEK OVERLOOK TRAIL	1.1 mi.	45 min.	Moderate	While this trail is only a little more than a mile, note that you have to travel along part of the Homestead Trail and Flint Rock Loop Trail to get here, so pace yourself. The views of Williamson Creek are worth the trek! Requires creek crossing to access trail. Exercise caution!
 SERVICE ROAD TRAIL	1.0 mi.	1 hr.	Moderate	Extend your experience of the Homestead Trail area by hiking and biking the Homestead Service Road Trail. Believe it or not, this densely forested area used to be farm land for the McKinney family!

TRAIL ETIQUETTE

Trash your trash. Keep the park natural. Pack out all of your trash and Leave No Trace. Picnics allowed only in designated areas.

Leave feeding to nature. Feeding wild animals will make them sick and more likely to cause harm to people.

Take only memories and pictures. Please don’t disturb or remove any of the park’s plants, animals or artifacts. No need to leave your mark here.

We need to know about your caches. Please check with park HQ before placing geocaches within the park.

Campfires are permitted only in designated rings due to potential for ground scarring and wildfires.

Keep pets on leashes and out of the water for their safety, and to protect wildlife.