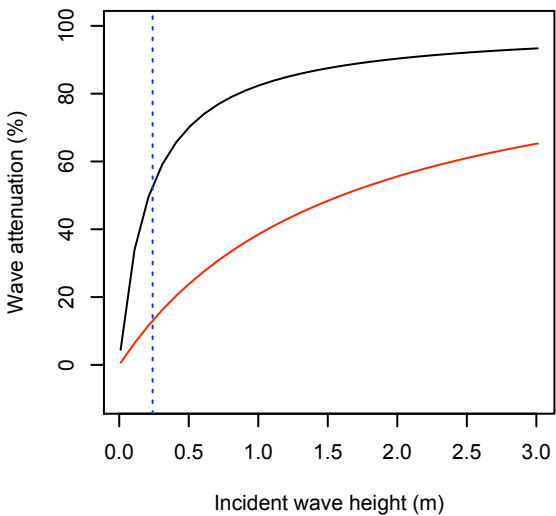
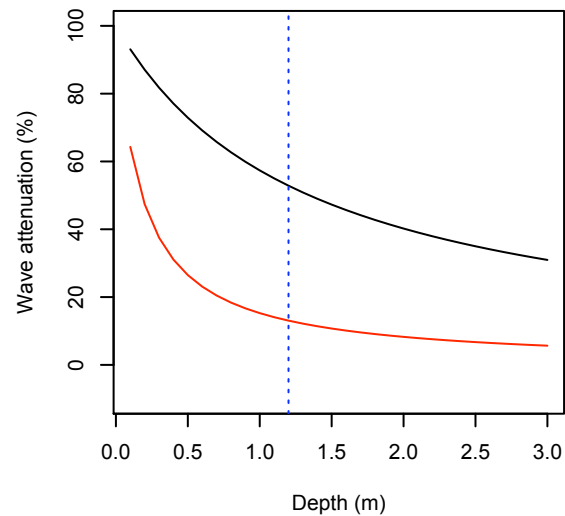
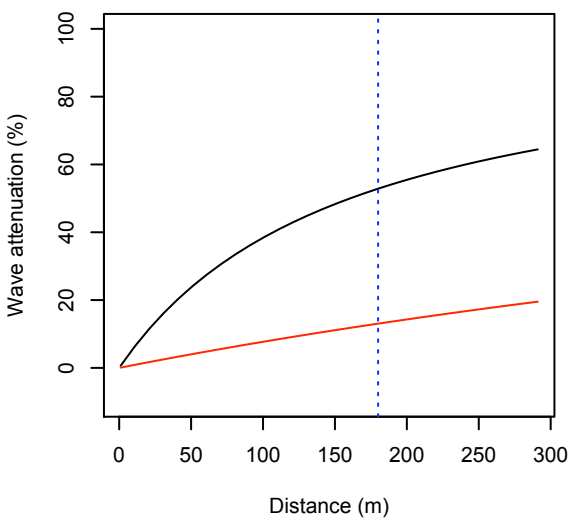
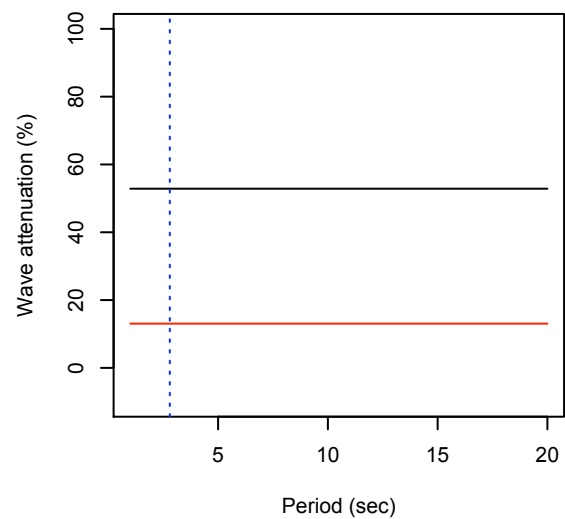


**Incident wave height****Depth**

— Marsh (CdDS2=0.587)  
— Sand (CdDS2=0.0786)

**Distance****Period****Drag factor**