

LAND USE/ LAND COVER CLASSIFICATION - 2022

AKBARPUR, KANPUR DEHAT, UTTAR PRADESH

79°40'0"E

79°50'0"E

80°0'0"E

80°10'0"E

26°40'0"N


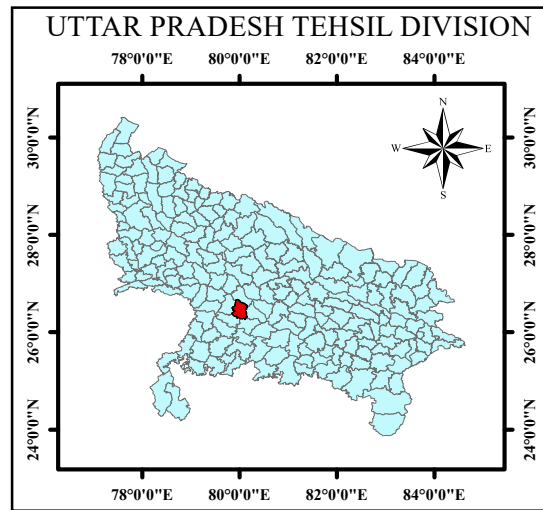
26°30'0"N

26°20'0"N

26°40'0"N

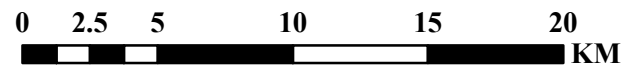
26°30'0"N

26°20'0"N



LU/LC CLASSIFICATION

- Natural Vegetation
- Agriculture Crop Land
- Agriculture Fallow Land
- Water Body
- Brick Work
- Built Up



79°40'0"E

79°50'0"E

80°0'0"E

80°10'0"E

