






Premprakash Khadka

Geomatics Engineer

CONTACT

-  9869718749
-  premkhadka205525@gmail.com
-  Rukum West, Karnali Province
Nepal

EDUCATION

DIPLOMA IN GEOMATICS

School Of Geomatics
2014 - 2017

BACHELOR IN GEOMATICS

Kathmandu University
2021 - 2025

SKILLS

- Cadastral Surveying and Mapping
- GIS and Remote Sensing
- Soil Erosion Modeling
- Land Administration
- Engineering Surveys
- AutoCAD
- Web Designing

ABOUT ME

Namaste! I am Premprakash Khadka, a dedicated Surveyor working at the Survey Department of the Government of Nepal. Originally from Tribeni Municipality, Rukum West, I am passionate about land surveying and using geospatial data to support Nepal's development. I completed my Diploma in Geomatics Engineering at the School of Geomatics and am currently pursuing a Bachelor's degree in Geomatics Engineering at Kathmandu University.

WORK EXPERIENCE

• SURVEYOR

Government Of Nepal

2019 - Present

- Cadastral Mapping
- Field Delineation
- Land Administration

• SURVEY ENGINEER

Apollo Construction

2017 - 2018

- Road Surveying
- Setting out the road
- Survey coordinator

• SURVEYOR

Rolwaling Hydropower

2018 - 2019

- Preliminary Survey
- Control point establishment
- Details surveying