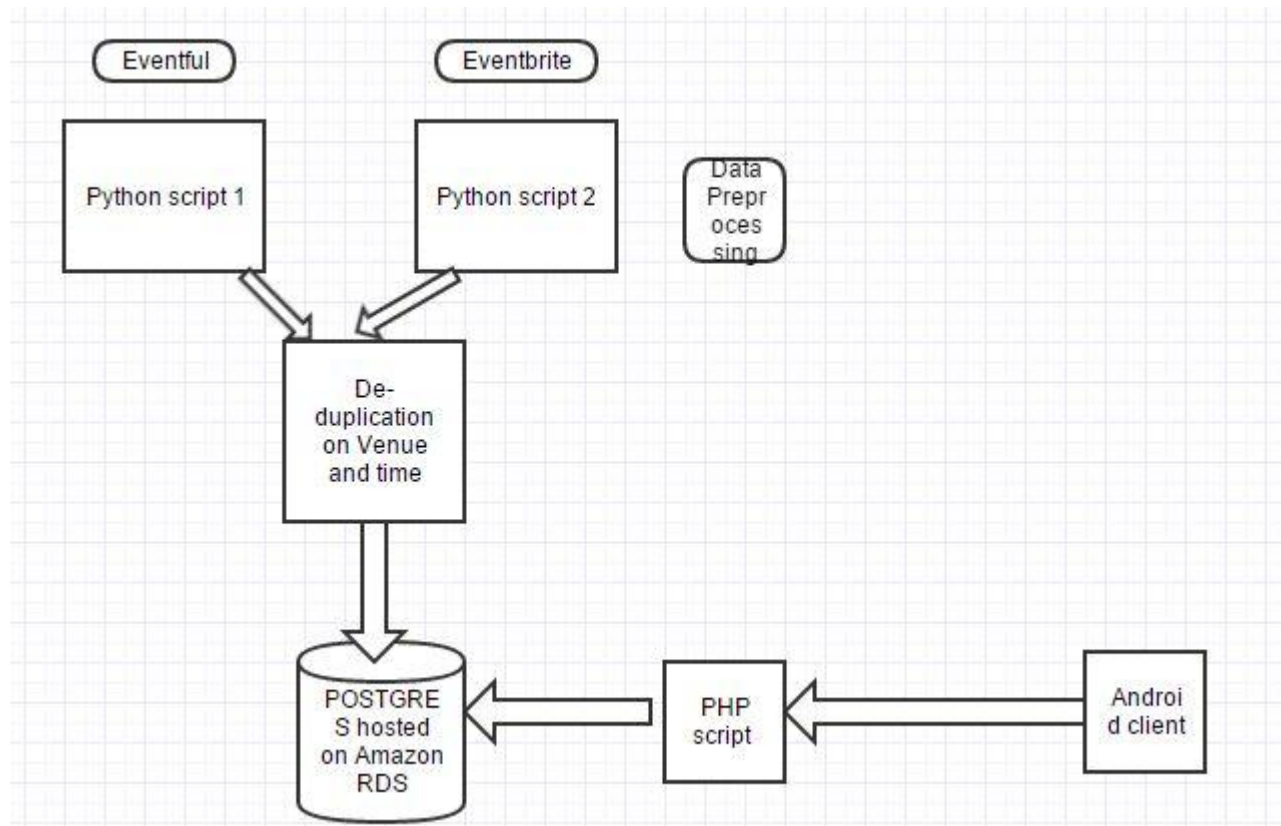
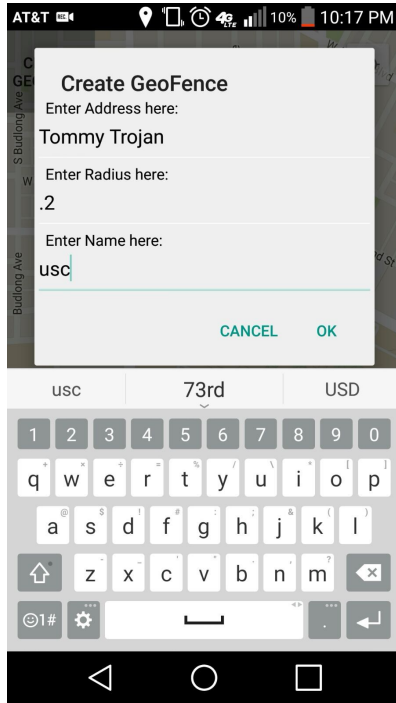

Eventos

Team 6
CSCI587

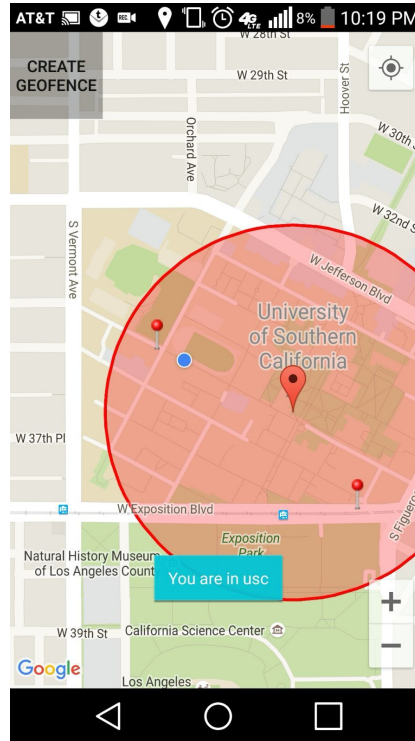
Execution Flow



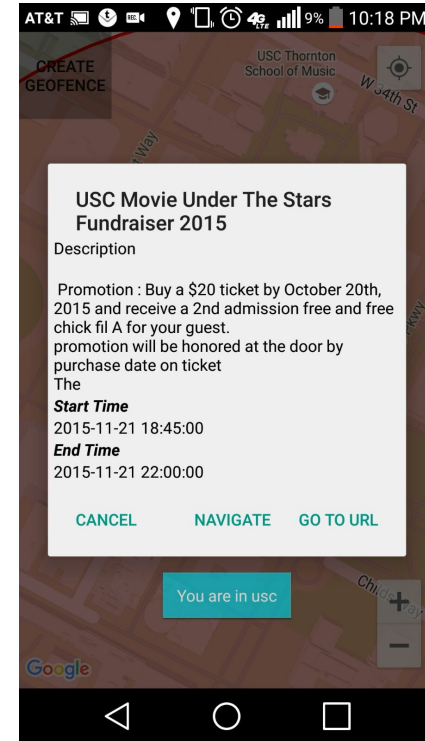
Features



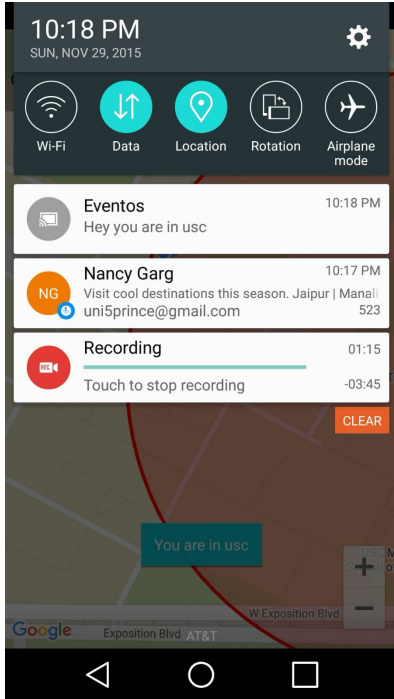
User can create geofences of any radius.



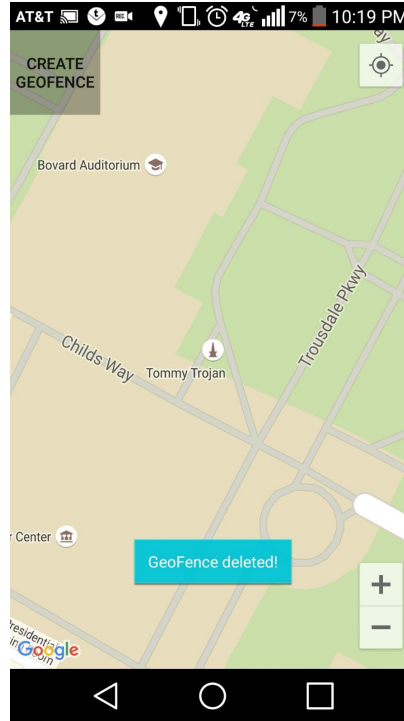
Events in the area appear when the user creates the geofence and details of the event can be seen.



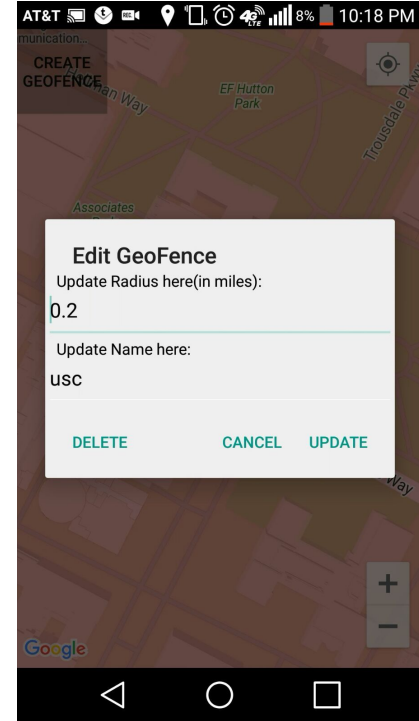
Features



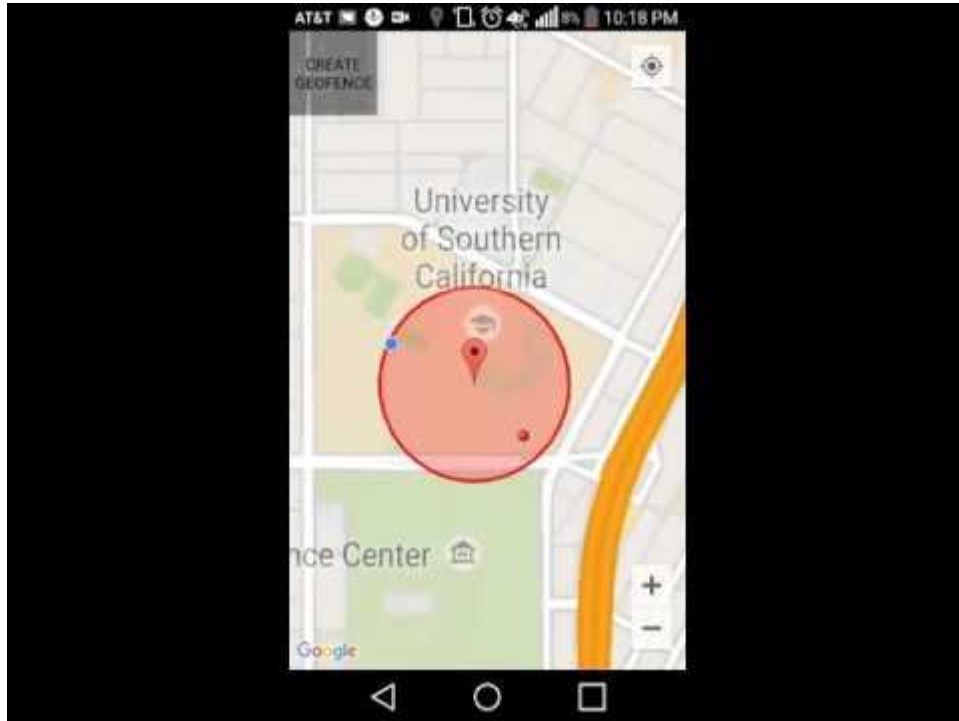
Notification appears when you enter the area.



Geofences can be edited/deleted as per user requirement.



Demo



Why eventos??

- ★ Variety of events!
- ★ User Oriented
- ★ Enables users to plan in advance.



Thank You!!