

```
In [27]: # Dependencies and Setup
#import openweathermapy.core as owm
import matplotlib.pyplot as plt
import pandas as pd
import numpy as np
import requests
import time
from configs import api_key
import time

# Import API key

# Incorporated citipy to determine city based on Latitude and Longitude
from citipy import citipy

# Output File (CSV)
output_data_file = "output_data/cities.csv"

# Range of Latitudes and Longitudes
lat_range = (-90, 90)
lng_range = (-180, 180)
```

```
In [28]: # List for holding lat_lngs and cities
coord = []
cit_y = []
cities = []
# Create a set of random Lat and lng combinations
lats = np.random.uniform(low=-90.000, high=90.000, size=3500)
lngs = np.random.uniform(low=-180.000, high=180.000, size=3500)
coord = zip(lats, lngs)

# Identify nearest city for each lat, lng combination
for lat_lng in coord:
    city = citipy.nearest_city(lat_lng[0], lat_lng[1]).city_name

    # If the city is unique, then add it to a our cities list
    if city not in cit_y:
        cit_y.append(city.title())

# Print the city count to confirm sufficient count
print(len(cit_y))
```

3500

```

In [29]: url = "http://api.openweathermap.org/data/2.5/weather?"

units = "imperial"

#units = ["metric", "imperial"]

# Build partial query URL
#print(cities)
lat=[]
temp=[]
humi=[]
cloud=[]
wind=[]
Country=[]
Date=[]
long=[]
print(list)
print("Beginning Data Retrieval")
print("-----")
i=0
j=0
z=2500
for city in cit_y:
    if z > 0:
        z-=1
        try:
            query_url = url + "appid=" + api_key + "&units=" + units + "&q=" +
city
            response = requests.get(query_url).json()
            lat.append(response['coord']['lat'])
            temp.append(response['main']['temp_max'])
            humi.append(response['main']['humidity'])
            cloud.append(response['clouds']['all'])
            wind.append(response['wind']['speed'])
            Country.append(response["sys"]["country"])
            Date.append(response["dt"])
            long.append(response['coord']['lon'])
            i+=1
            cit_y.pop(0)
            cities.append(cit_y.pop(0))
            print(f'Processing Record {i} of set {j} | for {city}')
            print(query_url)
            if i == 50:
                time.sleep(60)
                j+=1
                i=0
        except:
            continue

```

```
<class 'list'>
```

```
Beginning Data Retrieval
```

```
-----
```

```
Processing Record 1 of set 0 | for Tyler
```

```
http://api.openweathermap.org/data/2.5/weather?appid=090c9e86ee0d20ae9f560d1b  
0ff3cb22&units=imperial&q=Tyler
```

```
Processing Record 2 of set 0 | for Carnarvon
```

```
http://api.openweathermap.org/data/2.5/weather?appid=090c9e86ee0d20ae9f560d1b  
0ff3cb22&units=imperial&q=Carnarvon
```

```
Processing Record 3 of set 0 | for Punta Arenas
```

```
http://api.openweathermap.org/data/2.5/weather?appid=090c9e86ee0d20ae9f560d1b  
0ff3cb22&units=imperial&q=Punta Arenas
```

```
Processing Record 4 of set 0 | for Lorengau
```

```
http://api.openweathermap.org/data/2.5/weather?appid=090c9e86ee0d20ae9f560d1b  
0ff3cb22&units=imperial&q=Lorengau
```

```
Processing Record 5 of set 0 | for Xuddur
```

```
http://api.openweathermap.org/data/2.5/weather?appid=090c9e86ee0d20ae9f560d1b  
0ff3cb22&units=imperial&q=Xuddur
```

```
Processing Record 6 of set 0 | for Albany
```

```
http://api.openweathermap.org/data/2.5/weather?appid=090c9e86ee0d20ae9f560d1b  
0ff3cb22&units=imperial&q=Albany
```

```
Processing Record 7 of set 0 | for Chuy
```

```
http://api.openweathermap.org/data/2.5/weather?appid=090c9e86ee0d20ae9f560d1b  
0ff3cb22&units=imperial&q=Chuy
```

```
Processing Record 8 of set 0 | for Lavagna
```

```
http://api.openweathermap.org/data/2.5/weather?appid=090c9e86ee0d20ae9f560d1b  
0ff3cb22&units=imperial&q=Lavagna
```

```
Processing Record 9 of set 0 | for Saint-Augustin
```

```
http://api.openweathermap.org/data/2.5/weather?appid=090c9e86ee0d20ae9f560d1b  
0ff3cb22&units=imperial&q=Saint-Augustin
```

```
Processing Record 10 of set 0 | for Castro
```

```
http://api.openweathermap.org/data/2.5/weather?appid=090c9e86ee0d20ae9f560d1b  
0ff3cb22&units=imperial&q=Castro
```

```
Processing Record 11 of set 0 | for Sept-Iles
```

```
http://api.openweathermap.org/data/2.5/weather?appid=090c9e86ee0d20ae9f560d1b  
0ff3cb22&units=imperial&q=Sept-Iles
```

```
Processing Record 12 of set 0 | for Punta Arenas
```

```
http://api.openweathermap.org/data/2.5/weather?appid=090c9e86ee0d20ae9f560d1b  
0ff3cb22&units=imperial&q=Punta Arenas
```

```
Processing Record 13 of set 0 | for Itoman
```

```
http://api.openweathermap.org/data/2.5/weather?appid=090c9e86ee0d20ae9f560d1b  
0ff3cb22&units=imperial&q=Itoman
```

```
Processing Record 14 of set 0 | for Broome
```

```
http://api.openweathermap.org/data/2.5/weather?appid=090c9e86ee0d20ae9f560d1b  
0ff3cb22&units=imperial&q=Broome
```

```
Processing Record 15 of set 0 | for Torbay
```

```
http://api.openweathermap.org/data/2.5/weather?appid=090c9e86ee0d20ae9f560d1b  
0ff3cb22&units=imperial&q=Torbay
```

```
Processing Record 16 of set 0 | for Butaritari
```

```
http://api.openweathermap.org/data/2.5/weather?appid=090c9e86ee0d20ae9f560d1b  
0ff3cb22&units=imperial&q=Butaritari
```

```
Processing Record 17 of set 0 | for San Patricio
```

```
http://api.openweathermap.org/data/2.5/weather?appid=090c9e86ee0d20ae9f560d1b  
0ff3cb22&units=imperial&q=San Patricio
```

```
Processing Record 18 of set 0 | for Mataura
```

```
http://api.openweathermap.org/data/2.5/weather?appid=090c9e86ee0d20ae9f560d1b  
0ff3cb22&units=imperial&q=Mataura
```

Processing Record 19 of set 0 | for Ushuaia  
<http://api.openweathermap.org/data/2.5/weather?appid=090c9e86ee0d20ae9f560d1b0ff3cb22&units=imperial&q=Ushuaia>

Processing Record 20 of set 0 | for Lebu  
<http://api.openweathermap.org/data/2.5/weather?appid=090c9e86ee0d20ae9f560d1b0ff3cb22&units=imperial&q=Lebu>

Processing Record 21 of set 0 | for Krosno Odrzanskie  
<http://api.openweathermap.org/data/2.5/weather?appid=090c9e86ee0d20ae9f560d1b0ff3cb22&units=imperial&q=Krosno Odrzanskie>

Processing Record 22 of set 0 | for Albany  
<http://api.openweathermap.org/data/2.5/weather?appid=090c9e86ee0d20ae9f560d1b0ff3cb22&units=imperial&q=Albany>

Processing Record 23 of set 0 | for Baiyin  
<http://api.openweathermap.org/data/2.5/weather?appid=090c9e86ee0d20ae9f560d1b0ff3cb22&units=imperial&q=Baiyin>

Processing Record 24 of set 0 | for Ushuaia  
<http://api.openweathermap.org/data/2.5/weather?appid=090c9e86ee0d20ae9f560d1b0ff3cb22&units=imperial&q=Ushuaia>

Processing Record 25 of set 0 | for Bambous Virieux  
<http://api.openweathermap.org/data/2.5/weather?appid=090c9e86ee0d20ae9f560d1b0ff3cb22&units=imperial&q=Bambous Virieux>

Processing Record 26 of set 0 | for Yulara  
<http://api.openweathermap.org/data/2.5/weather?appid=090c9e86ee0d20ae9f560d1b0ff3cb22&units=imperial&q=Yulara>

Processing Record 27 of set 0 | for Pisco  
<http://api.openweathermap.org/data/2.5/weather?appid=090c9e86ee0d20ae9f560d1b0ff3cb22&units=imperial&q=Pisco>

Processing Record 28 of set 0 | for Port Alfred  
<http://api.openweathermap.org/data/2.5/weather?appid=090c9e86ee0d20ae9f560d1b0ff3cb22&units=imperial&q=Port Alfred>

Processing Record 29 of set 0 | for Acapulco  
<http://api.openweathermap.org/data/2.5/weather?appid=090c9e86ee0d20ae9f560d1b0ff3cb22&units=imperial&q=Acapulco>

Processing Record 30 of set 0 | for San Vicente  
<http://api.openweathermap.org/data/2.5/weather?appid=090c9e86ee0d20ae9f560d1b0ff3cb22&units=imperial&q=San Vicente>

Processing Record 31 of set 0 | for Hithadhoo  
<http://api.openweathermap.org/data/2.5/weather?appid=090c9e86ee0d20ae9f560d1b0ff3cb22&units=imperial&q=Hithadhoo>

Processing Record 32 of set 0 | for Saskylakh  
<http://api.openweathermap.org/data/2.5/weather?appid=090c9e86ee0d20ae9f560d1b0ff3cb22&units=imperial&q=Saskylakh>

Processing Record 33 of set 0 | for Marshall  
<http://api.openweathermap.org/data/2.5/weather?appid=090c9e86ee0d20ae9f560d1b0ff3cb22&units=imperial&q=Marshall>

Processing Record 34 of set 0 | for Basco  
<http://api.openweathermap.org/data/2.5/weather?appid=090c9e86ee0d20ae9f560d1b0ff3cb22&units=imperial&q=Basco>

Processing Record 35 of set 0 | for Mahebourg  
<http://api.openweathermap.org/data/2.5/weather?appid=090c9e86ee0d20ae9f560d1b0ff3cb22&units=imperial&q=Mahebourg>

Processing Record 36 of set 0 | for Mar Del Plata  
<http://api.openweathermap.org/data/2.5/weather?appid=090c9e86ee0d20ae9f560d1b0ff3cb22&units=imperial&q=Mar Del Plata>

Processing Record 37 of set 0 | for Port Alfred  
<http://api.openweathermap.org/data/2.5/weather?appid=090c9e86ee0d20ae9f560d1b0ff3cb22&units=imperial&q=Port Alfred>

Processing Record 38 of set 0 | for Vikulovo  
<http://api.openweathermap.org/data/2.5/weather?appid=090c9e86ee0d20ae9f560d1b0ff3cb22&units=imperial&q=Vikulovo>

Processing Record 39 of set 0 | for Bluff  
<http://api.openweathermap.org/data/2.5/weather?appid=090c9e86ee0d20ae9f560d1b0ff3cb22&units=imperial&q=Bluff>

Processing Record 40 of set 0 | for Qinhuangdao  
<http://api.openweathermap.org/data/2.5/weather?appid=090c9e86ee0d20ae9f560d1b0ff3cb22&units=imperial&q=Qinhuangdao>

Processing Record 41 of set 0 | for Esterhazy  
<http://api.openweathermap.org/data/2.5/weather?appid=090c9e86ee0d20ae9f560d1b0ff3cb22&units=imperial&q=Esterhazy>

Processing Record 42 of set 0 | for Kapaa  
<http://api.openweathermap.org/data/2.5/weather?appid=090c9e86ee0d20ae9f560d1b0ff3cb22&units=imperial&q=Kapaa>

Processing Record 43 of set 0 | for Roald  
<http://api.openweathermap.org/data/2.5/weather?appid=090c9e86ee0d20ae9f560d1b0ff3cb22&units=imperial&q=Roald>

Processing Record 44 of set 0 | for Marsh Harbour  
<http://api.openweathermap.org/data/2.5/weather?appid=090c9e86ee0d20ae9f560d1b0ff3cb22&units=imperial&q=Marsh Harbour>

Processing Record 45 of set 0 | for Nome  
<http://api.openweathermap.org/data/2.5/weather?appid=090c9e86ee0d20ae9f560d1b0ff3cb22&units=imperial&q=Nome>

Processing Record 46 of set 0 | for Lavrentiya  
<http://api.openweathermap.org/data/2.5/weather?appid=090c9e86ee0d20ae9f560d1b0ff3cb22&units=imperial&q=Lavrentiya>

Processing Record 47 of set 0 | for Muros  
<http://api.openweathermap.org/data/2.5/weather?appid=090c9e86ee0d20ae9f560d1b0ff3cb22&units=imperial&q=Muros>

Processing Record 48 of set 0 | for Arraial Do Cabo  
<http://api.openweathermap.org/data/2.5/weather?appid=090c9e86ee0d20ae9f560d1b0ff3cb22&units=imperial&q=Arraial Do Cabo>

Processing Record 49 of set 0 | for Bredasdorp  
<http://api.openweathermap.org/data/2.5/weather?appid=090c9e86ee0d20ae9f560d1b0ff3cb22&units=imperial&q=Bredasdorp>

Processing Record 50 of set 0 | for Rikitea  
<http://api.openweathermap.org/data/2.5/weather?appid=090c9e86ee0d20ae9f560d1b0ff3cb22&units=imperial&q=Rikitea>

Processing Record 1 of set 1 | for Rikitea  
<http://api.openweathermap.org/data/2.5/weather?appid=090c9e86ee0d20ae9f560d1b0ff3cb22&units=imperial&q=Rikitea>

Processing Record 2 of set 1 | for Nago  
<http://api.openweathermap.org/data/2.5/weather?appid=090c9e86ee0d20ae9f560d1b0ff3cb22&units=imperial&q=Nago>

Processing Record 3 of set 1 | for Lambarene  
<http://api.openweathermap.org/data/2.5/weather?appid=090c9e86ee0d20ae9f560d1b0ff3cb22&units=imperial&q=Lambarene>

Processing Record 4 of set 1 | for Saint-Philippe  
<http://api.openweathermap.org/data/2.5/weather?appid=090c9e86ee0d20ae9f560d1b0ff3cb22&units=imperial&q=Saint-Philippe>

Processing Record 5 of set 1 | for Barrow  
<http://api.openweathermap.org/data/2.5/weather?appid=090c9e86ee0d20ae9f560d1b0ff3cb22&units=imperial&q=Barrow>

Processing Record 6 of set 1 | for Pudozh  
<http://api.openweathermap.org/data/2.5/weather?appid=090c9e86ee0d20ae9f560d1b0ff3cb22&units=imperial&q=Pudozh>

Processing Record 7 of set 1 | for Esperance  
<http://api.openweathermap.org/data/2.5/weather?appid=090c9e86ee0d20ae9f560d1b0ff3cb22&units=imperial&q=Esperance>

Processing Record 8 of set 1 | for Cockburn Town  
<http://api.openweathermap.org/data/2.5/weather?appid=090c9e86ee0d20ae9f560d1b0ff3cb22&units=imperial&q=Cockburn Town>

Processing Record 9 of set 1 | for Rikitea  
<http://api.openweathermap.org/data/2.5/weather?appid=090c9e86ee0d20ae9f560d1b0ff3cb22&units=imperial&q=Rikitea>

Processing Record 10 of set 1 | for Kalianget  
<http://api.openweathermap.org/data/2.5/weather?appid=090c9e86ee0d20ae9f560d1b0ff3cb22&units=imperial&q=Kalianget>

Processing Record 11 of set 1 | for Hopkinsville  
<http://api.openweathermap.org/data/2.5/weather?appid=090c9e86ee0d20ae9f560d1b0ff3cb22&units=imperial&q=Hopkinsville>

Processing Record 12 of set 1 | for San Patricio  
<http://api.openweathermap.org/data/2.5/weather?appid=090c9e86ee0d20ae9f560d1b0ff3cb22&units=imperial&q=San Patricio>

Processing Record 13 of set 1 | for Rikitea  
<http://api.openweathermap.org/data/2.5/weather?appid=090c9e86ee0d20ae9f560d1b0ff3cb22&units=imperial&q=Rikitea>

Processing Record 14 of set 1 | for Arraial Do Cabo  
<http://api.openweathermap.org/data/2.5/weather?appid=090c9e86ee0d20ae9f560d1b0ff3cb22&units=imperial&q=Arraial Do Cabo>

Processing Record 15 of set 1 | for Samana  
<http://api.openweathermap.org/data/2.5/weather?appid=090c9e86ee0d20ae9f560d1b0ff3cb22&units=imperial&q=Samana>

Processing Record 16 of set 1 | for New Norfolk  
<http://api.openweathermap.org/data/2.5/weather?appid=090c9e86ee0d20ae9f560d1b0ff3cb22&units=imperial&q=New Norfolk>

Processing Record 17 of set 1 | for Atuona  
<http://api.openweathermap.org/data/2.5/weather?appid=090c9e86ee0d20ae9f560d1b0ff3cb22&units=imperial&q=Atuona>

Processing Record 18 of set 1 | for Qaanaaq  
<http://api.openweathermap.org/data/2.5/weather?appid=090c9e86ee0d20ae9f560d1b0ff3cb22&units=imperial&q=Qaanaaq>

Processing Record 19 of set 1 | for Hermanus  
<http://api.openweathermap.org/data/2.5/weather?appid=090c9e86ee0d20ae9f560d1b0ff3cb22&units=imperial&q=Hermanus>

Processing Record 20 of set 1 | for Porto Walter  
<http://api.openweathermap.org/data/2.5/weather?appid=090c9e86ee0d20ae9f560d1b0ff3cb22&units=imperial&q=Porto Walter>

Processing Record 21 of set 1 | for San Andres  
<http://api.openweathermap.org/data/2.5/weather?appid=090c9e86ee0d20ae9f560d1b0ff3cb22&units=imperial&q=San Andres>

Processing Record 22 of set 1 | for Castro  
<http://api.openweathermap.org/data/2.5/weather?appid=090c9e86ee0d20ae9f560d1b0ff3cb22&units=imperial&q=Castro>

Processing Record 23 of set 1 | for Atuona  
<http://api.openweathermap.org/data/2.5/weather?appid=090c9e86ee0d20ae9f560d1b0ff3cb22&units=imperial&q=Atuona>

Processing Record 24 of set 1 | for Salalah  
<http://api.openweathermap.org/data/2.5/weather?appid=090c9e86ee0d20ae9f560d1b0ff3cb22&units=imperial&q=Salalah>

Processing Record 25 of set 1 | for Saint-Philippe  
<http://api.openweathermap.org/data/2.5/weather?appid=090c9e86ee0d20ae9f560d1b0ff3cb22&units=imperial&q=Saint-Philippe>

Processing Record 26 of set 1 | for Narsaq  
<http://api.openweathermap.org/data/2.5/weather?appid=090c9e86ee0d20ae9f560d1b0ff3cb22&units=imperial&q=Narsaq>

Processing Record 27 of set 1 | for Sept-Iles  
<http://api.openweathermap.org/data/2.5/weather?appid=090c9e86ee0d20ae9f560d1b0ff3cb22&units=imperial&q=Sept-Iles>

Processing Record 28 of set 1 | for Dongsheng  
<http://api.openweathermap.org/data/2.5/weather?appid=090c9e86ee0d20ae9f560d1b0ff3cb22&units=imperial&q=Dongsheng>

Processing Record 29 of set 1 | for Eydhafushi  
<http://api.openweathermap.org/data/2.5/weather?appid=090c9e86ee0d20ae9f560d1b0ff3cb22&units=imperial&q=Eydhafushi>

Processing Record 30 of set 1 | for Nome  
<http://api.openweathermap.org/data/2.5/weather?appid=090c9e86ee0d20ae9f560d1b0ff3cb22&units=imperial&q=Nome>

Processing Record 31 of set 1 | for Jamestown  
<http://api.openweathermap.org/data/2.5/weather?appid=090c9e86ee0d20ae9f560d1b0ff3cb22&units=imperial&q=Jamestown>

Processing Record 32 of set 1 | for Ancud  
<http://api.openweathermap.org/data/2.5/weather?appid=090c9e86ee0d20ae9f560d1b0ff3cb22&units=imperial&q=Ancud>

Processing Record 33 of set 1 | for Hermanus  
<http://api.openweathermap.org/data/2.5/weather?appid=090c9e86ee0d20ae9f560d1b0ff3cb22&units=imperial&q=Hermanus>

Processing Record 34 of set 1 | for Ilulissat  
<http://api.openweathermap.org/data/2.5/weather?appid=090c9e86ee0d20ae9f560d1b0ff3cb22&units=imperial&q=Ilulissat>

Processing Record 35 of set 1 | for Vaini  
<http://api.openweathermap.org/data/2.5/weather?appid=090c9e86ee0d20ae9f560d1b0ff3cb22&units=imperial&q=Vaini>

Processing Record 36 of set 1 | for Airai  
<http://api.openweathermap.org/data/2.5/weather?appid=090c9e86ee0d20ae9f560d1b0ff3cb22&units=imperial&q=Airai>

Processing Record 37 of set 1 | for Atuona  
<http://api.openweathermap.org/data/2.5/weather?appid=090c9e86ee0d20ae9f560d1b0ff3cb22&units=imperial&q=Atuona>

Processing Record 38 of set 1 | for Upernavik  
<http://api.openweathermap.org/data/2.5/weather?appid=090c9e86ee0d20ae9f560d1b0ff3cb22&units=imperial&q=Upernavik>

Processing Record 39 of set 1 | for Punta Arenas  
<http://api.openweathermap.org/data/2.5/weather?appid=090c9e86ee0d20ae9f560d1b0ff3cb22&units=imperial&q=Punta Arenas>

Processing Record 40 of set 1 | for Chuy  
<http://api.openweathermap.org/data/2.5/weather?appid=090c9e86ee0d20ae9f560d1b0ff3cb22&units=imperial&q=Chuy>

Processing Record 41 of set 1 | for Atuona  
<http://api.openweathermap.org/data/2.5/weather?appid=090c9e86ee0d20ae9f560d1b0ff3cb22&units=imperial&q=Atuona>

Processing Record 42 of set 1 | for Kangavar  
<http://api.openweathermap.org/data/2.5/weather?appid=090c9e86ee0d20ae9f560d1b0ff3cb22&units=imperial&q=Kangavar>

Processing Record 43 of set 1 | for Pangnirtung  
<http://api.openweathermap.org/data/2.5/weather?appid=090c9e86ee0d20ae9f560d1b0ff3cb22&units=imperial&q=Pangnirtung>

Processing Record 44 of set 1 | for Saldanha  
<http://api.openweathermap.org/data/2.5/weather?appid=090c9e86ee0d20ae9f560d1b0ff3cb22&units=imperial&q=Saldanha>

Processing Record 45 of set 1 | for Busselton  
<http://api.openweathermap.org/data/2.5/weather?appid=090c9e86ee0d20ae9f560d1b0ff3cb22&units=imperial&q=Busselton>

Processing Record 46 of set 1 | for Cerro Largo  
<http://api.openweathermap.org/data/2.5/weather?appid=090c9e86ee0d20ae9f560d1b0ff3cb22&units=imperial&q=Cerro Largo>

Processing Record 47 of set 1 | for Pevek  
<http://api.openweathermap.org/data/2.5/weather?appid=090c9e86ee0d20ae9f560d1b0ff3cb22&units=imperial&q=Pevek>

Processing Record 48 of set 1 | for Pierre  
<http://api.openweathermap.org/data/2.5/weather?appid=090c9e86ee0d20ae9f560d1b0ff3cb22&units=imperial&q=Pierre>

Processing Record 49 of set 1 | for Bluff  
<http://api.openweathermap.org/data/2.5/weather?appid=090c9e86ee0d20ae9f560d1b0ff3cb22&units=imperial&q=Bluff>

Processing Record 50 of set 1 | for Cherskiy  
<http://api.openweathermap.org/data/2.5/weather?appid=090c9e86ee0d20ae9f560d1b0ff3cb22&units=imperial&q=Cherskiy>

Processing Record 1 of set 2 | for Upington  
<http://api.openweathermap.org/data/2.5/weather?appid=090c9e86ee0d20ae9f560d1b0ff3cb22&units=imperial&q=Upington>

Processing Record 2 of set 2 | for Aklavik  
<http://api.openweathermap.org/data/2.5/weather?appid=090c9e86ee0d20ae9f560d1b0ff3cb22&units=imperial&q=Aklavik>

Processing Record 3 of set 2 | for Ushuaia  
<http://api.openweathermap.org/data/2.5/weather?appid=090c9e86ee0d20ae9f560d1b0ff3cb22&units=imperial&q=Ushuaia>

Processing Record 4 of set 2 | for Punta Arenas  
<http://api.openweathermap.org/data/2.5/weather?appid=090c9e86ee0d20ae9f560d1b0ff3cb22&units=imperial&q=Punta Arenas>

Processing Record 5 of set 2 | for Mar Del Plata  
<http://api.openweathermap.org/data/2.5/weather?appid=090c9e86ee0d20ae9f560d1b0ff3cb22&units=imperial&q=Mar Del Plata>

Processing Record 6 of set 2 | for Nikolskoye  
<http://api.openweathermap.org/data/2.5/weather?appid=090c9e86ee0d20ae9f560d1b0ff3cb22&units=imperial&q=Nikolskoye>

Processing Record 7 of set 2 | for Lebu  
<http://api.openweathermap.org/data/2.5/weather?appid=090c9e86ee0d20ae9f560d1b0ff3cb22&units=imperial&q=Lebu>

Processing Record 8 of set 2 | for Cape Town  
<http://api.openweathermap.org/data/2.5/weather?appid=090c9e86ee0d20ae9f560d1b0ff3cb22&units=imperial&q=Cape Town>

Processing Record 9 of set 2 | for Caravelas  
<http://api.openweathermap.org/data/2.5/weather?appid=090c9e86ee0d20ae9f560d1b0ff3cb22&units=imperial&q=Caravelas>

Processing Record 10 of set 2 | for Barrow  
<http://api.openweathermap.org/data/2.5/weather?appid=090c9e86ee0d20ae9f560d1b0ff3cb22&units=imperial&q=Barrow>

Processing Record 11 of set 2 | for Laguna  
<http://api.openweathermap.org/data/2.5/weather?appid=090c9e86ee0d20ae9f560d1b0ff3cb22&units=imperial&q=Laguna>

Processing Record 12 of set 2 | for Luebo  
<http://api.openweathermap.org/data/2.5/weather?appid=090c9e86ee0d20ae9f560d1b0ff3cb22&units=imperial&q=Luebo>

Processing Record 13 of set 2 | for Arraial Do Cabo  
<http://api.openweathermap.org/data/2.5/weather?appid=090c9e86ee0d20ae9f560d1b0ff3cb22&units=imperial&q=Arraial Do Cabo>



Processing Record 14 of set 2 | for Lodja  
<http://api.openweathermap.org/data/2.5/weather?appid=090c9e86ee0d20ae9f560d1b0ff3cb22&units=imperial&q=Lodja>

Processing Record 15 of set 2 | for Grindavik  
<http://api.openweathermap.org/data/2.5/weather?appid=090c9e86ee0d20ae9f560d1b0ff3cb22&units=imperial&q=Grindavik>

Processing Record 16 of set 2 | for Westport  
<http://api.openweathermap.org/data/2.5/weather?appid=090c9e86ee0d20ae9f560d1b0ff3cb22&units=imperial&q=Westport>

Processing Record 17 of set 2 | for Struer  
<http://api.openweathermap.org/data/2.5/weather?appid=090c9e86ee0d20ae9f560d1b0ff3cb22&units=imperial&q=Struer>

Processing Record 18 of set 2 | for Albany  
<http://api.openweathermap.org/data/2.5/weather?appid=090c9e86ee0d20ae9f560d1b0ff3cb22&units=imperial&q=Albany>

Processing Record 19 of set 2 | for Rikitea  
<http://api.openweathermap.org/data/2.5/weather?appid=090c9e86ee0d20ae9f560d1b0ff3cb22&units=imperial&q=Rikitea>

Processing Record 20 of set 2 | for Sartana  
<http://api.openweathermap.org/data/2.5/weather?appid=090c9e86ee0d20ae9f560d1b0ff3cb22&units=imperial&q=Sartana>

Processing Record 21 of set 2 | for Shubarkuduk  
<http://api.openweathermap.org/data/2.5/weather?appid=090c9e86ee0d20ae9f560d1b0ff3cb22&units=imperial&q=Shubarkuduk>

Processing Record 22 of set 2 | for Bauchi  
<http://api.openweathermap.org/data/2.5/weather?appid=090c9e86ee0d20ae9f560d1b0ff3cb22&units=imperial&q=Bauchi>

Processing Record 23 of set 2 | for Ushuaia  
<http://api.openweathermap.org/data/2.5/weather?appid=090c9e86ee0d20ae9f560d1b0ff3cb22&units=imperial&q=Ushuaia>

Processing Record 24 of set 2 | for Cabo San Lucas  
<http://api.openweathermap.org/data/2.5/weather?appid=090c9e86ee0d20ae9f560d1b0ff3cb22&units=imperial&q=Cabo San Lucas>

Processing Record 25 of set 2 | for Bluff  
<http://api.openweathermap.org/data/2.5/weather?appid=090c9e86ee0d20ae9f560d1b0ff3cb22&units=imperial&q=Bluff>

Processing Record 26 of set 2 | for Weyburn  
<http://api.openweathermap.org/data/2.5/weather?appid=090c9e86ee0d20ae9f560d1b0ff3cb22&units=imperial&q=Weyburn>

Processing Record 27 of set 2 | for Punta Arenas  
<http://api.openweathermap.org/data/2.5/weather?appid=090c9e86ee0d20ae9f560d1b0ff3cb22&units=imperial&q=Punta Arenas>

Processing Record 28 of set 2 | for Atuona  
<http://api.openweathermap.org/data/2.5/weather?appid=090c9e86ee0d20ae9f560d1b0ff3cb22&units=imperial&q=Atuona>

Processing Record 29 of set 2 | for Rikitea  
<http://api.openweathermap.org/data/2.5/weather?appid=090c9e86ee0d20ae9f560d1b0ff3cb22&units=imperial&q=Rikitea>

Processing Record 30 of set 2 | for Aviles  
<http://api.openweathermap.org/data/2.5/weather?appid=090c9e86ee0d20ae9f560d1b0ff3cb22&units=imperial&q=Aviles>

Processing Record 31 of set 2 | for Burgeo  
<http://api.openweathermap.org/data/2.5/weather?appid=090c9e86ee0d20ae9f560d1b0ff3cb22&units=imperial&q=Burgeo>

Processing Record 32 of set 2 | for Barrow  
<http://api.openweathermap.org/data/2.5/weather?appid=090c9e86ee0d20ae9f560d1b0ff3cb22&units=imperial&q=Barrow>

Processing Record 33 of set 2 | for Rikitea  
<http://api.openweathermap.org/data/2.5/weather?appid=090c9e86ee0d20ae9f560d1b0ff3cb22&units=imperial&q=Rikitea>

Processing Record 34 of set 2 | for Esperance  
<http://api.openweathermap.org/data/2.5/weather?appid=090c9e86ee0d20ae9f560d1b0ff3cb22&units=imperial&q=Esperance>

Processing Record 35 of set 2 | for Rikitea  
<http://api.openweathermap.org/data/2.5/weather?appid=090c9e86ee0d20ae9f560d1b0ff3cb22&units=imperial&q=Rikitea>

Processing Record 36 of set 2 | for Novaya Ladoga  
<http://api.openweathermap.org/data/2.5/weather?appid=090c9e86ee0d20ae9f560d1b0ff3cb22&units=imperial&q=Novaya Ladoga>

Processing Record 37 of set 2 | for Saldanha  
<http://api.openweathermap.org/data/2.5/weather?appid=090c9e86ee0d20ae9f560d1b0ff3cb22&units=imperial&q=Saldanha>

Processing Record 38 of set 2 | for Sandovo  
<http://api.openweathermap.org/data/2.5/weather?appid=090c9e86ee0d20ae9f560d1b0ff3cb22&units=imperial&q=Sandovo>

Processing Record 39 of set 2 | for Guerrero Negro  
<http://api.openweathermap.org/data/2.5/weather?appid=090c9e86ee0d20ae9f560d1b0ff3cb22&units=imperial&q=Guerrero Negro>

Processing Record 40 of set 2 | for Hermanus  
<http://api.openweathermap.org/data/2.5/weather?appid=090c9e86ee0d20ae9f560d1b0ff3cb22&units=imperial&q=Hermanus>

Processing Record 41 of set 2 | for Santa Cruz  
<http://api.openweathermap.org/data/2.5/weather?appid=090c9e86ee0d20ae9f560d1b0ff3cb22&units=imperial&q=Santa Cruz>

Processing Record 42 of set 2 | for Kieta  
<http://api.openweathermap.org/data/2.5/weather?appid=090c9e86ee0d20ae9f560d1b0ff3cb22&units=imperial&q=Kieta>

Processing Record 43 of set 2 | for Arvika  
<http://api.openweathermap.org/data/2.5/weather?appid=090c9e86ee0d20ae9f560d1b0ff3cb22&units=imperial&q=Arvika>

Processing Record 44 of set 2 | for Puerto Ayora  
<http://api.openweathermap.org/data/2.5/weather?appid=090c9e86ee0d20ae9f560d1b0ff3cb22&units=imperial&q=Puerto Ayora>

Processing Record 45 of set 2 | for Yellowknife  
<http://api.openweathermap.org/data/2.5/weather?appid=090c9e86ee0d20ae9f560d1b0ff3cb22&units=imperial&q=Yellowknife>

Processing Record 46 of set 2 | for Hays  
<http://api.openweathermap.org/data/2.5/weather?appid=090c9e86ee0d20ae9f560d1b0ff3cb22&units=imperial&q=Hays>

Processing Record 47 of set 2 | for San Andres  
<http://api.openweathermap.org/data/2.5/weather?appid=090c9e86ee0d20ae9f560d1b0ff3cb22&units=imperial&q=San Andres>

Processing Record 48 of set 2 | for Hobyo  
<http://api.openweathermap.org/data/2.5/weather?appid=090c9e86ee0d20ae9f560d1b0ff3cb22&units=imperial&q=Hobyo>

Processing Record 49 of set 2 | for Airai  
<http://api.openweathermap.org/data/2.5/weather?appid=090c9e86ee0d20ae9f560d1b0ff3cb22&units=imperial&q=Airai>

Processing Record 50 of set 2 | for Victoria  
<http://api.openweathermap.org/data/2.5/weather?appid=090c9e86ee0d20ae9f560d1b0ff3cb22&units=imperial&q=Victoria>

Processing Record 1 of set 3 | for Hermanus  
<http://api.openweathermap.org/data/2.5/weather?appid=090c9e86ee0d20ae9f560d1b0ff3cb22&units=imperial&q=Hermanus>

Processing Record 2 of set 3 | for Rikitea  
<http://api.openweathermap.org/data/2.5/weather?appid=090c9e86ee0d20ae9f560d1b0ff3cb22&units=imperial&q=Rikitea>

Processing Record 3 of set 3 | for Hervey Bay  
<http://api.openweathermap.org/data/2.5/weather?appid=090c9e86ee0d20ae9f560d1b0ff3cb22&units=imperial&q=Hervey Bay>

Processing Record 4 of set 3 | for Grindavik  
<http://api.openweathermap.org/data/2.5/weather?appid=090c9e86ee0d20ae9f560d1b0ff3cb22&units=imperial&q=Grindavik>

Processing Record 5 of set 3 | for Rikitea  
<http://api.openweathermap.org/data/2.5/weather?appid=090c9e86ee0d20ae9f560d1b0ff3cb22&units=imperial&q=Rikitea>

Processing Record 6 of set 3 | for Makakilo City  
<http://api.openweathermap.org/data/2.5/weather?appid=090c9e86ee0d20ae9f560d1b0ff3cb22&units=imperial&q=Makakilo City>

Processing Record 7 of set 3 | for Thompson  
<http://api.openweathermap.org/data/2.5/weather?appid=090c9e86ee0d20ae9f560d1b0ff3cb22&units=imperial&q=Thompson>

Processing Record 8 of set 3 | for Zhangjiakou  
<http://api.openweathermap.org/data/2.5/weather?appid=090c9e86ee0d20ae9f560d1b0ff3cb22&units=imperial&q=Zhangjiakou>

Processing Record 9 of set 3 | for Port Alfred  
<http://api.openweathermap.org/data/2.5/weather?appid=090c9e86ee0d20ae9f560d1b0ff3cb22&units=imperial&q=Port Alfred>

Processing Record 10 of set 3 | for Butaritari  
<http://api.openweathermap.org/data/2.5/weather?appid=090c9e86ee0d20ae9f560d1b0ff3cb22&units=imperial&q=Butaritari>

Processing Record 11 of set 3 | for Yellowknife  
<http://api.openweathermap.org/data/2.5/weather?appid=090c9e86ee0d20ae9f560d1b0ff3cb22&units=imperial&q=Yellowknife>

Processing Record 12 of set 3 | for Zadar  
<http://api.openweathermap.org/data/2.5/weather?appid=090c9e86ee0d20ae9f560d1b0ff3cb22&units=imperial&q=Zadar>

Processing Record 13 of set 3 | for Praia Da Vitoria  
<http://api.openweathermap.org/data/2.5/weather?appid=090c9e86ee0d20ae9f560d1b0ff3cb22&units=imperial&q=Praia Da Vitoria>

Processing Record 14 of set 3 | for Iquique  
<http://api.openweathermap.org/data/2.5/weather?appid=090c9e86ee0d20ae9f560d1b0ff3cb22&units=imperial&q=Iquique>

Processing Record 15 of set 3 | for Hithadhoo  
<http://api.openweathermap.org/data/2.5/weather?appid=090c9e86ee0d20ae9f560d1b0ff3cb22&units=imperial&q=Hithadhoo>

Processing Record 16 of set 3 | for Hobart  
<http://api.openweathermap.org/data/2.5/weather?appid=090c9e86ee0d20ae9f560d1b0ff3cb22&units=imperial&q=Hobart>

Processing Record 17 of set 3 | for Mataura  
<http://api.openweathermap.org/data/2.5/weather?appid=090c9e86ee0d20ae9f560d1b0ff3cb22&units=imperial&q=Mataura>

Processing Record 18 of set 3 | for Victoria  
<http://api.openweathermap.org/data/2.5/weather?appid=090c9e86ee0d20ae9f560d1b0ff3cb22&units=imperial&q=Victoria>

Processing Record 19 of set 3 | for Wagga Wagga  
<http://api.openweathermap.org/data/2.5/weather?appid=090c9e86ee0d20ae9f560d1b0ff3cb22&units=imperial&q=Wagga Wagga>

Processing Record 20 of set 3 | for Anchorage  
<http://api.openweathermap.org/data/2.5/weather?appid=090c9e86ee0d20ae9f560d1b0ff3cb22&units=imperial&q=Anchorage>

Processing Record 21 of set 3 | for Khatanga  
<http://api.openweathermap.org/data/2.5/weather?appid=090c9e86ee0d20ae9f560d1b0ff3cb22&units=imperial&q=Khatanga>

Processing Record 22 of set 3 | for Huarmey  
<http://api.openweathermap.org/data/2.5/weather?appid=090c9e86ee0d20ae9f560d1b0ff3cb22&units=imperial&q=Huarmey>

Processing Record 23 of set 3 | for Gayny  
<http://api.openweathermap.org/data/2.5/weather?appid=090c9e86ee0d20ae9f560d1b0ff3cb22&units=imperial&q=Gayny>

Processing Record 24 of set 3 | for Luderitz  
<http://api.openweathermap.org/data/2.5/weather?appid=090c9e86ee0d20ae9f560d1b0ff3cb22&units=imperial&q=Luderitz>

Processing Record 25 of set 3 | for Port Alfred  
<http://api.openweathermap.org/data/2.5/weather?appid=090c9e86ee0d20ae9f560d1b0ff3cb22&units=imperial&q=Port Alfred>

Processing Record 26 of set 3 | for Ribeira Grande  
<http://api.openweathermap.org/data/2.5/weather?appid=090c9e86ee0d20ae9f560d1b0ff3cb22&units=imperial&q=Ribeira Grande>

Processing Record 27 of set 3 | for Punta Cardon  
<http://api.openweathermap.org/data/2.5/weather?appid=090c9e86ee0d20ae9f560d1b0ff3cb22&units=imperial&q=Punta Cardon>

Processing Record 28 of set 3 | for Lawton  
<http://api.openweathermap.org/data/2.5/weather?appid=090c9e86ee0d20ae9f560d1b0ff3cb22&units=imperial&q=Lawton>

Processing Record 29 of set 3 | for Kloulklubed  
<http://api.openweathermap.org/data/2.5/weather?appid=090c9e86ee0d20ae9f560d1b0ff3cb22&units=imperial&q=Kloulklubed>

Processing Record 30 of set 3 | for Punta Arenas  
<http://api.openweathermap.org/data/2.5/weather?appid=090c9e86ee0d20ae9f560d1b0ff3cb22&units=imperial&q=Punta Arenas>

Processing Record 31 of set 3 | for Khatanga  
<http://api.openweathermap.org/data/2.5/weather?appid=090c9e86ee0d20ae9f560d1b0ff3cb22&units=imperial&q=Khatanga>

Processing Record 32 of set 3 | for Avarua  
<http://api.openweathermap.org/data/2.5/weather?appid=090c9e86ee0d20ae9f560d1b0ff3cb22&units=imperial&q=Avarua>

Processing Record 33 of set 3 | for Hermanus  
<http://api.openweathermap.org/data/2.5/weather?appid=090c9e86ee0d20ae9f560d1b0ff3cb22&units=imperial&q=Hermanus>

Processing Record 34 of set 3 | for Rikitea  
<http://api.openweathermap.org/data/2.5/weather?appid=090c9e86ee0d20ae9f560d1b0ff3cb22&units=imperial&q=Rikitea>

Processing Record 35 of set 3 | for East London  
<http://api.openweathermap.org/data/2.5/weather?appid=090c9e86ee0d20ae9f560d1b0ff3cb22&units=imperial&q=East London>

Processing Record 36 of set 3 | for Kapaa  
<http://api.openweathermap.org/data/2.5/weather?appid=090c9e86ee0d20ae9f560d1b0ff3cb22&units=imperial&q=Kapaa>

Processing Record 37 of set 3 | for Punta Arenas  
<http://api.openweathermap.org/data/2.5/weather?appid=090c9e86ee0d20ae9f560d1b0ff3cb22&units=imperial&q=Punta Arenas>

Processing Record 38 of set 3 | for Jieshi  
<http://api.openweathermap.org/data/2.5/weather?appid=090c9e86ee0d20ae9f560d1b0ff3cb22&units=imperial&q=Jieshi>

Processing Record 39 of set 3 | for Mataura  
<http://api.openweathermap.org/data/2.5/weather?appid=090c9e86ee0d20ae9f560d1b0ff3cb22&units=imperial&q=Mataura>

Processing Record 40 of set 3 | for Avarua  
<http://api.openweathermap.org/data/2.5/weather?appid=090c9e86ee0d20ae9f560d1b0ff3cb22&units=imperial&q=Avarua>

Processing Record 41 of set 3 | for Ancud  
<http://api.openweathermap.org/data/2.5/weather?appid=090c9e86ee0d20ae9f560d1b0ff3cb22&units=imperial&q=Ancud>

Processing Record 42 of set 3 | for Tuktoyaktuk  
<http://api.openweathermap.org/data/2.5/weather?appid=090c9e86ee0d20ae9f560d1b0ff3cb22&units=imperial&q=Tuktoyaktuk>

Processing Record 43 of set 3 | for Chapada Dos Guimaraes  
<http://api.openweathermap.org/data/2.5/weather?appid=090c9e86ee0d20ae9f560d1b0ff3cb22&units=imperial&q=Chapada Dos Guimaraes>

Processing Record 44 of set 3 | for Carnarvon  
<http://api.openweathermap.org/data/2.5/weather?appid=090c9e86ee0d20ae9f560d1b0ff3cb22&units=imperial&q=Carnarvon>

Processing Record 45 of set 3 | for Chivolo  
<http://api.openweathermap.org/data/2.5/weather?appid=090c9e86ee0d20ae9f560d1b0ff3cb22&units=imperial&q=Chivolo>

Processing Record 46 of set 3 | for Vire  
<http://api.openweathermap.org/data/2.5/weather?appid=090c9e86ee0d20ae9f560d1b0ff3cb22&units=imperial&q=Vire>

Processing Record 47 of set 3 | for Qaanaaq  
<http://api.openweathermap.org/data/2.5/weather?appid=090c9e86ee0d20ae9f560d1b0ff3cb22&units=imperial&q=Qaanaaq>

Processing Record 48 of set 3 | for Taoudenni  
<http://api.openweathermap.org/data/2.5/weather?appid=090c9e86ee0d20ae9f560d1b0ff3cb22&units=imperial&q=Taoudenni>

Processing Record 49 of set 3 | for Mataura  
<http://api.openweathermap.org/data/2.5/weather?appid=090c9e86ee0d20ae9f560d1b0ff3cb22&units=imperial&q=Mataura>

Processing Record 50 of set 3 | for Iqaluit  
<http://api.openweathermap.org/data/2.5/weather?appid=090c9e86ee0d20ae9f560d1b0ff3cb22&units=imperial&q=Iqaluit>

Processing Record 1 of set 4 | for Tokur  
<http://api.openweathermap.org/data/2.5/weather?appid=090c9e86ee0d20ae9f560d1b0ff3cb22&units=imperial&q=Tokur>

Processing Record 2 of set 4 | for Ushuaia  
<http://api.openweathermap.org/data/2.5/weather?appid=090c9e86ee0d20ae9f560d1b0ff3cb22&units=imperial&q=Ushuaia>

Processing Record 3 of set 4 | for Kruisfontein  
<http://api.openweathermap.org/data/2.5/weather?appid=090c9e86ee0d20ae9f560d1b0ff3cb22&units=imperial&q=Kruisfontein>

Processing Record 4 of set 4 | for Hambantota  
<http://api.openweathermap.org/data/2.5/weather?appid=090c9e86ee0d20ae9f560d1b0ff3cb22&units=imperial&q=Hambantota>

Processing Record 5 of set 4 | for Ushuaia  
<http://api.openweathermap.org/data/2.5/weather?appid=090c9e86ee0d20ae9f560d1b0ff3cb22&units=imperial&q=Ushuaia>

Processing Record 6 of set 4 | for Boa Vista  
<http://api.openweathermap.org/data/2.5/weather?appid=090c9e86ee0d20ae9f560d1b0ff3cb22&units=imperial&q=Boa Vista>

Processing Record 7 of set 4 | for Chokurdakh  
<http://api.openweathermap.org/data/2.5/weather?appid=090c9e86ee0d20ae9f560d1b0ff3cb22&units=imperial&q=Chokurdakh>

Processing Record 8 of set 4 | for Eirunepe  
<http://api.openweathermap.org/data/2.5/weather?appid=090c9e86ee0d20ae9f560d1b0ff3cb22&units=imperial&q=Eirunepe>

Processing Record 9 of set 4 | for Cape Town  
<http://api.openweathermap.org/data/2.5/weather?appid=090c9e86ee0d20ae9f560d1b0ff3cb22&units=imperial&q=Cape Town>

Processing Record 10 of set 4 | for Atuona  
<http://api.openweathermap.org/data/2.5/weather?appid=090c9e86ee0d20ae9f560d1b0ff3cb22&units=imperial&q=Atuona>

Processing Record 11 of set 4 | for Chapais  
<http://api.openweathermap.org/data/2.5/weather?appid=090c9e86ee0d20ae9f560d1b0ff3cb22&units=imperial&q=Chapais>

Processing Record 12 of set 4 | for Ushuaia  
<http://api.openweathermap.org/data/2.5/weather?appid=090c9e86ee0d20ae9f560d1b0ff3cb22&units=imperial&q=Ushuaia>

Processing Record 13 of set 4 | for Nikolskoye  
<http://api.openweathermap.org/data/2.5/weather?appid=090c9e86ee0d20ae9f560d1b0ff3cb22&units=imperial&q=Nikolskoye>

Processing Record 14 of set 4 | for Jaguaruaiva  
<http://api.openweathermap.org/data/2.5/weather?appid=090c9e86ee0d20ae9f560d1b0ff3cb22&units=imperial&q=Jaguaruaiva>

Processing Record 15 of set 4 | for Thompson  
<http://api.openweathermap.org/data/2.5/weather?appid=090c9e86ee0d20ae9f560d1b0ff3cb22&units=imperial&q=Thompson>

Processing Record 16 of set 4 | for Kruisfontein  
<http://api.openweathermap.org/data/2.5/weather?appid=090c9e86ee0d20ae9f560d1b0ff3cb22&units=imperial&q=Kruisfontein>

Processing Record 17 of set 4 | for Marsh Harbour  
<http://api.openweathermap.org/data/2.5/weather?appid=090c9e86ee0d20ae9f560d1b0ff3cb22&units=imperial&q=Marsh Harbour>

Processing Record 18 of set 4 | for Puerto Ayora  
<http://api.openweathermap.org/data/2.5/weather?appid=090c9e86ee0d20ae9f560d1b0ff3cb22&units=imperial&q=Puerto Ayora>

Processing Record 19 of set 4 | for Jambi  
<http://api.openweathermap.org/data/2.5/weather?appid=090c9e86ee0d20ae9f560d1b0ff3cb22&units=imperial&q=Jambi>

Processing Record 20 of set 4 | for Mgandu  
<http://api.openweathermap.org/data/2.5/weather?appid=090c9e86ee0d20ae9f560d1b0ff3cb22&units=imperial&q=Mgandu>

Processing Record 21 of set 4 | for Lorengau  
<http://api.openweathermap.org/data/2.5/weather?appid=090c9e86ee0d20ae9f560d1b0ff3cb22&units=imperial&q=Lorengau>

Processing Record 22 of set 4 | for Rikitea  
<http://api.openweathermap.org/data/2.5/weather?appid=090c9e86ee0d20ae9f560d1b0ff3cb22&units=imperial&q=Rikitea>

Processing Record 23 of set 4 | for Mataura  
<http://api.openweathermap.org/data/2.5/weather?appid=090c9e86ee0d20ae9f560d1b0ff3cb22&units=imperial&q=Mataura>

Processing Record 24 of set 4 | for Qaanaaq  
<http://api.openweathermap.org/data/2.5/weather?appid=090c9e86ee0d20ae9f560d1b0ff3cb22&units=imperial&q=Qaanaaq>

Processing Record 25 of set 4 | for El Vigia  
<http://api.openweathermap.org/data/2.5/weather?appid=090c9e86ee0d20ae9f560d1b0ff3cb22&units=imperial&q=El Vigia>

Processing Record 26 of set 4 | for Tuktoyaktuk  
<http://api.openweathermap.org/data/2.5/weather?appid=090c9e86ee0d20ae9f560d1b0ff3cb22&units=imperial&q=Tuktoyaktuk>

Processing Record 27 of set 4 | for Fairbanks  
<http://api.openweathermap.org/data/2.5/weather?appid=090c9e86ee0d20ae9f560d1b0ff3cb22&units=imperial&q=Fairbanks>

Processing Record 28 of set 4 | for Piacabucu  
<http://api.openweathermap.org/data/2.5/weather?appid=090c9e86ee0d20ae9f560d1b0ff3cb22&units=imperial&q=Piacabucu>

Processing Record 29 of set 4 | for Busselton  
<http://api.openweathermap.org/data/2.5/weather?appid=090c9e86ee0d20ae9f560d1b0ff3cb22&units=imperial&q=Busselton>

Processing Record 30 of set 4 | for Cape Town  
<http://api.openweathermap.org/data/2.5/weather?appid=090c9e86ee0d20ae9f560d1b0ff3cb22&units=imperial&q=Cape Town>

Processing Record 31 of set 4 | for Cidreira  
<http://api.openweathermap.org/data/2.5/weather?appid=090c9e86ee0d20ae9f560d1b0ff3cb22&units=imperial&q=Cidreira>

Processing Record 32 of set 4 | for Lebu  
<http://api.openweathermap.org/data/2.5/weather?appid=090c9e86ee0d20ae9f560d1b0ff3cb22&units=imperial&q=Lebu>

Processing Record 33 of set 4 | for Luderitz  
<http://api.openweathermap.org/data/2.5/weather?appid=090c9e86ee0d20ae9f560d1b0ff3cb22&units=imperial&q=Luderitz>

Processing Record 34 of set 4 | for Upernavik  
<http://api.openweathermap.org/data/2.5/weather?appid=090c9e86ee0d20ae9f560d1b0ff3cb22&units=imperial&q=Upernavik>

Processing Record 35 of set 4 | for San Lazaro  
<http://api.openweathermap.org/data/2.5/weather?appid=090c9e86ee0d20ae9f560d1b0ff3cb22&units=imperial&q=San Lazaro>

Processing Record 36 of set 4 | for Ribeira Grande  
<http://api.openweathermap.org/data/2.5/weather?appid=090c9e86ee0d20ae9f560d1b0ff3cb22&units=imperial&q=Ribeira Grande>

Processing Record 37 of set 4 | for Rikitea  
<http://api.openweathermap.org/data/2.5/weather?appid=090c9e86ee0d20ae9f560d1b0ff3cb22&units=imperial&q=Rikitea>

Processing Record 38 of set 4 | for Longyearbyen  
<http://api.openweathermap.org/data/2.5/weather?appid=090c9e86ee0d20ae9f560d1b0ff3cb22&units=imperial&q=Longyearbyen>

Processing Record 39 of set 4 | for Iracoubo  
<http://api.openweathermap.org/data/2.5/weather?appid=090c9e86ee0d20ae9f560d1b0ff3cb22&units=imperial&q=Iracoubo>

Processing Record 40 of set 4 | for Ushuaia  
<http://api.openweathermap.org/data/2.5/weather?appid=090c9e86ee0d20ae9f560d1b0ff3cb22&units=imperial&q=Ushuaia>

Processing Record 41 of set 4 | for Cidreira  
<http://api.openweathermap.org/data/2.5/weather?appid=090c9e86ee0d20ae9f560d1b0ff3cb22&units=imperial&q=Cidreira>

Processing Record 42 of set 4 | for Florianopolis  
<http://api.openweathermap.org/data/2.5/weather?appid=090c9e86ee0d20ae9f560d1b0ff3cb22&units=imperial&q=Florianopolis>

Processing Record 43 of set 4 | for Minbu  
<http://api.openweathermap.org/data/2.5/weather?appid=090c9e86ee0d20ae9f560d1b0ff3cb22&units=imperial&q=Minbu>

Processing Record 44 of set 4 | for Puerto Ayora  
<http://api.openweathermap.org/data/2.5/weather?appid=090c9e86ee0d20ae9f560d1b0ff3cb22&units=imperial&q=Puerto Ayora>

Processing Record 45 of set 4 | for Qaanaaq  
<http://api.openweathermap.org/data/2.5/weather?appid=090c9e86ee0d20ae9f560d1b0ff3cb22&units=imperial&q=Qaanaaq>

Processing Record 46 of set 4 | for Kavaratti  
<http://api.openweathermap.org/data/2.5/weather?appid=090c9e86ee0d20ae9f560d1b0ff3cb22&units=imperial&q=Kavaratti>

Processing Record 47 of set 4 | for Pevek  
<http://api.openweathermap.org/data/2.5/weather?appid=090c9e86ee0d20ae9f560d1b0ff3cb22&units=imperial&q=Pevek>

Processing Record 48 of set 4 | for Flin Flon  
<http://api.openweathermap.org/data/2.5/weather?appid=090c9e86ee0d20ae9f560d1b0ff3cb22&units=imperial&q=Flin Flon>

Processing Record 49 of set 4 | for Siauliai  
<http://api.openweathermap.org/data/2.5/weather?appid=090c9e86ee0d20ae9f560d1b0ff3cb22&units=imperial&q=Siauliai>

Processing Record 50 of set 4 | for Victoria  
<http://api.openweathermap.org/data/2.5/weather?appid=090c9e86ee0d20ae9f560d1b0ff3cb22&units=imperial&q=Victoria>

Processing Record 1 of set 5 | for Teshie  
<http://api.openweathermap.org/data/2.5/weather?appid=090c9e86ee0d20ae9f560d1b0ff3cb22&units=imperial&q=Teshie>

Processing Record 2 of set 5 | for Constitucion  
<http://api.openweathermap.org/data/2.5/weather?appid=090c9e86ee0d20ae9f560d1b0ff3cb22&units=imperial&q=Constitucion>

Processing Record 3 of set 5 | for Hermanus  
<http://api.openweathermap.org/data/2.5/weather?appid=090c9e86ee0d20ae9f560d1b0ff3cb22&units=imperial&q=Hermanus>

Processing Record 4 of set 5 | for Saint George  
<http://api.openweathermap.org/data/2.5/weather?appid=090c9e86ee0d20ae9f560d1b0ff3cb22&units=imperial&q=Saint George>

Processing Record 5 of set 5 | for Waterloo  
<http://api.openweathermap.org/data/2.5/weather?appid=090c9e86ee0d20ae9f560d1b0ff3cb22&units=imperial&q=Waterloo>

Processing Record 6 of set 5 | for Makakilo City  
<http://api.openweathermap.org/data/2.5/weather?appid=090c9e86ee0d20ae9f560d1b0ff3cb22&units=imperial&q=Makakilo City>

Processing Record 7 of set 5 | for Sao Joao Da Barra  
<http://api.openweathermap.org/data/2.5/weather?appid=090c9e86ee0d20ae9f560d1b0ff3cb22&units=imperial&q=Sao Joao Da Barra>

Processing Record 8 of set 5 | for Almaznyy  
<http://api.openweathermap.org/data/2.5/weather?appid=090c9e86ee0d20ae9f560d1b0ff3cb22&units=imperial&q=Almaznyy>

Processing Record 9 of set 5 | for Castro  
<http://api.openweathermap.org/data/2.5/weather?appid=090c9e86ee0d20ae9f560d1b0ff3cb22&units=imperial&q=Castro>

Processing Record 10 of set 5 | for Hobart  
<http://api.openweathermap.org/data/2.5/weather?appid=090c9e86ee0d20ae9f560d1b0ff3cb22&units=imperial&q=Hobart>

Processing Record 11 of set 5 | for Yulara  
<http://api.openweathermap.org/data/2.5/weather?appid=090c9e86ee0d20ae9f560d1b0ff3cb22&units=imperial&q=Yulara>

Processing Record 12 of set 5 | for Rikitea  
<http://api.openweathermap.org/data/2.5/weather?appid=090c9e86ee0d20ae9f560d1b0ff3cb22&units=imperial&q=Rikitea>

Processing Record 13 of set 5 | for Rikitea  
<http://api.openweathermap.org/data/2.5/weather?appid=090c9e86ee0d20ae9f560d1b0ff3cb22&units=imperial&q=Rikitea>

Processing Record 14 of set 5 | for Busselton  
<http://api.openweathermap.org/data/2.5/weather?appid=090c9e86ee0d20ae9f560d1b0ff3cb22&units=imperial&q=Busselton>

Processing Record 15 of set 5 | for Hilo  
<http://api.openweathermap.org/data/2.5/weather?appid=090c9e86ee0d20ae9f560d1b0ff3cb22&units=imperial&q=Hilo>



Processing Record 16 of set 5 | for Port Hardy  
[http://api.openweathermap.org/data/2.5/weather?appid=090c9e86ee0d20ae9f560d1b0ff3cb22&units=imperial&q=Port Hardy](http://api.openweathermap.org/data/2.5/weather?appid=090c9e86ee0d20ae9f560d1b0ff3cb22&units=imperial&q=Port%20Hardy)

Processing Record 17 of set 5 | for Ushuaia  
<http://api.openweathermap.org/data/2.5/weather?appid=090c9e86ee0d20ae9f560d1b0ff3cb22&units=imperial&q=Ushuaia>

Processing Record 18 of set 5 | for New Norfolk  
[http://api.openweathermap.org/data/2.5/weather?appid=090c9e86ee0d20ae9f560d1b0ff3cb22&units=imperial&q=New Norfolk](http://api.openweathermap.org/data/2.5/weather?appid=090c9e86ee0d20ae9f560d1b0ff3cb22&units=imperial&q=New%20Norfolk)

Processing Record 19 of set 5 | for Barrow  
<http://api.openweathermap.org/data/2.5/weather?appid=090c9e86ee0d20ae9f560d1b0ff3cb22&units=imperial&q=Barrow>

Processing Record 20 of set 5 | for Tasiilaq  
<http://api.openweathermap.org/data/2.5/weather?appid=090c9e86ee0d20ae9f560d1b0ff3cb22&units=imperial&q=Tasiilaq>

Processing Record 21 of set 5 | for Fare  
<http://api.openweathermap.org/data/2.5/weather?appid=090c9e86ee0d20ae9f560d1b0ff3cb22&units=imperial&q=Fare>

Processing Record 22 of set 5 | for Kipini  
<http://api.openweathermap.org/data/2.5/weather?appid=090c9e86ee0d20ae9f560d1b0ff3cb22&units=imperial&q=Kipini>

Processing Record 23 of set 5 | for Ribeira Grande  
[http://api.openweathermap.org/data/2.5/weather?appid=090c9e86ee0d20ae9f560d1b0ff3cb22&units=imperial&q=Ribeira Grande](http://api.openweathermap.org/data/2.5/weather?appid=090c9e86ee0d20ae9f560d1b0ff3cb22&units=imperial&q=Ribeira%20Grande)

Processing Record 24 of set 5 | for Punta Arenas  
[http://api.openweathermap.org/data/2.5/weather?appid=090c9e86ee0d20ae9f560d1b0ff3cb22&units=imperial&q=Punta Arenas](http://api.openweathermap.org/data/2.5/weather?appid=090c9e86ee0d20ae9f560d1b0ff3cb22&units=imperial&q=Punta%20Arenas)

Processing Record 25 of set 5 | for Tuktoyaktuk  
<http://api.openweathermap.org/data/2.5/weather?appid=090c9e86ee0d20ae9f560d1b0ff3cb22&units=imperial&q=Tuktoyaktuk>

Processing Record 26 of set 5 | for Hithadhoo  
<http://api.openweathermap.org/data/2.5/weather?appid=090c9e86ee0d20ae9f560d1b0ff3cb22&units=imperial&q=Hithadhoo>

Processing Record 27 of set 5 | for Yellowknife  
<http://api.openweathermap.org/data/2.5/weather?appid=090c9e86ee0d20ae9f560d1b0ff3cb22&units=imperial&q=Yellowknife>

Processing Record 28 of set 5 | for Leshukonskoye  
<http://api.openweathermap.org/data/2.5/weather?appid=090c9e86ee0d20ae9f560d1b0ff3cb22&units=imperial&q=Leshukonskoye>

Processing Record 29 of set 5 | for Derzhavinsk  
<http://api.openweathermap.org/data/2.5/weather?appid=090c9e86ee0d20ae9f560d1b0ff3cb22&units=imperial&q=Derzhavinsk>

Processing Record 30 of set 5 | for East London  
[http://api.openweathermap.org/data/2.5/weather?appid=090c9e86ee0d20ae9f560d1b0ff3cb22&units=imperial&q=East London](http://api.openweathermap.org/data/2.5/weather?appid=090c9e86ee0d20ae9f560d1b0ff3cb22&units=imperial&q=East%20London)

Processing Record 31 of set 5 | for Port Lincoln  
[http://api.openweathermap.org/data/2.5/weather?appid=090c9e86ee0d20ae9f560d1b0ff3cb22&units=imperial&q=Port Lincoln](http://api.openweathermap.org/data/2.5/weather?appid=090c9e86ee0d20ae9f560d1b0ff3cb22&units=imperial&q=Port%20Lincoln)

Processing Record 32 of set 5 | for Labuhan  
<http://api.openweathermap.org/data/2.5/weather?appid=090c9e86ee0d20ae9f560d1b0ff3cb22&units=imperial&q=Labuhan>

Processing Record 33 of set 5 | for Sungaipenuh  
<http://api.openweathermap.org/data/2.5/weather?appid=090c9e86ee0d20ae9f560d1b0ff3cb22&units=imperial&q=Sungaipenuh>

Processing Record 34 of set 5 | for Ushuaia  
<http://api.openweathermap.org/data/2.5/weather?appid=090c9e86ee0d20ae9f560d1b0ff3cb22&units=imperial&q=Ushuaia>

Processing Record 35 of set 5 | for Guerrero Negro  
<http://api.openweathermap.org/data/2.5/weather?appid=090c9e86ee0d20ae9f560d1b0ff3cb22&units=imperial&q=Guerrero Negro>

Processing Record 36 of set 5 | for Starkville  
<http://api.openweathermap.org/data/2.5/weather?appid=090c9e86ee0d20ae9f560d1b0ff3cb22&units=imperial&q=Starkville>

Processing Record 37 of set 5 | for Saskylakh  
<http://api.openweathermap.org/data/2.5/weather?appid=090c9e86ee0d20ae9f560d1b0ff3cb22&units=imperial&q=Saskylakh>

Processing Record 38 of set 5 | for Yerbogachen  
<http://api.openweathermap.org/data/2.5/weather?appid=090c9e86ee0d20ae9f560d1b0ff3cb22&units=imperial&q=Yerbogachen>

Processing Record 39 of set 5 | for Chuy  
<http://api.openweathermap.org/data/2.5/weather?appid=090c9e86ee0d20ae9f560d1b0ff3cb22&units=imperial&q=Chuy>

Processing Record 40 of set 5 | for Muros  
<http://api.openweathermap.org/data/2.5/weather?appid=090c9e86ee0d20ae9f560d1b0ff3cb22&units=imperial&q=Muros>

Processing Record 41 of set 5 | for Coahuayana  
<http://api.openweathermap.org/data/2.5/weather?appid=090c9e86ee0d20ae9f560d1b0ff3cb22&units=imperial&q=Coahuayana>

Processing Record 42 of set 5 | for Ushuaia  
<http://api.openweathermap.org/data/2.5/weather?appid=090c9e86ee0d20ae9f560d1b0ff3cb22&units=imperial&q=Ushuaia>

Processing Record 43 of set 5 | for Carnarvon  
<http://api.openweathermap.org/data/2.5/weather?appid=090c9e86ee0d20ae9f560d1b0ff3cb22&units=imperial&q=Carnarvon>

Processing Record 44 of set 5 | for Bonavista  
<http://api.openweathermap.org/data/2.5/weather?appid=090c9e86ee0d20ae9f560d1b0ff3cb22&units=imperial&q=Bonavista>

Processing Record 45 of set 5 | for Henties Bay  
<http://api.openweathermap.org/data/2.5/weather?appid=090c9e86ee0d20ae9f560d1b0ff3cb22&units=imperial&q=Henties Bay>

Processing Record 46 of set 5 | for Merritt Island  
<http://api.openweathermap.org/data/2.5/weather?appid=090c9e86ee0d20ae9f560d1b0ff3cb22&units=imperial&q=Merritt Island>

Processing Record 47 of set 5 | for Kualakapuas  
<http://api.openweathermap.org/data/2.5/weather?appid=090c9e86ee0d20ae9f560d1b0ff3cb22&units=imperial&q=Kualakapuas>

Processing Record 48 of set 5 | for Graaff-Reinet  
<http://api.openweathermap.org/data/2.5/weather?appid=090c9e86ee0d20ae9f560d1b0ff3cb22&units=imperial&q=Graaff-Reinet>

Processing Record 49 of set 5 | for Punta Arenas  
<http://api.openweathermap.org/data/2.5/weather?appid=090c9e86ee0d20ae9f560d1b0ff3cb22&units=imperial&q=Punta Arenas>

Processing Record 50 of set 5 | for Punta Arenas  
<http://api.openweathermap.org/data/2.5/weather?appid=090c9e86ee0d20ae9f560d1b0ff3cb22&units=imperial&q=Punta Arenas>

Processing Record 1 of set 6 | for New Norfolk  
<http://api.openweathermap.org/data/2.5/weather?appid=090c9e86ee0d20ae9f560d1b0ff3cb22&units=imperial&q=New Norfolk>

Processing Record 2 of set 6 | for Albany  
<http://api.openweathermap.org/data/2.5/weather?appid=090c9e86ee0d20ae9f560d1b0ff3cb22&units=imperial&q=Albany>

Processing Record 3 of set 6 | for Jumla  
<http://api.openweathermap.org/data/2.5/weather?appid=090c9e86ee0d20ae9f560d1b0ff3cb22&units=imperial&q=Jumla>

Processing Record 4 of set 6 | for Ambon  
<http://api.openweathermap.org/data/2.5/weather?appid=090c9e86ee0d20ae9f560d1b0ff3cb22&units=imperial&q=Ambon>

Processing Record 5 of set 6 | for Guarapari  
<http://api.openweathermap.org/data/2.5/weather?appid=090c9e86ee0d20ae9f560d1b0ff3cb22&units=imperial&q=Guarapari>

Processing Record 6 of set 6 | for Albany  
<http://api.openweathermap.org/data/2.5/weather?appid=090c9e86ee0d20ae9f560d1b0ff3cb22&units=imperial&q=Albany>

Processing Record 7 of set 6 | for Baudh  
<http://api.openweathermap.org/data/2.5/weather?appid=090c9e86ee0d20ae9f560d1b0ff3cb22&units=imperial&q=Baudh>

Processing Record 8 of set 6 | for Taybad  
<http://api.openweathermap.org/data/2.5/weather?appid=090c9e86ee0d20ae9f560d1b0ff3cb22&units=imperial&q=Taybad>

Processing Record 9 of set 6 | for Hilo  
<http://api.openweathermap.org/data/2.5/weather?appid=090c9e86ee0d20ae9f560d1b0ff3cb22&units=imperial&q=Hilo>

Processing Record 10 of set 6 | for Khatanga  
<http://api.openweathermap.org/data/2.5/weather?appid=090c9e86ee0d20ae9f560d1b0ff3cb22&units=imperial&q=Khatanga>

Processing Record 11 of set 6 | for East London  
<http://api.openweathermap.org/data/2.5/weather?appid=090c9e86ee0d20ae9f560d1b0ff3cb22&units=imperial&q=East London>

Processing Record 12 of set 6 | for Mataura  
<http://api.openweathermap.org/data/2.5/weather?appid=090c9e86ee0d20ae9f560d1b0ff3cb22&units=imperial&q=Mataura>

Processing Record 13 of set 6 | for Ketchikan  
<http://api.openweathermap.org/data/2.5/weather?appid=090c9e86ee0d20ae9f560d1b0ff3cb22&units=imperial&q=Ketchikan>

Processing Record 14 of set 6 | for Borodino  
<http://api.openweathermap.org/data/2.5/weather?appid=090c9e86ee0d20ae9f560d1b0ff3cb22&units=imperial&q=Borodino>

Processing Record 15 of set 6 | for Puerto Ayora  
<http://api.openweathermap.org/data/2.5/weather?appid=090c9e86ee0d20ae9f560d1b0ff3cb22&units=imperial&q=Puerto Ayora>

Processing Record 16 of set 6 | for Ngunguru  
<http://api.openweathermap.org/data/2.5/weather?appid=090c9e86ee0d20ae9f560d1b0ff3cb22&units=imperial&q=Ngunguru>

Processing Record 17 of set 6 | for Hermanus  
<http://api.openweathermap.org/data/2.5/weather?appid=090c9e86ee0d20ae9f560d1b0ff3cb22&units=imperial&q=Hermanus>

Processing Record 18 of set 6 | for Mataura  
<http://api.openweathermap.org/data/2.5/weather?appid=090c9e86ee0d20ae9f560d1b0ff3cb22&units=imperial&q=Mataura>

Processing Record 19 of set 6 | for Abha  
<http://api.openweathermap.org/data/2.5/weather?appid=090c9e86ee0d20ae9f560d1b0ff3cb22&units=imperial&q=Abha>

Processing Record 20 of set 6 | for Laizhou  
<http://api.openweathermap.org/data/2.5/weather?appid=090c9e86ee0d20ae9f560d1b0ff3cb22&units=imperial&q=Laizhou>

Processing Record 21 of set 6 | for Ushuaia  
<http://api.openweathermap.org/data/2.5/weather?appid=090c9e86ee0d20ae9f560d1b0ff3cb22&units=imperial&q=Ushuaia>

Processing Record 22 of set 6 | for Morehead  
<http://api.openweathermap.org/data/2.5/weather?appid=090c9e86ee0d20ae9f560d1b0ff3cb22&units=imperial&q=Morehead>

Processing Record 23 of set 6 | for Nikolskoye  
<http://api.openweathermap.org/data/2.5/weather?appid=090c9e86ee0d20ae9f560d1b0ff3cb22&units=imperial&q=Nikolskoye>

Processing Record 24 of set 6 | for Saskylakh  
<http://api.openweathermap.org/data/2.5/weather?appid=090c9e86ee0d20ae9f560d1b0ff3cb22&units=imperial&q=Saskylakh>

Processing Record 25 of set 6 | for Ushuaia  
<http://api.openweathermap.org/data/2.5/weather?appid=090c9e86ee0d20ae9f560d1b0ff3cb22&units=imperial&q=Ushuaia>

Processing Record 26 of set 6 | for Michigan City  
<http://api.openweathermap.org/data/2.5/weather?appid=090c9e86ee0d20ae9f560d1b0ff3cb22&units=imperial&q=Michigan City>

Processing Record 27 of set 6 | for Saldanha  
<http://api.openweathermap.org/data/2.5/weather?appid=090c9e86ee0d20ae9f560d1b0ff3cb22&units=imperial&q=Saldanha>

Processing Record 28 of set 6 | for Qaanaaq  
<http://api.openweathermap.org/data/2.5/weather?appid=090c9e86ee0d20ae9f560d1b0ff3cb22&units=imperial&q=Qaanaaq>

Processing Record 29 of set 6 | for Tessalit  
<http://api.openweathermap.org/data/2.5/weather?appid=090c9e86ee0d20ae9f560d1b0ff3cb22&units=imperial&q=Tessalit>

Processing Record 30 of set 6 | for Yulara  
<http://api.openweathermap.org/data/2.5/weather?appid=090c9e86ee0d20ae9f560d1b0ff3cb22&units=imperial&q=Yulara>

Processing Record 31 of set 6 | for Mar Del Plata  
<http://api.openweathermap.org/data/2.5/weather?appid=090c9e86ee0d20ae9f560d1b0ff3cb22&units=imperial&q=Mar Del Plata>

Processing Record 32 of set 6 | for Necochea  
<http://api.openweathermap.org/data/2.5/weather?appid=090c9e86ee0d20ae9f560d1b0ff3cb22&units=imperial&q=Necochea>

Processing Record 33 of set 6 | for Kapaa  
<http://api.openweathermap.org/data/2.5/weather?appid=090c9e86ee0d20ae9f560d1b0ff3cb22&units=imperial&q=Kapaa>

Processing Record 34 of set 6 | for Sinnamary  
<http://api.openweathermap.org/data/2.5/weather?appid=090c9e86ee0d20ae9f560d1b0ff3cb22&units=imperial&q=Sinnamary>

Processing Record 35 of set 6 | for Champasak  
<http://api.openweathermap.org/data/2.5/weather?appid=090c9e86ee0d20ae9f560d1b0ff3cb22&units=imperial&q=Champasak>

Processing Record 36 of set 6 | for Rikitea  
<http://api.openweathermap.org/data/2.5/weather?appid=090c9e86ee0d20ae9f560d1b0ff3cb22&units=imperial&q=Rikitea>

Processing Record 37 of set 6 | for Ilesha  
<http://api.openweathermap.org/data/2.5/weather?appid=090c9e86ee0d20ae9f560d1b0ff3cb22&units=imperial&q=Ilesha>

Processing Record 38 of set 6 | for Mar Del Plata  
<http://api.openweathermap.org/data/2.5/weather?appid=090c9e86ee0d20ae9f560d1b0ff3cb22&units=imperial&q=Mar Del Plata>

Processing Record 39 of set 6 | for Mahebourg  
<http://api.openweathermap.org/data/2.5/weather?appid=090c9e86ee0d20ae9f560d1b0ff3cb22&units=imperial&q=Mahebourg>

Processing Record 40 of set 6 | for Albany  
<http://api.openweathermap.org/data/2.5/weather?appid=090c9e86ee0d20ae9f560d1b0ff3cb22&units=imperial&q=Albany>

Processing Record 41 of set 6 | for Dzhebariki-Khaya  
<http://api.openweathermap.org/data/2.5/weather?appid=090c9e86ee0d20ae9f560d1b0ff3cb22&units=imperial&q=Dzhebariki-Khaya>

Processing Record 42 of set 6 | for Yellowknife  
<http://api.openweathermap.org/data/2.5/weather?appid=090c9e86ee0d20ae9f560d1b0ff3cb22&units=imperial&q=Yellowknife>

Processing Record 43 of set 6 | for Salalah  
<http://api.openweathermap.org/data/2.5/weather?appid=090c9e86ee0d20ae9f560d1b0ff3cb22&units=imperial&q=Salalah>

Processing Record 44 of set 6 | for Ahipara  
<http://api.openweathermap.org/data/2.5/weather?appid=090c9e86ee0d20ae9f560d1b0ff3cb22&units=imperial&q=Ahipara>

Processing Record 45 of set 6 | for Ushuaia  
<http://api.openweathermap.org/data/2.5/weather?appid=090c9e86ee0d20ae9f560d1b0ff3cb22&units=imperial&q=Ushuaia>

Processing Record 46 of set 6 | for Nikolskoye  
<http://api.openweathermap.org/data/2.5/weather?appid=090c9e86ee0d20ae9f560d1b0ff3cb22&units=imperial&q=Nikolskoye>

Processing Record 47 of set 6 | for Yumen  
<http://api.openweathermap.org/data/2.5/weather?appid=090c9e86ee0d20ae9f560d1b0ff3cb22&units=imperial&q=Yumen>

Processing Record 48 of set 6 | for Rikitea  
<http://api.openweathermap.org/data/2.5/weather?appid=090c9e86ee0d20ae9f560d1b0ff3cb22&units=imperial&q=Rikitea>

Processing Record 49 of set 6 | for Benguela  
<http://api.openweathermap.org/data/2.5/weather?appid=090c9e86ee0d20ae9f560d1b0ff3cb22&units=imperial&q=Benguela>

Processing Record 50 of set 6 | for Rikitea  
<http://api.openweathermap.org/data/2.5/weather?appid=090c9e86ee0d20ae9f560d1b0ff3cb22&units=imperial&q=Rikitea>

Processing Record 1 of set 7 | for Mar Del Plata  
<http://api.openweathermap.org/data/2.5/weather?appid=090c9e86ee0d20ae9f560d1b0ff3cb22&units=imperial&q=Mar Del Plata>

Processing Record 2 of set 7 | for Busselton  
<http://api.openweathermap.org/data/2.5/weather?appid=090c9e86ee0d20ae9f560d1b0ff3cb22&units=imperial&q=Busselton>

Processing Record 3 of set 7 | for Punta Arenas  
<http://api.openweathermap.org/data/2.5/weather?appid=090c9e86ee0d20ae9f560d1b0ff3cb22&units=imperial&q=Punta Arenas>

Processing Record 4 of set 7 | for Hithadhoo  
<http://api.openweathermap.org/data/2.5/weather?appid=090c9e86ee0d20ae9f560d1b0ff3cb22&units=imperial&q=Hithadhoo>

Processing Record 5 of set 7 | for Chokurdakh  
<http://api.openweathermap.org/data/2.5/weather?appid=090c9e86ee0d20ae9f560d1b0ff3cb22&units=imperial&q=Chokurdakh>

Processing Record 6 of set 7 | for Fuyang  
<http://api.openweathermap.org/data/2.5/weather?appid=090c9e86ee0d20ae9f560d1b0ff3cb22&units=imperial&q=Fuyang>

Processing Record 7 of set 7 | for Tougue  
<http://api.openweathermap.org/data/2.5/weather?appid=090c9e86ee0d20ae9f560d1b0ff3cb22&units=imperial&q=Tougue>

Processing Record 8 of set 7 | for Opuwo  
<http://api.openweathermap.org/data/2.5/weather?appid=090c9e86ee0d20ae9f560d1b0ff3cb22&units=imperial&q=Opuwo>

Processing Record 9 of set 7 | for Mataura  
<http://api.openweathermap.org/data/2.5/weather?appid=090c9e86ee0d20ae9f560d1b0ff3cb22&units=imperial&q=Mataura>

Processing Record 10 of set 7 | for New Norfolk  
<http://api.openweathermap.org/data/2.5/weather?appid=090c9e86ee0d20ae9f560d1b0ff3cb22&units=imperial&q=New Norfolk>

Processing Record 11 of set 7 | for Busselton  
<http://api.openweathermap.org/data/2.5/weather?appid=090c9e86ee0d20ae9f560d1b0ff3cb22&units=imperial&q=Busselton>

Processing Record 12 of set 7 | for Upernavik  
<http://api.openweathermap.org/data/2.5/weather?appid=090c9e86ee0d20ae9f560d1b0ff3cb22&units=imperial&q=Upernavik>

Processing Record 13 of set 7 | for Mataura  
<http://api.openweathermap.org/data/2.5/weather?appid=090c9e86ee0d20ae9f560d1b0ff3cb22&units=imperial&q=Mataura>

Processing Record 14 of set 7 | for Vaini  
<http://api.openweathermap.org/data/2.5/weather?appid=090c9e86ee0d20ae9f560d1b0ff3cb22&units=imperial&q=Vaini>

Processing Record 15 of set 7 | for Thomasville  
<http://api.openweathermap.org/data/2.5/weather?appid=090c9e86ee0d20ae9f560d1b0ff3cb22&units=imperial&q=Thomasville>

Processing Record 16 of set 7 | for Busselton  
<http://api.openweathermap.org/data/2.5/weather?appid=090c9e86ee0d20ae9f560d1b0ff3cb22&units=imperial&q=Busselton>

Processing Record 17 of set 7 | for Mataura  
<http://api.openweathermap.org/data/2.5/weather?appid=090c9e86ee0d20ae9f560d1b0ff3cb22&units=imperial&q=Mataura>

Processing Record 18 of set 7 | for Nong Han  
<http://api.openweathermap.org/data/2.5/weather?appid=090c9e86ee0d20ae9f560d1b0ff3cb22&units=imperial&q=Nong Han>

Processing Record 19 of set 7 | for Lebu  
<http://api.openweathermap.org/data/2.5/weather?appid=090c9e86ee0d20ae9f560d1b0ff3cb22&units=imperial&q=Lebu>

Processing Record 20 of set 7 | for Ushuaia  
<http://api.openweathermap.org/data/2.5/weather?appid=090c9e86ee0d20ae9f560d1b0ff3cb22&units=imperial&q=Ushuaia>

Processing Record 21 of set 7 | for Shelburne  
<http://api.openweathermap.org/data/2.5/weather?appid=090c9e86ee0d20ae9f560d1b0ff3cb22&units=imperial&q=Shelburne>

Processing Record 22 of set 7 | for San Jose  
<http://api.openweathermap.org/data/2.5/weather?appid=090c9e86ee0d20ae9f560d1b0ff3cb22&units=imperial&q=San Jose>

Processing Record 23 of set 7 | for Miyako  
<http://api.openweathermap.org/data/2.5/weather?appid=090c9e86ee0d20ae9f560d1b0ff3cb22&units=imperial&q=Miyako>

Processing Record 24 of set 7 | for Port Alfred  
<http://api.openweathermap.org/data/2.5/weather?appid=090c9e86ee0d20ae9f560d1b0ff3cb22&units=imperial&q=Port Alfred>

Processing Record 25 of set 7 | for Mehamn  
<http://api.openweathermap.org/data/2.5/weather?appid=090c9e86ee0d20ae9f560d1b0ff3cb22&units=imperial&q=Mehamn>

Processing Record 26 of set 7 | for Busselton  
<http://api.openweathermap.org/data/2.5/weather?appid=090c9e86ee0d20ae9f560d1b0ff3cb22&units=imperial&q=Busselton>

Processing Record 27 of set 7 | for Minot  
<http://api.openweathermap.org/data/2.5/weather?appid=090c9e86ee0d20ae9f560d1b0ff3cb22&units=imperial&q=Minot>

Processing Record 28 of set 7 | for Honiara  
<http://api.openweathermap.org/data/2.5/weather?appid=090c9e86ee0d20ae9f560d1b0ff3cb22&units=imperial&q=Honiara>

Processing Record 29 of set 7 | for Kapaa  
<http://api.openweathermap.org/data/2.5/weather?appid=090c9e86ee0d20ae9f560d1b0ff3cb22&units=imperial&q=Kapaa>

Processing Record 30 of set 7 | for Havre-Saint-Pierre  
<http://api.openweathermap.org/data/2.5/weather?appid=090c9e86ee0d20ae9f560d1b0ff3cb22&units=imperial&q=Havre-Saint-Pierre>

Processing Record 31 of set 7 | for Port Alfred  
<http://api.openweathermap.org/data/2.5/weather?appid=090c9e86ee0d20ae9f560d1b0ff3cb22&units=imperial&q=Port Alfred>

Processing Record 32 of set 7 | for Punta Arenas  
<http://api.openweathermap.org/data/2.5/weather?appid=090c9e86ee0d20ae9f560d1b0ff3cb22&units=imperial&q=Punta Arenas>

Processing Record 33 of set 7 | for Busselton  
<http://api.openweathermap.org/data/2.5/weather?appid=090c9e86ee0d20ae9f560d1b0ff3cb22&units=imperial&q=Busselton>

Processing Record 34 of set 7 | for Broken Hill  
<http://api.openweathermap.org/data/2.5/weather?appid=090c9e86ee0d20ae9f560d1b0ff3cb22&units=imperial&q=Broken Hill>

Processing Record 35 of set 7 | for Pevek  
<http://api.openweathermap.org/data/2.5/weather?appid=090c9e86ee0d20ae9f560d1b0ff3cb22&units=imperial&q=Pevek>

Processing Record 36 of set 7 | for Punta Arenas  
<http://api.openweathermap.org/data/2.5/weather?appid=090c9e86ee0d20ae9f560d1b0ff3cb22&units=imperial&q=Punta Arenas>

Processing Record 37 of set 7 | for Punta Arenas  
<http://api.openweathermap.org/data/2.5/weather?appid=090c9e86ee0d20ae9f560d1b0ff3cb22&units=imperial&q=Punta Arenas>

Processing Record 38 of set 7 | for Yellowknife  
<http://api.openweathermap.org/data/2.5/weather?appid=090c9e86ee0d20ae9f560d1b0ff3cb22&units=imperial&q=Yellowknife>

Processing Record 39 of set 7 | for Port Hedland  
<http://api.openweathermap.org/data/2.5/weather?appid=090c9e86ee0d20ae9f560d1b0ff3cb22&units=imperial&q=Port Hedland>

Processing Record 40 of set 7 | for Pringsewu  
<http://api.openweathermap.org/data/2.5/weather?appid=090c9e86ee0d20ae9f560d1b0ff3cb22&units=imperial&q=Pringsewu>

Processing Record 41 of set 7 | for Kahului  
<http://api.openweathermap.org/data/2.5/weather?appid=090c9e86ee0d20ae9f560d1b0ff3cb22&units=imperial&q=Kahului>

Processing Record 42 of set 7 | for Qaqortoq  
<http://api.openweathermap.org/data/2.5/weather?appid=090c9e86ee0d20ae9f560d1b0ff3cb22&units=imperial&q=Qaqortoq>

Processing Record 43 of set 7 | for Rikitea  
<http://api.openweathermap.org/data/2.5/weather?appid=090c9e86ee0d20ae9f560d1b0ff3cb22&units=imperial&q=Rikitea>

Processing Record 44 of set 7 | for Homer  
<http://api.openweathermap.org/data/2.5/weather?appid=090c9e86ee0d20ae9f560d1b0ff3cb22&units=imperial&q=Homer>

Processing Record 45 of set 7 | for Katsuura  
<http://api.openweathermap.org/data/2.5/weather?appid=090c9e86ee0d20ae9f560d1b0ff3cb22&units=imperial&q=Katsuura>

Processing Record 46 of set 7 | for Nisia Floresta  
<http://api.openweathermap.org/data/2.5/weather?appid=090c9e86ee0d20ae9f560d1b0ff3cb22&units=imperial&q=Nisia Floresta>

Processing Record 47 of set 7 | for Cape Town  
<http://api.openweathermap.org/data/2.5/weather?appid=090c9e86ee0d20ae9f560d1b0ff3cb22&units=imperial&q=Cape Town>

Processing Record 48 of set 7 | for Kopayhorod  
<http://api.openweathermap.org/data/2.5/weather?appid=090c9e86ee0d20ae9f560d1b0ff3cb22&units=imperial&q=Kopayhorod>

Processing Record 49 of set 7 | for Bredasdorp  
<http://api.openweathermap.org/data/2.5/weather?appid=090c9e86ee0d20ae9f560d1b0ff3cb22&units=imperial&q=Bredasdorp>

Processing Record 50 of set 7 | for Hobart  
<http://api.openweathermap.org/data/2.5/weather?appid=090c9e86ee0d20ae9f560d1b0ff3cb22&units=imperial&q=Hobart>

Processing Record 1 of set 8 | for Buala  
<http://api.openweathermap.org/data/2.5/weather?appid=090c9e86ee0d20ae9f560d1b0ff3cb22&units=imperial&q=Buala>

Processing Record 2 of set 8 | for Rikitea  
<http://api.openweathermap.org/data/2.5/weather?appid=090c9e86ee0d20ae9f560d1b0ff3cb22&units=imperial&q=Rikitea>

Processing Record 3 of set 8 | for Ketchikan  
<http://api.openweathermap.org/data/2.5/weather?appid=090c9e86ee0d20ae9f560d1b0ff3cb22&units=imperial&q=Ketchikan>

Processing Record 4 of set 8 | for Victoria  
<http://api.openweathermap.org/data/2.5/weather?appid=090c9e86ee0d20ae9f560d1b0ff3cb22&units=imperial&q=Victoria>

Processing Record 5 of set 8 | for Hithadhoo  
<http://api.openweathermap.org/data/2.5/weather?appid=090c9e86ee0d20ae9f560d1b0ff3cb22&units=imperial&q=Hithadhoo>

Processing Record 6 of set 8 | for North Bend  
<http://api.openweathermap.org/data/2.5/weather?appid=090c9e86ee0d20ae9f560d1b0ff3cb22&units=imperial&q=North Bend>

Processing Record 7 of set 8 | for Lesogorsk  
<http://api.openweathermap.org/data/2.5/weather?appid=090c9e86ee0d20ae9f560d1b0ff3cb22&units=imperial&q=Lesogorsk>

Processing Record 8 of set 8 | for Codrington  
<http://api.openweathermap.org/data/2.5/weather?appid=090c9e86ee0d20ae9f560d1b0ff3cb22&units=imperial&q=Codrington>

Processing Record 9 of set 8 | for Busselton  
<http://api.openweathermap.org/data/2.5/weather?appid=090c9e86ee0d20ae9f560d1b0ff3cb22&units=imperial&q=Busselton>

Processing Record 10 of set 8 | for Hobart  
<http://api.openweathermap.org/data/2.5/weather?appid=090c9e86ee0d20ae9f560d1b0ff3cb22&units=imperial&q=Hobart>

Processing Record 11 of set 8 | for Tasiilaq  
<http://api.openweathermap.org/data/2.5/weather?appid=090c9e86ee0d20ae9f560d1b0ff3cb22&units=imperial&q=Tasiilaq>

Processing Record 12 of set 8 | for Rikitea  
<http://api.openweathermap.org/data/2.5/weather?appid=090c9e86ee0d20ae9f560d1b0ff3cb22&units=imperial&q=Rikitea>

Processing Record 13 of set 8 | for Port Elizabeth  
<http://api.openweathermap.org/data/2.5/weather?appid=090c9e86ee0d20ae9f560d1b0ff3cb22&units=imperial&q=Port Elizabeth>

Processing Record 14 of set 8 | for Hirara  
<http://api.openweathermap.org/data/2.5/weather?appid=090c9e86ee0d20ae9f560d1b0ff3cb22&units=imperial&q=Hirara>

Processing Record 15 of set 8 | for Punta Arenas  
<http://api.openweathermap.org/data/2.5/weather?appid=090c9e86ee0d20ae9f560d1b0ff3cb22&units=imperial&q=Punta Arenas>

Processing Record 16 of set 8 | for Jamestown  
<http://api.openweathermap.org/data/2.5/weather?appid=090c9e86ee0d20ae9f560d1b0ff3cb22&units=imperial&q=Jamestown>

Processing Record 17 of set 8 | for Rikitea  
<http://api.openweathermap.org/data/2.5/weather?appid=090c9e86ee0d20ae9f560d1b0ff3cb22&units=imperial&q=Rikitea>



Processing Record 18 of set 8 | for Nouadhibou  
<http://api.openweathermap.org/data/2.5/weather?appid=090c9e86ee0d20ae9f560d1b0ff3cb22&units=imperial&q=Nouadhibou>

Processing Record 19 of set 8 | for Kavieng  
<http://api.openweathermap.org/data/2.5/weather?appid=090c9e86ee0d20ae9f560d1b0ff3cb22&units=imperial&q=Kavieng>

Processing Record 20 of set 8 | for Sawakin  
<http://api.openweathermap.org/data/2.5/weather?appid=090c9e86ee0d20ae9f560d1b0ff3cb22&units=imperial&q=Sawakin>

Processing Record 21 of set 8 | for Deputatskiy  
<http://api.openweathermap.org/data/2.5/weather?appid=090c9e86ee0d20ae9f560d1b0ff3cb22&units=imperial&q=Deputatskiy>

Processing Record 22 of set 8 | for Katsuura  
<http://api.openweathermap.org/data/2.5/weather?appid=090c9e86ee0d20ae9f560d1b0ff3cb22&units=imperial&q=Katsuura>

Processing Record 23 of set 8 | for Hilo  
<http://api.openweathermap.org/data/2.5/weather?appid=090c9e86ee0d20ae9f560d1b0ff3cb22&units=imperial&q=Hilo>

Processing Record 24 of set 8 | for Khatanga  
<http://api.openweathermap.org/data/2.5/weather?appid=090c9e86ee0d20ae9f560d1b0ff3cb22&units=imperial&q=Khatanga>

Processing Record 25 of set 8 | for Rikitea  
<http://api.openweathermap.org/data/2.5/weather?appid=090c9e86ee0d20ae9f560d1b0ff3cb22&units=imperial&q=Rikitea>

Processing Record 26 of set 8 | for Bridlington  
<http://api.openweathermap.org/data/2.5/weather?appid=090c9e86ee0d20ae9f560d1b0ff3cb22&units=imperial&q=Bridlington>

Processing Record 27 of set 8 | for Kuusamo  
<http://api.openweathermap.org/data/2.5/weather?appid=090c9e86ee0d20ae9f560d1b0ff3cb22&units=imperial&q=Kuusamo>

Processing Record 28 of set 8 | for Hilo  
<http://api.openweathermap.org/data/2.5/weather?appid=090c9e86ee0d20ae9f560d1b0ff3cb22&units=imperial&q=Hilo>

Processing Record 29 of set 8 | for Tuktoyaktuk  
<http://api.openweathermap.org/data/2.5/weather?appid=090c9e86ee0d20ae9f560d1b0ff3cb22&units=imperial&q=Tuktoyaktuk>

Processing Record 30 of set 8 | for Moratuwa  
<http://api.openweathermap.org/data/2.5/weather?appid=090c9e86ee0d20ae9f560d1b0ff3cb22&units=imperial&q=Moratuwa>

Processing Record 31 of set 8 | for Auray  
<http://api.openweathermap.org/data/2.5/weather?appid=090c9e86ee0d20ae9f560d1b0ff3cb22&units=imperial&q=Auray>

Processing Record 32 of set 8 | for Esperance  
<http://api.openweathermap.org/data/2.5/weather?appid=090c9e86ee0d20ae9f560d1b0ff3cb22&units=imperial&q=Esperance>

Processing Record 33 of set 8 | for Albany  
<http://api.openweathermap.org/data/2.5/weather?appid=090c9e86ee0d20ae9f560d1b0ff3cb22&units=imperial&q=Albany>

Processing Record 34 of set 8 | for Ushuaia  
<http://api.openweathermap.org/data/2.5/weather?appid=090c9e86ee0d20ae9f560d1b0ff3cb22&units=imperial&q=Ushuaia>

Processing Record 35 of set 8 | for Punta Arenas  
<http://api.openweathermap.org/data/2.5/weather?appid=090c9e86ee0d20ae9f560d1b0ff3cb22&units=imperial&q=Punta Arenas>

Processing Record 36 of set 8 | for Rikitea  
<http://api.openweathermap.org/data/2.5/weather?appid=090c9e86ee0d20ae9f560d1b0ff3cb22&units=imperial&q=Rikitea>

Processing Record 37 of set 8 | for Jamestown  
<http://api.openweathermap.org/data/2.5/weather?appid=090c9e86ee0d20ae9f560d1b0ff3cb22&units=imperial&q=Jamestown>

Processing Record 38 of set 8 | for Norman Wells  
<http://api.openweathermap.org/data/2.5/weather?appid=090c9e86ee0d20ae9f560d1b0ff3cb22&units=imperial&q=Norman Wells>

Processing Record 39 of set 8 | for Dawson Creek  
<http://api.openweathermap.org/data/2.5/weather?appid=090c9e86ee0d20ae9f560d1b0ff3cb22&units=imperial&q=Dawson Creek>

Processing Record 40 of set 8 | for Berlevag  
<http://api.openweathermap.org/data/2.5/weather?appid=090c9e86ee0d20ae9f560d1b0ff3cb22&units=imperial&q=Berlevag>

Processing Record 41 of set 8 | for Victoria  
<http://api.openweathermap.org/data/2.5/weather?appid=090c9e86ee0d20ae9f560d1b0ff3cb22&units=imperial&q=Victoria>

Processing Record 42 of set 8 | for Touros  
<http://api.openweathermap.org/data/2.5/weather?appid=090c9e86ee0d20ae9f560d1b0ff3cb22&units=imperial&q=Touros>

Processing Record 43 of set 8 | for Sikandra Rao  
<http://api.openweathermap.org/data/2.5/weather?appid=090c9e86ee0d20ae9f560d1b0ff3cb22&units=imperial&q=Sikandra Rao>

Processing Record 44 of set 8 | for Georgetown  
<http://api.openweathermap.org/data/2.5/weather?appid=090c9e86ee0d20ae9f560d1b0ff3cb22&units=imperial&q=Georgetown>

Processing Record 45 of set 8 | for Abu Samrah  
<http://api.openweathermap.org/data/2.5/weather?appid=090c9e86ee0d20ae9f560d1b0ff3cb22&units=imperial&q=Abu Samrah>

Processing Record 46 of set 8 | for Kyabe  
<http://api.openweathermap.org/data/2.5/weather?appid=090c9e86ee0d20ae9f560d1b0ff3cb22&units=imperial&q=Kyabe>

Processing Record 47 of set 8 | for Ilulissat  
<http://api.openweathermap.org/data/2.5/weather?appid=090c9e86ee0d20ae9f560d1b0ff3cb22&units=imperial&q=Ilulissat>

Processing Record 48 of set 8 | for Punta Arenas  
<http://api.openweathermap.org/data/2.5/weather?appid=090c9e86ee0d20ae9f560d1b0ff3cb22&units=imperial&q=Punta Arenas>

Processing Record 49 of set 8 | for Hermanus  
<http://api.openweathermap.org/data/2.5/weather?appid=090c9e86ee0d20ae9f560d1b0ff3cb22&units=imperial&q=Hermanus>

Processing Record 50 of set 8 | for Saskylakh  
<http://api.openweathermap.org/data/2.5/weather?appid=090c9e86ee0d20ae9f560d1b0ff3cb22&units=imperial&q=Saskylakh>

Processing Record 1 of set 9 | for Castro  
<http://api.openweathermap.org/data/2.5/weather?appid=090c9e86ee0d20ae9f560d1b0ff3cb22&units=imperial&q=Castro>

Processing Record 2 of set 9 | for Tura  
<http://api.openweathermap.org/data/2.5/weather?appid=090c9e86ee0d20ae9f560d1b0ff3cb22&units=imperial&q=Tura>

Processing Record 3 of set 9 | for Saldanha  
<http://api.openweathermap.org/data/2.5/weather?appid=090c9e86ee0d20ae9f560d1b0ff3cb22&units=imperial&q=Saldanha>

Processing Record 4 of set 9 | for Butaritari  
<http://api.openweathermap.org/data/2.5/weather?appid=090c9e86ee0d20ae9f560d1b0ff3cb22&units=imperial&q=Butaritari>

Processing Record 5 of set 9 | for Albany  
<http://api.openweathermap.org/data/2.5/weather?appid=090c9e86ee0d20ae9f560d1b0ff3cb22&units=imperial&q=Albany>

Processing Record 6 of set 9 | for Puerto Ayora  
<http://api.openweathermap.org/data/2.5/weather?appid=090c9e86ee0d20ae9f560d1b0ff3cb22&units=imperial&q=Puerto Ayora>

Processing Record 7 of set 9 | for Mataura  
<http://api.openweathermap.org/data/2.5/weather?appid=090c9e86ee0d20ae9f560d1b0ff3cb22&units=imperial&q=Mataura>

Processing Record 8 of set 9 | for Luocheng  
<http://api.openweathermap.org/data/2.5/weather?appid=090c9e86ee0d20ae9f560d1b0ff3cb22&units=imperial&q=Luocheng>

Processing Record 9 of set 9 | for Salalah  
<http://api.openweathermap.org/data/2.5/weather?appid=090c9e86ee0d20ae9f560d1b0ff3cb22&units=imperial&q=Salalah>

Processing Record 10 of set 9 | for Mar Del Plata  
<http://api.openweathermap.org/data/2.5/weather?appid=090c9e86ee0d20ae9f560d1b0ff3cb22&units=imperial&q=Mar Del Plata>

Processing Record 11 of set 9 | for Hobart  
<http://api.openweathermap.org/data/2.5/weather?appid=090c9e86ee0d20ae9f560d1b0ff3cb22&units=imperial&q=Hobart>

Processing Record 12 of set 9 | for Hilo  
<http://api.openweathermap.org/data/2.5/weather?appid=090c9e86ee0d20ae9f560d1b0ff3cb22&units=imperial&q=Hilo>

Processing Record 13 of set 9 | for Kruisfontein  
<http://api.openweathermap.org/data/2.5/weather?appid=090c9e86ee0d20ae9f560d1b0ff3cb22&units=imperial&q=Kruisfontein>

Processing Record 14 of set 9 | for Bredasdorp  
<http://api.openweathermap.org/data/2.5/weather?appid=090c9e86ee0d20ae9f560d1b0ff3cb22&units=imperial&q=Bredasdorp>

Processing Record 15 of set 9 | for Mount Gambier  
<http://api.openweathermap.org/data/2.5/weather?appid=090c9e86ee0d20ae9f560d1b0ff3cb22&units=imperial&q=Mount Gambier>

Processing Record 16 of set 9 | for Victoria  
<http://api.openweathermap.org/data/2.5/weather?appid=090c9e86ee0d20ae9f560d1b0ff3cb22&units=imperial&q=Victoria>

Processing Record 17 of set 9 | for Grindavik  
<http://api.openweathermap.org/data/2.5/weather?appid=090c9e86ee0d20ae9f560d1b0ff3cb22&units=imperial&q=Grindavik>

Processing Record 18 of set 9 | for Butaritari  
<http://api.openweathermap.org/data/2.5/weather?appid=090c9e86ee0d20ae9f560d1b0ff3cb22&units=imperial&q=Butaritari>

Processing Record 19 of set 9 | for Georgetown  
<http://api.openweathermap.org/data/2.5/weather?appid=090c9e86ee0d20ae9f560d1b0ff3cb22&units=imperial&q=Georgetown>

Processing Record 20 of set 9 | for Skibbereen  
<http://api.openweathermap.org/data/2.5/weather?appid=090c9e86ee0d20ae9f560d1b0ff3cb22&units=imperial&q=Skibbereen>

Processing Record 21 of set 9 | for Busselton  
<http://api.openweathermap.org/data/2.5/weather?appid=090c9e86ee0d20ae9f560d1b0ff3cb22&units=imperial&q=Busselton>

Processing Record 22 of set 9 | for Morondava  
<http://api.openweathermap.org/data/2.5/weather?appid=090c9e86ee0d20ae9f560d1b0ff3cb22&units=imperial&q=Morondava>

Processing Record 23 of set 9 | for Bela  
<http://api.openweathermap.org/data/2.5/weather?appid=090c9e86ee0d20ae9f560d1b0ff3cb22&units=imperial&q=Bela>

Processing Record 24 of set 9 | for Khatanga  
<http://api.openweathermap.org/data/2.5/weather?appid=090c9e86ee0d20ae9f560d1b0ff3cb22&units=imperial&q=Khatanga>

Processing Record 25 of set 9 | for East London

<http://api.openweathermap.org/data/2.5/weather?appid=090c9e86ee0d20ae9f560d1b0ff3cb22&units=imperial&q=East London>

Processing Record 26 of set 9 | for Avarua

<http://api.openweathermap.org/data/2.5/weather?appid=090c9e86ee0d20ae9f560d1b0ff3cb22&units=imperial&q=Avarua>

Processing Record 27 of set 9 | for Bethel

<http://api.openweathermap.org/data/2.5/weather?appid=090c9e86ee0d20ae9f560d1b0ff3cb22&units=imperial&q=Bethel>

Processing Record 28 of set 9 | for Jamestown

<http://api.openweathermap.org/data/2.5/weather?appid=090c9e86ee0d20ae9f560d1b0ff3cb22&units=imperial&q=Jamestown>

Processing Record 29 of set 9 | for Nha Trang

<http://api.openweathermap.org/data/2.5/weather?appid=090c9e86ee0d20ae9f560d1b0ff3cb22&units=imperial&q=Nha Trang>

Processing Record 30 of set 9 | for Vaini

<http://api.openweathermap.org/data/2.5/weather?appid=090c9e86ee0d20ae9f560d1b0ff3cb22&units=imperial&q=Vaini>

Processing Record 31 of set 9 | for Tura

<http://api.openweathermap.org/data/2.5/weather?appid=090c9e86ee0d20ae9f560d1b0ff3cb22&units=imperial&q=Tura>

Processing Record 32 of set 9 | for Tamandare

<http://api.openweathermap.org/data/2.5/weather?appid=090c9e86ee0d20ae9f560d1b0ff3cb22&units=imperial&q=Tamandare>

Processing Record 33 of set 9 | for Mataura

<http://api.openweathermap.org/data/2.5/weather?appid=090c9e86ee0d20ae9f560d1b0ff3cb22&units=imperial&q=Mataura>

Processing Record 34 of set 9 | for Dikson

<http://api.openweathermap.org/data/2.5/weather?appid=090c9e86ee0d20ae9f560d1b0ff3cb22&units=imperial&q=Dikson>

Processing Record 35 of set 9 | for Zambezi

<http://api.openweathermap.org/data/2.5/weather?appid=090c9e86ee0d20ae9f560d1b0ff3cb22&units=imperial&q=Zambezi>

Processing Record 36 of set 9 | for Machico

<http://api.openweathermap.org/data/2.5/weather?appid=090c9e86ee0d20ae9f560d1b0ff3cb22&units=imperial&q=Machico>

Processing Record 37 of set 9 | for Jamestown

<http://api.openweathermap.org/data/2.5/weather?appid=090c9e86ee0d20ae9f560d1b0ff3cb22&units=imperial&q=Jamestown>

Processing Record 38 of set 9 | for Takoradi

<http://api.openweathermap.org/data/2.5/weather?appid=090c9e86ee0d20ae9f560d1b0ff3cb22&units=imperial&q=Takoradi>

Processing Record 39 of set 9 | for Bambous Virieux

<http://api.openweathermap.org/data/2.5/weather?appid=090c9e86ee0d20ae9f560d1b0ff3cb22&units=imperial&q=Bambous Virieux>

Processing Record 40 of set 9 | for Rikitea

<http://api.openweathermap.org/data/2.5/weather?appid=090c9e86ee0d20ae9f560d1b0ff3cb22&units=imperial&q=Rikitea>

Processing Record 41 of set 9 | for Mataura

<http://api.openweathermap.org/data/2.5/weather?appid=090c9e86ee0d20ae9f560d1b0ff3cb22&units=imperial&q=Mataura>

Processing Record 42 of set 9 | for Mataura

<http://api.openweathermap.org/data/2.5/weather?appid=090c9e86ee0d20ae9f560d1b0ff3cb22&units=imperial&q=Mataura>

Processing Record 43 of set 9 | for Atuona

<http://api.openweathermap.org/data/2.5/weather?appid=090c9e86ee0d20ae9f560d1b0ff3cb22&units=imperial&q=Atuona>

Processing Record 44 of set 9 | for Ketchikan  
<http://api.openweathermap.org/data/2.5/weather?appid=090c9e86ee0d20ae9f560d1b0ff3cb22&units=imperial&q=Ketchikan>

Processing Record 45 of set 9 | for Shimoda  
<http://api.openweathermap.org/data/2.5/weather?appid=090c9e86ee0d20ae9f560d1b0ff3cb22&units=imperial&q=Shimoda>

Processing Record 46 of set 9 | for Riyadh  
<http://api.openweathermap.org/data/2.5/weather?appid=090c9e86ee0d20ae9f560d1b0ff3cb22&units=imperial&q=Riyadh>

Processing Record 47 of set 9 | for Ostrovnoy  
<http://api.openweathermap.org/data/2.5/weather?appid=090c9e86ee0d20ae9f560d1b0ff3cb22&units=imperial&q=Ostrovnoy>

Processing Record 48 of set 9 | for Flinders  
<http://api.openweathermap.org/data/2.5/weather?appid=090c9e86ee0d20ae9f560d1b0ff3cb22&units=imperial&q=Flinders>

Processing Record 49 of set 9 | for Atuona  
<http://api.openweathermap.org/data/2.5/weather?appid=090c9e86ee0d20ae9f560d1b0ff3cb22&units=imperial&q=Atuona>

Processing Record 50 of set 9 | for Nanortalik  
<http://api.openweathermap.org/data/2.5/weather?appid=090c9e86ee0d20ae9f560d1b0ff3cb22&units=imperial&q=Nanortalik>

Processing Record 1 of set 10 | for Ponta Do Sol  
<http://api.openweathermap.org/data/2.5/weather?appid=090c9e86ee0d20ae9f560d1b0ff3cb22&units=imperial&q=Ponta Do Sol>

Processing Record 2 of set 10 | for Mataura  
<http://api.openweathermap.org/data/2.5/weather?appid=090c9e86ee0d20ae9f560d1b0ff3cb22&units=imperial&q=Mataura>

Processing Record 3 of set 10 | for Margate  
<http://api.openweathermap.org/data/2.5/weather?appid=090c9e86ee0d20ae9f560d1b0ff3cb22&units=imperial&q=Margate>

Processing Record 4 of set 10 | for Lavrentiya  
<http://api.openweathermap.org/data/2.5/weather?appid=090c9e86ee0d20ae9f560d1b0ff3cb22&units=imperial&q=Lavrentiya>

Processing Record 5 of set 10 | for Clyde River  
<http://api.openweathermap.org/data/2.5/weather?appid=090c9e86ee0d20ae9f560d1b0ff3cb22&units=imperial&q=Clyde River>

Processing Record 6 of set 10 | for Portland  
<http://api.openweathermap.org/data/2.5/weather?appid=090c9e86ee0d20ae9f560d1b0ff3cb22&units=imperial&q=Portland>

Processing Record 7 of set 10 | for Gilbues  
<http://api.openweathermap.org/data/2.5/weather?appid=090c9e86ee0d20ae9f560d1b0ff3cb22&units=imperial&q=Gilbues>

Processing Record 8 of set 10 | for Ushuaia  
<http://api.openweathermap.org/data/2.5/weather?appid=090c9e86ee0d20ae9f560d1b0ff3cb22&units=imperial&q=Ushuaia>

Processing Record 9 of set 10 | for Rio Grande  
<http://api.openweathermap.org/data/2.5/weather?appid=090c9e86ee0d20ae9f560d1b0ff3cb22&units=imperial&q=Rio Grande>

Processing Record 10 of set 10 | for Barrow  
<http://api.openweathermap.org/data/2.5/weather?appid=090c9e86ee0d20ae9f560d1b0ff3cb22&units=imperial&q=Barrow>

Processing Record 11 of set 10 | for Ushuaia  
<http://api.openweathermap.org/data/2.5/weather?appid=090c9e86ee0d20ae9f560d1b0ff3cb22&units=imperial&q=Ushuaia>

Processing Record 12 of set 10 | for Nikolskoye  
<http://api.openweathermap.org/data/2.5/weather?appid=090c9e86ee0d20ae9f560d1b0ff3cb22&units=imperial&q=Nikolskoye>

Processing Record 13 of set 10 | for Abonnema  
<http://api.openweathermap.org/data/2.5/weather?appid=090c9e86ee0d20ae9f560d1b0ff3cb22&units=imperial&q=Abonnema>

Processing Record 14 of set 10 | for Namatanai  
<http://api.openweathermap.org/data/2.5/weather?appid=090c9e86ee0d20ae9f560d1b0ff3cb22&units=imperial&q=Namatanai>

Processing Record 15 of set 10 | for Ushuaia  
<http://api.openweathermap.org/data/2.5/weather?appid=090c9e86ee0d20ae9f560d1b0ff3cb22&units=imperial&q=Ushuaia>

Processing Record 16 of set 10 | for Kapaa  
<http://api.openweathermap.org/data/2.5/weather?appid=090c9e86ee0d20ae9f560d1b0ff3cb22&units=imperial&q=Kapaa>

Processing Record 17 of set 10 | for Shahdadkot  
<http://api.openweathermap.org/data/2.5/weather?appid=090c9e86ee0d20ae9f560d1b0ff3cb22&units=imperial&q=Shahdadkot>

Processing Record 18 of set 10 | for Virginia Beach  
<http://api.openweathermap.org/data/2.5/weather?appid=090c9e86ee0d20ae9f560d1b0ff3cb22&units=imperial&q=Virginia Beach>

Processing Record 19 of set 10 | for Lagoa  
<http://api.openweathermap.org/data/2.5/weather?appid=090c9e86ee0d20ae9f560d1b0ff3cb22&units=imperial&q=Lagoa>

Processing Record 20 of set 10 | for Lompoc  
<http://api.openweathermap.org/data/2.5/weather?appid=090c9e86ee0d20ae9f560d1b0ff3cb22&units=imperial&q=Lompoc>

Processing Record 21 of set 10 | for Ushuaia  
<http://api.openweathermap.org/data/2.5/weather?appid=090c9e86ee0d20ae9f560d1b0ff3cb22&units=imperial&q=Ushuaia>

Processing Record 22 of set 10 | for Arlit  
<http://api.openweathermap.org/data/2.5/weather?appid=090c9e86ee0d20ae9f560d1b0ff3cb22&units=imperial&q=Arilit>

Processing Record 23 of set 10 | for Coahuayana  
<http://api.openweathermap.org/data/2.5/weather?appid=090c9e86ee0d20ae9f560d1b0ff3cb22&units=imperial&q=Coahuayana>

Processing Record 24 of set 10 | for Port Elizabeth  
<http://api.openweathermap.org/data/2.5/weather?appid=090c9e86ee0d20ae9f560d1b0ff3cb22&units=imperial&q=Port Elizabeth>

Processing Record 25 of set 10 | for New Norfolk  
<http://api.openweathermap.org/data/2.5/weather?appid=090c9e86ee0d20ae9f560d1b0ff3cb22&units=imperial&q=New Norfolk>

Processing Record 26 of set 10 | for Murindo  
<http://api.openweathermap.org/data/2.5/weather?appid=090c9e86ee0d20ae9f560d1b0ff3cb22&units=imperial&q=Murindo>

Processing Record 27 of set 10 | for Watertown  
<http://api.openweathermap.org/data/2.5/weather?appid=090c9e86ee0d20ae9f560d1b0ff3cb22&units=imperial&q=Watertown>

Processing Record 28 of set 10 | for Namatanai  
<http://api.openweathermap.org/data/2.5/weather?appid=090c9e86ee0d20ae9f560d1b0ff3cb22&units=imperial&q=Namatanai>

Processing Record 29 of set 10 | for Bell Ville  
<http://api.openweathermap.org/data/2.5/weather?appid=090c9e86ee0d20ae9f560d1b0ff3cb22&units=imperial&q=Bell Ville>

Processing Record 30 of set 10 | for Qasigiannguait  
<http://api.openweathermap.org/data/2.5/weather?appid=090c9e86ee0d20ae9f560d1b0ff3cb22&units=imperial&q=Qasigiannguait>

Processing Record 31 of set 10 | for Marienburg  
<http://api.openweathermap.org/data/2.5/weather?appid=090c9e86ee0d20ae9f560d1b0ff3cb22&units=imperial&q=Marienburg>

Processing Record 32 of set 10 | for Petropavlovsk-Kamchatskiy  
<http://api.openweathermap.org/data/2.5/weather?appid=090c9e86ee0d20ae9f560d1b0ff3cb22&units=imperial&q=Petropavlovsk-Kamchatskiy>

Processing Record 33 of set 10 | for Busselton  
<http://api.openweathermap.org/data/2.5/weather?appid=090c9e86ee0d20ae9f560d1b0ff3cb22&units=imperial&q=Busselton>

Processing Record 34 of set 10 | for Creel  
<http://api.openweathermap.org/data/2.5/weather?appid=090c9e86ee0d20ae9f560d1b0ff3cb22&units=imperial&q=Creel>

Processing Record 35 of set 10 | for Georgetown  
<http://api.openweathermap.org/data/2.5/weather?appid=090c9e86ee0d20ae9f560d1b0ff3cb22&units=imperial&q=Georgetown>

Processing Record 36 of set 10 | for Rawson  
<http://api.openweathermap.org/data/2.5/weather?appid=090c9e86ee0d20ae9f560d1b0ff3cb22&units=imperial&q=Rawson>

Processing Record 37 of set 10 | for Geraldton  
<http://api.openweathermap.org/data/2.5/weather?appid=090c9e86ee0d20ae9f560d1b0ff3cb22&units=imperial&q=Geraldton>

Processing Record 38 of set 10 | for Tarauaca  
<http://api.openweathermap.org/data/2.5/weather?appid=090c9e86ee0d20ae9f560d1b0ff3cb22&units=imperial&q=Tarauaca>

Processing Record 39 of set 10 | for Nikolskoye  
<http://api.openweathermap.org/data/2.5/weather?appid=090c9e86ee0d20ae9f560d1b0ff3cb22&units=imperial&q=Nikolskoye>

Processing Record 40 of set 10 | for Mahebourg  
<http://api.openweathermap.org/data/2.5/weather?appid=090c9e86ee0d20ae9f560d1b0ff3cb22&units=imperial&q=Mahebourg>

Processing Record 41 of set 10 | for Arraial Do Cabo  
<http://api.openweathermap.org/data/2.5/weather?appid=090c9e86ee0d20ae9f560d1b0ff3cb22&units=imperial&q=Arraial Do Cabo>

Processing Record 42 of set 10 | for Hermanus  
<http://api.openweathermap.org/data/2.5/weather?appid=090c9e86ee0d20ae9f560d1b0ff3cb22&units=imperial&q=Hermanus>

Processing Record 43 of set 10 | for Hobart  
<http://api.openweathermap.org/data/2.5/weather?appid=090c9e86ee0d20ae9f560d1b0ff3cb22&units=imperial&q=Hobart>

Processing Record 44 of set 10 | for Bluff  
<http://api.openweathermap.org/data/2.5/weather?appid=090c9e86ee0d20ae9f560d1b0ff3cb22&units=imperial&q=Bluff>

Processing Record 45 of set 10 | for Belyy Yar  
<http://api.openweathermap.org/data/2.5/weather?appid=090c9e86ee0d20ae9f560d1b0ff3cb22&units=imperial&q=Belyy Yar>

Processing Record 46 of set 10 | for Longyearbyen  
<http://api.openweathermap.org/data/2.5/weather?appid=090c9e86ee0d20ae9f560d1b0ff3cb22&units=imperial&q=Longyearbyen>

Processing Record 47 of set 10 | for Saint-Philippe  
<http://api.openweathermap.org/data/2.5/weather?appid=090c9e86ee0d20ae9f560d1b0ff3cb22&units=imperial&q=Saint-Philippe>

Processing Record 48 of set 10 | for Ushuaia  
<http://api.openweathermap.org/data/2.5/weather?appid=090c9e86ee0d20ae9f560d1b0ff3cb22&units=imperial&q=Ushuaia>

Processing Record 49 of set 10 | for Nikolskoye  
<http://api.openweathermap.org/data/2.5/weather?appid=090c9e86ee0d20ae9f560d1b0ff3cb22&units=imperial&q=Nikolskoye>

Processing Record 50 of set 10 | for Itarana  
<http://api.openweathermap.org/data/2.5/weather?appid=090c9e86ee0d20ae9f560d1b0ff3cb22&units=imperial&q=Itarana>

Processing Record 1 of set 11 | for Senador Guimard  
<http://api.openweathermap.org/data/2.5/weather?appid=090c9e86ee0d20ae9f560d1b0ff3cb22&units=imperial&q=Senador Guimard>

Processing Record 2 of set 11 | for Tura  
<http://api.openweathermap.org/data/2.5/weather?appid=090c9e86ee0d20ae9f560d1b0ff3cb22&units=imperial&q=Tura>

Processing Record 3 of set 11 | for Barstow  
<http://api.openweathermap.org/data/2.5/weather?appid=090c9e86ee0d20ae9f560d1b0ff3cb22&units=imperial&q=Barstow>

Processing Record 4 of set 11 | for New Norfolk  
<http://api.openweathermap.org/data/2.5/weather?appid=090c9e86ee0d20ae9f560d1b0ff3cb22&units=imperial&q=New Norfolk>

Processing Record 5 of set 11 | for Jumla  
<http://api.openweathermap.org/data/2.5/weather?appid=090c9e86ee0d20ae9f560d1b0ff3cb22&units=imperial&q=Jumla>

Processing Record 6 of set 11 | for Victoria  
<http://api.openweathermap.org/data/2.5/weather?appid=090c9e86ee0d20ae9f560d1b0ff3cb22&units=imperial&q=Victoria>

Processing Record 7 of set 11 | for Kruisfontein  
<http://api.openweathermap.org/data/2.5/weather?appid=090c9e86ee0d20ae9f560d1b0ff3cb22&units=imperial&q=Kruisfontein>

Processing Record 8 of set 11 | for Katsuura  
<http://api.openweathermap.org/data/2.5/weather?appid=090c9e86ee0d20ae9f560d1b0ff3cb22&units=imperial&q=Katsuura>

Processing Record 9 of set 11 | for Nanortalik  
<http://api.openweathermap.org/data/2.5/weather?appid=090c9e86ee0d20ae9f560d1b0ff3cb22&units=imperial&q=Nanortalik>

Processing Record 10 of set 11 | for Souillac  
<http://api.openweathermap.org/data/2.5/weather?appid=090c9e86ee0d20ae9f560d1b0ff3cb22&units=imperial&q=Souillac>

Processing Record 11 of set 11 | for Vaini  
<http://api.openweathermap.org/data/2.5/weather?appid=090c9e86ee0d20ae9f560d1b0ff3cb22&units=imperial&q=Vaini>

Processing Record 12 of set 11 | for Shishou  
<http://api.openweathermap.org/data/2.5/weather?appid=090c9e86ee0d20ae9f560d1b0ff3cb22&units=imperial&q=Shishou>

Processing Record 13 of set 11 | for Mar Del Plata  
<http://api.openweathermap.org/data/2.5/weather?appid=090c9e86ee0d20ae9f560d1b0ff3cb22&units=imperial&q=Mar Del Plata>

Processing Record 14 of set 11 | for Nikolskoye  
<http://api.openweathermap.org/data/2.5/weather?appid=090c9e86ee0d20ae9f560d1b0ff3cb22&units=imperial&q=Nikolskoye>

Processing Record 15 of set 11 | for Torbay  
<http://api.openweathermap.org/data/2.5/weather?appid=090c9e86ee0d20ae9f560d1b0ff3cb22&units=imperial&q=Torbay>

Processing Record 16 of set 11 | for Cape Town  
<http://api.openweathermap.org/data/2.5/weather?appid=090c9e86ee0d20ae9f560d1b0ff3cb22&units=imperial&q=Cape Town>

Processing Record 17 of set 11 | for Rikitea  
<http://api.openweathermap.org/data/2.5/weather?appid=090c9e86ee0d20ae9f560d1b0ff3cb22&units=imperial&q=Rikitea>

Processing Record 18 of set 11 | for Isangel  
<http://api.openweathermap.org/data/2.5/weather?appid=090c9e86ee0d20ae9f560d1b0ff3cb22&units=imperial&q=Isangel>

Processing Record 19 of set 11 | for Kaitangata  
<http://api.openweathermap.org/data/2.5/weather?appid=090c9e86ee0d20ae9f560d1b0ff3cb22&units=imperial&q=Kaitangata>



Processing Record 20 of set 11 | for San Policarpo  
<http://api.openweathermap.org/data/2.5/weather?appid=090c9e86ee0d20ae9f560d1b0ff3cb22&units=imperial&q=San Policarpo>

Processing Record 21 of set 11 | for Vaini  
<http://api.openweathermap.org/data/2.5/weather?appid=090c9e86ee0d20ae9f560d1b0ff3cb22&units=imperial&q=Vaini>

Processing Record 22 of set 11 | for Barrow  
<http://api.openweathermap.org/data/2.5/weather?appid=090c9e86ee0d20ae9f560d1b0ff3cb22&units=imperial&q=Barrow>

Processing Record 23 of set 11 | for Janow Lubelski  
<http://api.openweathermap.org/data/2.5/weather?appid=090c9e86ee0d20ae9f560d1b0ff3cb22&units=imperial&q=Janow Lubelski>

Processing Record 24 of set 11 | for Bafoulabe  
<http://api.openweathermap.org/data/2.5/weather?appid=090c9e86ee0d20ae9f560d1b0ff3cb22&units=imperial&q=Bafoulabe>

Processing Record 25 of set 11 | for Vaini  
<http://api.openweathermap.org/data/2.5/weather?appid=090c9e86ee0d20ae9f560d1b0ff3cb22&units=imperial&q=Vaini>

Processing Record 26 of set 11 | for Atuona  
<http://api.openweathermap.org/data/2.5/weather?appid=090c9e86ee0d20ae9f560d1b0ff3cb22&units=imperial&q=Atuona>

Processing Record 27 of set 11 | for Emerald  
<http://api.openweathermap.org/data/2.5/weather?appid=090c9e86ee0d20ae9f560d1b0ff3cb22&units=imperial&q=Emerald>

Processing Record 28 of set 11 | for Tuktoyaktuk  
<http://api.openweathermap.org/data/2.5/weather?appid=090c9e86ee0d20ae9f560d1b0ff3cb22&units=imperial&q=Tuktoyaktuk>

Processing Record 29 of set 11 | for Bredasdorp  
<http://api.openweathermap.org/data/2.5/weather?appid=090c9e86ee0d20ae9f560d1b0ff3cb22&units=imperial&q=Bredasdorp>

Processing Record 30 of set 11 | for Hondo  
<http://api.openweathermap.org/data/2.5/weather?appid=090c9e86ee0d20ae9f560d1b0ff3cb22&units=imperial&q=Hondo>

Processing Record 31 of set 11 | for Souillac  
<http://api.openweathermap.org/data/2.5/weather?appid=090c9e86ee0d20ae9f560d1b0ff3cb22&units=imperial&q=Souillac>

Processing Record 32 of set 11 | for Atuona  
<http://api.openweathermap.org/data/2.5/weather?appid=090c9e86ee0d20ae9f560d1b0ff3cb22&units=imperial&q=Atuona>

Processing Record 33 of set 11 | for Barrow  
<http://api.openweathermap.org/data/2.5/weather?appid=090c9e86ee0d20ae9f560d1b0ff3cb22&units=imperial&q=Barrow>

Processing Record 34 of set 11 | for Kodiak  
<http://api.openweathermap.org/data/2.5/weather?appid=090c9e86ee0d20ae9f560d1b0ff3cb22&units=imperial&q=Kodiak>

Processing Record 35 of set 11 | for Komsomolskiy  
<http://api.openweathermap.org/data/2.5/weather?appid=090c9e86ee0d20ae9f560d1b0ff3cb22&units=imperial&q=Komsomolskiy>

Processing Record 36 of set 11 | for Lagoa  
<http://api.openweathermap.org/data/2.5/weather?appid=090c9e86ee0d20ae9f560d1b0ff3cb22&units=imperial&q=Lagoa>

Processing Record 37 of set 11 | for Fort Nelson  
<http://api.openweathermap.org/data/2.5/weather?appid=090c9e86ee0d20ae9f560d1b0ff3cb22&units=imperial&q=Fort Nelson>

Processing Record 38 of set 11 | for Northam  
<http://api.openweathermap.org/data/2.5/weather?appid=090c9e86ee0d20ae9f560d1b0ff3cb22&units=imperial&q=Northam>

Processing Record 39 of set 11 | for Severnoye  
<http://api.openweathermap.org/data/2.5/weather?appid=090c9e86ee0d20ae9f560d1b0ff3cb22&units=imperial&q=Severnoye>

Processing Record 40 of set 11 | for Yellowknife  
<http://api.openweathermap.org/data/2.5/weather?appid=090c9e86ee0d20ae9f560d1b0ff3cb22&units=imperial&q=Yellowknife>

Processing Record 41 of set 11 | for Pumiao  
<http://api.openweathermap.org/data/2.5/weather?appid=090c9e86ee0d20ae9f560d1b0ff3cb22&units=imperial&q=Pumiao>

Processing Record 42 of set 11 | for Ust-Nera  
<http://api.openweathermap.org/data/2.5/weather?appid=090c9e86ee0d20ae9f560d1b0ff3cb22&units=imperial&q=Ust-Nera>

Processing Record 43 of set 11 | for Saint-Philippe  
<http://api.openweathermap.org/data/2.5/weather?appid=090c9e86ee0d20ae9f560d1b0ff3cb22&units=imperial&q=Saint-Philippe>

Processing Record 44 of set 11 | for Ushuaia  
<http://api.openweathermap.org/data/2.5/weather?appid=090c9e86ee0d20ae9f560d1b0ff3cb22&units=imperial&q=Ushuaia>

Processing Record 45 of set 11 | for Port Elizabeth  
<http://api.openweathermap.org/data/2.5/weather?appid=090c9e86ee0d20ae9f560d1b0ff3cb22&units=imperial&q=Port Elizabeth>

Processing Record 46 of set 11 | for Lowestoft  
<http://api.openweathermap.org/data/2.5/weather?appid=090c9e86ee0d20ae9f560d1b0ff3cb22&units=imperial&q=Lowestoft>

Processing Record 47 of set 11 | for Dunedin  
<http://api.openweathermap.org/data/2.5/weather?appid=090c9e86ee0d20ae9f560d1b0ff3cb22&units=imperial&q=Dunedin>

Processing Record 48 of set 11 | for Kapaa  
<http://api.openweathermap.org/data/2.5/weather?appid=090c9e86ee0d20ae9f560d1b0ff3cb22&units=imperial&q=Kapaa>

Processing Record 49 of set 11 | for Preobrazheniye  
<http://api.openweathermap.org/data/2.5/weather?appid=090c9e86ee0d20ae9f560d1b0ff3cb22&units=imperial&q=Preobrazheniye>

Processing Record 50 of set 11 | for Banda Aceh  
<http://api.openweathermap.org/data/2.5/weather?appid=090c9e86ee0d20ae9f560d1b0ff3cb22&units=imperial&q=Banda Aceh>

Processing Record 1 of set 12 | for Guatire  
<http://api.openweathermap.org/data/2.5/weather?appid=090c9e86ee0d20ae9f560d1b0ff3cb22&units=imperial&q=Guatire>

Processing Record 2 of set 12 | for Kapaa  
<http://api.openweathermap.org/data/2.5/weather?appid=090c9e86ee0d20ae9f560d1b0ff3cb22&units=imperial&q=Kapaa>

Processing Record 3 of set 12 | for North Myrtle Beach  
<http://api.openweathermap.org/data/2.5/weather?appid=090c9e86ee0d20ae9f560d1b0ff3cb22&units=imperial&q=North Myrtle Beach>

Processing Record 4 of set 12 | for Vaini  
<http://api.openweathermap.org/data/2.5/weather?appid=090c9e86ee0d20ae9f560d1b0ff3cb22&units=imperial&q=Vaini>

Processing Record 5 of set 12 | for Kattivakkam  
<http://api.openweathermap.org/data/2.5/weather?appid=090c9e86ee0d20ae9f560d1b0ff3cb22&units=imperial&q=Kattivakkam>

Processing Record 6 of set 12 | for Mataura  
<http://api.openweathermap.org/data/2.5/weather?appid=090c9e86ee0d20ae9f560d1b0ff3cb22&units=imperial&q=Mataura>

Processing Record 7 of set 12 | for Punta Arenas  
<http://api.openweathermap.org/data/2.5/weather?appid=090c9e86ee0d20ae9f560d1b0ff3cb22&units=imperial&q=Punta Arenas>

Processing Record 8 of set 12 | for Mataura  
<http://api.openweathermap.org/data/2.5/weather?appid=090c9e86ee0d20ae9f560d1b0ff3cb22&units=imperial&q=Mataura>

Processing Record 9 of set 12 | for Saint-Philippe  
<http://api.openweathermap.org/data/2.5/weather?appid=090c9e86ee0d20ae9f560d1b0ff3cb22&units=imperial&q=Saint-Philippe>

Processing Record 10 of set 12 | for Mount Isa  
<http://api.openweathermap.org/data/2.5/weather?appid=090c9e86ee0d20ae9f560d1b0ff3cb22&units=imperial&q=Mount Isa>

Processing Record 11 of set 12 | for Butaritari  
<http://api.openweathermap.org/data/2.5/weather?appid=090c9e86ee0d20ae9f560d1b0ff3cb22&units=imperial&q=Butaritari>

Processing Record 12 of set 12 | for Puerto Del Rosario  
<http://api.openweathermap.org/data/2.5/weather?appid=090c9e86ee0d20ae9f560d1b0ff3cb22&units=imperial&q=Puerto Del Rosario>

Processing Record 13 of set 12 | for Nikolskoye  
<http://api.openweathermap.org/data/2.5/weather?appid=090c9e86ee0d20ae9f560d1b0ff3cb22&units=imperial&q=Nikolskoye>

Processing Record 14 of set 12 | for Vaini  
<http://api.openweathermap.org/data/2.5/weather?appid=090c9e86ee0d20ae9f560d1b0ff3cb22&units=imperial&q=Vaini>

Processing Record 15 of set 12 | for Sault Sainte Marie  
<http://api.openweathermap.org/data/2.5/weather?appid=090c9e86ee0d20ae9f560d1b0ff3cb22&units=imperial&q=Sault Sainte Marie>

Processing Record 16 of set 12 | for Kavieng  
<http://api.openweathermap.org/data/2.5/weather?appid=090c9e86ee0d20ae9f560d1b0ff3cb22&units=imperial&q=Kavieng>

Processing Record 17 of set 12 | for Omsukchan  
<http://api.openweathermap.org/data/2.5/weather?appid=090c9e86ee0d20ae9f560d1b0ff3cb22&units=imperial&q=Omsukchan>

Processing Record 18 of set 12 | for Mount Isa  
<http://api.openweathermap.org/data/2.5/weather?appid=090c9e86ee0d20ae9f560d1b0ff3cb22&units=imperial&q=Mount Isa>

Processing Record 19 of set 12 | for Nelson Bay  
<http://api.openweathermap.org/data/2.5/weather?appid=090c9e86ee0d20ae9f560d1b0ff3cb22&units=imperial&q=Nelson Bay>

Processing Record 20 of set 12 | for Senanga  
<http://api.openweathermap.org/data/2.5/weather?appid=090c9e86ee0d20ae9f560d1b0ff3cb22&units=imperial&q=Senanga>

Processing Record 21 of set 12 | for Ushuaia  
<http://api.openweathermap.org/data/2.5/weather?appid=090c9e86ee0d20ae9f560d1b0ff3cb22&units=imperial&q=Ushuaia>

Processing Record 22 of set 12 | for Rikitea  
<http://api.openweathermap.org/data/2.5/weather?appid=090c9e86ee0d20ae9f560d1b0ff3cb22&units=imperial&q=Rikitea>

Processing Record 23 of set 12 | for Rikitea  
<http://api.openweathermap.org/data/2.5/weather?appid=090c9e86ee0d20ae9f560d1b0ff3cb22&units=imperial&q=Rikitea>

Processing Record 24 of set 12 | for Rikitea  
<http://api.openweathermap.org/data/2.5/weather?appid=090c9e86ee0d20ae9f560d1b0ff3cb22&units=imperial&q=Rikitea>

Processing Record 25 of set 12 | for Mahebourg  
<http://api.openweathermap.org/data/2.5/weather?appid=090c9e86ee0d20ae9f560d1b0ff3cb22&units=imperial&q=Mahebourg>

Processing Record 26 of set 12 | for Georgetown  
<http://api.openweathermap.org/data/2.5/weather?appid=090c9e86ee0d20ae9f560d1b0ff3cb22&units=imperial&q=Georgetown>

Processing Record 27 of set 12 | for Saldanha  
<http://api.openweathermap.org/data/2.5/weather?appid=090c9e86ee0d20ae9f560d1b0ff3cb22&units=imperial&q=Saldanha>

Processing Record 28 of set 12 | for Qaanaaq  
<http://api.openweathermap.org/data/2.5/weather?appid=090c9e86ee0d20ae9f560d1b0ff3cb22&units=imperial&q=Qaanaaq>

Processing Record 29 of set 12 | for Storforshei  
<http://api.openweathermap.org/data/2.5/weather?appid=090c9e86ee0d20ae9f560d1b0ff3cb22&units=imperial&q=Storforshei>

Processing Record 30 of set 12 | for Ushuaia  
<http://api.openweathermap.org/data/2.5/weather?appid=090c9e86ee0d20ae9f560d1b0ff3cb22&units=imperial&q=Ushuaia>

Processing Record 31 of set 12 | for Tuatapere  
<http://api.openweathermap.org/data/2.5/weather?appid=090c9e86ee0d20ae9f560d1b0ff3cb22&units=imperial&q=Tuatapere>

Processing Record 32 of set 12 | for Mayumba  
<http://api.openweathermap.org/data/2.5/weather?appid=090c9e86ee0d20ae9f560d1b0ff3cb22&units=imperial&q=Mayumba>

Processing Record 33 of set 12 | for Pangnirtung  
<http://api.openweathermap.org/data/2.5/weather?appid=090c9e86ee0d20ae9f560d1b0ff3cb22&units=imperial&q=Pangnirtung>

Processing Record 34 of set 12 | for Dajal  
<http://api.openweathermap.org/data/2.5/weather?appid=090c9e86ee0d20ae9f560d1b0ff3cb22&units=imperial&q=Dajal>

Processing Record 35 of set 12 | for Port Alfred  
<http://api.openweathermap.org/data/2.5/weather?appid=090c9e86ee0d20ae9f560d1b0ff3cb22&units=imperial&q=Port Alfred>

Processing Record 36 of set 12 | for Sitka  
<http://api.openweathermap.org/data/2.5/weather?appid=090c9e86ee0d20ae9f560d1b0ff3cb22&units=imperial&q=Sitka>

Processing Record 37 of set 12 | for Yellowknife  
<http://api.openweathermap.org/data/2.5/weather?appid=090c9e86ee0d20ae9f560d1b0ff3cb22&units=imperial&q=Yellowknife>

Processing Record 38 of set 12 | for Rikitea  
<http://api.openweathermap.org/data/2.5/weather?appid=090c9e86ee0d20ae9f560d1b0ff3cb22&units=imperial&q=Rikitea>

Processing Record 39 of set 12 | for Port Elizabeth  
<http://api.openweathermap.org/data/2.5/weather?appid=090c9e86ee0d20ae9f560d1b0ff3cb22&units=imperial&q=Port Elizabeth>

Processing Record 40 of set 12 | for Hermanus  
<http://api.openweathermap.org/data/2.5/weather?appid=090c9e86ee0d20ae9f560d1b0ff3cb22&units=imperial&q=Hermanus>

Processing Record 41 of set 12 | for Henties Bay  
<http://api.openweathermap.org/data/2.5/weather?appid=090c9e86ee0d20ae9f560d1b0ff3cb22&units=imperial&q=Henties Bay>

Processing Record 42 of set 12 | for Lianzhou  
<http://api.openweathermap.org/data/2.5/weather?appid=090c9e86ee0d20ae9f560d1b0ff3cb22&units=imperial&q=Lianzhou>

Processing Record 43 of set 12 | for Touros  
<http://api.openweathermap.org/data/2.5/weather?appid=090c9e86ee0d20ae9f560d1b0ff3cb22&units=imperial&q=Touros>

Processing Record 44 of set 12 | for Hay River  
<http://api.openweathermap.org/data/2.5/weather?appid=090c9e86ee0d20ae9f560d1b0ff3cb22&units=imperial&q=Hay River>

Processing Record 45 of set 12 | for Zhigansk  
<http://api.openweathermap.org/data/2.5/weather?appid=090c9e86ee0d20ae9f560d1b0ff3cb22&units=imperial&q=Zhigansk>

Processing Record 46 of set 12 | for Bluff  
<http://api.openweathermap.org/data/2.5/weather?appid=090c9e86ee0d20ae9f560d1b0ff3cb22&units=imperial&q=Bluff>

Processing Record 47 of set 12 | for Qaanaaq  
<http://api.openweathermap.org/data/2.5/weather?appid=090c9e86ee0d20ae9f560d1b0ff3cb22&units=imperial&q=Qaanaaq>

Processing Record 48 of set 12 | for Mantua  
<http://api.openweathermap.org/data/2.5/weather?appid=090c9e86ee0d20ae9f560d1b0ff3cb22&units=imperial&q=Mantua>

Processing Record 49 of set 12 | for Hermanus  
<http://api.openweathermap.org/data/2.5/weather?appid=090c9e86ee0d20ae9f560d1b0ff3cb22&units=imperial&q=Hermanus>

Processing Record 50 of set 12 | for Katsuura  
<http://api.openweathermap.org/data/2.5/weather?appid=090c9e86ee0d20ae9f560d1b0ff3cb22&units=imperial&q=Katsuura>

Processing Record 1 of set 13 | for Lao Cai  
<http://api.openweathermap.org/data/2.5/weather?appid=090c9e86ee0d20ae9f560d1b0ff3cb22&units=imperial&q=Lao Cai>

Processing Record 2 of set 13 | for Saskylakh  
<http://api.openweathermap.org/data/2.5/weather?appid=090c9e86ee0d20ae9f560d1b0ff3cb22&units=imperial&q=Saskylakh>

Processing Record 3 of set 13 | for Yanam  
<http://api.openweathermap.org/data/2.5/weather?appid=090c9e86ee0d20ae9f560d1b0ff3cb22&units=imperial&q=Yanam>

Processing Record 4 of set 13 | for Weston  
<http://api.openweathermap.org/data/2.5/weather?appid=090c9e86ee0d20ae9f560d1b0ff3cb22&units=imperial&q=Weston>

Processing Record 5 of set 13 | for Benghazi  
<http://api.openweathermap.org/data/2.5/weather?appid=090c9e86ee0d20ae9f560d1b0ff3cb22&units=imperial&q=Benghazi>

Processing Record 6 of set 13 | for Ushuaia  
<http://api.openweathermap.org/data/2.5/weather?appid=090c9e86ee0d20ae9f560d1b0ff3cb22&units=imperial&q=Ushuaia>

Processing Record 7 of set 13 | for Ancud  
<http://api.openweathermap.org/data/2.5/weather?appid=090c9e86ee0d20ae9f560d1b0ff3cb22&units=imperial&q=Ancud>

Processing Record 8 of set 13 | for Butaritari  
<http://api.openweathermap.org/data/2.5/weather?appid=090c9e86ee0d20ae9f560d1b0ff3cb22&units=imperial&q=Butaritari>

Processing Record 9 of set 13 | for Ponta Do Sol  
<http://api.openweathermap.org/data/2.5/weather?appid=090c9e86ee0d20ae9f560d1b0ff3cb22&units=imperial&q=Ponta Do Sol>

Processing Record 10 of set 13 | for Ushuaia  
<http://api.openweathermap.org/data/2.5/weather?appid=090c9e86ee0d20ae9f560d1b0ff3cb22&units=imperial&q=Ushuaia>

Processing Record 11 of set 13 | for Hambantota  
<http://api.openweathermap.org/data/2.5/weather?appid=090c9e86ee0d20ae9f560d1b0ff3cb22&units=imperial&q=Hambantota>

Processing Record 12 of set 13 | for Ribeira Grande  
<http://api.openweathermap.org/data/2.5/weather?appid=090c9e86ee0d20ae9f560d1b0ff3cb22&units=imperial&q=Ribeira Grande>

Processing Record 13 of set 13 | for Saldanha  
<http://api.openweathermap.org/data/2.5/weather?appid=090c9e86ee0d20ae9f560d1b0ff3cb22&units=imperial&q=Saldanha>

Processing Record 14 of set 13 | for Albany  
<http://api.openweathermap.org/data/2.5/weather?appid=090c9e86ee0d20ae9f560d1b0ff3cb22&units=imperial&q=Albany>

Processing Record 15 of set 13 | for Port Alfred  
[http://api.openweathermap.org/data/2.5/weather?appid=090c9e86ee0d20ae9f560d1b0ff3cb22&units=imperial&q=Port Alfred](http://api.openweathermap.org/data/2.5/weather?appid=090c9e86ee0d20ae9f560d1b0ff3cb22&units=imperial&q=Port%20Alfred)

Processing Record 16 of set 13 | for Esperance  
<http://api.openweathermap.org/data/2.5/weather?appid=090c9e86ee0d20ae9f560d1b0ff3cb22&units=imperial&q=Esperance>

Processing Record 17 of set 13 | for Atuona  
<http://api.openweathermap.org/data/2.5/weather?appid=090c9e86ee0d20ae9f560d1b0ff3cb22&units=imperial&q=Atuona>

Processing Record 18 of set 13 | for Tazovskiy  
<http://api.openweathermap.org/data/2.5/weather?appid=090c9e86ee0d20ae9f560d1b0ff3cb22&units=imperial&q=Tazovskiy>

Processing Record 19 of set 13 | for Faanui  
<http://api.openweathermap.org/data/2.5/weather?appid=090c9e86ee0d20ae9f560d1b0ff3cb22&units=imperial&q=Faanui>

Processing Record 20 of set 13 | for Kizema  
<http://api.openweathermap.org/data/2.5/weather?appid=090c9e86ee0d20ae9f560d1b0ff3cb22&units=imperial&q=Kizema>

Processing Record 21 of set 13 | for Tuktoyaktuk  
<http://api.openweathermap.org/data/2.5/weather?appid=090c9e86ee0d20ae9f560d1b0ff3cb22&units=imperial&q=Tuktoyaktuk>

Processing Record 22 of set 13 | for Provideniya  
<http://api.openweathermap.org/data/2.5/weather?appid=090c9e86ee0d20ae9f560d1b0ff3cb22&units=imperial&q=Provideniya>

Processing Record 23 of set 13 | for Makasar  
<http://api.openweathermap.org/data/2.5/weather?appid=090c9e86ee0d20ae9f560d1b0ff3cb22&units=imperial&q=Makasar>

Processing Record 24 of set 13 | for Parit Buntar  
[http://api.openweathermap.org/data/2.5/weather?appid=090c9e86ee0d20ae9f560d1b0ff3cb22&units=imperial&q=Parit Buntar](http://api.openweathermap.org/data/2.5/weather?appid=090c9e86ee0d20ae9f560d1b0ff3cb22&units=imperial&q=Parit%20Buntar)

Processing Record 25 of set 13 | for Hobart  
<http://api.openweathermap.org/data/2.5/weather?appid=090c9e86ee0d20ae9f560d1b0ff3cb22&units=imperial&q=Hobart>

Processing Record 26 of set 13 | for Nikolskoye  
<http://api.openweathermap.org/data/2.5/weather?appid=090c9e86ee0d20ae9f560d1b0ff3cb22&units=imperial&q=Nikolskoye>

Processing Record 27 of set 13 | for Gushikawa  
<http://api.openweathermap.org/data/2.5/weather?appid=090c9e86ee0d20ae9f560d1b0ff3cb22&units=imperial&q=Gushikawa>

Processing Record 28 of set 13 | for Hermanus  
<http://api.openweathermap.org/data/2.5/weather?appid=090c9e86ee0d20ae9f560d1b0ff3cb22&units=imperial&q=Hermanus>

Processing Record 29 of set 13 | for Jamestown  
<http://api.openweathermap.org/data/2.5/weather?appid=090c9e86ee0d20ae9f560d1b0ff3cb22&units=imperial&q=Jamestown>

Processing Record 30 of set 13 | for Hermanus  
<http://api.openweathermap.org/data/2.5/weather?appid=090c9e86ee0d20ae9f560d1b0ff3cb22&units=imperial&q=Hermanus>

Processing Record 31 of set 13 | for Nautla  
<http://api.openweathermap.org/data/2.5/weather?appid=090c9e86ee0d20ae9f560d1b0ff3cb22&units=imperial&q=Nautla>

Processing Record 32 of set 13 | for Yegorlykskaya  
<http://api.openweathermap.org/data/2.5/weather?appid=090c9e86ee0d20ae9f560d1b0ff3cb22&units=imperial&q=Yegorlykskaya>

Processing Record 33 of set 13 | for Kavieng  
<http://api.openweathermap.org/data/2.5/weather?appid=090c9e86ee0d20ae9f560d1b0ff3cb22&units=imperial&q=Kavieng>

Processing Record 34 of set 13 | for Bambous Virieux  
<http://api.openweathermap.org/data/2.5/weather?appid=090c9e86ee0d20ae9f560d1b0ff3cb22&units=imperial&q=Bambous Virieux>

Processing Record 35 of set 13 | for Dikson  
<http://api.openweathermap.org/data/2.5/weather?appid=090c9e86ee0d20ae9f560d1b0ff3cb22&units=imperial&q=Dikson>

Processing Record 36 of set 13 | for La Ronge  
<http://api.openweathermap.org/data/2.5/weather?appid=090c9e86ee0d20ae9f560d1b0ff3cb22&units=imperial&q=La Ronge>

Processing Record 37 of set 13 | for Vaini  
<http://api.openweathermap.org/data/2.5/weather?appid=090c9e86ee0d20ae9f560d1b0ff3cb22&units=imperial&q=Vaini>

Processing Record 38 of set 13 | for Cabo San Lucas  
<http://api.openweathermap.org/data/2.5/weather?appid=090c9e86ee0d20ae9f560d1b0ff3cb22&units=imperial&q=Cabo San Lucas>

Processing Record 39 of set 13 | for Tessalit  
<http://api.openweathermap.org/data/2.5/weather?appid=090c9e86ee0d20ae9f560d1b0ff3cb22&units=imperial&q=Tessalit>

Processing Record 40 of set 13 | for Port Alfred  
<http://api.openweathermap.org/data/2.5/weather?appid=090c9e86ee0d20ae9f560d1b0ff3cb22&units=imperial&q=Port Alfred>

Processing Record 41 of set 13 | for Leningradskiy  
<http://api.openweathermap.org/data/2.5/weather?appid=090c9e86ee0d20ae9f560d1b0ff3cb22&units=imperial&q=Leningradskiy>

Processing Record 42 of set 13 | for Qasigiannguait  
<http://api.openweathermap.org/data/2.5/weather?appid=090c9e86ee0d20ae9f560d1b0ff3cb22&units=imperial&q=Qasigiannguait>

Processing Record 43 of set 13 | for Tasiilaq  
<http://api.openweathermap.org/data/2.5/weather?appid=090c9e86ee0d20ae9f560d1b0ff3cb22&units=imperial&q=Tasiilaq>

Processing Record 44 of set 13 | for Yellowknife  
<http://api.openweathermap.org/data/2.5/weather?appid=090c9e86ee0d20ae9f560d1b0ff3cb22&units=imperial&q=Yellowknife>

Processing Record 45 of set 13 | for Veere  
<http://api.openweathermap.org/data/2.5/weather?appid=090c9e86ee0d20ae9f560d1b0ff3cb22&units=imperial&q=Veere>

Processing Record 46 of set 13 | for Dikson  
<http://api.openweathermap.org/data/2.5/weather?appid=090c9e86ee0d20ae9f560d1b0ff3cb22&units=imperial&q=Dikson>

Processing Record 47 of set 13 | for Busselton  
<http://api.openweathermap.org/data/2.5/weather?appid=090c9e86ee0d20ae9f560d1b0ff3cb22&units=imperial&q=Busselton>

Processing Record 48 of set 13 | for Erenhot  
<http://api.openweathermap.org/data/2.5/weather?appid=090c9e86ee0d20ae9f560d1b0ff3cb22&units=imperial&q=Erenhot>

Processing Record 49 of set 13 | for Carnarvon  
<http://api.openweathermap.org/data/2.5/weather?appid=090c9e86ee0d20ae9f560d1b0ff3cb22&units=imperial&q=Carnarvon>

Processing Record 50 of set 13 | for Hobart  
<http://api.openweathermap.org/data/2.5/weather?appid=090c9e86ee0d20ae9f560d1b0ff3cb22&units=imperial&q=Hobart>

Processing Record 1 of set 14 | for Busselton  
<http://api.openweathermap.org/data/2.5/weather?appid=090c9e86ee0d20ae9f560d1b0ff3cb22&units=imperial&q=Busselton>

Processing Record 2 of set 14 | for Kruisfontein  
<http://api.openweathermap.org/data/2.5/weather?appid=090c9e86ee0d20ae9f560d1b0ff3cb22&units=imperial&q=Kruisfontein>

Processing Record 3 of set 14 | for Aswan  
<http://api.openweathermap.org/data/2.5/weather?appid=090c9e86ee0d20ae9f560d1b0ff3cb22&units=imperial&q=Aswan>

Processing Record 4 of set 14 | for Ushuaia  
<http://api.openweathermap.org/data/2.5/weather?appid=090c9e86ee0d20ae9f560d1b0ff3cb22&units=imperial&q=Ushuaia>

Processing Record 5 of set 14 | for Moose Factory  
<http://api.openweathermap.org/data/2.5/weather?appid=090c9e86ee0d20ae9f560d1b0ff3cb22&units=imperial&q=Moose Factory>

Processing Record 6 of set 14 | for The Valley  
<http://api.openweathermap.org/data/2.5/weather?appid=090c9e86ee0d20ae9f560d1b0ff3cb22&units=imperial&q=The Valley>

Processing Record 7 of set 14 | for Camopi  
<http://api.openweathermap.org/data/2.5/weather?appid=090c9e86ee0d20ae9f560d1b0ff3cb22&units=imperial&q=Camopi>

Processing Record 8 of set 14 | for Castro  
<http://api.openweathermap.org/data/2.5/weather?appid=090c9e86ee0d20ae9f560d1b0ff3cb22&units=imperial&q=Castro>

Processing Record 9 of set 14 | for Qaanaaq  
<http://api.openweathermap.org/data/2.5/weather?appid=090c9e86ee0d20ae9f560d1b0ff3cb22&units=imperial&q=Qaanaaq>

Processing Record 10 of set 14 | for Kardailovo  
<http://api.openweathermap.org/data/2.5/weather?appid=090c9e86ee0d20ae9f560d1b0ff3cb22&units=imperial&q=Kardailovo>

Processing Record 11 of set 14 | for Mar Del Plata  
<http://api.openweathermap.org/data/2.5/weather?appid=090c9e86ee0d20ae9f560d1b0ff3cb22&units=imperial&q=Mar Del Plata>

Processing Record 12 of set 14 | for Vaini  
<http://api.openweathermap.org/data/2.5/weather?appid=090c9e86ee0d20ae9f560d1b0ff3cb22&units=imperial&q=Vaini>

Processing Record 13 of set 14 | for Shetpe  
<http://api.openweathermap.org/data/2.5/weather?appid=090c9e86ee0d20ae9f560d1b0ff3cb22&units=imperial&q=Shetpe>

Processing Record 14 of set 14 | for San Cristobal  
<http://api.openweathermap.org/data/2.5/weather?appid=090c9e86ee0d20ae9f560d1b0ff3cb22&units=imperial&q=San Cristobal>

Processing Record 15 of set 14 | for Yellowknife  
<http://api.openweathermap.org/data/2.5/weather?appid=090c9e86ee0d20ae9f560d1b0ff3cb22&units=imperial&q=Yellowknife>

Processing Record 16 of set 14 | for Brae  
<http://api.openweathermap.org/data/2.5/weather?appid=090c9e86ee0d20ae9f560d1b0ff3cb22&units=imperial&q=Brae>

Processing Record 17 of set 14 | for Tuktoyaktuk  
<http://api.openweathermap.org/data/2.5/weather?appid=090c9e86ee0d20ae9f560d1b0ff3cb22&units=imperial&q=Tuktoyaktuk>

Processing Record 18 of set 14 | for Lebu  
<http://api.openweathermap.org/data/2.5/weather?appid=090c9e86ee0d20ae9f560d1b0ff3cb22&units=imperial&q=Lebu>

Processing Record 19 of set 14 | for Kavieng  
<http://api.openweathermap.org/data/2.5/weather?appid=090c9e86ee0d20ae9f560d1b0ff3cb22&units=imperial&q=Kavieng>

Processing Record 20 of set 14 | for Rikitea  
<http://api.openweathermap.org/data/2.5/weather?appid=090c9e86ee0d20ae9f560d1b0ff3cb22&units=imperial&q=Rikitea>

Processing Record 21 of set 14 | for Touros  
<http://api.openweathermap.org/data/2.5/weather?appid=090c9e86ee0d20ae9f560d1b0ff3cb22&units=imperial&q=Touros>



Processing Record 22 of set 14 | for San Patricio  
[http://api.openweathermap.org/data/2.5/weather?appid=090c9e86ee0d20ae9f560d1b0ff3cb22&units=imperial&q=San Patricio](http://api.openweathermap.org/data/2.5/weather?appid=090c9e86ee0d20ae9f560d1b0ff3cb22&units=imperial&q=San%20Patricio)

Processing Record 23 of set 14 | for Cidreira  
<http://api.openweathermap.org/data/2.5/weather?appid=090c9e86ee0d20ae9f560d1b0ff3cb22&units=imperial&q=Cidreira>

Processing Record 24 of set 14 | for Punta Arenas  
[http://api.openweathermap.org/data/2.5/weather?appid=090c9e86ee0d20ae9f560d1b0ff3cb22&units=imperial&q=Punta Arenas](http://api.openweathermap.org/data/2.5/weather?appid=090c9e86ee0d20ae9f560d1b0ff3cb22&units=imperial&q=Punta%20Arenas)

Processing Record 25 of set 14 | for Mar Del Plata  
[http://api.openweathermap.org/data/2.5/weather?appid=090c9e86ee0d20ae9f560d1b0ff3cb22&units=imperial&q=Mar Del Plata](http://api.openweathermap.org/data/2.5/weather?appid=090c9e86ee0d20ae9f560d1b0ff3cb22&units=imperial&q=Mar%20Del%20Plata)

Processing Record 26 of set 14 | for Kodiak  
<http://api.openweathermap.org/data/2.5/weather?appid=090c9e86ee0d20ae9f560d1b0ff3cb22&units=imperial&q=Kodiak>

Processing Record 27 of set 14 | for Butaritari  
<http://api.openweathermap.org/data/2.5/weather?appid=090c9e86ee0d20ae9f560d1b0ff3cb22&units=imperial&q=Butaritari>

Processing Record 28 of set 14 | for Hilo  
<http://api.openweathermap.org/data/2.5/weather?appid=090c9e86ee0d20ae9f560d1b0ff3cb22&units=imperial&q=Hilo>

Processing Record 29 of set 14 | for Vardo  
<http://api.openweathermap.org/data/2.5/weather?appid=090c9e86ee0d20ae9f560d1b0ff3cb22&units=imperial&q=Vardo>

Processing Record 30 of set 14 | for Lagoa  
<http://api.openweathermap.org/data/2.5/weather?appid=090c9e86ee0d20ae9f560d1b0ff3cb22&units=imperial&q=Lagoa>

Processing Record 31 of set 14 | for Aksu  
<http://api.openweathermap.org/data/2.5/weather?appid=090c9e86ee0d20ae9f560d1b0ff3cb22&units=imperial&q=Aksu>

Processing Record 32 of set 14 | for Kavaratti  
<http://api.openweathermap.org/data/2.5/weather?appid=090c9e86ee0d20ae9f560d1b0ff3cb22&units=imperial&q=Kavaratti>

Processing Record 33 of set 14 | for Chokurdakh  
<http://api.openweathermap.org/data/2.5/weather?appid=090c9e86ee0d20ae9f560d1b0ff3cb22&units=imperial&q=Chokurdakh>

Processing Record 34 of set 14 | for Avarua  
<http://api.openweathermap.org/data/2.5/weather?appid=090c9e86ee0d20ae9f560d1b0ff3cb22&units=imperial&q=Avarua>

Processing Record 35 of set 14 | for Pisco  
<http://api.openweathermap.org/data/2.5/weather?appid=090c9e86ee0d20ae9f560d1b0ff3cb22&units=imperial&q=Pisco>

Processing Record 36 of set 14 | for Airai  
<http://api.openweathermap.org/data/2.5/weather?appid=090c9e86ee0d20ae9f560d1b0ff3cb22&units=imperial&q=Airai>

Processing Record 37 of set 14 | for Kaitangata  
<http://api.openweathermap.org/data/2.5/weather?appid=090c9e86ee0d20ae9f560d1b0ff3cb22&units=imperial&q=Kaitangata>

Processing Record 38 of set 14 | for Sur  
<http://api.openweathermap.org/data/2.5/weather?appid=090c9e86ee0d20ae9f560d1b0ff3cb22&units=imperial&q=Sur>

Processing Record 39 of set 14 | for Dandong  
<http://api.openweathermap.org/data/2.5/weather?appid=090c9e86ee0d20ae9f560d1b0ff3cb22&units=imperial&q=Dandong>

Processing Record 40 of set 14 | for Jamestown  
<http://api.openweathermap.org/data/2.5/weather?appid=090c9e86ee0d20ae9f560d1b0ff3cb22&units=imperial&q=Jamestown>

Processing Record 41 of set 14 | for Leningradskiy  
<http://api.openweathermap.org/data/2.5/weather?appid=090c9e86ee0d20ae9f560d1b0ff3cb22&units=imperial&q=Leningradskiy>

Processing Record 42 of set 14 | for Vao  
<http://api.openweathermap.org/data/2.5/weather?appid=090c9e86ee0d20ae9f560d1b0ff3cb22&units=imperial&q=Vao>

Processing Record 43 of set 14 | for Bluff  
<http://api.openweathermap.org/data/2.5/weather?appid=090c9e86ee0d20ae9f560d1b0ff3cb22&units=imperial&q=Bluff>

Processing Record 44 of set 14 | for Puerto Ayora  
<http://api.openweathermap.org/data/2.5/weather?appid=090c9e86ee0d20ae9f560d1b0ff3cb22&units=imperial&q=Puerto Ayora>

Processing Record 45 of set 14 | for Ushuaia  
<http://api.openweathermap.org/data/2.5/weather?appid=090c9e86ee0d20ae9f560d1b0ff3cb22&units=imperial&q=Ushuaia>

Processing Record 46 of set 14 | for Kruisfontein  
<http://api.openweathermap.org/data/2.5/weather?appid=090c9e86ee0d20ae9f560d1b0ff3cb22&units=imperial&q=Kruisfontein>

Processing Record 47 of set 14 | for Bandarbeyla  
<http://api.openweathermap.org/data/2.5/weather?appid=090c9e86ee0d20ae9f560d1b0ff3cb22&units=imperial&q=Bandarbeyla>

Processing Record 48 of set 14 | for Gizo  
<http://api.openweathermap.org/data/2.5/weather?appid=090c9e86ee0d20ae9f560d1b0ff3cb22&units=imperial&q=Gizo>

Processing Record 49 of set 14 | for Mayor Pablo Lagerenza  
<http://api.openweathermap.org/data/2.5/weather?appid=090c9e86ee0d20ae9f560d1b0ff3cb22&units=imperial&q=Mayor Pablo Lagerenza>

Processing Record 50 of set 14 | for Okhotsk  
<http://api.openweathermap.org/data/2.5/weather?appid=090c9e86ee0d20ae9f560d1b0ff3cb22&units=imperial&q=Okhotsk>

Processing Record 1 of set 15 | for Nikolskoye  
<http://api.openweathermap.org/data/2.5/weather?appid=090c9e86ee0d20ae9f560d1b0ff3cb22&units=imperial&q=Nikolskoye>

Processing Record 2 of set 15 | for Saskylakh  
<http://api.openweathermap.org/data/2.5/weather?appid=090c9e86ee0d20ae9f560d1b0ff3cb22&units=imperial&q=Saskylakh>

Processing Record 3 of set 15 | for Punta Arenas  
<http://api.openweathermap.org/data/2.5/weather?appid=090c9e86ee0d20ae9f560d1b0ff3cb22&units=imperial&q=Punta Arenas>

Processing Record 4 of set 15 | for Bredasdorp  
<http://api.openweathermap.org/data/2.5/weather?appid=090c9e86ee0d20ae9f560d1b0ff3cb22&units=imperial&q=Bredasdorp>

Processing Record 5 of set 15 | for Hilo  
<http://api.openweathermap.org/data/2.5/weather?appid=090c9e86ee0d20ae9f560d1b0ff3cb22&units=imperial&q=Hilo>

Processing Record 6 of set 15 | for Nelson Bay  
<http://api.openweathermap.org/data/2.5/weather?appid=090c9e86ee0d20ae9f560d1b0ff3cb22&units=imperial&q=Nelson Bay>

Processing Record 7 of set 15 | for Ushuaia  
<http://api.openweathermap.org/data/2.5/weather?appid=090c9e86ee0d20ae9f560d1b0ff3cb22&units=imperial&q=Ushuaia>

Processing Record 8 of set 15 | for Ushuaia  
<http://api.openweathermap.org/data/2.5/weather?appid=090c9e86ee0d20ae9f560d1b0ff3cb22&units=imperial&q=Ushuaia>

Processing Record 9 of set 15 | for Hermanus  
<http://api.openweathermap.org/data/2.5/weather?appid=090c9e86ee0d20ae9f560d1b0ff3cb22&units=imperial&q=Hermanus>

Processing Record 10 of set 15 | for Mastic Beach  
<http://api.openweathermap.org/data/2.5/weather?appid=090c9e86ee0d20ae9f560d1b0ff3cb22&units=imperial&q=Mastic Beach>

Processing Record 11 of set 15 | for Punta Arenas  
<http://api.openweathermap.org/data/2.5/weather?appid=090c9e86ee0d20ae9f560d1b0ff3cb22&units=imperial&q=Punta Arenas>

Processing Record 12 of set 15 | for Atuona  
<http://api.openweathermap.org/data/2.5/weather?appid=090c9e86ee0d20ae9f560d1b0ff3cb22&units=imperial&q=Atuona>

Processing Record 13 of set 15 | for Bredasdorp  
<http://api.openweathermap.org/data/2.5/weather?appid=090c9e86ee0d20ae9f560d1b0ff3cb22&units=imperial&q=Bredasdorp>

Processing Record 14 of set 15 | for Tres Arroyos  
<http://api.openweathermap.org/data/2.5/weather?appid=090c9e86ee0d20ae9f560d1b0ff3cb22&units=imperial&q=Tres Arroyos>

Processing Record 15 of set 15 | for Kaitangata  
<http://api.openweathermap.org/data/2.5/weather?appid=090c9e86ee0d20ae9f560d1b0ff3cb22&units=imperial&q=Kaitangata>

Processing Record 16 of set 15 | for Bredasdorp  
<http://api.openweathermap.org/data/2.5/weather?appid=090c9e86ee0d20ae9f560d1b0ff3cb22&units=imperial&q=Bredasdorp>

Processing Record 17 of set 15 | for Marsa Matruh  
<http://api.openweathermap.org/data/2.5/weather?appid=090c9e86ee0d20ae9f560d1b0ff3cb22&units=imperial&q=Marsa Matruh>

Processing Record 18 of set 15 | for Vryburg  
<http://api.openweathermap.org/data/2.5/weather?appid=090c9e86ee0d20ae9f560d1b0ff3cb22&units=imperial&q=Vryburg>

Processing Record 19 of set 15 | for Klaksvik  
<http://api.openweathermap.org/data/2.5/weather?appid=090c9e86ee0d20ae9f560d1b0ff3cb22&units=imperial&q=Klaksvik>

Processing Record 20 of set 15 | for Ushuaia  
<http://api.openweathermap.org/data/2.5/weather?appid=090c9e86ee0d20ae9f560d1b0ff3cb22&units=imperial&q=Ushuaia>

Processing Record 21 of set 15 | for Lakes Entrance  
<http://api.openweathermap.org/data/2.5/weather?appid=090c9e86ee0d20ae9f560d1b0ff3cb22&units=imperial&q=Lakes Entrance>

Processing Record 22 of set 15 | for Cerritos  
<http://api.openweathermap.org/data/2.5/weather?appid=090c9e86ee0d20ae9f560d1b0ff3cb22&units=imperial&q=Cerritos>

Processing Record 23 of set 15 | for New Norfolk  
<http://api.openweathermap.org/data/2.5/weather?appid=090c9e86ee0d20ae9f560d1b0ff3cb22&units=imperial&q=New Norfolk>

Processing Record 24 of set 15 | for Busselton  
<http://api.openweathermap.org/data/2.5/weather?appid=090c9e86ee0d20ae9f560d1b0ff3cb22&units=imperial&q=Busselton>

Processing Record 25 of set 15 | for Port Alfred  
<http://api.openweathermap.org/data/2.5/weather?appid=090c9e86ee0d20ae9f560d1b0ff3cb22&units=imperial&q=Port Alfred>

Processing Record 26 of set 15 | for Kaitangata  
<http://api.openweathermap.org/data/2.5/weather?appid=090c9e86ee0d20ae9f560d1b0ff3cb22&units=imperial&q=Kaitangata>

Processing Record 27 of set 15 | for Mataura  
<http://api.openweathermap.org/data/2.5/weather?appid=090c9e86ee0d20ae9f560d1b0ff3cb22&units=imperial&q=Mataura>

Processing Record 28 of set 15 | for Punta Arenas  
<http://api.openweathermap.org/data/2.5/weather?appid=090c9e86ee0d20ae9f560d1b0ff3cb22&units=imperial&q=Punta Arenas>

Processing Record 29 of set 15 | for Port Lincoln  
[http://api.openweathermap.org/data/2.5/weather?appid=090c9e86ee0d20ae9f560d1b0ff3cb22&units=imperial&q=Port Lincoln](http://api.openweathermap.org/data/2.5/weather?appid=090c9e86ee0d20ae9f560d1b0ff3cb22&units=imperial&q=Port%20Lincoln)

Processing Record 30 of set 15 | for Port Alfred  
[http://api.openweathermap.org/data/2.5/weather?appid=090c9e86ee0d20ae9f560d1b0ff3cb22&units=imperial&q=Port Alfred](http://api.openweathermap.org/data/2.5/weather?appid=090c9e86ee0d20ae9f560d1b0ff3cb22&units=imperial&q=Port%20Alfred)

Processing Record 31 of set 15 | for Lebu  
<http://api.openweathermap.org/data/2.5/weather?appid=090c9e86ee0d20ae9f560d1b0ff3cb22&units=imperial&q=Lebu>

Processing Record 32 of set 15 | for Williams Lake  
[http://api.openweathermap.org/data/2.5/weather?appid=090c9e86ee0d20ae9f560d1b0ff3cb22&units=imperial&q=Williams Lake](http://api.openweathermap.org/data/2.5/weather?appid=090c9e86ee0d20ae9f560d1b0ff3cb22&units=imperial&q=Williams%20Lake)

Processing Record 33 of set 15 | for Bereda  
<http://api.openweathermap.org/data/2.5/weather?appid=090c9e86ee0d20ae9f560d1b0ff3cb22&units=imperial&q=Bereda>

Processing Record 34 of set 15 | for Port Shepstone  
[http://api.openweathermap.org/data/2.5/weather?appid=090c9e86ee0d20ae9f560d1b0ff3cb22&units=imperial&q=Port Shepstone](http://api.openweathermap.org/data/2.5/weather?appid=090c9e86ee0d20ae9f560d1b0ff3cb22&units=imperial&q=Port%20Shepstone)

Processing Record 35 of set 15 | for Jackson  
<http://api.openweathermap.org/data/2.5/weather?appid=090c9e86ee0d20ae9f560d1b0ff3cb22&units=imperial&q=Jackson>

Processing Record 36 of set 15 | for Rawlins  
<http://api.openweathermap.org/data/2.5/weather?appid=090c9e86ee0d20ae9f560d1b0ff3cb22&units=imperial&q=Rawlins>

Processing Record 37 of set 15 | for San Patricio  
[http://api.openweathermap.org/data/2.5/weather?appid=090c9e86ee0d20ae9f560d1b0ff3cb22&units=imperial&q=San Patricio](http://api.openweathermap.org/data/2.5/weather?appid=090c9e86ee0d20ae9f560d1b0ff3cb22&units=imperial&q=San%20Patricio)

Processing Record 38 of set 15 | for Srednekolymsk  
<http://api.openweathermap.org/data/2.5/weather?appid=090c9e86ee0d20ae9f560d1b0ff3cb22&units=imperial&q=Srednekolymsk>

Processing Record 39 of set 15 | for Upernavik  
<http://api.openweathermap.org/data/2.5/weather?appid=090c9e86ee0d20ae9f560d1b0ff3cb22&units=imperial&q=Upernavik>

Processing Record 40 of set 15 | for Boa Vista  
[http://api.openweathermap.org/data/2.5/weather?appid=090c9e86ee0d20ae9f560d1b0ff3cb22&units=imperial&q=Boa Vista](http://api.openweathermap.org/data/2.5/weather?appid=090c9e86ee0d20ae9f560d1b0ff3cb22&units=imperial&q=Boa%20Vista)

Processing Record 41 of set 15 | for Quatre Cocos  
[http://api.openweathermap.org/data/2.5/weather?appid=090c9e86ee0d20ae9f560d1b0ff3cb22&units=imperial&q=Quatre Cocos](http://api.openweathermap.org/data/2.5/weather?appid=090c9e86ee0d20ae9f560d1b0ff3cb22&units=imperial&q=Quatre%20Cocos)

Processing Record 42 of set 15 | for Leningradskiy  
<http://api.openweathermap.org/data/2.5/weather?appid=090c9e86ee0d20ae9f560d1b0ff3cb22&units=imperial&q=Leningradskiy>

Processing Record 43 of set 15 | for Fomboni  
<http://api.openweathermap.org/data/2.5/weather?appid=090c9e86ee0d20ae9f560d1b0ff3cb22&units=imperial&q=Fomboni>

Processing Record 44 of set 15 | for Yellowknife  
<http://api.openweathermap.org/data/2.5/weather?appid=090c9e86ee0d20ae9f560d1b0ff3cb22&units=imperial&q=Yellowknife>

Processing Record 45 of set 15 | for Busselton  
<http://api.openweathermap.org/data/2.5/weather?appid=090c9e86ee0d20ae9f560d1b0ff3cb22&units=imperial&q=Busselton>

Processing Record 46 of set 15 | for Punta Arenas  
[http://api.openweathermap.org/data/2.5/weather?appid=090c9e86ee0d20ae9f560d1b0ff3cb22&units=imperial&q=Punta Arenas](http://api.openweathermap.org/data/2.5/weather?appid=090c9e86ee0d20ae9f560d1b0ff3cb22&units=imperial&q=Punta%20Arenas)

Processing Record 47 of set 15 | for Crossville  
<http://api.openweathermap.org/data/2.5/weather?appid=090c9e86ee0d20ae9f560d1b0ff3cb22&units=imperial&q=Crossville>

Processing Record 48 of set 15 | for Rikitea  
<http://api.openweathermap.org/data/2.5/weather?appid=090c9e86ee0d20ae9f560d1b0ff3cb22&units=imperial&q=Rikitea>

Processing Record 49 of set 15 | for Vao  
<http://api.openweathermap.org/data/2.5/weather?appid=090c9e86ee0d20ae9f560d1b0ff3cb22&units=imperial&q=Vao>

Processing Record 50 of set 15 | for Bredasdorp  
<http://api.openweathermap.org/data/2.5/weather?appid=090c9e86ee0d20ae9f560d1b0ff3cb22&units=imperial&q=Bredasdorp>

Processing Record 1 of set 16 | for Adrar  
<http://api.openweathermap.org/data/2.5/weather?appid=090c9e86ee0d20ae9f560d1b0ff3cb22&units=imperial&q=Adrar>

Processing Record 2 of set 16 | for Nikolskoye  
<http://api.openweathermap.org/data/2.5/weather?appid=090c9e86ee0d20ae9f560d1b0ff3cb22&units=imperial&q=Nikolskoye>

Processing Record 3 of set 16 | for Cidreira  
<http://api.openweathermap.org/data/2.5/weather?appid=090c9e86ee0d20ae9f560d1b0ff3cb22&units=imperial&q=Cidreira>

Processing Record 4 of set 16 | for Ponta Do Sol  
<http://api.openweathermap.org/data/2.5/weather?appid=090c9e86ee0d20ae9f560d1b0ff3cb22&units=imperial&q=Ponta Do Sol>

Processing Record 5 of set 16 | for Lichinga  
<http://api.openweathermap.org/data/2.5/weather?appid=090c9e86ee0d20ae9f560d1b0ff3cb22&units=imperial&q=Lichinga>

Processing Record 6 of set 16 | for Geraldton  
<http://api.openweathermap.org/data/2.5/weather?appid=090c9e86ee0d20ae9f560d1b0ff3cb22&units=imperial&q=Geraldton>

Processing Record 7 of set 16 | for Klaksvik  
<http://api.openweathermap.org/data/2.5/weather?appid=090c9e86ee0d20ae9f560d1b0ff3cb22&units=imperial&q=Klaksvik>

Processing Record 8 of set 16 | for Faya  
<http://api.openweathermap.org/data/2.5/weather?appid=090c9e86ee0d20ae9f560d1b0ff3cb22&units=imperial&q=Faya>

Processing Record 9 of set 16 | for Port Alfred  
<http://api.openweathermap.org/data/2.5/weather?appid=090c9e86ee0d20ae9f560d1b0ff3cb22&units=imperial&q=Port Alfred>

Processing Record 10 of set 16 | for Saldanha  
<http://api.openweathermap.org/data/2.5/weather?appid=090c9e86ee0d20ae9f560d1b0ff3cb22&units=imperial&q=Saldanha>

Processing Record 11 of set 16 | for Punta Arenas  
<http://api.openweathermap.org/data/2.5/weather?appid=090c9e86ee0d20ae9f560d1b0ff3cb22&units=imperial&q=Punta Arenas>

Processing Record 12 of set 16 | for Jamestown  
<http://api.openweathermap.org/data/2.5/weather?appid=090c9e86ee0d20ae9f560d1b0ff3cb22&units=imperial&q=Jamestown>

Processing Record 13 of set 16 | for Necochea  
<http://api.openweathermap.org/data/2.5/weather?appid=090c9e86ee0d20ae9f560d1b0ff3cb22&units=imperial&q=Necochea>

Processing Record 14 of set 16 | for Nantucket  
<http://api.openweathermap.org/data/2.5/weather?appid=090c9e86ee0d20ae9f560d1b0ff3cb22&units=imperial&q=Nantucket>

Processing Record 15 of set 16 | for Esperance  
<http://api.openweathermap.org/data/2.5/weather?appid=090c9e86ee0d20ae9f560d1b0ff3cb22&units=imperial&q=Esperance>

Processing Record 16 of set 16 | for Soe  
<http://api.openweathermap.org/data/2.5/weather?appid=090c9e86ee0d20ae9f560d1b0ff3cb22&units=imperial&q=Soe>

Processing Record 17 of set 16 | for Punta Arenas  
[http://api.openweathermap.org/data/2.5/weather?appid=090c9e86ee0d20ae9f560d1b0ff3cb22&units=imperial&q=Punta Arenas](http://api.openweathermap.org/data/2.5/weather?appid=090c9e86ee0d20ae9f560d1b0ff3cb22&units=imperial&q=Punta+Arenas)

Processing Record 18 of set 16 | for Yellowknife  
<http://api.openweathermap.org/data/2.5/weather?appid=090c9e86ee0d20ae9f560d1b0ff3cb22&units=imperial&q=Yellowknife>

Processing Record 19 of set 16 | for Una  
<http://api.openweathermap.org/data/2.5/weather?appid=090c9e86ee0d20ae9f560d1b0ff3cb22&units=imperial&q=Una>

Processing Record 20 of set 16 | for Whitecourt  
<http://api.openweathermap.org/data/2.5/weather?appid=090c9e86ee0d20ae9f560d1b0ff3cb22&units=imperial&q=Whitecourt>

Processing Record 21 of set 16 | for Rikitea  
<http://api.openweathermap.org/data/2.5/weather?appid=090c9e86ee0d20ae9f560d1b0ff3cb22&units=imperial&q=Rikitea>

Processing Record 22 of set 16 | for Uyuni  
<http://api.openweathermap.org/data/2.5/weather?appid=090c9e86ee0d20ae9f560d1b0ff3cb22&units=imperial&q=Uyuni>

Processing Record 23 of set 16 | for Haines Junction  
[http://api.openweathermap.org/data/2.5/weather?appid=090c9e86ee0d20ae9f560d1b0ff3cb22&units=imperial&q=Haines Junction](http://api.openweathermap.org/data/2.5/weather?appid=090c9e86ee0d20ae9f560d1b0ff3cb22&units=imperial&q=Haines+Junction)

Processing Record 24 of set 16 | for Puerto Ayora  
[http://api.openweathermap.org/data/2.5/weather?appid=090c9e86ee0d20ae9f560d1b0ff3cb22&units=imperial&q=Puerto Ayora](http://api.openweathermap.org/data/2.5/weather?appid=090c9e86ee0d20ae9f560d1b0ff3cb22&units=imperial&q=Puerto+Ayora)

Processing Record 25 of set 16 | for Sidi Ali  
[http://api.openweathermap.org/data/2.5/weather?appid=090c9e86ee0d20ae9f560d1b0ff3cb22&units=imperial&q=Sidi Ali](http://api.openweathermap.org/data/2.5/weather?appid=090c9e86ee0d20ae9f560d1b0ff3cb22&units=imperial&q=Sidi+Ali)

Processing Record 26 of set 16 | for Znamenskoye  
<http://api.openweathermap.org/data/2.5/weather?appid=090c9e86ee0d20ae9f560d1b0ff3cb22&units=imperial&q=Znamenskoye>

Processing Record 27 of set 16 | for Bluff  
<http://api.openweathermap.org/data/2.5/weather?appid=090c9e86ee0d20ae9f560d1b0ff3cb22&units=imperial&q=Bluff>

Processing Record 28 of set 16 | for Saskylakh  
<http://api.openweathermap.org/data/2.5/weather?appid=090c9e86ee0d20ae9f560d1b0ff3cb22&units=imperial&q=Saskylakh>

Processing Record 29 of set 16 | for Bulgan  
<http://api.openweathermap.org/data/2.5/weather?appid=090c9e86ee0d20ae9f560d1b0ff3cb22&units=imperial&q=Bulgan>

Processing Record 30 of set 16 | for Mataura  
<http://api.openweathermap.org/data/2.5/weather?appid=090c9e86ee0d20ae9f560d1b0ff3cb22&units=imperial&q=Mataura>

Processing Record 31 of set 16 | for Jamestown  
<http://api.openweathermap.org/data/2.5/weather?appid=090c9e86ee0d20ae9f560d1b0ff3cb22&units=imperial&q=Jamestown>

Processing Record 32 of set 16 | for Mataura  
<http://api.openweathermap.org/data/2.5/weather?appid=090c9e86ee0d20ae9f560d1b0ff3cb22&units=imperial&q=Mataura>

Processing Record 33 of set 16 | for Lata  
<http://api.openweathermap.org/data/2.5/weather?appid=090c9e86ee0d20ae9f560d1b0ff3cb22&units=imperial&q=Lata>

Processing Record 34 of set 16 | for San Cristobal  
[http://api.openweathermap.org/data/2.5/weather?appid=090c9e86ee0d20ae9f560d1b0ff3cb22&units=imperial&q=San Cristobal](http://api.openweathermap.org/data/2.5/weather?appid=090c9e86ee0d20ae9f560d1b0ff3cb22&units=imperial&q=San+Cristobal)

Processing Record 35 of set 16 | for Nikolskoye  
<http://api.openweathermap.org/data/2.5/weather?appid=090c9e86ee0d20ae9f560d1b0ff3cb22&units=imperial&q=Nikolskoye>

Processing Record 36 of set 16 | for Stepnyak  
<http://api.openweathermap.org/data/2.5/weather?appid=090c9e86ee0d20ae9f560d1b0ff3cb22&units=imperial&q=Stepnyak>

Processing Record 37 of set 16 | for Avarua  
<http://api.openweathermap.org/data/2.5/weather?appid=090c9e86ee0d20ae9f560d1b0ff3cb22&units=imperial&q=Avarua>

Processing Record 38 of set 16 | for Hovd  
<http://api.openweathermap.org/data/2.5/weather?appid=090c9e86ee0d20ae9f560d1b0ff3cb22&units=imperial&q=Hovd>

Processing Record 39 of set 16 | for Ca Mau  
<http://api.openweathermap.org/data/2.5/weather?appid=090c9e86ee0d20ae9f560d1b0ff3cb22&units=imperial&q=Ca Mau>

Processing Record 40 of set 16 | for East London  
<http://api.openweathermap.org/data/2.5/weather?appid=090c9e86ee0d20ae9f560d1b0ff3cb22&units=imperial&q=East London>

Processing Record 41 of set 16 | for Bandarbeyla  
<http://api.openweathermap.org/data/2.5/weather?appid=090c9e86ee0d20ae9f560d1b0ff3cb22&units=imperial&q=Bandarbeyla>

Processing Record 42 of set 16 | for Vila  
<http://api.openweathermap.org/data/2.5/weather?appid=090c9e86ee0d20ae9f560d1b0ff3cb22&units=imperial&q=Vila>

Processing Record 43 of set 16 | for Hobart  
<http://api.openweathermap.org/data/2.5/weather?appid=090c9e86ee0d20ae9f560d1b0ff3cb22&units=imperial&q=Hobart>

Processing Record 44 of set 16 | for Santiago  
<http://api.openweathermap.org/data/2.5/weather?appid=090c9e86ee0d20ae9f560d1b0ff3cb22&units=imperial&q=Santiago>

Processing Record 45 of set 16 | for Upernavik  
<http://api.openweathermap.org/data/2.5/weather?appid=090c9e86ee0d20ae9f560d1b0ff3cb22&units=imperial&q=Upernavik>

Processing Record 46 of set 16 | for Tabas  
<http://api.openweathermap.org/data/2.5/weather?appid=090c9e86ee0d20ae9f560d1b0ff3cb22&units=imperial&q=Tabas>

Processing Record 47 of set 16 | for Beringovskiy  
<http://api.openweathermap.org/data/2.5/weather?appid=090c9e86ee0d20ae9f560d1b0ff3cb22&units=imperial&q=Beringovskiy>

Processing Record 48 of set 16 | for Nome  
<http://api.openweathermap.org/data/2.5/weather?appid=090c9e86ee0d20ae9f560d1b0ff3cb22&units=imperial&q=Nome>

Processing Record 49 of set 16 | for Chokurdakh  
<http://api.openweathermap.org/data/2.5/weather?appid=090c9e86ee0d20ae9f560d1b0ff3cb22&units=imperial&q=Chokurdakh>

Processing Record 50 of set 16 | for Ocean City  
<http://api.openweathermap.org/data/2.5/weather?appid=090c9e86ee0d20ae9f560d1b0ff3cb22&units=imperial&q=Ocean City>

Processing Record 1 of set 17 | for Hyeres  
<http://api.openweathermap.org/data/2.5/weather?appid=090c9e86ee0d20ae9f560d1b0ff3cb22&units=imperial&q=Hyeres>

Processing Record 2 of set 17 | for Constitucion  
<http://api.openweathermap.org/data/2.5/weather?appid=090c9e86ee0d20ae9f560d1b0ff3cb22&units=imperial&q=Constitucion>

Processing Record 3 of set 17 | for Kruisfontein  
<http://api.openweathermap.org/data/2.5/weather?appid=090c9e86ee0d20ae9f560d1b0ff3cb22&units=imperial&q=Kruisfontein>

Processing Record 4 of set 17 | for Barrow  
<http://api.openweathermap.org/data/2.5/weather?appid=090c9e86ee0d20ae9f560d1b0ff3cb22&units=imperial&q=Barrow>

Processing Record 5 of set 17 | for Rikitea  
<http://api.openweathermap.org/data/2.5/weather?appid=090c9e86ee0d20ae9f560d1b0ff3cb22&units=imperial&q=Rikitea>

Processing Record 6 of set 17 | for Norman Wells  
<http://api.openweathermap.org/data/2.5/weather?appid=090c9e86ee0d20ae9f560d1b0ff3cb22&units=imperial&q=Norman Wells>

Processing Record 7 of set 17 | for Carlsbad  
<http://api.openweathermap.org/data/2.5/weather?appid=090c9e86ee0d20ae9f560d1b0ff3cb22&units=imperial&q=Carlsbad>

Processing Record 8 of set 17 | for Zyryanka  
<http://api.openweathermap.org/data/2.5/weather?appid=090c9e86ee0d20ae9f560d1b0ff3cb22&units=imperial&q=Zyryanka>

Processing Record 9 of set 17 | for Saint-Philippe  
<http://api.openweathermap.org/data/2.5/weather?appid=090c9e86ee0d20ae9f560d1b0ff3cb22&units=imperial&q=Saint-Philippe>

Processing Record 10 of set 17 | for Vilyuysk  
<http://api.openweathermap.org/data/2.5/weather?appid=090c9e86ee0d20ae9f560d1b0ff3cb22&units=imperial&q=Vilyuysk>

Processing Record 11 of set 17 | for Rikitea  
<http://api.openweathermap.org/data/2.5/weather?appid=090c9e86ee0d20ae9f560d1b0ff3cb22&units=imperial&q=Rikitea>

Processing Record 12 of set 17 | for Balikpapan  
<http://api.openweathermap.org/data/2.5/weather?appid=090c9e86ee0d20ae9f560d1b0ff3cb22&units=imperial&q=Balikpapan>

Processing Record 13 of set 17 | for Urubicha  
<http://api.openweathermap.org/data/2.5/weather?appid=090c9e86ee0d20ae9f560d1b0ff3cb22&units=imperial&q=Urubicha>

Processing Record 14 of set 17 | for Bathsheba  
<http://api.openweathermap.org/data/2.5/weather?appid=090c9e86ee0d20ae9f560d1b0ff3cb22&units=imperial&q=Bathsheba>

Processing Record 15 of set 17 | for Albany  
<http://api.openweathermap.org/data/2.5/weather?appid=090c9e86ee0d20ae9f560d1b0ff3cb22&units=imperial&q=Albany>

Processing Record 16 of set 17 | for Punta Arenas  
<http://api.openweathermap.org/data/2.5/weather?appid=090c9e86ee0d20ae9f560d1b0ff3cb22&units=imperial&q=Punta Arenas>

Processing Record 17 of set 17 | for Rikitea  
<http://api.openweathermap.org/data/2.5/weather?appid=090c9e86ee0d20ae9f560d1b0ff3cb22&units=imperial&q=Rikitea>

Processing Record 18 of set 17 | for Kaitangata  
<http://api.openweathermap.org/data/2.5/weather?appid=090c9e86ee0d20ae9f560d1b0ff3cb22&units=imperial&q=Kaitangata>

Processing Record 19 of set 17 | for Coquimbo  
<http://api.openweathermap.org/data/2.5/weather?appid=090c9e86ee0d20ae9f560d1b0ff3cb22&units=imperial&q=Coquimbo>

Processing Record 20 of set 17 | for Mlowo  
<http://api.openweathermap.org/data/2.5/weather?appid=090c9e86ee0d20ae9f560d1b0ff3cb22&units=imperial&q=Mlowo>

Processing Record 21 of set 17 | for Dovers  
<http://api.openweathermap.org/data/2.5/weather?appid=090c9e86ee0d20ae9f560d1b0ff3cb22&units=imperial&q=Dovers>

Processing Record 22 of set 17 | for Iracoubo  
<http://api.openweathermap.org/data/2.5/weather?appid=090c9e86ee0d20ae9f560d1b0ff3cb22&units=imperial&q=Iracoubo>

Processing Record 23 of set 17 | for Chuy  
<http://api.openweathermap.org/data/2.5/weather?appid=090c9e86ee0d20ae9f560d1b0ff3cb22&units=imperial&q=Chuy>



Processing Record 24 of set 17 | for Punta Arenas  
[http://api.openweathermap.org/data/2.5/weather?appid=090c9e86ee0d20ae9f560d1b0ff3cb22&units=imperial&q=Punta Arenas](http://api.openweathermap.org/data/2.5/weather?appid=090c9e86ee0d20ae9f560d1b0ff3cb22&units=imperial&q=Punta+Arenas)

Processing Record 25 of set 17 | for Arraial Do Cabo  
[http://api.openweathermap.org/data/2.5/weather?appid=090c9e86ee0d20ae9f560d1b0ff3cb22&units=imperial&q=Arraial Do Cabo](http://api.openweathermap.org/data/2.5/weather?appid=090c9e86ee0d20ae9f560d1b0ff3cb22&units=imperial&q=Arraial+Do+Cabo)

Processing Record 26 of set 17 | for Tiksi  
<http://api.openweathermap.org/data/2.5/weather?appid=090c9e86ee0d20ae9f560d1b0ff3cb22&units=imperial&q=Tiksi>

Processing Record 27 of set 17 | for Port Alfred  
[http://api.openweathermap.org/data/2.5/weather?appid=090c9e86ee0d20ae9f560d1b0ff3cb22&units=imperial&q=Port Alfred](http://api.openweathermap.org/data/2.5/weather?appid=090c9e86ee0d20ae9f560d1b0ff3cb22&units=imperial&q=Port+Alfred)

Processing Record 28 of set 17 | for Susanville  
<http://api.openweathermap.org/data/2.5/weather?appid=090c9e86ee0d20ae9f560d1b0ff3cb22&units=imperial&q=Susanville>

Processing Record 29 of set 17 | for Korsakovo  
<http://api.openweathermap.org/data/2.5/weather?appid=090c9e86ee0d20ae9f560d1b0ff3cb22&units=imperial&q=Korsakovo>

Processing Record 30 of set 17 | for Portland  
<http://api.openweathermap.org/data/2.5/weather?appid=090c9e86ee0d20ae9f560d1b0ff3cb22&units=imperial&q=Portland>

Processing Record 31 of set 17 | for Birjand  
<http://api.openweathermap.org/data/2.5/weather?appid=090c9e86ee0d20ae9f560d1b0ff3cb22&units=imperial&q=Birjand>

Processing Record 32 of set 17 | for Pemba  
<http://api.openweathermap.org/data/2.5/weather?appid=090c9e86ee0d20ae9f560d1b0ff3cb22&units=imperial&q=Pemba>

Processing Record 33 of set 17 | for Nakusp  
<http://api.openweathermap.org/data/2.5/weather?appid=090c9e86ee0d20ae9f560d1b0ff3cb22&units=imperial&q=Nakusp>

Processing Record 34 of set 17 | for Margherita  
<http://api.openweathermap.org/data/2.5/weather?appid=090c9e86ee0d20ae9f560d1b0ff3cb22&units=imperial&q=Margherita>

Processing Record 35 of set 17 | for Chokurdakh  
<http://api.openweathermap.org/data/2.5/weather?appid=090c9e86ee0d20ae9f560d1b0ff3cb22&units=imperial&q=Chokurdakh>

Processing Record 36 of set 17 | for Rikitea  
<http://api.openweathermap.org/data/2.5/weather?appid=090c9e86ee0d20ae9f560d1b0ff3cb22&units=imperial&q=Rikitea>

Processing Record 37 of set 17 | for Praia  
<http://api.openweathermap.org/data/2.5/weather?appid=090c9e86ee0d20ae9f560d1b0ff3cb22&units=imperial&q=Praia>

Processing Record 38 of set 17 | for Ahuimanu  
<http://api.openweathermap.org/data/2.5/weather?appid=090c9e86ee0d20ae9f560d1b0ff3cb22&units=imperial&q=Ahuimanu>

Processing Record 39 of set 17 | for Camapua  
<http://api.openweathermap.org/data/2.5/weather?appid=090c9e86ee0d20ae9f560d1b0ff3cb22&units=imperial&q=Camapua>

Processing Record 40 of set 17 | for Guerrero Negro  
[http://api.openweathermap.org/data/2.5/weather?appid=090c9e86ee0d20ae9f560d1b0ff3cb22&units=imperial&q=Guerrero Negro](http://api.openweathermap.org/data/2.5/weather?appid=090c9e86ee0d20ae9f560d1b0ff3cb22&units=imperial&q=Guerrero+Negro)

Processing Record 41 of set 17 | for Nemuro  
<http://api.openweathermap.org/data/2.5/weather?appid=090c9e86ee0d20ae9f560d1b0ff3cb22&units=imperial&q=Nemuro>

Processing Record 42 of set 17 | for Hilo  
<http://api.openweathermap.org/data/2.5/weather?appid=090c9e86ee0d20ae9f560d1b0ff3cb22&units=imperial&q=Hilo>

Processing Record 43 of set 17 | for North Bend

<http://api.openweathermap.org/data/2.5/weather?appid=090c9e86ee0d20ae9f560d1b0ff3cb22&units=imperial&q=North Bend>

Processing Record 44 of set 17 | for Bluff

<http://api.openweathermap.org/data/2.5/weather?appid=090c9e86ee0d20ae9f560d1b0ff3cb22&units=imperial&q=Bluff>

Processing Record 45 of set 17 | for Chuy

<http://api.openweathermap.org/data/2.5/weather?appid=090c9e86ee0d20ae9f560d1b0ff3cb22&units=imperial&q=Chuy>

Processing Record 46 of set 17 | for Jamestown

<http://api.openweathermap.org/data/2.5/weather?appid=090c9e86ee0d20ae9f560d1b0ff3cb22&units=imperial&q=Jamestown>

Processing Record 47 of set 17 | for Ushuaia

<http://api.openweathermap.org/data/2.5/weather?appid=090c9e86ee0d20ae9f560d1b0ff3cb22&units=imperial&q=Ushuaia>

Processing Record 48 of set 17 | for Mahebourg

<http://api.openweathermap.org/data/2.5/weather?appid=090c9e86ee0d20ae9f560d1b0ff3cb22&units=imperial&q=Mahebourg>

Processing Record 49 of set 17 | for Ushuaia

<http://api.openweathermap.org/data/2.5/weather?appid=090c9e86ee0d20ae9f560d1b0ff3cb22&units=imperial&q=Ushuaia>

Processing Record 50 of set 17 | for Lavrentiya

<http://api.openweathermap.org/data/2.5/weather?appid=090c9e86ee0d20ae9f560d1b0ff3cb22&units=imperial&q=Lavrentiya>

Processing Record 1 of set 18 | for Busselton

<http://api.openweathermap.org/data/2.5/weather?appid=090c9e86ee0d20ae9f560d1b0ff3cb22&units=imperial&q=Busselton>

Processing Record 2 of set 18 | for Araouane

<http://api.openweathermap.org/data/2.5/weather?appid=090c9e86ee0d20ae9f560d1b0ff3cb22&units=imperial&q=Araouane>

Processing Record 3 of set 18 | for Hermanus

<http://api.openweathermap.org/data/2.5/weather?appid=090c9e86ee0d20ae9f560d1b0ff3cb22&units=imperial&q=Hermanus>

Processing Record 4 of set 18 | for Hilo

<http://api.openweathermap.org/data/2.5/weather?appid=090c9e86ee0d20ae9f560d1b0ff3cb22&units=imperial&q=Hilo>

Processing Record 5 of set 18 | for Clonakilty

<http://api.openweathermap.org/data/2.5/weather?appid=090c9e86ee0d20ae9f560d1b0ff3cb22&units=imperial&q=Clonakilty>

Processing Record 6 of set 18 | for Barrow

<http://api.openweathermap.org/data/2.5/weather?appid=090c9e86ee0d20ae9f560d1b0ff3cb22&units=imperial&q=Barrow>

Processing Record 7 of set 18 | for Caravelas

<http://api.openweathermap.org/data/2.5/weather?appid=090c9e86ee0d20ae9f560d1b0ff3cb22&units=imperial&q=Caravelas>

Processing Record 8 of set 18 | for Busselton

<http://api.openweathermap.org/data/2.5/weather?appid=090c9e86ee0d20ae9f560d1b0ff3cb22&units=imperial&q=Busselton>

Processing Record 9 of set 18 | for Lazaro Cardenas

<http://api.openweathermap.org/data/2.5/weather?appid=090c9e86ee0d20ae9f560d1b0ff3cb22&units=imperial&q=Lazaro Cardenas>

Processing Record 10 of set 18 | for Constitucion

<http://api.openweathermap.org/data/2.5/weather?appid=090c9e86ee0d20ae9f560d1b0ff3cb22&units=imperial&q=Constitucion>

Processing Record 11 of set 18 | for Jamestown

<http://api.openweathermap.org/data/2.5/weather?appid=090c9e86ee0d20ae9f560d1b0ff3cb22&units=imperial&q=Jamestown>

Processing Record 12 of set 18 | for Kodiak  
<http://api.openweathermap.org/data/2.5/weather?appid=090c9e86ee0d20ae9f560d1b0ff3cb22&units=imperial&q=Kodiak>

Processing Record 13 of set 18 | for Beira  
<http://api.openweathermap.org/data/2.5/weather?appid=090c9e86ee0d20ae9f560d1b0ff3cb22&units=imperial&q=Beira>

Processing Record 14 of set 18 | for Nishihara  
<http://api.openweathermap.org/data/2.5/weather?appid=090c9e86ee0d20ae9f560d1b0ff3cb22&units=imperial&q=Nishihara>

Processing Record 15 of set 18 | for Hidrolandia  
<http://api.openweathermap.org/data/2.5/weather?appid=090c9e86ee0d20ae9f560d1b0ff3cb22&units=imperial&q=Hidrolandia>

Processing Record 16 of set 18 | for Okhotsk  
<http://api.openweathermap.org/data/2.5/weather?appid=090c9e86ee0d20ae9f560d1b0ff3cb22&units=imperial&q=Okhotsk>

Processing Record 17 of set 18 | for Ushuaia  
<http://api.openweathermap.org/data/2.5/weather?appid=090c9e86ee0d20ae9f560d1b0ff3cb22&units=imperial&q=Ushuaia>

Processing Record 18 of set 18 | for Carupano  
<http://api.openweathermap.org/data/2.5/weather?appid=090c9e86ee0d20ae9f560d1b0ff3cb22&units=imperial&q=Carupano>

Processing Record 19 of set 18 | for Xiongzhou  
<http://api.openweathermap.org/data/2.5/weather?appid=090c9e86ee0d20ae9f560d1b0ff3cb22&units=imperial&q=Xiongzhou>

Processing Record 20 of set 18 | for Mataura  
<http://api.openweathermap.org/data/2.5/weather?appid=090c9e86ee0d20ae9f560d1b0ff3cb22&units=imperial&q=Mataura>

Processing Record 21 of set 18 | for Bluff  
<http://api.openweathermap.org/data/2.5/weather?appid=090c9e86ee0d20ae9f560d1b0ff3cb22&units=imperial&q=Bluff>

Processing Record 22 of set 18 | for Port Alfred  
<http://api.openweathermap.org/data/2.5/weather?appid=090c9e86ee0d20ae9f560d1b0ff3cb22&units=imperial&q=Port Alfred>

Processing Record 23 of set 18 | for Winslow  
<http://api.openweathermap.org/data/2.5/weather?appid=090c9e86ee0d20ae9f560d1b0ff3cb22&units=imperial&q=Winslow>

Processing Record 24 of set 18 | for Sao Filipe  
<http://api.openweathermap.org/data/2.5/weather?appid=090c9e86ee0d20ae9f560d1b0ff3cb22&units=imperial&q=Sao Filipe>

Processing Record 25 of set 18 | for Ushuaia  
<http://api.openweathermap.org/data/2.5/weather?appid=090c9e86ee0d20ae9f560d1b0ff3cb22&units=imperial&q=Ushuaia>

Processing Record 26 of set 18 | for Hobart  
<http://api.openweathermap.org/data/2.5/weather?appid=090c9e86ee0d20ae9f560d1b0ff3cb22&units=imperial&q=Hobart>

Processing Record 27 of set 18 | for Camopi  
<http://api.openweathermap.org/data/2.5/weather?appid=090c9e86ee0d20ae9f560d1b0ff3cb22&units=imperial&q=Camopi>

Processing Record 28 of set 18 | for Kaitangata  
<http://api.openweathermap.org/data/2.5/weather?appid=090c9e86ee0d20ae9f560d1b0ff3cb22&units=imperial&q=Kaitangata>

Processing Record 29 of set 18 | for La Ronge  
<http://api.openweathermap.org/data/2.5/weather?appid=090c9e86ee0d20ae9f560d1b0ff3cb22&units=imperial&q=La Ronge>

Processing Record 30 of set 18 | for Cape Town  
<http://api.openweathermap.org/data/2.5/weather?appid=090c9e86ee0d20ae9f560d1b0ff3cb22&units=imperial&q=Cape Town>

Processing Record 31 of set 18 | for New Norfolk  
[http://api.openweathermap.org/data/2.5/weather?appid=090c9e86ee0d20ae9f560d1b0ff3cb22&units=imperial&q=New Norfolk](http://api.openweathermap.org/data/2.5/weather?appid=090c9e86ee0d20ae9f560d1b0ff3cb22&units=imperial&q=New%20Norfolk)

Processing Record 32 of set 18 | for Cape Town  
[http://api.openweathermap.org/data/2.5/weather?appid=090c9e86ee0d20ae9f560d1b0ff3cb22&units=imperial&q=Cape Town](http://api.openweathermap.org/data/2.5/weather?appid=090c9e86ee0d20ae9f560d1b0ff3cb22&units=imperial&q=Cape%20Town)

Processing Record 33 of set 18 | for Ushuaia  
<http://api.openweathermap.org/data/2.5/weather?appid=090c9e86ee0d20ae9f560d1b0ff3cb22&units=imperial&q=Ushuaia>

Processing Record 34 of set 18 | for Castro  
<http://api.openweathermap.org/data/2.5/weather?appid=090c9e86ee0d20ae9f560d1b0ff3cb22&units=imperial&q=Castro>

Processing Record 35 of set 18 | for Palatka  
<http://api.openweathermap.org/data/2.5/weather?appid=090c9e86ee0d20ae9f560d1b0ff3cb22&units=imperial&q=Palatka>

Processing Record 36 of set 18 | for Ginir  
<http://api.openweathermap.org/data/2.5/weather?appid=090c9e86ee0d20ae9f560d1b0ff3cb22&units=imperial&q=Ginir>

Processing Record 37 of set 18 | for Lasa  
<http://api.openweathermap.org/data/2.5/weather?appid=090c9e86ee0d20ae9f560d1b0ff3cb22&units=imperial&q=Lasa>

Processing Record 38 of set 18 | for Rabo De Peixe  
[http://api.openweathermap.org/data/2.5/weather?appid=090c9e86ee0d20ae9f560d1b0ff3cb22&units=imperial&q=Rabo De Peixe](http://api.openweathermap.org/data/2.5/weather?appid=090c9e86ee0d20ae9f560d1b0ff3cb22&units=imperial&q=Rabo%20De%20Peixe)

Processing Record 39 of set 18 | for Ilulissat  
<http://api.openweathermap.org/data/2.5/weather?appid=090c9e86ee0d20ae9f560d1b0ff3cb22&units=imperial&q=Ilulissat>

Processing Record 40 of set 18 | for Hilo  
<http://api.openweathermap.org/data/2.5/weather?appid=090c9e86ee0d20ae9f560d1b0ff3cb22&units=imperial&q=Hilo>

Processing Record 41 of set 18 | for Longyearbyen  
<http://api.openweathermap.org/data/2.5/weather?appid=090c9e86ee0d20ae9f560d1b0ff3cb22&units=imperial&q=Longyearbyen>

Processing Record 42 of set 18 | for Galle  
<http://api.openweathermap.org/data/2.5/weather?appid=090c9e86ee0d20ae9f560d1b0ff3cb22&units=imperial&q=Galle>

Processing Record 43 of set 18 | for Ketchikan  
<http://api.openweathermap.org/data/2.5/weather?appid=090c9e86ee0d20ae9f560d1b0ff3cb22&units=imperial&q=Ketchikan>

Processing Record 44 of set 18 | for Alice Springs  
[http://api.openweathermap.org/data/2.5/weather?appid=090c9e86ee0d20ae9f560d1b0ff3cb22&units=imperial&q=Alice Springs](http://api.openweathermap.org/data/2.5/weather?appid=090c9e86ee0d20ae9f560d1b0ff3cb22&units=imperial&q=Alice%20Springs)

Processing Record 45 of set 18 | for Gladstone  
<http://api.openweathermap.org/data/2.5/weather?appid=090c9e86ee0d20ae9f560d1b0ff3cb22&units=imperial&q=Gladstone>

Processing Record 46 of set 18 | for Aykhal  
<http://api.openweathermap.org/data/2.5/weather?appid=090c9e86ee0d20ae9f560d1b0ff3cb22&units=imperial&q=Aykhal>

Processing Record 47 of set 18 | for Busselton  
<http://api.openweathermap.org/data/2.5/weather?appid=090c9e86ee0d20ae9f560d1b0ff3cb22&units=imperial&q=Busselton>

Processing Record 48 of set 18 | for Punta Arenas  
[http://api.openweathermap.org/data/2.5/weather?appid=090c9e86ee0d20ae9f560d1b0ff3cb22&units=imperial&q=Punta Arenas](http://api.openweathermap.org/data/2.5/weather?appid=090c9e86ee0d20ae9f560d1b0ff3cb22&units=imperial&q=Punta%20Arenas)

Processing Record 49 of set 18 | for Nanortalik  
<http://api.openweathermap.org/data/2.5/weather?appid=090c9e86ee0d20ae9f560d1b0ff3cb22&units=imperial&q=Nanortalik>

Processing Record 50 of set 18 | for Bijie  
<http://api.openweathermap.org/data/2.5/weather?appid=090c9e86ee0d20ae9f560d1b0ff3cb22&units=imperial&q=Bijie>

Processing Record 1 of set 19 | for Monrovia  
<http://api.openweathermap.org/data/2.5/weather?appid=090c9e86ee0d20ae9f560d1b0ff3cb22&units=imperial&q=Monrovia>

Processing Record 2 of set 19 | for Rikitea  
<http://api.openweathermap.org/data/2.5/weather?appid=090c9e86ee0d20ae9f560d1b0ff3cb22&units=imperial&q=Rikitea>

Processing Record 3 of set 19 | for Manggar  
<http://api.openweathermap.org/data/2.5/weather?appid=090c9e86ee0d20ae9f560d1b0ff3cb22&units=imperial&q=Manggar>

Processing Record 4 of set 19 | for Hermanus  
<http://api.openweathermap.org/data/2.5/weather?appid=090c9e86ee0d20ae9f560d1b0ff3cb22&units=imperial&q=Hermanus>

Processing Record 5 of set 19 | for Jamundi  
<http://api.openweathermap.org/data/2.5/weather?appid=090c9e86ee0d20ae9f560d1b0ff3cb22&units=imperial&q=Jamundi>

Processing Record 6 of set 19 | for Talcahuano  
<http://api.openweathermap.org/data/2.5/weather?appid=090c9e86ee0d20ae9f560d1b0ff3cb22&units=imperial&q=Talcahuano>

Processing Record 7 of set 19 | for Mataura  
<http://api.openweathermap.org/data/2.5/weather?appid=090c9e86ee0d20ae9f560d1b0ff3cb22&units=imperial&q=Mataura>

Processing Record 8 of set 19 | for Chifeng  
<http://api.openweathermap.org/data/2.5/weather?appid=090c9e86ee0d20ae9f560d1b0ff3cb22&units=imperial&q=Chifeng>

Processing Record 9 of set 19 | for Atuona  
<http://api.openweathermap.org/data/2.5/weather?appid=090c9e86ee0d20ae9f560d1b0ff3cb22&units=imperial&q=Atuona>

Processing Record 10 of set 19 | for Chuy  
<http://api.openweathermap.org/data/2.5/weather?appid=090c9e86ee0d20ae9f560d1b0ff3cb22&units=imperial&q=Chuy>

Processing Record 11 of set 19 | for Tasiilaq  
<http://api.openweathermap.org/data/2.5/weather?appid=090c9e86ee0d20ae9f560d1b0ff3cb22&units=imperial&q=Tasiilaq>

Processing Record 12 of set 19 | for La Ronge  
<http://api.openweathermap.org/data/2.5/weather?appid=090c9e86ee0d20ae9f560d1b0ff3cb22&units=imperial&q=La Ronge>

Processing Record 13 of set 19 | for Carnarvon  
<http://api.openweathermap.org/data/2.5/weather?appid=090c9e86ee0d20ae9f560d1b0ff3cb22&units=imperial&q=Carnarvon>

Processing Record 14 of set 19 | for Kapaa  
<http://api.openweathermap.org/data/2.5/weather?appid=090c9e86ee0d20ae9f560d1b0ff3cb22&units=imperial&q=Kapaa>

Processing Record 15 of set 19 | for Avarua  
<http://api.openweathermap.org/data/2.5/weather?appid=090c9e86ee0d20ae9f560d1b0ff3cb22&units=imperial&q=Avarua>

Processing Record 16 of set 19 | for Coquimbo  
<http://api.openweathermap.org/data/2.5/weather?appid=090c9e86ee0d20ae9f560d1b0ff3cb22&units=imperial&q=Coquimbo>

Processing Record 17 of set 19 | for Kavieng  
<http://api.openweathermap.org/data/2.5/weather?appid=090c9e86ee0d20ae9f560d1b0ff3cb22&units=imperial&q=Kavieng>

Processing Record 18 of set 19 | for Kapaa  
<http://api.openweathermap.org/data/2.5/weather?appid=090c9e86ee0d20ae9f560d1b0ff3cb22&units=imperial&q=Kapaa>

Processing Record 19 of set 19 | for Dalvik  
<http://api.openweathermap.org/data/2.5/weather?appid=090c9e86ee0d20ae9f560d1b0ff3cb22&units=imperial&q=Dalvik>

Processing Record 20 of set 19 | for Constitucion  
<http://api.openweathermap.org/data/2.5/weather?appid=090c9e86ee0d20ae9f560d1b0ff3cb22&units=imperial&q=Constitucion>

Processing Record 21 of set 19 | for Cuamba  
<http://api.openweathermap.org/data/2.5/weather?appid=090c9e86ee0d20ae9f560d1b0ff3cb22&units=imperial&q=Cuamba>

Processing Record 22 of set 19 | for Bambous Virieux  
<http://api.openweathermap.org/data/2.5/weather?appid=090c9e86ee0d20ae9f560d1b0ff3cb22&units=imperial&q=Bambous Virieux>

Processing Record 23 of set 19 | for Saskylakh  
<http://api.openweathermap.org/data/2.5/weather?appid=090c9e86ee0d20ae9f560d1b0ff3cb22&units=imperial&q=Saskylakh>

Processing Record 24 of set 19 | for Bolobo  
<http://api.openweathermap.org/data/2.5/weather?appid=090c9e86ee0d20ae9f560d1b0ff3cb22&units=imperial&q=Bolobo>

Processing Record 25 of set 19 | for Atikokan  
<http://api.openweathermap.org/data/2.5/weather?appid=090c9e86ee0d20ae9f560d1b0ff3cb22&units=imperial&q=Atikokan>

Processing Record 26 of set 19 | for Bambous Virieux  
<http://api.openweathermap.org/data/2.5/weather?appid=090c9e86ee0d20ae9f560d1b0ff3cb22&units=imperial&q=Bambous Virieux>

Processing Record 27 of set 19 | for Taoudenni  
<http://api.openweathermap.org/data/2.5/weather?appid=090c9e86ee0d20ae9f560d1b0ff3cb22&units=imperial&q=Taoudenni>

Processing Record 28 of set 19 | for Rikitea  
<http://api.openweathermap.org/data/2.5/weather?appid=090c9e86ee0d20ae9f560d1b0ff3cb22&units=imperial&q=Rikitea>

Processing Record 29 of set 19 | for East London  
<http://api.openweathermap.org/data/2.5/weather?appid=090c9e86ee0d20ae9f560d1b0ff3cb22&units=imperial&q=East London>

Processing Record 30 of set 19 | for Avera  
<http://api.openweathermap.org/data/2.5/weather?appid=090c9e86ee0d20ae9f560d1b0ff3cb22&units=imperial&q=Avera>

Processing Record 31 of set 19 | for Bambous Virieux  
<http://api.openweathermap.org/data/2.5/weather?appid=090c9e86ee0d20ae9f560d1b0ff3cb22&units=imperial&q=Bambous Virieux>

Processing Record 32 of set 19 | for Castro  
<http://api.openweathermap.org/data/2.5/weather?appid=090c9e86ee0d20ae9f560d1b0ff3cb22&units=imperial&q=Castro>

Processing Record 33 of set 19 | for Tabou  
<http://api.openweathermap.org/data/2.5/weather?appid=090c9e86ee0d20ae9f560d1b0ff3cb22&units=imperial&q=Tabou>

Processing Record 34 of set 19 | for Provideniya  
<http://api.openweathermap.org/data/2.5/weather?appid=090c9e86ee0d20ae9f560d1b0ff3cb22&units=imperial&q=Provideniya>

Processing Record 35 of set 19 | for Oranjemund  
<http://api.openweathermap.org/data/2.5/weather?appid=090c9e86ee0d20ae9f560d1b0ff3cb22&units=imperial&q=Oranjemund>

Processing Record 36 of set 19 | for Souillac  
<http://api.openweathermap.org/data/2.5/weather?appid=090c9e86ee0d20ae9f560d1b0ff3cb22&units=imperial&q=Souillac>

Processing Record 37 of set 19 | for Fernie  
<http://api.openweathermap.org/data/2.5/weather?appid=090c9e86ee0d20ae9f560d1b0ff3cb22&units=imperial&q=Fernie>

Processing Record 38 of set 19 | for Benalla  
<http://api.openweathermap.org/data/2.5/weather?appid=090c9e86ee0d20ae9f560d1b0ff3cb22&units=imperial&q=Benalla>

Processing Record 39 of set 19 | for Geraldton  
<http://api.openweathermap.org/data/2.5/weather?appid=090c9e86ee0d20ae9f560d1b0ff3cb22&units=imperial&q=Geraldton>

Processing Record 40 of set 19 | for Saint-Pierre  
<http://api.openweathermap.org/data/2.5/weather?appid=090c9e86ee0d20ae9f560d1b0ff3cb22&units=imperial&q=Saint-Pierre>

Processing Record 41 of set 19 | for Ushuaia  
<http://api.openweathermap.org/data/2.5/weather?appid=090c9e86ee0d20ae9f560d1b0ff3cb22&units=imperial&q=Ushuaia>

Processing Record 42 of set 19 | for Tura  
<http://api.openweathermap.org/data/2.5/weather?appid=090c9e86ee0d20ae9f560d1b0ff3cb22&units=imperial&q=Tura>

Processing Record 43 of set 19 | for Zhigansk  
<http://api.openweathermap.org/data/2.5/weather?appid=090c9e86ee0d20ae9f560d1b0ff3cb22&units=imperial&q=Zhigansk>

Processing Record 44 of set 19 | for Cody  
<http://api.openweathermap.org/data/2.5/weather?appid=090c9e86ee0d20ae9f560d1b0ff3cb22&units=imperial&q=Cody>

Processing Record 45 of set 19 | for Daoukro  
<http://api.openweathermap.org/data/2.5/weather?appid=090c9e86ee0d20ae9f560d1b0ff3cb22&units=imperial&q=Daoukro>

Processing Record 46 of set 19 | for Kem  
<http://api.openweathermap.org/data/2.5/weather?appid=090c9e86ee0d20ae9f560d1b0ff3cb22&units=imperial&q=Kem>

Processing Record 47 of set 19 | for Tasiilaq  
<http://api.openweathermap.org/data/2.5/weather?appid=090c9e86ee0d20ae9f560d1b0ff3cb22&units=imperial&q=Tasiilaq>

Processing Record 48 of set 19 | for Albany  
<http://api.openweathermap.org/data/2.5/weather?appid=090c9e86ee0d20ae9f560d1b0ff3cb22&units=imperial&q=Albany>

Processing Record 49 of set 19 | for Ust-Ilimsk  
<http://api.openweathermap.org/data/2.5/weather?appid=090c9e86ee0d20ae9f560d1b0ff3cb22&units=imperial&q=Ust-Ilimsk>

Processing Record 50 of set 19 | for San Guillermo  
<http://api.openweathermap.org/data/2.5/weather?appid=090c9e86ee0d20ae9f560d1b0ff3cb22&units=imperial&q=San Guillermo>

Processing Record 1 of set 20 | for Albany  
<http://api.openweathermap.org/data/2.5/weather?appid=090c9e86ee0d20ae9f560d1b0ff3cb22&units=imperial&q=Albany>

Processing Record 2 of set 20 | for Ostrovnoy  
<http://api.openweathermap.org/data/2.5/weather?appid=090c9e86ee0d20ae9f560d1b0ff3cb22&units=imperial&q=Ostrovnoy>

Processing Record 3 of set 20 | for Maumere  
<http://api.openweathermap.org/data/2.5/weather?appid=090c9e86ee0d20ae9f560d1b0ff3cb22&units=imperial&q=Maumere>

Processing Record 4 of set 20 | for Lucea  
<http://api.openweathermap.org/data/2.5/weather?appid=090c9e86ee0d20ae9f560d1b0ff3cb22&units=imperial&q=Lucea>

Processing Record 5 of set 20 | for Khatanga  
<http://api.openweathermap.org/data/2.5/weather?appid=090c9e86ee0d20ae9f560d1b0ff3cb22&units=imperial&q=Khatanga>

Processing Record 6 of set 20 | for Chuy  
<http://api.openweathermap.org/data/2.5/weather?appid=090c9e86ee0d20ae9f560d1b0ff3cb22&units=imperial&q=Chuy>

Processing Record 7 of set 20 | for Mildura  
<http://api.openweathermap.org/data/2.5/weather?appid=090c9e86ee0d20ae9f560d1b0ff3cb22&units=imperial&q=Mildura>

Processing Record 8 of set 20 | for Torbay  
<http://api.openweathermap.org/data/2.5/weather?appid=090c9e86ee0d20ae9f560d1b0ff3cb22&units=imperial&q=Torbay>

Processing Record 9 of set 20 | for Ushuaia  
<http://api.openweathermap.org/data/2.5/weather?appid=090c9e86ee0d20ae9f560d1b0ff3cb22&units=imperial&q=Ushuaia>

Processing Record 10 of set 20 | for Hofn  
<http://api.openweathermap.org/data/2.5/weather?appid=090c9e86ee0d20ae9f560d1b0ff3cb22&units=imperial&q=Hofn>

Processing Record 11 of set 20 | for Albany  
<http://api.openweathermap.org/data/2.5/weather?appid=090c9e86ee0d20ae9f560d1b0ff3cb22&units=imperial&q=Albany>

Processing Record 12 of set 20 | for Biak  
<http://api.openweathermap.org/data/2.5/weather?appid=090c9e86ee0d20ae9f560d1b0ff3cb22&units=imperial&q=Biak>

Processing Record 13 of set 20 | for La Ronge  
<http://api.openweathermap.org/data/2.5/weather?appid=090c9e86ee0d20ae9f560d1b0ff3cb22&units=imperial&q=La Ronge>

Processing Record 14 of set 20 | for Ushuaia  
<http://api.openweathermap.org/data/2.5/weather?appid=090c9e86ee0d20ae9f560d1b0ff3cb22&units=imperial&q=Ushuaia>

Processing Record 15 of set 20 | for Port Lincoln  
<http://api.openweathermap.org/data/2.5/weather?appid=090c9e86ee0d20ae9f560d1b0ff3cb22&units=imperial&q=Port Lincoln>

Processing Record 16 of set 20 | for Saurimo  
<http://api.openweathermap.org/data/2.5/weather?appid=090c9e86ee0d20ae9f560d1b0ff3cb22&units=imperial&q=Saurimo>

Processing Record 17 of set 20 | for Grindavik  
<http://api.openweathermap.org/data/2.5/weather?appid=090c9e86ee0d20ae9f560d1b0ff3cb22&units=imperial&q=Grindavik>

Processing Record 18 of set 20 | for Qandala  
<http://api.openweathermap.org/data/2.5/weather?appid=090c9e86ee0d20ae9f560d1b0ff3cb22&units=imperial&q=Qandala>

Processing Record 19 of set 20 | for Buje  
<http://api.openweathermap.org/data/2.5/weather?appid=090c9e86ee0d20ae9f560d1b0ff3cb22&units=imperial&q=Buje>

Processing Record 20 of set 20 | for Sinjar  
<http://api.openweathermap.org/data/2.5/weather?appid=090c9e86ee0d20ae9f560d1b0ff3cb22&units=imperial&q=Sinjar>

Processing Record 21 of set 20 | for Albany  
<http://api.openweathermap.org/data/2.5/weather?appid=090c9e86ee0d20ae9f560d1b0ff3cb22&units=imperial&q=Albany>

Processing Record 22 of set 20 | for Ribeira Grande  
<http://api.openweathermap.org/data/2.5/weather?appid=090c9e86ee0d20ae9f560d1b0ff3cb22&units=imperial&q=Ribeira Grande>

Processing Record 23 of set 20 | for Barrow  
<http://api.openweathermap.org/data/2.5/weather?appid=090c9e86ee0d20ae9f560d1b0ff3cb22&units=imperial&q=Barrow>

Processing Record 24 of set 20 | for Allahganj  
<http://api.openweathermap.org/data/2.5/weather?appid=090c9e86ee0d20ae9f560d1b0ff3cb22&units=imperial&q=Allahganj>

Processing Record 25 of set 20 | for Kavieng  
<http://api.openweathermap.org/data/2.5/weather?appid=090c9e86ee0d20ae9f560d1b0ff3cb22&units=imperial&q=Kavieng>



Processing Record 26 of set 20 | for Toora-Khem  
<http://api.openweathermap.org/data/2.5/weather?appid=090c9e86ee0d20ae9f560d1b0ff3cb22&units=imperial&q=Toora-Khem>

Processing Record 27 of set 20 | for Mangan  
<http://api.openweathermap.org/data/2.5/weather?appid=090c9e86ee0d20ae9f560d1b0ff3cb22&units=imperial&q=Mangan>

Processing Record 28 of set 20 | for Hay River  
<http://api.openweathermap.org/data/2.5/weather?appid=090c9e86ee0d20ae9f560d1b0ff3cb22&units=imperial&q=Hay River>

Processing Record 29 of set 20 | for Arosa  
<http://api.openweathermap.org/data/2.5/weather?appid=090c9e86ee0d20ae9f560d1b0ff3cb22&units=imperial&q=Arosa>

Processing Record 30 of set 20 | for Falakata  
<http://api.openweathermap.org/data/2.5/weather?appid=090c9e86ee0d20ae9f560d1b0ff3cb22&units=imperial&q=Falakata>

Processing Record 31 of set 20 | for Rikitea  
<http://api.openweathermap.org/data/2.5/weather?appid=090c9e86ee0d20ae9f560d1b0ff3cb22&units=imperial&q=Rikitea>

Processing Record 32 of set 20 | for Barrow  
<http://api.openweathermap.org/data/2.5/weather?appid=090c9e86ee0d20ae9f560d1b0ff3cb22&units=imperial&q=Barrow>

Processing Record 33 of set 20 | for Cape Town  
<http://api.openweathermap.org/data/2.5/weather?appid=090c9e86ee0d20ae9f560d1b0ff3cb22&units=imperial&q=Cape Town>

Processing Record 34 of set 20 | for Guerrero Negro  
<http://api.openweathermap.org/data/2.5/weather?appid=090c9e86ee0d20ae9f560d1b0ff3cb22&units=imperial&q=Guerrero Negro>

Processing Record 35 of set 20 | for Saint-Philippe  
<http://api.openweathermap.org/data/2.5/weather?appid=090c9e86ee0d20ae9f560d1b0ff3cb22&units=imperial&q=Saint-Philippe>

Processing Record 36 of set 20 | for Mataura  
<http://api.openweathermap.org/data/2.5/weather?appid=090c9e86ee0d20ae9f560d1b0ff3cb22&units=imperial&q=Mataura>

Processing Record 37 of set 20 | for Tiksi  
<http://api.openweathermap.org/data/2.5/weather?appid=090c9e86ee0d20ae9f560d1b0ff3cb22&units=imperial&q=Tiksi>

Processing Record 38 of set 20 | for Poum  
<http://api.openweathermap.org/data/2.5/weather?appid=090c9e86ee0d20ae9f560d1b0ff3cb22&units=imperial&q=Poum>

Processing Record 39 of set 20 | for Cap Malheureux  
<http://api.openweathermap.org/data/2.5/weather?appid=090c9e86ee0d20ae9f560d1b0ff3cb22&units=imperial&q=Cap Malheureux>

Processing Record 40 of set 20 | for Lata  
<http://api.openweathermap.org/data/2.5/weather?appid=090c9e86ee0d20ae9f560d1b0ff3cb22&units=imperial&q=Lata>

Processing Record 41 of set 20 | for Los Llanos De Aridane  
<http://api.openweathermap.org/data/2.5/weather?appid=090c9e86ee0d20ae9f560d1b0ff3cb22&units=imperial&q=Los Llanos De Aridane>

Processing Record 42 of set 20 | for Carnarvon  
<http://api.openweathermap.org/data/2.5/weather?appid=090c9e86ee0d20ae9f560d1b0ff3cb22&units=imperial&q=Carnarvon>

Processing Record 43 of set 20 | for Port Alfred  
<http://api.openweathermap.org/data/2.5/weather?appid=090c9e86ee0d20ae9f560d1b0ff3cb22&units=imperial&q=Port Alfred>

Processing Record 44 of set 20 | for Ushuaia  
<http://api.openweathermap.org/data/2.5/weather?appid=090c9e86ee0d20ae9f560d1b0ff3cb22&units=imperial&q=Ushuaia>

Processing Record 45 of set 20 | for Butka  
<http://api.openweathermap.org/data/2.5/weather?appid=090c9e86ee0d20ae9f560d1b0ff3cb22&units=imperial&q=Butka>

Processing Record 46 of set 20 | for Busselton  
<http://api.openweathermap.org/data/2.5/weather?appid=090c9e86ee0d20ae9f560d1b0ff3cb22&units=imperial&q=Busselton>

Processing Record 47 of set 20 | for Hermanus  
<http://api.openweathermap.org/data/2.5/weather?appid=090c9e86ee0d20ae9f560d1b0ff3cb22&units=imperial&q=Hermanus>

Processing Record 48 of set 20 | for Ushuaia  
<http://api.openweathermap.org/data/2.5/weather?appid=090c9e86ee0d20ae9f560d1b0ff3cb22&units=imperial&q=Ushuaia>

Processing Record 49 of set 20 | for Sao Jose Da Coroa Grande  
<http://api.openweathermap.org/data/2.5/weather?appid=090c9e86ee0d20ae9f560d1b0ff3cb22&units=imperial&q=Sao Jose Da Coroa Grande>

Processing Record 50 of set 20 | for Matura  
<http://api.openweathermap.org/data/2.5/weather?appid=090c9e86ee0d20ae9f560d1b0ff3cb22&units=imperial&q=Matura>

Processing Record 1 of set 21 | for Evanston  
<http://api.openweathermap.org/data/2.5/weather?appid=090c9e86ee0d20ae9f560d1b0ff3cb22&units=imperial&q=Evanston>

Processing Record 2 of set 21 | for Najran  
<http://api.openweathermap.org/data/2.5/weather?appid=090c9e86ee0d20ae9f560d1b0ff3cb22&units=imperial&q=Najran>

Processing Record 3 of set 21 | for Puerto Ayora  
<http://api.openweathermap.org/data/2.5/weather?appid=090c9e86ee0d20ae9f560d1b0ff3cb22&units=imperial&q=Puerto Ayora>

Processing Record 4 of set 21 | for Kapaa  
<http://api.openweathermap.org/data/2.5/weather?appid=090c9e86ee0d20ae9f560d1b0ff3cb22&units=imperial&q=Kapaa>

Processing Record 5 of set 21 | for Qaanaaq  
<http://api.openweathermap.org/data/2.5/weather?appid=090c9e86ee0d20ae9f560d1b0ff3cb22&units=imperial&q=Qaanaaq>

Processing Record 6 of set 21 | for Albany  
<http://api.openweathermap.org/data/2.5/weather?appid=090c9e86ee0d20ae9f560d1b0ff3cb22&units=imperial&q=Albany>

Processing Record 7 of set 21 | for Bredasdorp  
<http://api.openweathermap.org/data/2.5/weather?appid=090c9e86ee0d20ae9f560d1b0ff3cb22&units=imperial&q=Bredasdorp>

Processing Record 8 of set 21 | for Ewa Beach  
<http://api.openweathermap.org/data/2.5/weather?appid=090c9e86ee0d20ae9f560d1b0ff3cb22&units=imperial&q=Ewa Beach>

Processing Record 9 of set 21 | for Lompoc  
<http://api.openweathermap.org/data/2.5/weather?appid=090c9e86ee0d20ae9f560d1b0ff3cb22&units=imperial&q=Lompoc>

Processing Record 10 of set 21 | for Albany  
<http://api.openweathermap.org/data/2.5/weather?appid=090c9e86ee0d20ae9f560d1b0ff3cb22&units=imperial&q=Albany>

Processing Record 11 of set 21 | for Barrow  
<http://api.openweathermap.org/data/2.5/weather?appid=090c9e86ee0d20ae9f560d1b0ff3cb22&units=imperial&q=Barrow>

Processing Record 12 of set 21 | for Port Blair  
<http://api.openweathermap.org/data/2.5/weather?appid=090c9e86ee0d20ae9f560d1b0ff3cb22&units=imperial&q=Port Blair>

Processing Record 13 of set 21 | for Komsomolskiy  
<http://api.openweathermap.org/data/2.5/weather?appid=090c9e86ee0d20ae9f560d1b0ff3cb22&units=imperial&q=Komsomolskiy>

Processing Record 14 of set 21 | for Kurilsk  
<http://api.openweathermap.org/data/2.5/weather?appid=090c9e86ee0d20ae9f560d1b0ff3cb22&units=imperial&q=Kurilsk>

Processing Record 15 of set 21 | for Orange Cove  
<http://api.openweathermap.org/data/2.5/weather?appid=090c9e86ee0d20ae9f560d1b0ff3cb22&units=imperial&q=Orange Cove>

Processing Record 16 of set 21 | for Atuona  
<http://api.openweathermap.org/data/2.5/weather?appid=090c9e86ee0d20ae9f560d1b0ff3cb22&units=imperial&q=Atuona>

Processing Record 17 of set 21 | for Mataura  
<http://api.openweathermap.org/data/2.5/weather?appid=090c9e86ee0d20ae9f560d1b0ff3cb22&units=imperial&q=Mataura>

Processing Record 18 of set 21 | for Kapaa  
<http://api.openweathermap.org/data/2.5/weather?appid=090c9e86ee0d20ae9f560d1b0ff3cb22&units=imperial&q=Kapaa>

Processing Record 19 of set 21 | for Lac Du Bonnet  
<http://api.openweathermap.org/data/2.5/weather?appid=090c9e86ee0d20ae9f560d1b0ff3cb22&units=imperial&q=Lac Du Bonnet>

Processing Record 20 of set 21 | for Ushuaia  
<http://api.openweathermap.org/data/2.5/weather?appid=090c9e86ee0d20ae9f560d1b0ff3cb22&units=imperial&q=Ushuaia>

Processing Record 21 of set 21 | for Dingle  
<http://api.openweathermap.org/data/2.5/weather?appid=090c9e86ee0d20ae9f560d1b0ff3cb22&units=imperial&q=Dingle>

Processing Record 22 of set 21 | for Ribeira Grande  
<http://api.openweathermap.org/data/2.5/weather?appid=090c9e86ee0d20ae9f560d1b0ff3cb22&units=imperial&q=Ribeira Grande>

Processing Record 23 of set 21 | for Albany  
<http://api.openweathermap.org/data/2.5/weather?appid=090c9e86ee0d20ae9f560d1b0ff3cb22&units=imperial&q=Albany>

Processing Record 24 of set 21 | for Bluff  
<http://api.openweathermap.org/data/2.5/weather?appid=090c9e86ee0d20ae9f560d1b0ff3cb22&units=imperial&q=Bluff>

Processing Record 25 of set 21 | for Burns Lake  
<http://api.openweathermap.org/data/2.5/weather?appid=090c9e86ee0d20ae9f560d1b0ff3cb22&units=imperial&q=Burns Lake>

Processing Record 26 of set 21 | for Kapaa  
<http://api.openweathermap.org/data/2.5/weather?appid=090c9e86ee0d20ae9f560d1b0ff3cb22&units=imperial&q=Kapaa>

Processing Record 27 of set 21 | for Ushuaia  
<http://api.openweathermap.org/data/2.5/weather?appid=090c9e86ee0d20ae9f560d1b0ff3cb22&units=imperial&q=Ushuaia>

Processing Record 28 of set 21 | for Albany  
<http://api.openweathermap.org/data/2.5/weather?appid=090c9e86ee0d20ae9f560d1b0ff3cb22&units=imperial&q=Albany>

Processing Record 29 of set 21 | for San Ramon  
<http://api.openweathermap.org/data/2.5/weather?appid=090c9e86ee0d20ae9f560d1b0ff3cb22&units=imperial&q=San Ramon>

Processing Record 30 of set 21 | for Roald  
<http://api.openweathermap.org/data/2.5/weather?appid=090c9e86ee0d20ae9f560d1b0ff3cb22&units=imperial&q=Roald>

Processing Record 31 of set 21 | for Ponta Do Sol  
<http://api.openweathermap.org/data/2.5/weather?appid=090c9e86ee0d20ae9f560d1b0ff3cb22&units=imperial&q=Ponta Do Sol>

Processing Record 32 of set 21 | for Busselton  
<http://api.openweathermap.org/data/2.5/weather?appid=090c9e86ee0d20ae9f560d1b0ff3cb22&units=imperial&q=Busselton>

Processing Record 33 of set 21 | for Barrow  
<http://api.openweathermap.org/data/2.5/weather?appid=090c9e86ee0d20ae9f560d1b0ff3cb22&units=imperial&q=Barrow>

Processing Record 34 of set 21 | for Malingin  
<http://api.openweathermap.org/data/2.5/weather?appid=090c9e86ee0d20ae9f560d1b0ff3cb22&units=imperial&q=Malingin>

Processing Record 35 of set 21 | for Chara  
<http://api.openweathermap.org/data/2.5/weather?appid=090c9e86ee0d20ae9f560d1b0ff3cb22&units=imperial&q=Chara>

Processing Record 36 of set 21 | for Puerto Colombia  
<http://api.openweathermap.org/data/2.5/weather?appid=090c9e86ee0d20ae9f560d1b0ff3cb22&units=imperial&q=Puerto Colombia>

Processing Record 37 of set 21 | for Bat Khela  
<http://api.openweathermap.org/data/2.5/weather?appid=090c9e86ee0d20ae9f560d1b0ff3cb22&units=imperial&q=Bat Khela>

Processing Record 38 of set 21 | for Cape Town  
<http://api.openweathermap.org/data/2.5/weather?appid=090c9e86ee0d20ae9f560d1b0ff3cb22&units=imperial&q=Cape Town>

Processing Record 39 of set 21 | for Lorengau  
<http://api.openweathermap.org/data/2.5/weather?appid=090c9e86ee0d20ae9f560d1b0ff3cb22&units=imperial&q=Lorengau>

Processing Record 40 of set 21 | for Sidney  
<http://api.openweathermap.org/data/2.5/weather?appid=090c9e86ee0d20ae9f560d1b0ff3cb22&units=imperial&q=Sidney>

Processing Record 41 of set 21 | for Kedrovyy  
<http://api.openweathermap.org/data/2.5/weather?appid=090c9e86ee0d20ae9f560d1b0ff3cb22&units=imperial&q=Kedrovyy>

Processing Record 42 of set 21 | for Meadow Lake  
<http://api.openweathermap.org/data/2.5/weather?appid=090c9e86ee0d20ae9f560d1b0ff3cb22&units=imperial&q=Meadow Lake>

Processing Record 43 of set 21 | for Georgetown  
<http://api.openweathermap.org/data/2.5/weather?appid=090c9e86ee0d20ae9f560d1b0ff3cb22&units=imperial&q=Georgetown>

Processing Record 44 of set 21 | for Hobyo  
<http://api.openweathermap.org/data/2.5/weather?appid=090c9e86ee0d20ae9f560d1b0ff3cb22&units=imperial&q=Hobyo>

Processing Record 45 of set 21 | for Punta Arenas  
<http://api.openweathermap.org/data/2.5/weather?appid=090c9e86ee0d20ae9f560d1b0ff3cb22&units=imperial&q=Punta Arenas>

Processing Record 46 of set 21 | for Kalengwa  
<http://api.openweathermap.org/data/2.5/weather?appid=090c9e86ee0d20ae9f560d1b0ff3cb22&units=imperial&q=Kalengwa>

Processing Record 47 of set 21 | for Kautokeino  
<http://api.openweathermap.org/data/2.5/weather?appid=090c9e86ee0d20ae9f560d1b0ff3cb22&units=imperial&q=Kautokeino>

Processing Record 48 of set 21 | for Pangai  
<http://api.openweathermap.org/data/2.5/weather?appid=090c9e86ee0d20ae9f560d1b0ff3cb22&units=imperial&q=Pangai>

Processing Record 49 of set 21 | for Baiquan  
<http://api.openweathermap.org/data/2.5/weather?appid=090c9e86ee0d20ae9f560d1b0ff3cb22&units=imperial&q=Baiquan>

Processing Record 50 of set 21 | for Vila Velha  
<http://api.openweathermap.org/data/2.5/weather?appid=090c9e86ee0d20ae9f560d1b0ff3cb22&units=imperial&q=Vila Velha>

Processing Record 1 of set 22 | for Katsuura  
<http://api.openweathermap.org/data/2.5/weather?appid=090c9e86ee0d20ae9f560d1b0ff3cb22&units=imperial&q=Katsuura>

Processing Record 2 of set 22 | for Hermanus  
<http://api.openweathermap.org/data/2.5/weather?appid=090c9e86ee0d20ae9f560d1b0ff3cb22&units=imperial&q=Hermanus>

Processing Record 3 of set 22 | for Saint-Georges  
<http://api.openweathermap.org/data/2.5/weather?appid=090c9e86ee0d20ae9f560d1b0ff3cb22&units=imperial&q=Saint-Georges>

Processing Record 4 of set 22 | for Torbay  
<http://api.openweathermap.org/data/2.5/weather?appid=090c9e86ee0d20ae9f560d1b0ff3cb22&units=imperial&q=Torbay>

Processing Record 5 of set 22 | for Saint Anthony  
<http://api.openweathermap.org/data/2.5/weather?appid=090c9e86ee0d20ae9f560d1b0ff3cb22&units=imperial&q=Saint Anthony>

Processing Record 6 of set 22 | for Bredasdorp  
<http://api.openweathermap.org/data/2.5/weather?appid=090c9e86ee0d20ae9f560d1b0ff3cb22&units=imperial&q=Bredasdorp>

Processing Record 7 of set 22 | for Baykalsk  
<http://api.openweathermap.org/data/2.5/weather?appid=090c9e86ee0d20ae9f560d1b0ff3cb22&units=imperial&q=Baykalsk>

Processing Record 8 of set 22 | for Cape Town  
<http://api.openweathermap.org/data/2.5/weather?appid=090c9e86ee0d20ae9f560d1b0ff3cb22&units=imperial&q=Cape Town>

Processing Record 9 of set 22 | for Gulabpura  
<http://api.openweathermap.org/data/2.5/weather?appid=090c9e86ee0d20ae9f560d1b0ff3cb22&units=imperial&q=Gulabpura>

Processing Record 10 of set 22 | for Aranos  
<http://api.openweathermap.org/data/2.5/weather?appid=090c9e86ee0d20ae9f560d1b0ff3cb22&units=imperial&q=Aranos>

Processing Record 11 of set 22 | for Shenjiamen  
<http://api.openweathermap.org/data/2.5/weather?appid=090c9e86ee0d20ae9f560d1b0ff3cb22&units=imperial&q=Shenjiamen>

Processing Record 12 of set 22 | for Troitskoye  
<http://api.openweathermap.org/data/2.5/weather?appid=090c9e86ee0d20ae9f560d1b0ff3cb22&units=imperial&q=Troitskoye>

Processing Record 13 of set 22 | for Bay Roberts  
<http://api.openweathermap.org/data/2.5/weather?appid=090c9e86ee0d20ae9f560d1b0ff3cb22&units=imperial&q=Bay Roberts>

Processing Record 14 of set 22 | for Ponta Delgada  
<http://api.openweathermap.org/data/2.5/weather?appid=090c9e86ee0d20ae9f560d1b0ff3cb22&units=imperial&q=Ponta Delgada>

Processing Record 15 of set 22 | for Kaitangata  
<http://api.openweathermap.org/data/2.5/weather?appid=090c9e86ee0d20ae9f560d1b0ff3cb22&units=imperial&q=Kaitangata>

Processing Record 16 of set 22 | for Jamestown  
<http://api.openweathermap.org/data/2.5/weather?appid=090c9e86ee0d20ae9f560d1b0ff3cb22&units=imperial&q=Jamestown>

Processing Record 17 of set 22 | for Clonakilty  
<http://api.openweathermap.org/data/2.5/weather?appid=090c9e86ee0d20ae9f560d1b0ff3cb22&units=imperial&q=Clonakilty>

Processing Record 18 of set 22 | for Skjervoy  
<http://api.openweathermap.org/data/2.5/weather?appid=090c9e86ee0d20ae9f560d1b0ff3cb22&units=imperial&q=Skjervoy>

Processing Record 19 of set 22 | for Ancud  
<http://api.openweathermap.org/data/2.5/weather?appid=090c9e86ee0d20ae9f560d1b0ff3cb22&units=imperial&q=Ancud>

Processing Record 20 of set 22 | for Kulu  
<http://api.openweathermap.org/data/2.5/weather?appid=090c9e86ee0d20ae9f560d1b0ff3cb22&units=imperial&q=Kulu>

Processing Record 21 of set 22 | for Atuona  
http://api.openweathermap.org/data/2.5/weather?appid=090c9e86ee0d20ae9f560d1b0ff3cb22&units=imperial&q=Atuona  
Processing Record 22 of set 22 | for Ushuaia  
http://api.openweathermap.org/data/2.5/weather?appid=090c9e86ee0d20ae9f560d1b0ff3cb22&units=imperial&q=Ushuaia  
Processing Record 23 of set 22 | for Esperance  
http://api.openweathermap.org/data/2.5/weather?appid=090c9e86ee0d20ae9f560d1b0ff3cb22&units=imperial&q=Esperance  
Processing Record 24 of set 22 | for Ushuaia  
http://api.openweathermap.org/data/2.5/weather?appid=090c9e86ee0d20ae9f560d1b0ff3cb22&units=imperial&q=Ushuaia  
Processing Record 25 of set 22 | for Ribeira Grande  
http://api.openweathermap.org/data/2.5/weather?appid=090c9e86ee0d20ae9f560d1b0ff3cb22&units=imperial&q=Ribeira Grande  
Processing Record 26 of set 22 | for Lamu  
http://api.openweathermap.org/data/2.5/weather?appid=090c9e86ee0d20ae9f560d1b0ff3cb22&units=imperial&q=Lamu  
Processing Record 27 of set 22 | for Kachiry  
http://api.openweathermap.org/data/2.5/weather?appid=090c9e86ee0d20ae9f560d1b0ff3cb22&units=imperial&q=Kachiry  
Processing Record 28 of set 22 | for Broken Hill  
http://api.openweathermap.org/data/2.5/weather?appid=090c9e86ee0d20ae9f560d1b0ff3cb22&units=imperial&q=Broken Hill  
Processing Record 29 of set 22 | for Avarua  
http://api.openweathermap.org/data/2.5/weather?appid=090c9e86ee0d20ae9f560d1b0ff3cb22&units=imperial&q=Avarua  
Processing Record 30 of set 22 | for Mataura  
http://api.openweathermap.org/data/2.5/weather?appid=090c9e86ee0d20ae9f560d1b0ff3cb22&units=imperial&q=Mataura  
Processing Record 31 of set 22 | for Bluff  
http://api.openweathermap.org/data/2.5/weather?appid=090c9e86ee0d20ae9f560d1b0ff3cb22&units=imperial&q=Bluff  
Processing Record 32 of set 22 | for Kavieng  
http://api.openweathermap.org/data/2.5/weather?appid=090c9e86ee0d20ae9f560d1b0ff3cb22&units=imperial&q=Kavieng

In [30]: `print(len(cities))`

1132

In [31]: `print(len(cit_y))`

1236

```
In [32]: weather_dict = {
    "City": cities,
    "Cloudiness": cloud,
    "Country": Country,
    "Date": Date,
    "Humidity": humi,
    "Latitude": lat,
    "Longitude": long,
    "Max Temp": temp,
    "Wind": wind
}
weather_data_dropped = pd.DataFrame(weather_dict)
weather_data = weather_data_dropped.drop_duplicates('City')
weather_data.head(10)
weather_data.to_csv(r'../starter_code/WeatherDataFrame.csv')
#for x in range(len(cities)):
#    storage = owm.get_current(x, **settings)
#    Current_weather_city[x] = storage[x]
```

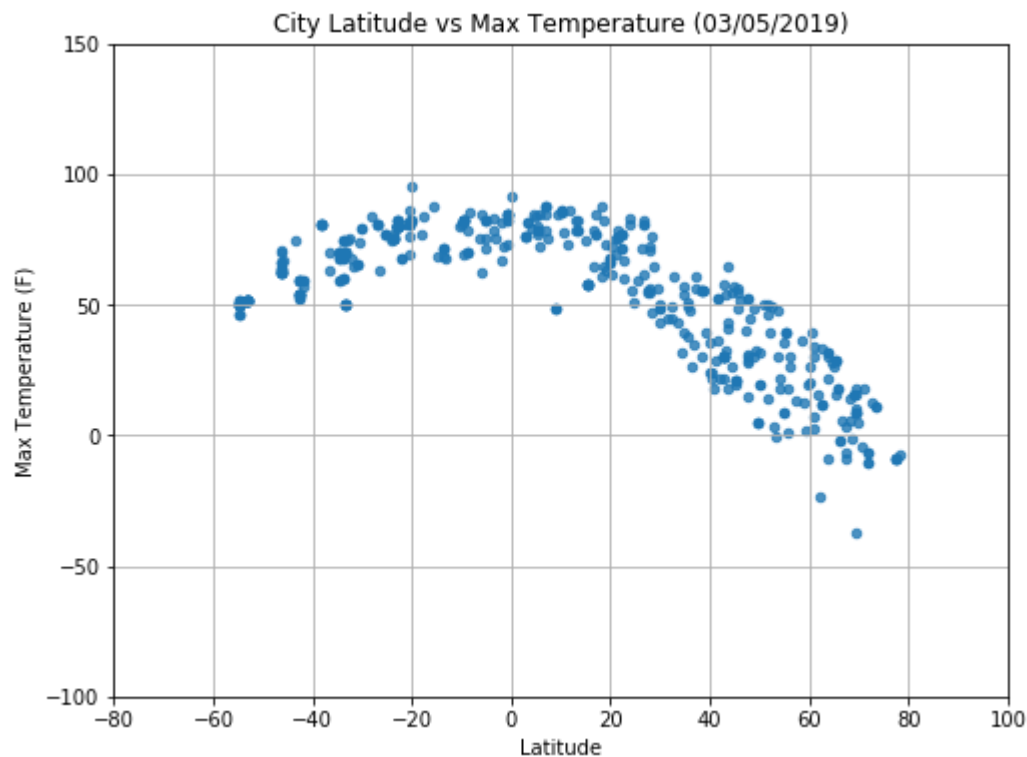
```
In [33]: weather_data.count()
```

```
Out[33]: City          499
Cloudiness          499
Country            499
Date               499
Humidity           499
Latitude           499
Longitude          499
Max Temp           499
Wind               499
dtype: int64
```

```
In [42]:
```

```
In [51]: #plt.scatter(weather_data["Latitude"], weather_data["Temp"], marker="o")

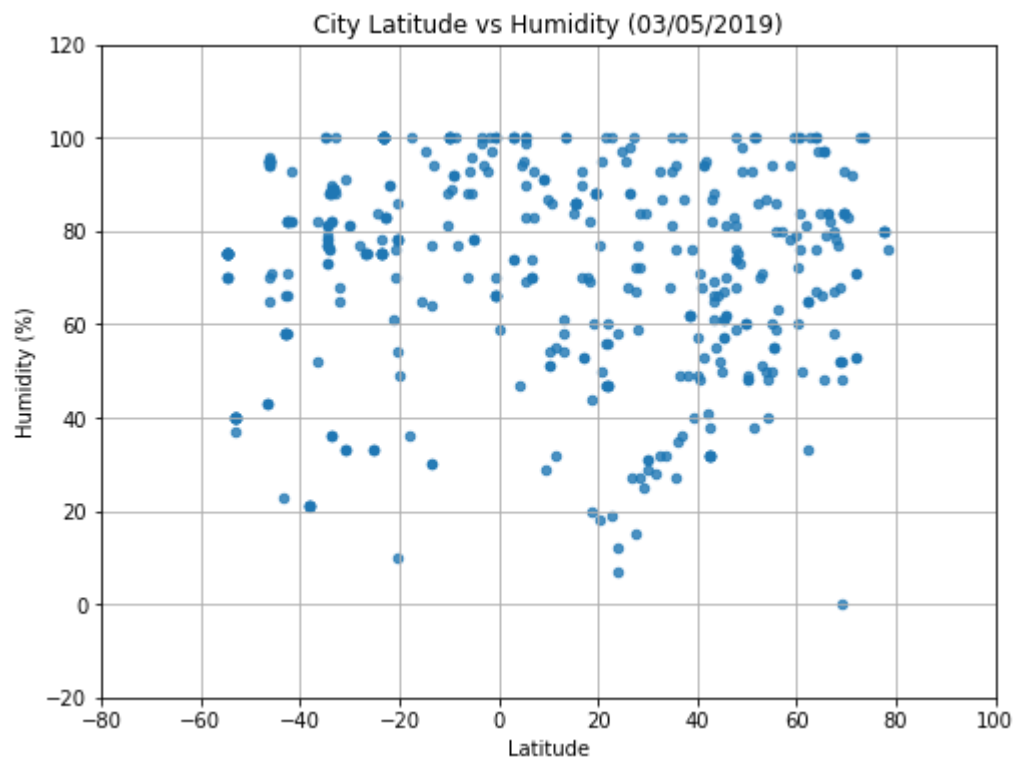
# Incorporate the other graph properties
ax = weather_data.plot(kind="scatter", x="Latitude", y="Max Temp", marker="o",
grid=True, alpha=0.8, facecolor="lightskyblue", figsize=(8,6))
plt.title("City Latitude vs Max Temperature (03/05/2019)")
plt.ylabel("Max Temperature (F)")
plt.xlabel("Latitude")
plt.grid(True)
plt.ylim(-100,150)
plt.xlim(-80,100)
# Save the figure
#plt.savefig("TemperatureInWorldCities.png")
# Show plot
plt.savefig("../starter_code/Max_Temperature.png")
```





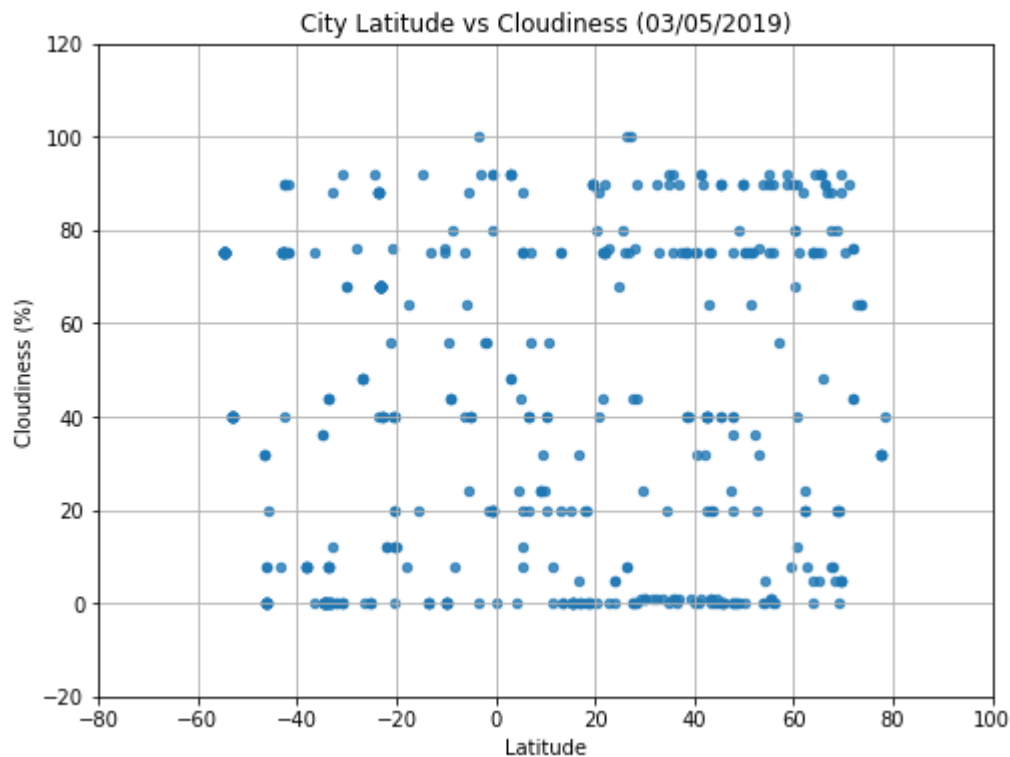
```
In [47]: #plt.scatter(weather_data["Latitude"], weather_data["Humidity"], marker="o")

# Incorporate the other graph properties
ax = weather_data.plot(kind="scatter", x="Latitude", y="Humidity", marker="o",
grid=True, alpha=0.8, figsize=(8,6))
plt.title("City Latitude vs Humidity (03/05/2019)")
plt.ylabel("Humidity (%)")
plt.xlabel("Latitude")
plt.grid(True)
plt.ylim(-20,120)
plt.xlim(-80,100)
# Save the figure
#plt.savefig("HumidityInWorldCities.png")
# Show plot
plt.savefig("../starter_code/Humidity.png")
plt.show()
```



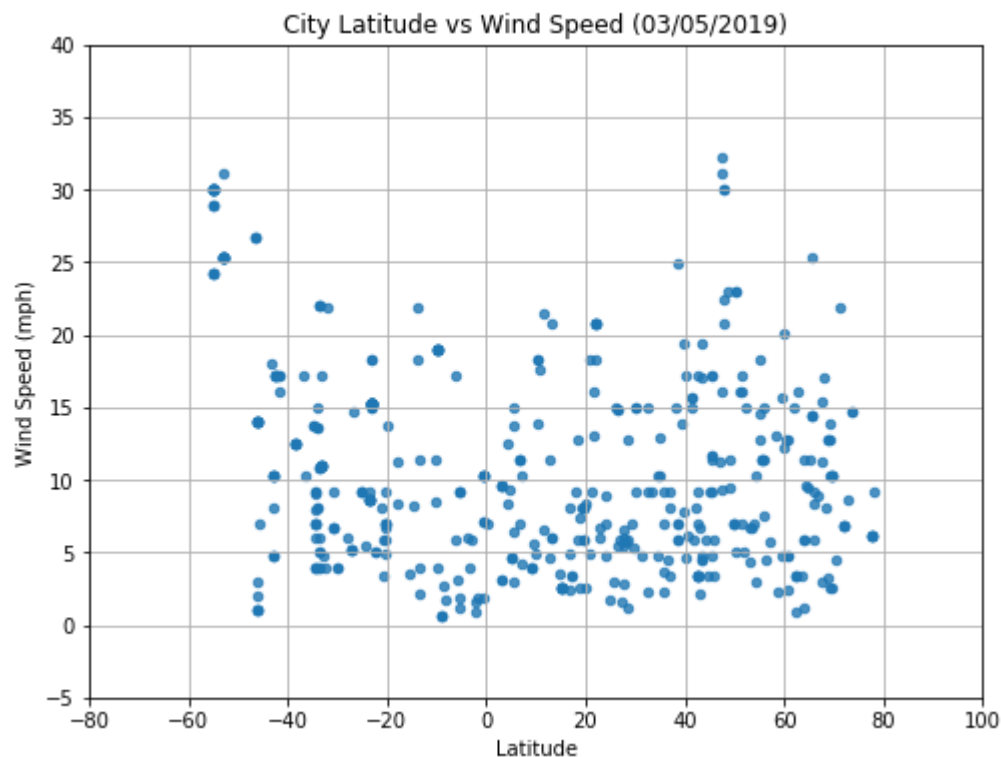
```
In [48]: #plt.scatter(weather_data["Latitude"], weather_data["Cloudiness"], marker="o")

# Incorporate the other graph properties
ax = weather_data.plot(kind="scatter", x="Latitude", y="Cloudiness", marker=
"o", grid=True, alpha=0.8, figsize=(8,6))
plt.title("City Latitude vs Cloudiness (03/05/2019)")
plt.ylabel("Cloudiness (%)")
plt.xlabel("Latitude")
plt.grid(True)
plt.ylim(-20,120)
plt.xlim(-80,100)
# Save the figure
#plt.savefig("CloudinessInWorldCities.png")
# Show plot
plt.savefig("../starter_code/Cloudiness.png")
```



```
In [49]: #plt.scatter(weather_data["Latitude"], weather_data["Wind"], marker="o")

# Incorporate the other graph properties
ax = weather_data.plot(kind="scatter", x="Latitude", y="Wind", marker="o", grid=True, alpha=0.8, figsize=(8,6))
plt.title("City Latitude vs Wind Speed (03/05/2019)")
plt.ylabel("Wind Speed (mph)")
plt.xlabel("Latitude")
plt.grid(True)
plt.ylim(-5,40)
plt.xlim(-80,100)
plt.savefig("../starter_code/Wind.png")
#plt.facecolor='b'
# Save the figure
#plt.savefig("WindInWorldCities.png")
# Show plot
#ax.set_facecolor('skyblue')
#fig, ax = plt.subplots()
```



In [ ]: