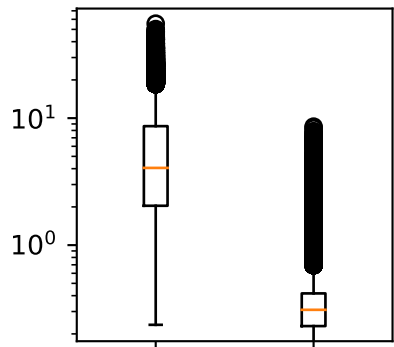
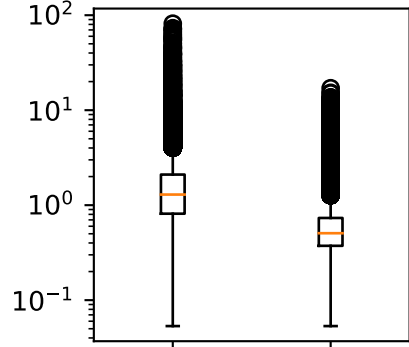


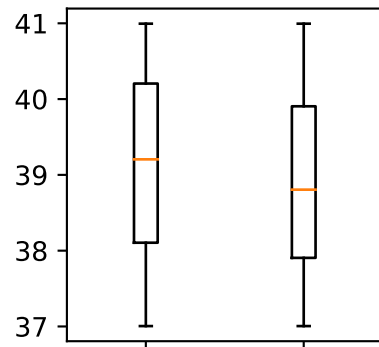
intensity std dev



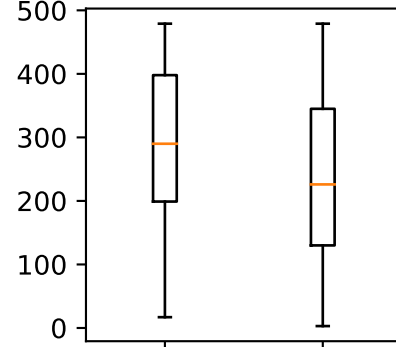
intensity median



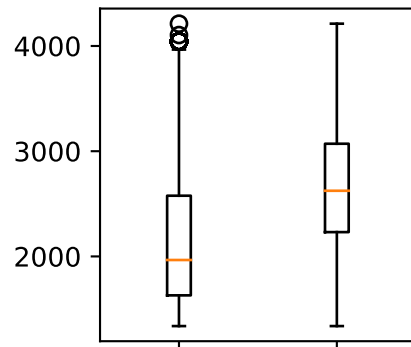
latitude



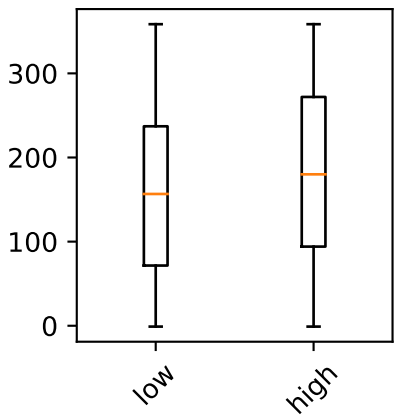
duration



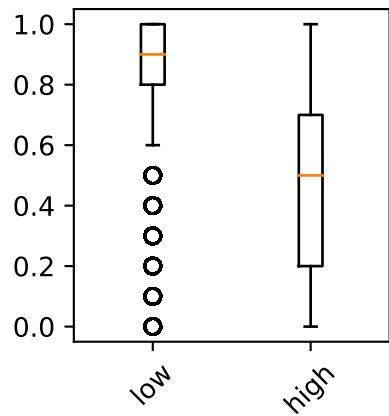
elevation



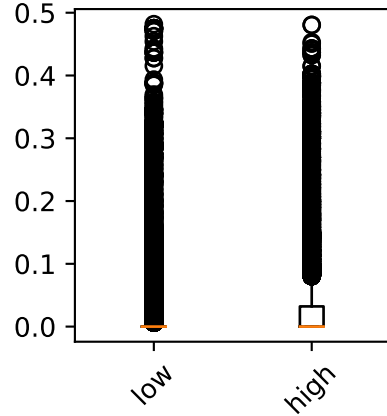
aspect



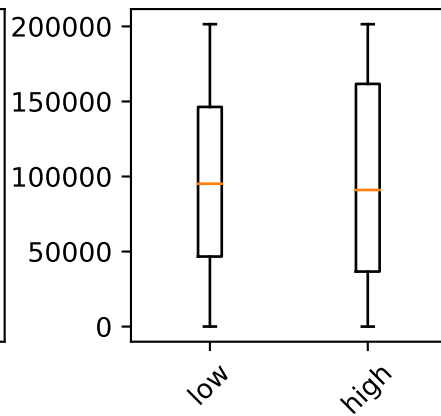
RQI min



RQI std dev



area



velocity

