

Tables

- Capital Ind
- City Name
- Last Election Date
- Metro Ind
- State
- Measure Names
- Birth
- Death Rate
- Per Person Income
- Population Current
- Latitude (generated)
- Longitude (generat...
- NationData (Count)
- Measure Values

Filters

Marks

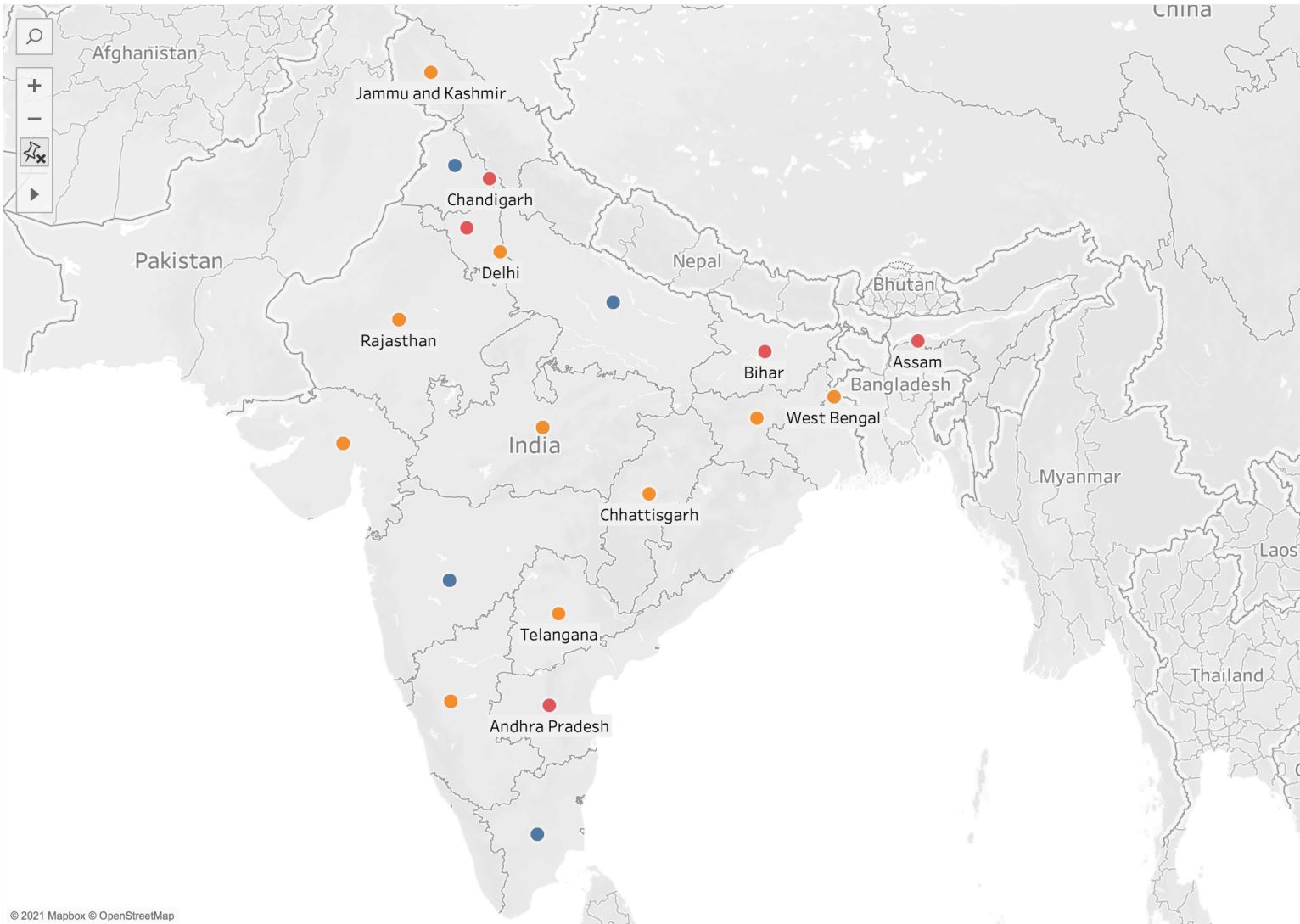
Automatic

Color Size Label

Detail Tooltip

YEAR(L... State

Creating a Filled map



YEAR(Last Electi...

2014

2015

2016

2017

Tables

Abc	Capital Ind
Abc	City Name
Abc	Last Election Date
Abc	Metro Ind
Abc	State
Abc	Measure Names
#	Birth
#	Death Rate
#	Per Person Income
#	Population Current
🌐	Latitude (generated)
🌐	Longitude (generat...
#	NationData (Count)
#	Measure Values

☐ Automatic

Color

Size

Label

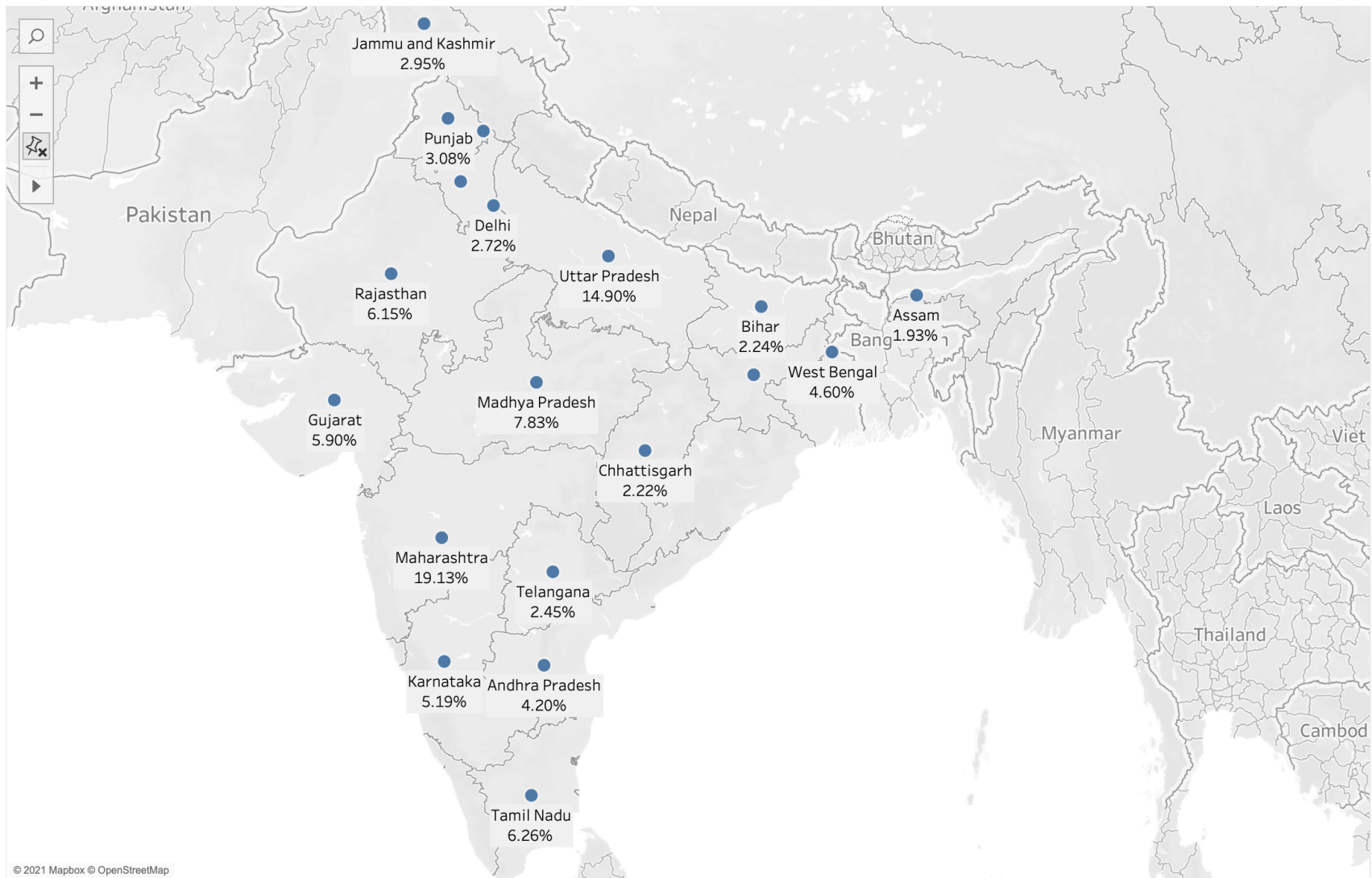
Detail

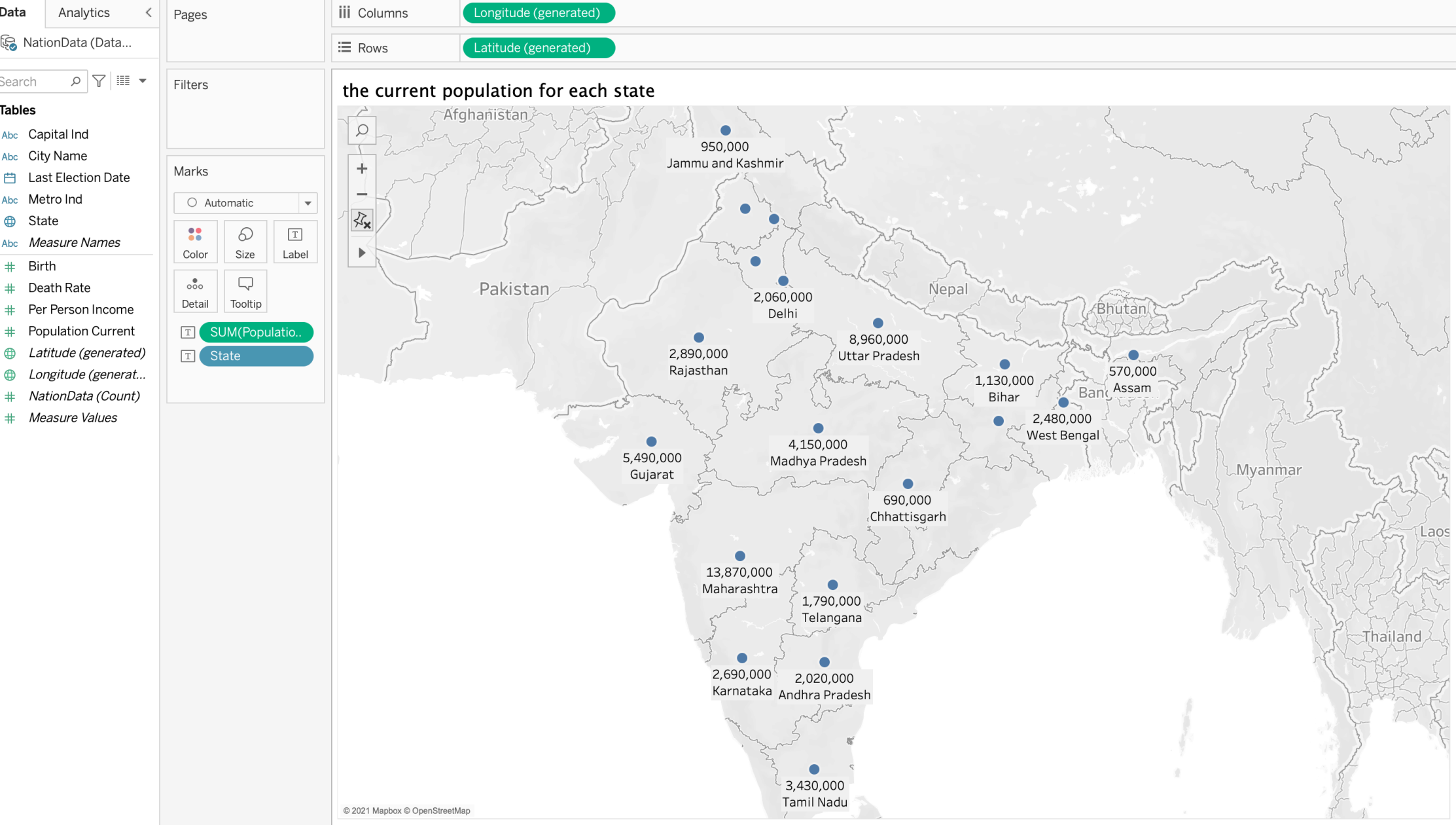
Tooltip

State

SUM(Death .. Δ

the Death Rate for each state (in %)





Columns

Longitude (generated)

Rows

Latitude (generated)

the current population for each state

A map of India showing the population of each state. The states are labeled with their names and population values. The map includes neighboring countries like Pakistan, Afghanistan, Nepal, Bhutan, Myanmar, Laos, and Thailand. The population values are as follows:

State	Population
Jammu and Kashmir	950,000
Delhi	2,060,000
Rajasthan	2,890,000
Uttar Pradesh	8,960,000
Bihar	1,130,000
West Bengal	2,480,000
Assam	570,000
Gujarat	5,490,000
Madhya Pradesh	4,150,000
Chhattisgarh	690,000
Maharashtra	13,870,000
Telangana	1,790,000
Karnataka	2,690,000
Andhra Pradesh	2,020,000
Tamil Nadu	3,430,000

© 2021 Mapbox © OpenStreetMap

Tables

- Capital Ind
- City Name
- Last Election Date
- Metro Ind
- State
- Measure Names
- Birth
- Death Rate
- Per Person Income
- Population Current
- Latitude (generated)
- Longitude (generat...
- NationData (Count)
- Measure Values

Automatic

Color Size Label

Detail Tooltip

SUM(Death Ra..

State

the color of the filled map showing the state with high death rate with red color.

