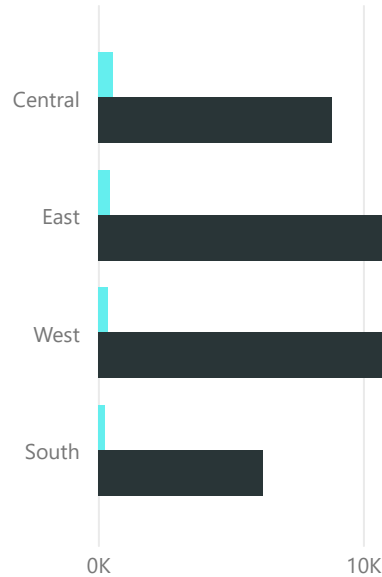


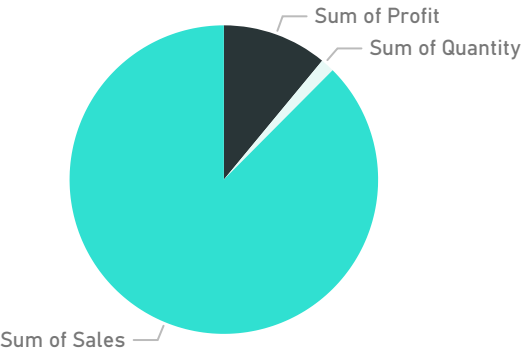
# ORDERS ANALYSIS

Sum of Discount and Sum of Quanti...

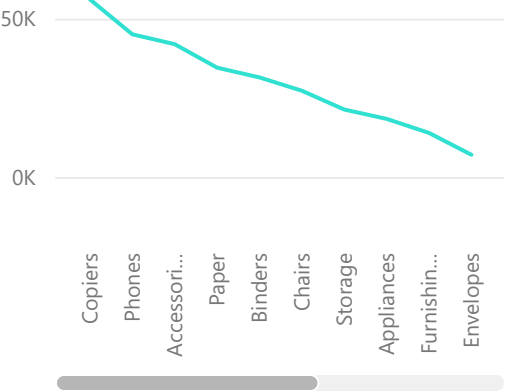
Sum of Discount Sum of Quantity



Sum of Profit, Sum of Quantity and Sum o...



Sum of Profit by Sub-Category



39K

Sum of Quantity

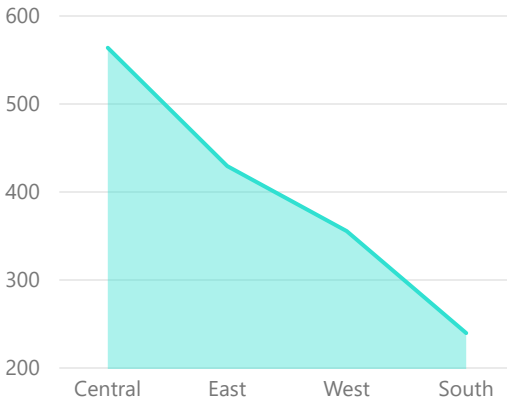
10.19K

Count of Row ID

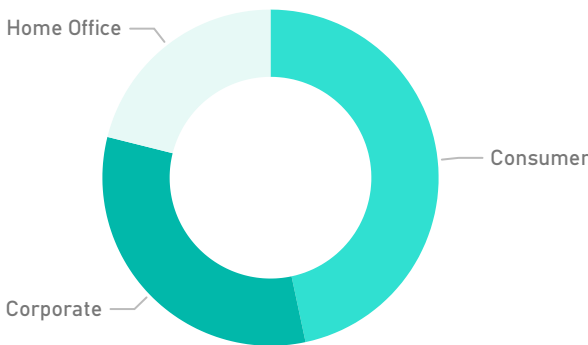
2.33M

Sum of Sales

Sum of Discount by Region

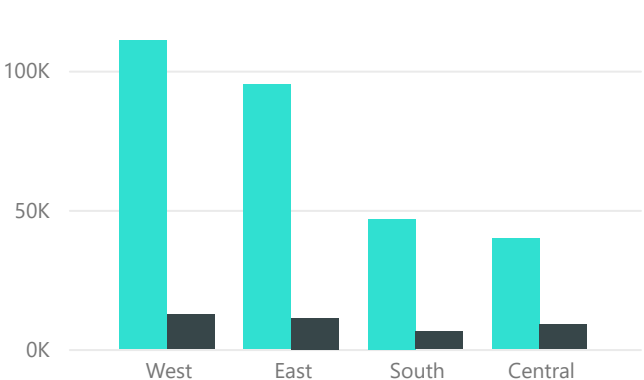


Sum of Profit by Segment



Sum of Profit and Sum of Quantity by Region

Sum of Profit Sum of Quantity

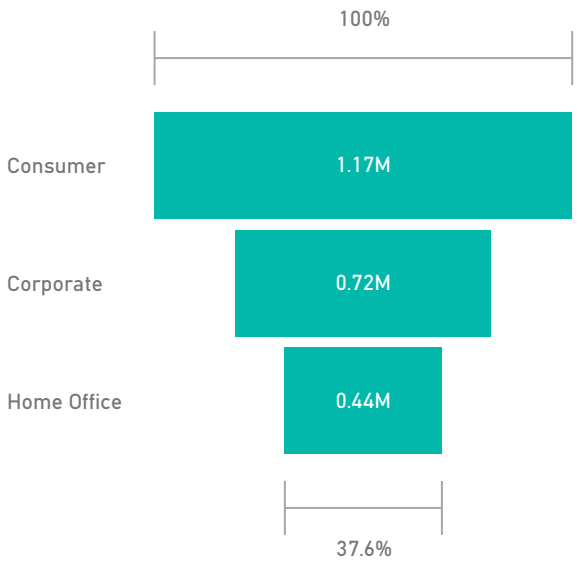


Sum of Discount by Cou...

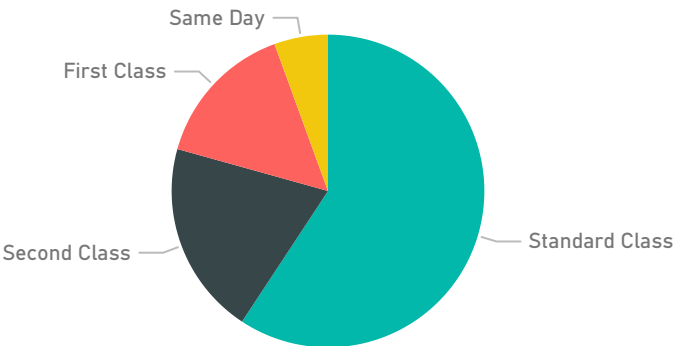


# ORDERS ANALYSIS

Sum of Sales by Segment



Sum of Sales by Ship Mode



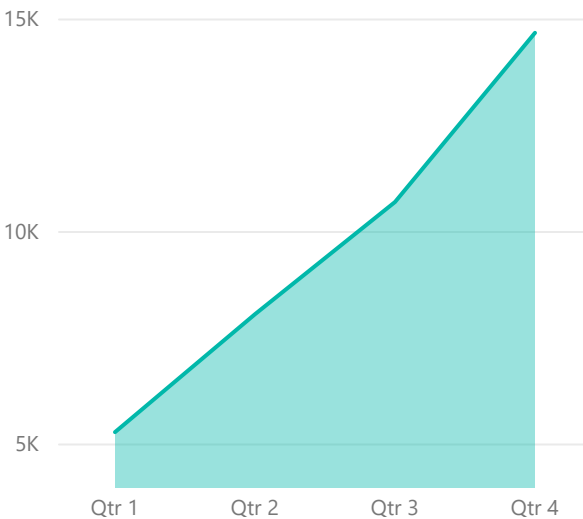
2.33M

Sum of Sales

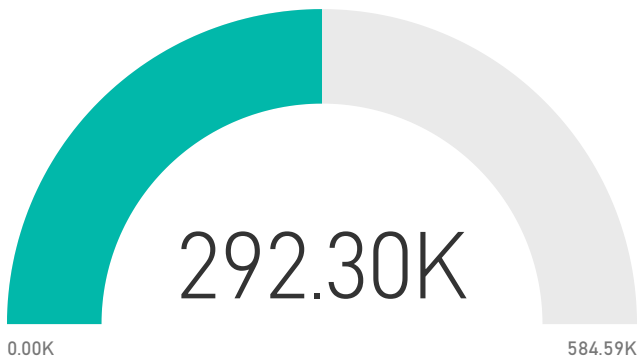
39K

Sum of Quantity

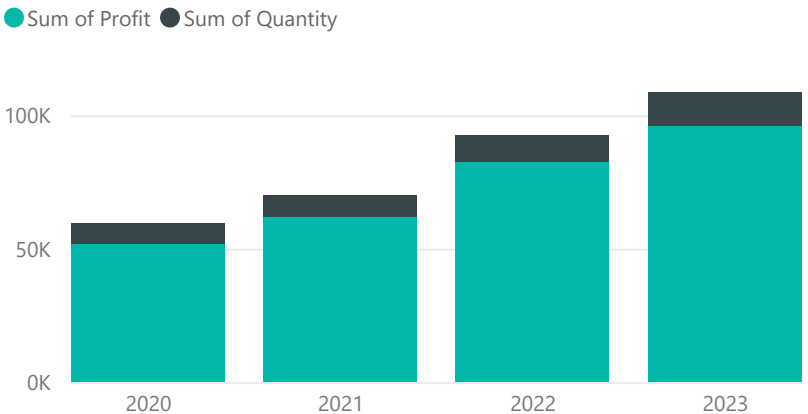
Sum of Quantity by Quarter



Sum of Profit



Sum of Profit and Sum of Quantity by Year



Sum of Sales by Segment

