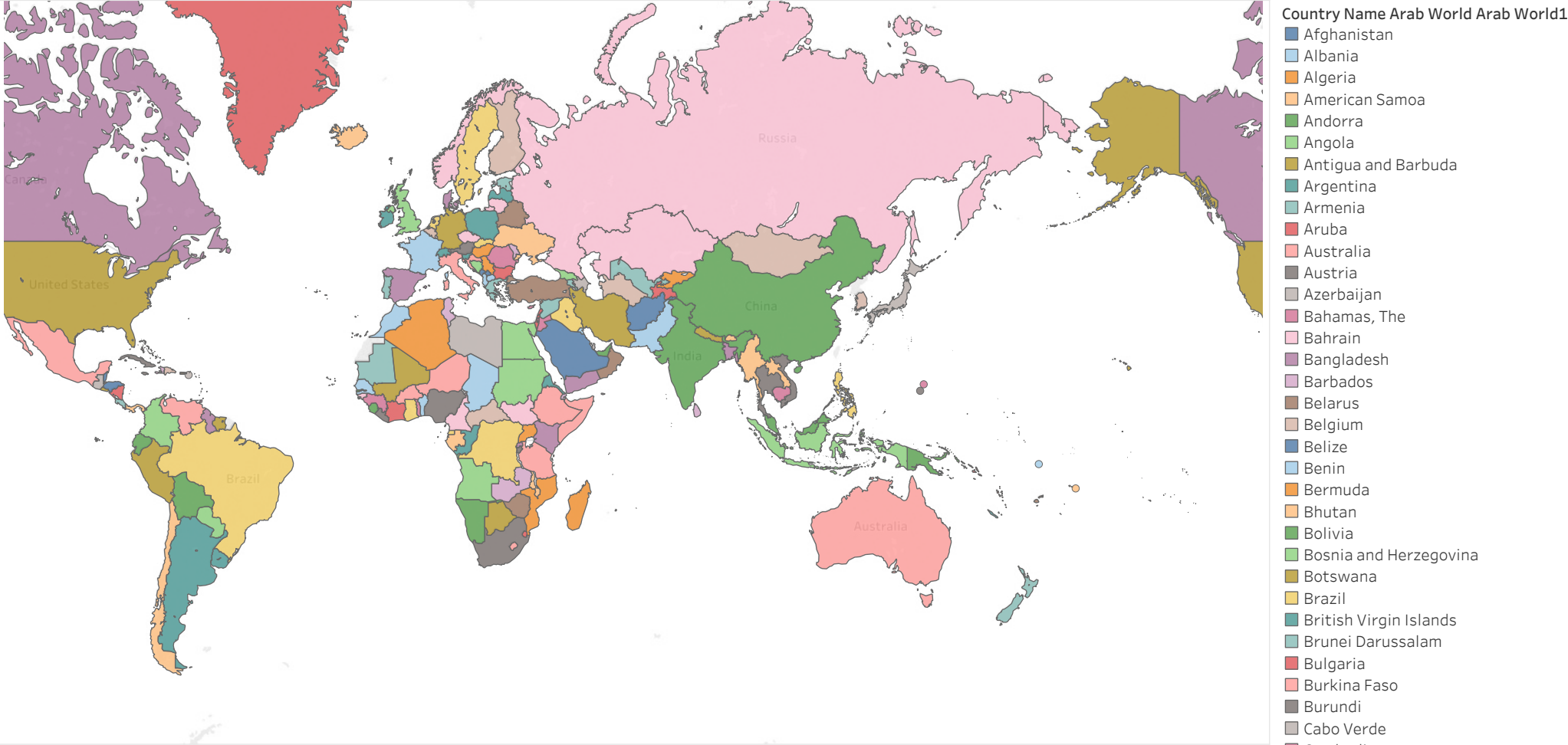
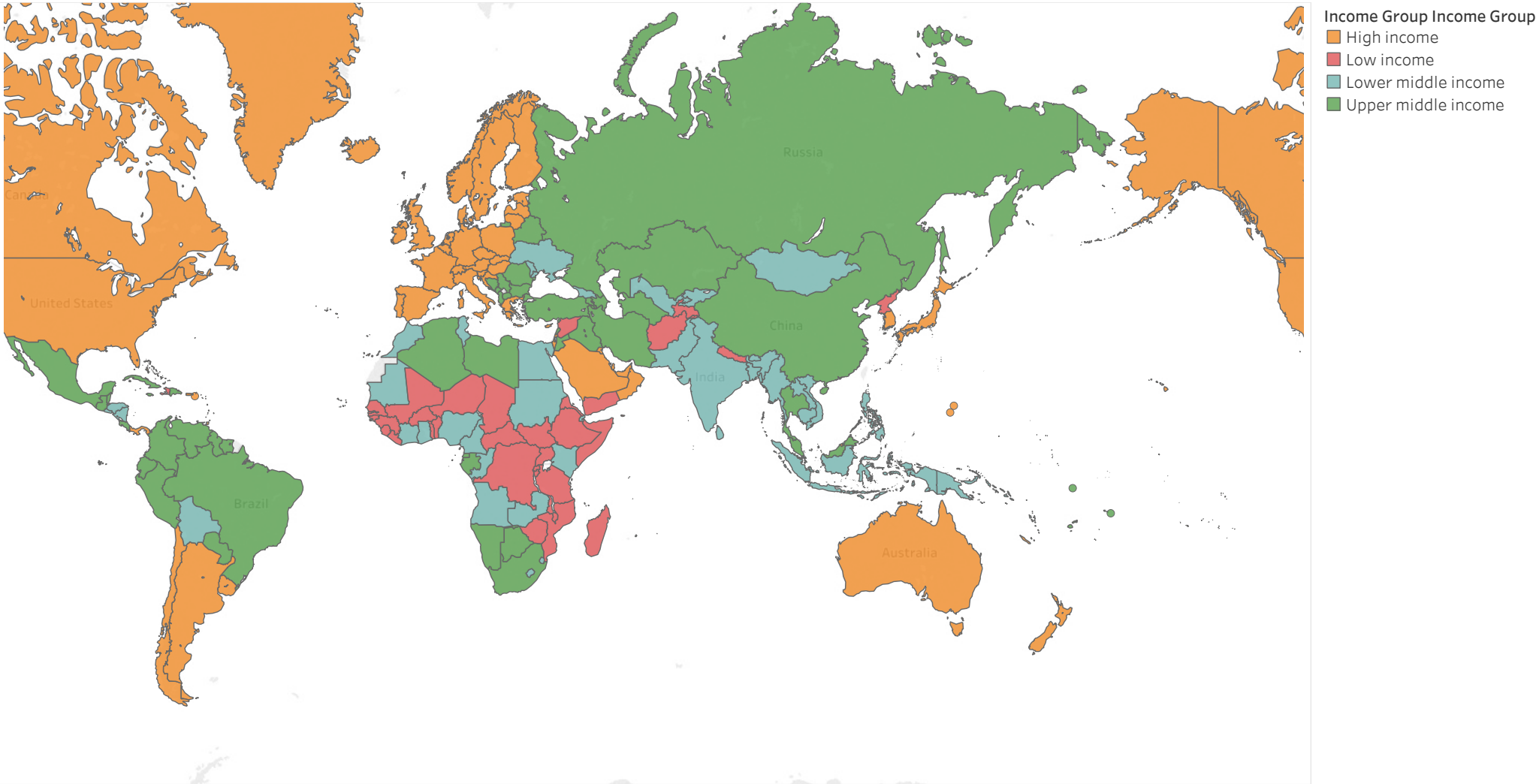


LATEST POPULATION CENSUS OF THE WORLD



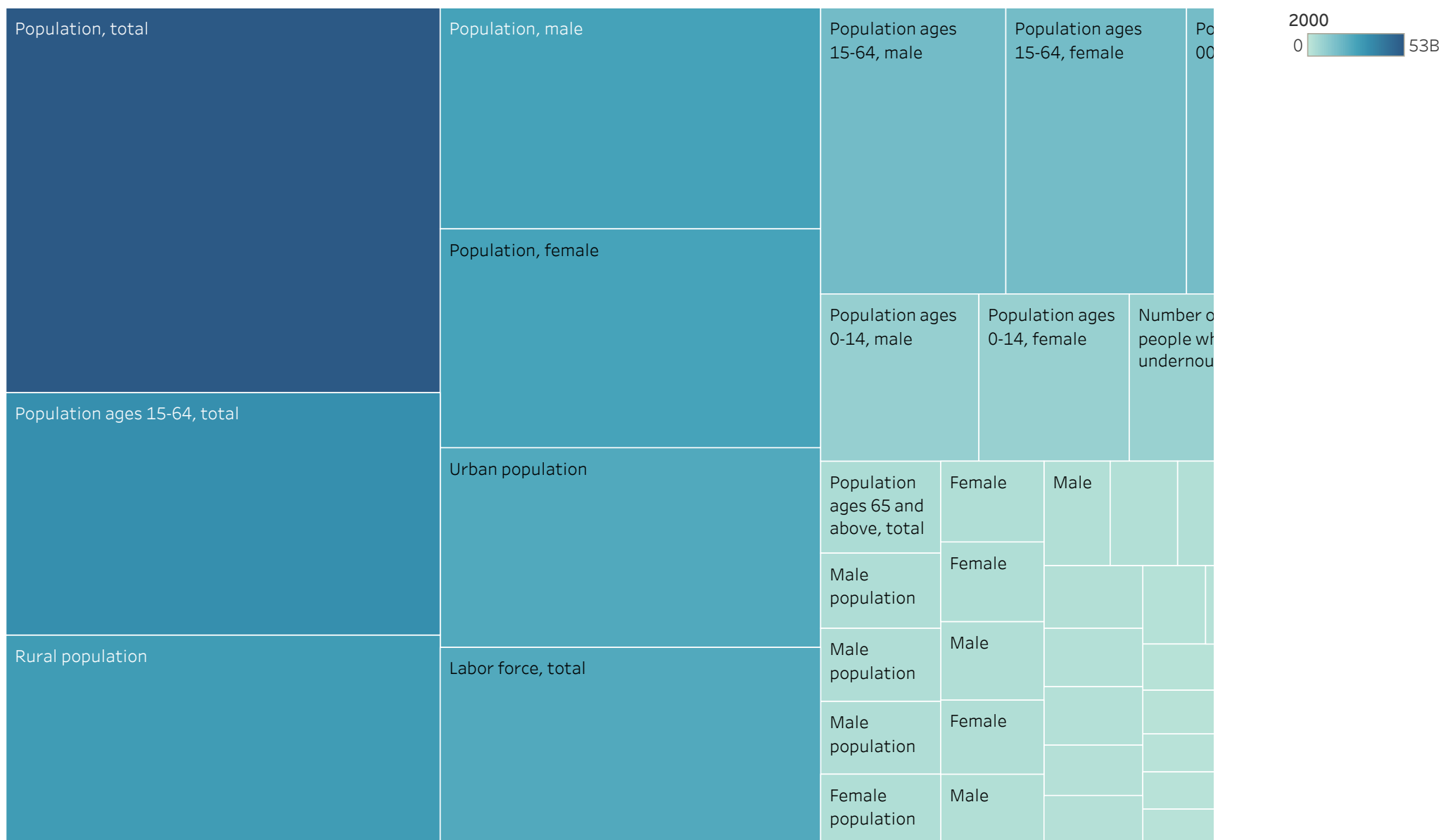
Map based on Longitude (generated) and Latitude (generated). Color shows details about Country Name Arab World Arab World1. Details are shown for Country Code Country Code. The view is filtered on Longitude (generated), which keeps non-Null values only.

INCOME OF PEOPLE



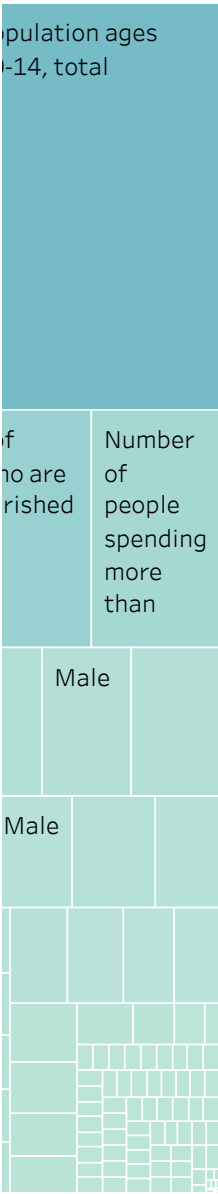
Map based on Longitude (generated) and Latitude (generated). Color shows details about Income Group Income Group. Details are shown for Country Code Country Code. The view is filtered on Latitude (generated) and Longitude (generated). The Latitude (generated) filter keeps non-Null values only. The Longitude (generated) filter keeps non-Null values only.

## Sheet 4



Indicator Name % of females ages 15-49 having comprehensive correct knowledge about HIV (2 prevent ways and reject 3 misconcept1. Color shows sum of 2000. Size shows sum of 2000. The marks are labeled by Indicator Name % of females ages 15-49 having comprehensive correct knowledge about HIV (2 prevent ways and reject 3 misconcept1. The view is filtered on sum of 2000, which keeps non-Null values only.

Sheet 4



Indicator Name % of females ages 15-49 having comprehensive correct knowledge about HIV (2 prevent ways and reject 3 misconception1. Color shows sum of 2000. Size shows sum of 2000. The marks are labeled by Indicator Name % of females ages 15-49 having comprehensive correct knowledge about HIV (2 prevent ways and reject 3 misconception1. The view is filtered on sum of 2000, which keeps non-Null values only.