



DATA MALL
an
LTA Open Data Initiative

**API User Guide
& Documentation**

Version 5.4
02 Nov 2021

Document Change Log

Version No.	Change Details	Release Date
1.1	First release of document, reflecting specifications for each dataset.	04 Jun 2014
1.2	Amended attributes for all datasets, and added the update frequency for each dataset in specification section.	15 Jun 2014
1.3	Inserted notes to denote fields that are new and upcoming; not yet available on the data feed.	26 Jun 2014
1.4	Minor revisions (typo errors).	10 Mar 2015
1.5	Revisions to names of datasets, and removed listing for certain attributes that are redundant at this point.	07 Apr 2015
2.0	Revised document for newly revamped DataMall. - New Categorisation of Datasets - Moved Park & Ride Location, Premium Bus Service, and Carpark Rates to Static Datasets listed on MyTransport.SG.	13 Apr 2015
2.1	Corrected reference notes for Carpark Availability and ERP Rates.	14 Apr 2015
2.2	Added Bus Arrival, and Taxi Availability APIs	19 Apr 2015
2.2.1	Amended Update Freqs for Bus Arrival and Taxi Availability	03 Jun 2015
3.0	Bus Arrival API is now enhanced! Latest *beta* release includes: - Additional 3 rd set of ETA information - Estimated location (coordinates) of buses Look out for blue-highlights!	12 Dec 2015
3.1	Public-Transport (Bus) Related APIs are enhanced (version 2)! - Bus Services and Bus Routes are now consolidated across Operators, e.g. SBST routes and SMRT routes in 1 single API - Attributes are renamed to be more meaningful - Bus Stops now include location (lat/long) coordinates Bug for Bus Arrival #VisitNumber fixed.	08 Mar 2016
3.2	Changes to Traffic Related APIs : - URLs changed to point to version 2 of the APIs. - VCCType renamed to VehicleType (ERP Rates) - EstimatedTime renamed to EstTime (Estimated Travel Times) - RoadID renamed to EventID (Road Openings and Road Works) - ImageURL renamed to ImageLink (Traffic Images) - Band renamed to SpeedBand (Traffic Speed Bands)	31 Mar 2016
3.3	Changes to API Response Size : - Taxi Availability API now returns 500 records per call. - Traffic Images API now returns 70 records per call. - Changes are reflected on Page 6, and on respective API URLs.	08 Aug 2016
3.4	Changes to API authentication – now requiring only AccountKey.	01 Nov 2016

3.5	Updated attribute description for location coordinates of Bus Arrival API .	23 Nov 2016
3.6	Traffic Images API now returns all records per call.	14 Dec 2016
3.7	Updated guide to making API calls, using Postman.	05 Apr 2017
4.0	Bus Arrival API is now enhanced! Latest release includes: <ul style="list-style-type: none"> - New Attribute – Bus Type - Inclusion of Short Working Trip (SWT) Supplementary Services - Relegation of OriginCode and DestinationCode to vehicle level - Removal of entire response structure from API during non-operating hours - Removal of Status Attribute - Renaming of values for Load Attribute - Renaming of SubsequentBus and SubsequentBus3 subset tags - Renaming of BusStopID Parameter to BusStopCode - Removal of SST Parameter. Timestamps are now in SST by default. - Rehashed advisement on Front-End Implementation for clarity. 	28 Jul 2017
4.1	Minor revisions to sample Bus Arrival API response.	08 Sep 2017
4.2	Announcement on Changes to API Response Size is reflected on Page 6.	15 Sep 2017
4.3	Deployment date has postponed for the increase of API Response Size . Please refer to Page 6 for the latest announcement.	06 Oct 2017
4.4	Response Size for all APIs (except Bus Arrival API) have been increased to 500 records per call.	16 Oct 2017
4.5	Carpark Availability API is now enhanced! Latest release includes: <ul style="list-style-type: none"> - Includes HDB, LTA and URA carpark availability data - New Attribute – Lot Type, Agency - Combined Attribute: Location (previously Latitude and Longitude attributes) 	22 Jan 2018 (Soft released on 31 Dec 2017)
4.6	New Train Service Alerts API is launched! It returns detailed information on train service unavailability during scheduled operating hours, such as affected Line and Stations etc.	19 Mar 2018
4.7	4 New Passenger Volume APIs are launched! Aggregated passenger volume information such as number of trips, tap in and out by weekdays and weekends (inclusive of holidays) are returned. <ul style="list-style-type: none"> - By Bus Stops - By Origin-Destination Bus Stops - By Origin-Destination Train Stations - By Train Stations <p>Sample output for Train Service Alerts API has been changed to Annex C.</p>	17 Jul 2018
4.8	Traffic Speed Band API is now enhanced! Latest release includes:	21 Sep 2018

	- Speeds are classified into 8 bands at 10km/h interval.	
4.9	Bicycle Parking is launched! This API returns the information of bicycle parking locations within a radius.	11 Feb 2019
5.0	Taxi Stands is launched! This API returns the detailed information of Taxi facility locations.	10 Jan 2020
5.1	<p>Traffic Images API is updated! Image links will be valid for 5 mins only</p> <p>Geospatial Whole Island API is launched! It returns the SHP files of the requested geospatial layer</p> <p>Added:</p> <ul style="list-style-type: none"> - ANNEX D (ZONE ID ATTRIBUTE TO SPECIFIC ERP GANTRY/GANTRIES FOR 2.13 ERP RATES) - ANNEX E (GEOSPATIAL WHOLE ISLAND LAYER ID FOR 2.23 GEOSPATIAL WHOLE ISLAND) 	01 Apr 2020
5.2	Facilities Maintenance is launched! This API returns information on Facilities Maintenance schedule for elevators in MRT station	28 May 2020
5.3	ANNEX E is updated, Cycling Path Construction geospatial whole island layer has been removed from Geospatial Whole Island API .	19 Jan 2021
5.4	2 New Platform Crowd Density APIs are launched! These two APIs return real-time and forecasted platform crowdedness information for the MRT/LRT stations of a train network line.	02 Nov 2021

TABLE OF CONTENTS

1. MAKING API CALLS	6
2. API DOCUMENTATION	9
2.1 BUS ARRIVAL.....	11
2.2 BUS SERVICES.....	17
2.3 BUS ROUTES.....	18
2.4 BUS STOPS.....	19
2.5 PASSENGER VOLUME BY BUS STOPS	20
2.6 PASSENGER VOLUME BY ORIGIN DESTINATION BUS STOPS	21
2.7 PASSENGER VOLUME BY ORIGIN DESTINATION TRAIN STATIONS	22
2.8 PASSENGER VOLUME BY TRAIN STATIONS.....	23
2.9 TAXI AVAILABILITY.....	24
2.10 TAXI STANDS.....	25
2.11 TRAIN SERVICE ALERTS.....	26
2.12 CARPARK AVAILABILITY.....	28
2.13 ERP RATES.....	29
2.14 ESTIMATED TRAVEL TIMES.....	30
2.15 FAULTY TRAFFIC LIGHTS.....	31
2.16 ROAD OPENINGS.....	32
2.17 ROAD WORKS	33
2.18 TRAFFIC IMAGES.....	34
2.19 TRAFFIC INCIDENTS	35
2.20 TRAFFIC SPEED BANDS.....	36

2.21	VMS / EMAS	37
2.22	BICYCLE PARKING.....	38
2.23	GEOSPATIAL WHOLE ISLAND	39
2.24	FACILITIES MAINTENANCE.....	40
2.25	PLATFORM CROWD DENSITY REAL TIME	41
2.26	PLATFORM CROWD DENSITY FORECAST	42
	ANNEX A.....	43
	ANNEX B	44
	ANNEX C	45
	ANNEX D.....	61
	ANNEX E	64

1. MAKING API CALLS

API calls need to be made programmatically in regular intervals to obtain the constant stream of data for your respective development or research needs. For illustration purposes, the API call below is being made via a third-party application – Postman.

Steps to making an API call:

1. Download and install the Postman from <https://www.getpostman.com/>. Fire it up!
2. Make sure Http method is set to GET.
3. Enter the URL (refer to subsequent pages in this document) in the field **request URL**.
4. Enter your AccountKey under **Headers**.
5. **(OPTIONAL STEP)** The "accept" header allows you to specify the response format of your API call. Default is JSON. Specify "application/atom+xml" for XML.
6. Click on the **Send** button.

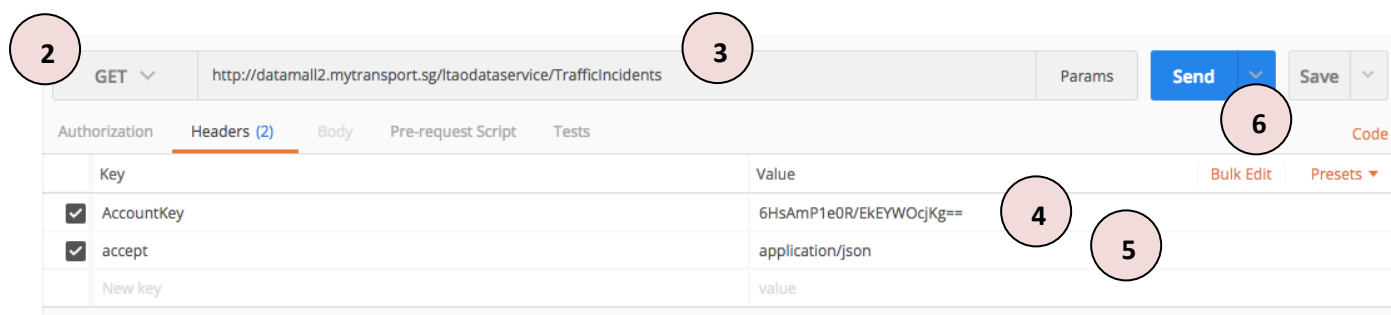


Figure 2-1

LTA DataMall | API User Guide & Documentation

Version 5.4 (02 Nov 2021)

Figure 2-2 below shows the JSON response of an API call made for the Traffic Incidents dataset.

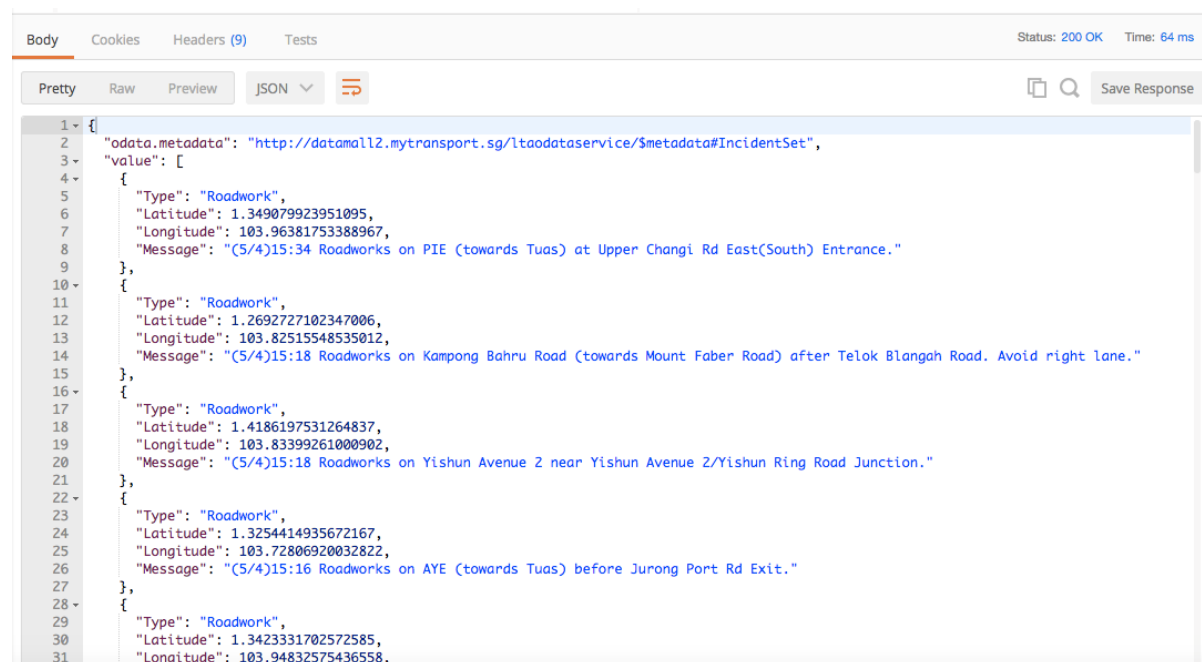


Figure 2-2: API (JSON) Response as shown on Postman.

With the exception of the following Bus Arrival API listed below (see Table 1), API responses returned are limited to 500 records of the dataset per call. This number may be adjusted from time to time.

To retrieve subsequent records of the dataset, you need to append the **\$skip operator** to the API call (URL). For example, to retrieve the next 500 records (501st to the 1000th), the API call should be:

[http://datamall2.mytransport.sg/ltaodataservice/BusRoutes?\\$skip=500](http://datamall2.mytransport.sg/ltaodataservice/BusRoutes?$skip=500)

To retrieve the following set of 500 records, append '**?\$skip=1000**', and so on. Just remember, each URL call returns only a max of 500 records!

API	Response Size
Bus Arrival	Not Applicable. Depends on parameter supplied.
Train Service Alerts	Not Applicable. Depends on the scenario.
Passenger Volume related	Returns one record per request.
Taxi Stands	Not Applicable. Dataset is too small.

Table 1: API Response Size

Here's an example of how you can retrieve the data programmatically. This example is coded in Python 2.7. As mentioned previously, this API call only returns the first 500 records.

```
import json
import urllib
from urlparse import urlparse

import httplib2 as http #External library

if __name__=="__main__":

    #Authentication parameters
    headers = { 'AccountKey' : '6HsAmP1e0R/EkEYWOcjKg==',
                'accept' : 'application/json'} #this is by default

    #API parameters
    uri = 'http://datamall2.mytransport.sg/' #Resource URL
    path = '/ltaodataservice/BusRoutes?'

    #Build query string & specify type of API call
    target = urlparse(uri + path)
    print target.geturl()
    method = 'GET'
    body = ""

    #Get handle to http
    h = http.Http()

    #Obtain results
    response, content = h.request(
        target.geturl(),
        method,
        body,
        headers)

    #Parse JSON to print
    jsonObj = json.loads(content)
    print json.dumps(jsonObj, sort_keys=True, indent=4)

    #Save result to file
    with open("bus_routes.json","w") as outfile:
        #Saving jsonObj["d"]
        json.dump(jsonObj, outfile, sort_keys=True, indent=4, ensure_ascii=False)
```

2. API DOCUMENTATION

The following lists all real-time / dynamic datasets that are refreshed at regular intervals and served out via APIs. Specification for each API can be found in the rest of this document.

Note: any attributes not specified in this document but found on the data feed, should be ignored.

	Public-Transport Related (Total 14)	Description
1	Bus Arrival	Returns real-time Bus Arrival information for Bus Services at a queried Bus Stop, including: Estimated Time of Arrival (ETA), Estimated Location, Load info (i.e. how crowded the bus is).
2	Bus Services	Returns detailed service information for all buses currently in operation, including: first stop, last stop, peak / offpeak frequency of dispatch.
3	Bus Routes	Returns detailed route information for all services currently in operation, including: all bus stops along each route, first/last bus timings for each stop.
4	Bus Stops	Returns detailed information for all bus stops currently being serviced by buses, including: Bus Stop Code, location coordinates.
5	Passenger Volume by Bus Stops	Returns tap in and tap out passenger volume by weekdays and weekends for individual bus stop.
6	Passenger Volume by Origin Destination Bus Stops	Returns number of trips by weekdays and weekends from the origin to destination bus stops.
7	Passenger Volume by Origin Destination Train Stations	Returns number of trips by weekdays and weekends from the origin to destination train stations.
8	Passenger Volume by Train Stations	Returns tap in and tap out passenger volume by weekdays and weekends for individual train station.
9	Taxi Availability	Returns location coordinates of all Taxis that are currently available for hire. Does not include "Hired" or "Busy" Taxis.
10	Taxi Stands	Returns detailed information of Taxi stands, such as location and whether is it barrier free
11	Train Service Alerts	Returns detailed information on train service unavailability during scheduled operating hours, such as affected line and stations etc.
12	Facilities Maintenance	Returns pre-signed links to JSON file containing facilities maintenance schedules of a particular station
13	Platform Crowd Density Real-time	Returns real-time platform crowdedness level for the MRT/LRT stations of a particular train network line
14	Platform Crowd Density Forecast	Returns forecasted platform crowdedness level for the MRT/LRT stations of a particular train network line at 30 minutes interval
	Traffic Related (Total 10)	Description
15	Carpark Availability	Returns no. of available lots for HDB, LTA and URA carpark data. The LTA carpark data consist of major shopping malls and developments within Orchard, Marina, HarbourFront, Jurong Lake District.

LTA DataMall | API User Guide & Documentation

Version 5.4 (02 Nov 2021)

16	ERP Rates	Returns ERP rates of all vehicle types across all timings for each zone.
17	Estimated Travel Times	Returns estimated travel times of expressways (in segments).
18	Faulty Traffic Lights	Returns alerts of traffic lights that are currently faulty, or currently undergoing scheduled maintenance.
19	Road Openings	Returns all planned road openings.
20	Road Works	Returns all road works being / to be carried out.
21	Traffic Images	Returns links to images of live traffic conditions along expressways and Woodlands & Tuas Checkpoints.
22	Traffic Incidents	Returns incidents currently happening on the roads, such as Accidents, Vehicle Breakdowns, Road Blocks, Traffic Diversions etc.
23	Traffic Speed Bands	Returns current traffic speeds on expressways and arterial roads, expressed in speed bands.
24	VMS / EMAS	Returns traffic advisories (via variable message services) concerning current traffic conditions that are displayed on EMAS signboards along expressways and arterial roads.
	Active Mobility Related (Total 1)	Description
25	Bicycle Parking	Returns the bicycle parking locations within a radius.
	Geospatial Related (Total 1)	Description
26	Geospatial Whole Island	Returns the SHP files of the requested geospatial layer

2.1 BUS ARRIVAL

URL	http://datamall2.mytransport.sg/ltaodataservice/BusArrivalv2		
Description	Returns real-time Bus Arrival information of Bus Services at a queried Bus Stop, including Est. Arrival Time, Est. Current Location, Est. Current Load.		
Update Freq	1 minute		
Request			
Parameters	Description	Mandatory	Example
BusStopCode	Bus stop reference code	Yes	83139
ServiceNo	Bus service number	No	15
Response			
Attributes	Description	Example	
ServiceNo	Bus service number	15	
Operator	Public Transport Operator Codes: <ul style="list-style-type: none">SBST (for SBS Transit)SMRT (for SMRT Corporation)TTS (for Tower Transit Singapore)GAS (for Go Ahead Singapore)	GAS	
NextBus	Structural tags for all bus level attributes^ of the next 3 oncoming buses. Note that if there is only one last bus left on the roads (e.g. at night), attributes values in NextBus2 and NextBus3 will be empty / blank.		
NextBus2			
NextBus3			
^ OriginCode	Reference code of the first bus stop where this bus started its service	77009	
^ DestinationCode	Reference code of the last bus stop where this bus will terminate its service	77131	
^ EstimatedArrival	Date-time of this bus' estimated time of arrival, expressed in the UTC standard, GMT+8 for Singapore Standard Time (SST)	2017-04-29T07:20:24+08:00	
^ Latitude	Current estimated location coordinates of this bus at point of published data	1.42117943692586	
^ Longitude		103.831477233098	
^ VisitNumber	Ordinal value of the n th visit of this vehicle at this bus stop; 1=1 st visit, 2=2 nd visit	1	
^ Load	Current bus occupancy / crowding level: <ul style="list-style-type: none">SEA (for Seats Available)SDA (for Standing Available)LSD (for Limited Standing)	SEA	
^ Feature	Indicates if bus is wheel-chair accessible: <ul style="list-style-type: none">WAB(empty / blank)	WAB	
^ Type	Vehicle type: <ul style="list-style-type: none">SD (for Single Deck)DD (for Double Deck)BD (for Bendy)	SD	

Please note that Bus Arrival data (i.e. all attribute-value pairs above) will only appear on the API when the buses are in service (i.e. on the roads). When not in operation, OR when the API service is undergoing maintenance and temporarily unavailable, there will be no response returned on the API (not even the attribute tags). Please refer to Advisement Pt. 1 in following section for more.

SAMPLE API CALL & RESPONSE

API Call:

<http://datamall2.mytransport.sg/ltaodataservice/BusArrivalv2?BusStopCode=83139>

API Response:

```
{
  "odata.metadata": "http://datamall2.mytransport.sg/ltaodataservice/$metadata#BusArrivalv2/@Element",
  "BusStopCode": "83139",
  "Services": [
    {
      "ServiceNo": "15",
      "Operator": "GAS",
      "NextBus": {
        "OriginCode": "77009",
        "DestinationCode": "77009",
        "EstimatedArrival": "2017-06-05T14:46:27+08:00",
        "Latitude": "1.3143508333333334",
        "Longitude": "103.906379",
        "VisitNumber": "1",
        "Load": "SDA",
        "Feature": "WAB",
        "Type": "SD"
      },
      "NextBus2": {
        "OriginCode": "77009",
        "DestinationCode": "77009",
        "EstimatedArrival": "2017-06-05T14:57:09+08:00",
        "Latitude": "1.334717",
        "Longitude": "103.90723483333333",
        "VisitNumber": "1",
        "Load": "SDA",
        "Feature": "WAB",
        "Type": "SD"
      },
      "NextBus3": {
        "OriginCode": "77009",
        "DestinationCode": "77009",
        "EstimatedArrival": "2017-06-05T15:00:20+08:00",
        "Latitude": "1.3370036666666667",
        "Longitude": "103.913939",
        "VisitNumber": "1",
        "Load": "SEA",
        "Feature": "WAB",
        "Type": "SD"
      }
    },
    {
      "ServiceNo": "150",
      "Operator": "SBST",
      "NextBus": {
        "OriginCode": "82009",
        "DestinationCode": "82009",
        "EstimatedArrival": "2017-06-05T14:54:06+08:00",
        "Latitude": "1.319458",
        "Longitude": "103.9012405",

```

```

    "VisitNumber": "1",
    "Load": "SEA",
    "Feature": "WAB"
    "Type": "SD"
  },
  "NextBus2": {
    "OriginCode": "82009",
    "DestinationCode": "82009",
    "EstimatedArrival": "2017-06-05T15:04:49+08:00",
    "Latitude": "0",
    "Longitude": "0",
    "VisitNumber": "1",
    "Load": "SEA",
    "Feature": "WAB"
    "Type": "SD"
  },
  "NextBus3": {
    "OriginCode": "82009",
    "DestinationCode": "82009",
    "EstimatedArrival": "2017-06-05T15:19:49+08:00",
    "Latitude": "0",
    "Longitude": "0",
    "VisitNumber": "1",
    "Load": "SEA",
    "Feature": "WAB"
    "Type": "SD"
  }
},
{
  "ServiceNo": "155",
  "Operator": "SBST",
  "NextBus": {
    "OriginCode": "52009",
    "DestinationCode": "84009",
    "EstimatedArrival": "2017-06-05T14:55:12+08:00",
    "Latitude": "1.3184713333333333",
    "Longitude": "103.89202066666667",
    "VisitNumber": "1",
    "Load": "SEA",
    "Feature": "WAB"
    "Type": "SD"
  },
  "NextBus2": {
    "OriginCode": "52009",
    "DestinationCode": "84009",
    "EstimatedArrival": "2017-06-05T15:02:41+08:00",
    "Latitude": "1.3186606666666667",
    "Longitude": "103.88303666666667",
    "VisitNumber": "1",
    "Load": "SEA",
    "Feature": "WAB"
    "Type": "SD"
  },
  "NextBus3": {
    "OriginCode": "52009",
    "DestinationCode": "84009",
    "EstimatedArrival": "2017-06-05T15:20:22+08:00",
    "Latitude": "1.3360038333333333",

```

LTA DataMall | API User Guide & Documentation
Version 5.4 (02 Nov 2021)

```
    "Longitude": "103.87798466666666",  
    "VisitNumber": "1",  
    "Load": "SEA",  
    "Feature": "WAB"  
    "Type": "SD"  
  }  
}  
]  
}
```

ADVISEMENT ON FRONT-END IMPLEMENTATION (BUS APPS)

1. [EstimatedArrival] Display of Advise ment Messages when there is NO Bus Arrival Data

In the event where data is not available (be it in partial or in full) on the API, you may want to display some form of 'status texts' to advise your app users on what's going on, as far as bus service availability is concerned. To do this, you will need to take reference from two data points – (1) the presence or **absence** of Arrival data itself, and (2) the **bus service operating hours at each bus stop** which you need to obtain via the **Bus Routes API**.

With those two data points gathered, you will arrive at the following possible scenarios:

#	Operation Status	Data Availability	Advise ment Message
a.	Bus is in operation	Arrival data is available	(none required)
b.	Bus is in operation	Arrival data is NOT available	"No Est. Available"
c.	Bus is NOT in operation	Arrival data is NOT available	"Not In Operation"
d.	Bus is NOT in operation	Arrival data is available	(none required)

For scenarios (b) and (c), you may display advise ment messages like those suggested in the table above, or any other user-friendly and appropriate variants at your discretion.

Next, you should note that Arrival data may be available on the API even when bus services are supposedly NOT in operation (as per scheduled operating hours) – reflected as scenario (d) in the table above. This happens,

- before first bus(es) begin their service from Bus Interchanges / Depots in the mornings, and,
- when last bus(es) at night are running behind schedule; slightly past operating hours.

Therefore, the general logic to be applied, is to **always first display the Arrival data if it's available on the API**, irrespective of the scheduled operating hours. Advise ment messages like "No Est. Available" and "Not In Operation" are applicable ONLY when there is no Arrival data on the API.

2. [EstimatedArrival] Rounding of Seconds

All derived bus arrival duration should be rounded down to the nearest minute.

Derived duration: 3:49 mins
Display duration: "3 min"

Derived duration: 2:07 mins
Display duration: "2 min"

Derived duration: 1:59 mins
Display duration: "1 min"

Derived duration: 0:59 mins
Display duration: "Arr"


3. [Load] Colour Scheme Adoption

You may adopt this colour scheme to serve as visual indicators for the various loading values:

- [Green] Seats Available
- [Amber] Standing Available
- [Red] Limited Standing

You are given the flexibility for the manner in which you display the colours, i.e. colour bars, coloured timings, and accompanied with legends where appropriate and/or necessary.

4. [Feature] Wheelchair Accessible Buses

You are given the flexibility to display any symbols or labels  to denote oncoming buses that are wheelchair accessible.

ADDITIONAL NOTE ON LOOP SERVICES THAT RUNS BOTH DIRECTIONS

Please note that some Loop Services are appended with 'G' or 'W' to denote their direction of travel. You should account for and display these services individually – 225G, 225W, 243G, 243W, 410G, 410W.

2.2 BUS SERVICES

URL	http://datamall2.mytransport.sg/ltaodataservice/BusServices	
Description	Returns detailed service information for all buses currently in operation, including: first stop, last stop, peak / offpeak frequency of dispatch.	
Update Freq	Ad hoc	
Response		
Attributes	Description	Sample
ServiceNo	The bus service number	107M
Operator	Operator for this bus service	SBST
Direction	The direction in which the bus travels (1 or 2), loop services only have 1 direction	1
Category	Category of the SBS bus service: EXPRESS, FEEDER, INDUSTRIAL, TOWNLINK, TRUNK, 2 TIER FLAT FEE, FLAT FEE \$1.10 (or \$1.90, \$3.50, \$3.80)	TRUNK
OriginCode	Bus stop code for first bus stop	64009
DestinationCode	Bus stop code for last bus stop (similar as first stop for loop services)	64009
AM_Peak_Freq	Freq of dispatch for AM Peak 0630H - 0830H (range in minutes)	14-17
AM_Offpeak_Freq	Freq of dispatch for AM Off-Peak 0831H - 1659H (range in minutes)	10-16
PM_Peak_Freq	Freq of dispatch for PM Peak 1700H - 1900H (range in minutes)	12-15
PM_Offpeak_Freq	Freq of dispatch for PM Off-Peak after 1900H (range in minutes)	12-15
LoopDesc	Location at which the bus service loops, empty if not a loop service.	Raffles Blvd

2.3 BUS ROUTES

URL	http://datamall2.mytransport.sg/ltaodataservice/BusRoutes	
Description	Returns detailed route information for all services currently in operation, including: all bus stops along each route, first/last bus timings for each stop.	
Update Freq	Ad hoc	
Response		
Attributes	Description	Sample
ServiceNo	The bus service number	107M
Operator	Operator for this bus service	SBST
Direction	The direction in which the bus travels (1 or 2), loop services only have 1 direction	1
StopSequence	The i-th bus stop for this route	28
BusStopCode	The unique 5-digit identifier for this physical bus stop	01219
Distance	Distance travelled by bus from starting location to this bus stop (in kilometres)	10.3
WD_FirstBus	Scheduled arrival of first bus on weekdays	2025
WD_LastBus	Scheduled arrival of last bus on weekdays	2352
SAT_FirstBus	Scheduled arrival of first bus on Saturdays	1427
SAT_LastBus	Scheduled arrival of last bus on Saturdays	2349
SUN_FirstBus	Scheduled arrival of first bus on Sundays	0620
SUN_LastBus	Scheduled arrival of last bus on Sundays	2349

2.4 BUS STOPS

URL	http://datamall2.mytransport.sg/ltaodataservice/BusStops	
Description	Returns detailed information for all bus stops currently being serviced by buses, including: Bus Stop Code, location coordinates.	
Update Freq	Ad hoc	
Response		
Attributes	Description	Sample
BusStopCode	The unique 5-digit identifier for this physical bus stop	01012
RoadName	The road on which this bus stop is located	Victoria St
Description	Landmarks next to the bus stop (if any) to aid in identifying this bus stop	Hotel Grand Pacific
Latitude	Location coordinates for this bus stop	1.29685
Longitude		103.853

2.5 PASSENGER VOLUME BY BUS STOPS

URL	http://datamall2.mytransport.sg/ltaodataservice/PV/Bus		
Description	Returns tap in and tap out passenger volume by weekdays and weekends for individual bus stop		
Update Freq	By 15 th of every month, the passenger volume for previous month data will be generated		
Request			
Parameters	Description	Mandatory	Example
Date	Request for files up to last three months	No	<i>Date=201803</i>
Response			
Attributes	Description	Example	
Link	<ul style="list-style-type: none">• Link for downloading this file.• Refer to sample output on <u>Annex A</u> for reference• Link will expire after 5 minutes	<i>https://ltafarecard.s3.amazonaws.com/201803/transport_node_bus_201803.zip?x-amz-security-token=FQoDYXdzEOj%2F</i>	

2.6 PASSENGER VOLUME BY ORIGIN DESTINATION BUS STOPS

URL	http://datamall2.mytransport.sg/ltaodataservice/PV/ODBus		
Description	Returns number of trips by weekdays and weekends from origin to destination bus stops		
Update Freq	By 15 th of every month, the passenger volume for previous month data will be generated		
Request			
Parameters	Description	Mandatory	Example
Date	Request for files up to last three months	No	<i>Date=201804</i>
Response			
Attributes	Description	Example	
Link	<ul style="list-style-type: none">Link for downloading this file.Refer to sample output on <u>Annex B</u> for referenceLink will expire after 5 minutes	<i>https://ltafarecard.s3.amazonaws.com/201804/origin_destination_bus_201804.zip?x-amz-security-token=FQoDYXdzEOf%2F%2...</i>	

2.7 PASSENGER VOLUME BY ORIGIN DESTINATION TRAIN STATIONS

URL	http://datamall2.mytransport.sg/ltaodataservice/PV/ODTrain		
Description	Returns number of trips by weekdays and weekends from origin to destination train stations		
Update Freq	By 15 th of every month, the passenger volume for previous month data will be generated		
Request			
Parameters	Description	Mandatory	Example
Date	Request for files up to last three months	No	<i>Date=201803</i>
Response			
Attributes	Description	Example	
Link	<ul style="list-style-type: none">Link for downloading this file.Refer to sample output on <u>Annex B</u> for referenceLink will expire after 5 minutes	<i>https://ltafarecard.s3.amazonaws.com/201803/origin_destination_train_201803.zip?x-amz-security-token=FQoDYXdzEOj%2F%2F%2F...</i>	

2.8 PASSENGER VOLUME BY TRAIN STATIONS

URL	http://datamall2.mytransport.sg/ltaodataservice/PV/Train		
Description	Returns tap in and tap out passenger volume by weekdays and weekends for individual train station		
Update Freq	By 15 th of every month, the passenger volume for previous month data will be generated		
Request			
Parameters	Description	Mandatory	Example
Date	Request for files up to last three months	No	<i>Date=201805</i>
Response			
Attributes	Description	Example	
Link	<ul style="list-style-type: none">Link for downloading this file.Refer to sample output on <u>Annex A</u> for referenceLink will expire after 5 minutes	<i>https://ltafarecard.s3.amazonaws.com/201805/transport_node_train_201805.zip?x-amz-security-token=FQoDYXdzEOj%2F%2F%2F...</i>	

2.9 TAXI AVAILABILITY

URL	http://datamall2.mytransport.sg/ltaodataservice/Taxi-Availability	
Description	Returns location coordinates of all Taxis that are currently available for hire. Does not include "Hired" or "Busy" Taxis.	
Update Freq	1 min	
Response		
Attributes	Description	Sample
Latitude	Latitude location coordinates.	1.35667
Longitude	Longitude location coordinates.	103.93314

2.10 TAXI STANDS

URL	http://datamall2.mytransport.sg/ltaodataservice/TaxiStands	
Description	Returns detailed information of Taxi stands, such as location and whether is it barrier free.	
Update Freq	Monthly	
Response		
Attributes	Description	Sample
TaxiCode	Code representation of Taxi facility.	A01
Latitude	Latitude map coordinates for the start point of this road incident.	1.303980684
Longitude	Longitude map coordinates for the start point of this incident.	103.9191828
Bfa	Indicate whether the Taxi stand is barrier free.	Yes
Ownership	Indicate the owner of the Taxi stand. LTA – Land Transport Authority CCS – Clear Channel Singapore Private – Taxi facilities that are constructed and maintained by private entities (e.g. developers/owners of shopping malls, commercial buildings).	LTA CCS Private
Type	Stand - allows Taxis to queue in the taxi bays and wait for passengers. Stop - allow Taxis to perform immediate pick up and drop off of passengers.	Stand Stop
Name	Name of Taxi facility.	Orchard Rd along driveway of Lucky Plaza

2.11 TRAIN SERVICE ALERTS

URL	http://datamall2.mytransport.sg/ltaodataservice/TrainServiceAlerts		
Description	Returns detailed information on train service unavailability during scheduled operating hours, such as affected line and stations etc.		
Update Freq	Ad hoc		
Request			
Parameters	Description	Mandatory	Example
(none)	-	-	-
Response			
Attributes	Description	Example	
Status	Indicates if train service is unavailable: <ul style="list-style-type: none">1 (for Normal Train Service)2 (for Disrupted Train Service)	2	
Line	Train network line affected: <ul style="list-style-type: none">CCL (for Circle Line)CEL (for Circle Line Extension – BayFront, Marina Bay)CGL (for Changi Extension – Expo, Changi Airport)DTL (for Downtown Line)EWL (for East West Line)NEL (for North East Line)NSL (for North South Line)PEL (for Punggol LRT East Loop)PWL (for Punggol LRT West Loop)SEL (for Sengkang LRT East Loop)SWL (For Sengkang LRT West Loop)BPL (for Bukit Panjang LRT)	NEL	
Direction	Indicates direction of service unavailability on the affected line: <ul style="list-style-type: none">Both(towards station name)	Punggol	
Stations	Indicates the list of affected stations on the affected line.	NE1,NE3,NE4,NE5,NE6	
FreePublicBus	Indicates the list of affected stations where free boarding onto normal public bus services are available. <ul style="list-style-type: none">(station code)Free bus service island wide	NE1,NE3,NE4,NE5,NE6	
FreeMRTShuttle	Indicates the list of affected stations where free MRT shuttle services ^ are available. <ul style="list-style-type: none">(station code)EW21 CC22,EW23,EW24 NS1,EW27;NS9,NS13,NS16,NS17 CC15;EW8 CC9.EW5.EW2:NS1 EW24.NS4 BP1*	NE1,NE3,NE4,NE5,NE6	

LTA DataMall | API User Guide & Documentation

Version 5.4 (02 Nov 2021)

MRTShuttleDirection	Indicates the direction of free MRT shuttle services available: <ul style="list-style-type: none"> Both (towards station name) 	Punggol
Message	Travel advisory notification service for train commuters, published by LTA. This notice is also broadcasted to commuters via the Find-My-Way module in MyTransport mobile app. <ul style="list-style-type: none"> Content CreatedDate 	1710hrs: NEL – No train service between Harbourfront to Dhoby Ghaut stations towards Punggol station due to a signalling fault. Free bus rides are available at designated bus stops. 2017-12-01 17:54:21

Note:

- This API relies on the static master list of Train Station Codes, Train Line Codes and Train Shuttle Service Direction which can be obtained on [DataMall Portal](#) .
 - The Train Station Codes and Train Line Codes files are under Public Transport section.
 - The Train Shuttle Service Direction information can be found in Train Line Codes file.
- During train unavailability, following attributes will be mandatory.
 - Status
 - Line
 - Direction
 - Stations
- Each line that is affected will be published as separate clusters within the single API response. Refer to sample output on [Annex C](#) for reference.
- ^Free MRT Shuttle services will ferry commuters from station to station along the affected stretch.
- *There are scenarios which MRT Shuttle services do not run along the affected stretch but along four predefined areas in both directions
 - Bouona Vista, Clementi, Jurong East and Boon Lay
 - Woodlands, Yishun, Ang Mo Kio, Bishan
 - Paya Lebar, Bedok, Tampines
 - Jurong East, Choa Chu Kang
 - "|" delimiter to denote an interchange station
 - "," delimiter to denote end of an area

2.12 CARPARK AVAILABILITY

URL	http://datamall2.mytransport.sg/ltaodataservice/CarParkAvailabilityv2			
Description	Returns no. of available lots for HDB, LTA and URA carpark data. The LTA carpark data consist of major shopping malls and developments within Orchard, Marina, HarbourFront, Jurong Lake District. <i>(Note: list of LTA carpark data available on this API is <u>subset</u> of those listed on One.Motoring and MyTransport Portals)</i>			
Update Freq	1 minute			
Response				
Attributes	Description	LTA Sample	URA Sample	HDB Sample
CarParkID	A unique code for this carpark	1	A0007	KB7
Area	Area of development / building: <ul style="list-style-type: none">OrchardMarinaHarbfrontJurongLakeDistrict	Marina	(blank)	(blank)
Development	Major landmark or address where carpark is located	Suntec City	ANGULLIA PARK OFF STREET	BLK 69 GEYLANG BAHRU
Location	Latitude and Longitude map coordinates.	1.29375 103.85718	1.305328... 103.82957...	1.32158.. 103.87047...
AvailableLots	Number of lots available at point of data retrieval.	352	0	18
LotType	Type of lots: <ul style="list-style-type: none">C (for Cars)H (for Heavy Vehicles)Y (for Motorcycles)	C	Y	C
Agency	Agencies: <ul style="list-style-type: none">HDBLTAURA	LTA	URA	HDB

Respective agencies are responsible for the accuracy of the carpark data. If there is any data related issue, you may contact the agency directly. There may be empty values if data is not available (e.g. Area for HDB and URA data is unavailable hence blank value is expected).

2.13 ERP RATES

URL	http://datamall2.mytransport.sg/ltaodataservice/ERPRates	
Description	Returns ERP rates of all vehicle types across all timings for each zone.	
Update Freq	Ad hoc	
Response		
Attributes	Description	Sample
VehicleType	Classification types: <ul style="list-style-type: none">• Passenger Cars• Motorcycles• Light Goods Vehicles• Heavy Goods Vehicles• Very Heavy Goods Vehicles• Taxis	Passenger Cars/Light Goods Vehicles/Taxis
DayType	Available types: <ul style="list-style-type: none">- Weekdays- Saturdays	Weekdays
StartTime	Start time for this ERP rate	08:00
EndTime	End time for this ERP rate	08:05
ZoneID	Zone for this ERP rate For mapping this attribute to specific ERP Gantry/Gantries, please refer to ANNEX D .	AY1
ChargeAmount	Chargeable amount	0.5
EffectiveDate	Rate is effective as of this date (in YYYY-MM-DD format)	2016-02-01

2.14 ESTIMATED TRAVEL TIMES

URL	http://datamall2.mytransport.sg/ltaodataservice/EstTravelTimes	
Description	Returns estimated travel times of expressways (in segments).	
Update Freq	5 minutes	
Response		
Attributes	Description	Sample
Name	Expressway	AYE
Direction	Direction of travel: 1 – Travelling from east to west, or south to north. 2 – Travelling from west to east, or north to south.	1
FarEndPoint	The final end point of this whole expressway in current direction of travel	TUAS CHECKPOINT
StartPoint	Start point of this current segment	AYE/MCE INTERCHANGE
EndPoint	End point of this current segment	TELOK BLANGAH RD
EstTime	Estimated travel time in minutes	2

2.15 FAULTY TRAFFIC LIGHTS

URL	http://datamall2.mytransport.sg/ltaodataservice/FaultyTrafficLights	
Description	Returns alerts of traffic lights that are <u>currently</u> faulty, or <u>currently</u> undergoing scheduled maintenance.	
Update Freq	2 minutes – whenever there are updates	
Response		
Attributes	Description	Sample
AlarmID	Technical alarm ID	GL703034136
NodeID	A unique code to represent each unique traffic light node	703034136
Type	Type of the technical alarm <ul style="list-style-type: none">4 (Blackout)13 (Flashing Yellow)	13
StartDate	YYYY-MM-DD HH:MM:SS.ms	2014-04-12 01:58:00.0
EndDate	YYYY-MM-DD HH:MM:SS.ms (empty field if this is not a scheduled maintenance)	
Message	Canning Message	(23/1)8:58 Flashing Yellow at Bedok North Interchange/Bedok North Street 1 Junc.

2.16 ROAD OPENINGS

URL	http://datamall2.mytransport.sg/ltadataservice/RoadOpenings	
Description	Returns all planned road openings.	
Update Freq	24 hours – whenever there are updates	
Response		
Attributes	Description	Sample
EventID	ID for this road opening event	RMAPP-201603-0900
StartDate	Start date for works to be performed for this road opening (in YYYY-MM-DD format)	2016-03-31
EndDate	End date for works to be performed for this road opening (in YYYY-MM-DD format)	2016-09-30
SvcDept	Department or company performing this road work	SP POWERGRID LTD - CUSTOMER PROJ (EAST)
RoadName	Name of new road to be opened	AH SOO GARDEN
Other	Additional information or messages	For details, please call 62409237

2.17 ROAD WORKS

URL	http://datamall2.mytransport.sg/ltaodataservice/RoadWorks	
Description	Returns all road works being / to be carried out.	
Update Freq	24 hours – whenever there are updates	
Response		
Attributes	Description	Sample
EventID	ID for this road work	RMAPP-201512-0217
StartDate	Start date for the works performed for this road work (in YYYY-MM-DD format)	2015-12-14
EndDate	End date for works performed for this road work (in YYYY-MM-DD format)	2016-07-31
SvcDept	Department or company performing this road work	SP POWERGRID LTD - REGIONAL NETWORK CENTRAL
RoadName	Name of road where work is being performed.	ADAM DRIVE
Other	Additional information or messages.	For details, please call 67273085

2.18 TRAFFIC IMAGES

URL	http://datamall2.mytransport.sg/ltaodataservice/Traffic-Imagesv2	
Description	Returns links to images of live traffic conditions along expressways and Woodlands & Tuas Checkpoints.	
Update Freq	1 to 5 minutes	
Response		
Attributes	Description	Sample
CameraID	A unique ID for this camera	5795
Latitude	Latitude map coordinates	1.326024822
Longitude	Longitude map coordinates	103.905625
ImageLink	<ul style="list-style-type: none">Link for downloading this image.Link will expire after 5 minutes	https://dm-traffic-camera-itsc.s3.amazonaws.com/2020-04-01/09-24/1001_0918_20200401092500_e0368e.jpg?x-amz-security-token=IQoJb3JpZ2luX2VjEBkaDmFwL...

2.19 TRAFFIC INCIDENTS

URL	http://datamall2.mytransport.sg/ltaodataservice/TrafficIncidents	
Description	Returns incidents <u>currently</u> happening on the roads, such as Accidents, Vehicle Breakdowns, Road Blocks, Traffic Diversions etc.	
Update Freq	2 minutes – whenever there are updates	
Response		
Attributes	Description	Sample
Type	Incident Types: <ul style="list-style-type: none">• Accident• Road Works• Vehicle Breakdown• Weather• Obstacle• Road Block• Heavy Traffic• Misc.• Diversion• Unattended Vehicle	Vehicle Breakdown
Latitude	Latitude map coordinates for the start point of this road incident	1.30398068448214
Longitude	Longitude map coordinates for the start point of this incident	103.919182834377
Message	Description message for this incident	(29/3)18:22 Vehicle breakdown on ECP (towards Changi Airport) after Still Rd Sth Exit. Avoid lane 3.

2.20 TRAFFIC SPEED BANDS

URL	http://datamall2.mytransport.sg/ltaodataservice/TrafficSpeedBandsv2	
Description	Returns current traffic speeds on expressways and arterial roads, expressed in speed bands.	
Update Freq	5 minutes	
Response		
Attributes	Description	Sample
LinkID	Unique ID for this stretch of road	103046935
RoadName	Road Name	SERANGOON ROAD
RoadCategory	A – Expressways B – Major Arterial Roads C – Arterial Roads D – Minor Arterial Roads E – Small Roads F – Slip Roads G – No category info available	B
SpeedBand	Speed Bands Information. Total: 8 1 – indicates speed range from 0 < 9 2 – indicates speed range from 10 < 19 3 – indicates speed range from 20 < 29 4 – indicates speed range from 30 < 39 5 – indicates speed range from 40 < 49 6 – indicates speed range from 50 < 59 7 – indicates speed range from 60 < 69 8 – speed range from 70 or more	2
MinimumSpeed	Minimum speed in km/h	10
MaximumSpeed	Maximum speed in km/h	19
Location	Latitude and Longitude map coordinates for start and end points for this stretch of road.	1.3220591510051254 103.86246461405193 1.3215993547809128 103.86315591911669

2.21 VMS / EMAS

URL	http://datamall2.mytransport.sg/ltaodataservice/VMS	
Description	Returns traffic advisories (via variable message services) concerning current traffic conditions that are displayed on EMAS signboards along expressways and arterial roads.	
Update Freq	2 minutes	
Response		
Attributes	Description	Sample
EquipmentID	EMAS equipment ID	amvms_v9104
Latitude	Latitude map coordinates of electronic signboard.	1.3927176306916775
Longitude	Longitude map coordinates of electronic signboard.	103.82618266340947
Message	Variable Message being displayed on the EMAS display.	VEH BREAKDOWN SH,AFT U.THOMSON

2.22 BICYCLE PARKING

URL	http://datamall2.mytransport.sg/ltaodataservice/BicycleParkingv2		
Description	Returns bicycle parking locations within a radius. The default radius is set as 0.5km		
Update Freq	Monthly		
Request			
Parameters	Description	Mandatory	Example
Lat	Latitude map coordinates of location	Yes	1.364897
Long	Longitude map coordinates of location	Yes	103.766094
Dist	Radius in kilometre	No	Default is 0.5
Response			
Attributes	Description	Example	
Description	Brief description of bicycle parking location.	Bus Stop 43267	
Latitude	Latitude map coordinates of bicycle parking location.	1.3927176306916775	
Longitude	Longitude map coordinates of bicycle parking location.	103.82618266340947	
RackType	Type of bicycle parking facility.	Racks or Yellow Box	
RackCount	Total number of bicycle parking lots.	10	
ShelterIndicator	Indicate whether the bicycle parking lots are sheltered.	Y	

2.23 GEOSPATIAL WHOLE ISLAND

URL	http://datamall2.mytransport.sg/ltaodataservice/GeospatialWholeIsland		
Description	Returns the SHP files of the requested geospatial layer		
Update Freq	Ad hoc		
Request			
Parameters	Description	Mandatory	Example
ID	Name of Geospatial Layer. Refer to ANNEX E for the list of Geospatial layers (Case Sensitive, omit space.)	Yes	ArrowMarking
Response			
Attributes	Description	Example	
Link	<ul style="list-style-type: none">Link for downloading this file.Link will expire after 5 minutes	<i>https://dmgeospatial.s3.ap-southeast-1.amazonaws.com/ArrowMarking.zip?X-Amz-Security-Token=IQoJb3JpZ2luX2VjEG</i>	

2.24 FACILITIES MAINTENANCE

URL	http://datamall2.mytransport.sg/ltaodataservice/FacilitiesMaintenance		
Description	Returns pre-signed links to JSON file containing facilities maintenance schedules of a particular station		
Update Freq	Ad hoc		
Request			
Parameters	Description	Mandatory	Example
StationCode	Station Code of train station (Case Sensitive, omit space.)	Yes	NS1
Response			
Attributes	Description	Example	
Link	<ul style="list-style-type: none">Link for downloading this file.Link will expire after 5 minutes	https://mtmfacilitiesmaintenance.s3.ap-southeast-1.amazonaws.com/EW11.json?X-Amz-Security-Token=IQoJb3JpZ2luX2VjE...	

2.25 PLATFORM CROWD DENSITY REAL TIME

URL	http://datamall2.mytransport.sg/ltaodataservice/PCDRealTime		
Description	Returns real-time platform crowdedness level for the MRT/LRT stations of a particular train network line		
Update Freq	10 minutes		
Request			
Parameters	Description	Mandatory	Example
TrainLine	Code of train network line. Train lines supported: <ul style="list-style-type: none">CCL (for Circle Line)CEL (for Circle Line Extension – BayFront, Marina Bay)CGL (for Changi Extension – Expo, Changi Airport)DTL (for Downtown Line)EWL (for East West Line)NEL (for North East Line)NSL (for North South Line)BPL (for Bukit Panjang LRT)SLRT (for Sengkang LRT)PLRT (for Punggol LRT)	Yes	EWL
Response			
Attributes	Description	Example	
Station	Station code	EW13	
StartTime	The start of the time interval	2021-09-15T09:40:00+08:00	
EndTime	The end of the time interval	2021-09-15T09:50:00+08:00	
CrowdLevel	The crowdedness level indicates: <ul style="list-style-type: none">l: lowh: highm: moderateNA	l	

2.26 PLATFORM CROWD DENSITY FORECAST

URL	http://datamall2.mytransport.sg/ltaodataservice/PCDForecast		
Description	Returns forecasted platform crowdedness level for the MRT/LRT stations of a particular train network line at 30 minutes interval		
Update Freq	24 hours		
Request			
Parameters	Description	Mandatory	Example
TrainLine	Code of train network line. Train lines supported: <ul style="list-style-type: none">CCL (for Circle Line)CEL (for Circle Line Extension – BayFront, Marina Bay)CGL (for Changi Extension – Expo, Changi Airport)DTL (for Downtown Line)EWL (for East West Line)NEL (for North East Line)NSL (for North South Line)BPL (for Bukit Panjang LRT)SLRT (for Sengkang LRT)PLRT (for Punggol LRT)	Yes	NSL
Response			
Attributes	Description	Example	
Date	Midnight of the forecasted date	2021-09-15T00:00:00+08:00	
Station	Station code	NS1	
Start	The start of the time interval	2021-09-15T00:00:00+08:00	
CrowdLevel	The crowdedness level indicates: <ul style="list-style-type: none">l: lowh: highm: moderateNA	l	

ANNEX A

SAMPLE OUTPUT FOR 2.5 PASSENGER VOLUME BY BUS STOPS AND 2.8 PASSENGER VOLUME BY TRAIN STATIONS

The batch file follows a variant of the generic comma-separated-values (CSV) format.

SYNTAX

YEAR_MONTH, DAY_TYPE, TIME_PER_HOUR, PT_TYPE, PT_CODE, TOTAL_TAP_IN_VOLUME,
TOTAL_TAP_OUT_VOLUME \n

DELIMITERS

, common delimiter to separate values
\n not a delimiter, but the 'next line' character to denote the end of a record

SAMPLE FOR BUS

2018-05, WEEKDAY, 20, BUS, 50199, 853, 834
2018-05, WEEKENDS/HOLIDAY, 20, BUS, 50199, 459, 297

SAMPLE FOR TRAIN

2018-05, WEEKDAY, 15, TRAIN, EW14-NS26, 56019, 37614
2018-05, WEEKENDS/HOLIDAY, 15, TRAIN, , EW14-NS26, 13385, 10878

Note

- Explanation of the sample **Bus** record: For all weekdays in May 2018, from 2000hrs to 2059hrs, at Bus Stop 50199, Opp Shaw Plaza, the total passenger volume of tap in and tap out are 853 and 834 respectively.
- TIME_PER_HOUR refers to the hour of the day. E.g. 15 = 1500hrs to 1559hrs
- For some Train interchanges, the station codes will be merged and considered as one station (E.g. EW14-NS26 refers to Raffles Place station)
- To find out more information about bus stops, please refer to **Bus Stop API**.
- To find out more information about train stations, please refer to **Train Station Codes and Chinese Names.csv** in [DataMall Portal](#) under Public Transport section.

ANNEX B

SAMPLE OUTPUT FOR 2.6 PASSENGER VOLUME BY ORIGIN DESTINATION BUS STOPS AND 2.7 PASSENGER VOLUME BY ORIGIN DESTINATION TRAIN STATIONS

The batch file follows a variant of the generic comma-separated-values (CSV) format.

SYNTAX

YEAR_MONTH, DAY_TYPE, TIME_PER_HOUR, PT_TYPE, ORIGIN_PT_CODE, DESTINATION_PT_CODE, TOTAL_TRIPS \n

DELIMITERS

, common delimiter to separate values
 \n not a delimiter, but the 'next line' character to denote the end of a record

SAMPLE FOR BUS

2018-05, WEEKDAY, 16, BUS, 28299, 28009, 63

2018-05, WEEKENDS/HOLIDAY, 16, BUS, 28299, 28009, 103

SAMPLE FOR TRAIN

2018-05, WEEKDAY, 17, TRAIN, CC28, CC1-NE6-NS24, 111

2018-05, WEEKENDS/HOLIDAY, 17, TRAIN, CC28, CC1-NE6-NS24, 39

Note

- Explanation of the sample **Train** record: For all weekdays in May 2018, from 1700hrs to 1759hrs, the total number of passenger trips made from CC28, Telok Blangah station, to CC1-NE6-NS24, Dhoby Ghaut station, are 111.
- TIME_PER_HOUR refers to the hour of the day. E.g. 16 = 1600hrs to 1659hrs
- For some Train interchanges, the station codes will be merged and considered as one station (E.g. CC1-NE6-NS24 refers to Dhoby Ghaut station)
- To find out more information about bus stops, please refer to **Bus Stop API**.
- To find out more information about train stations, please refer to **Train Station Codes and Chinese Names.csv** in [DataMall Portal](#) under Public Transport section.

ANNEX C

SAMPLE SCENARIOS FOR 2.11 TRAIN SERVICE ALERTS API

Once the train is unavailable, you may expect the Train Service Alert API response to be displayed according to the steps below.

1. Activate contingency mode
2. Publish message
3. Edit activated contingency mode (optional)
4. Publish new message (optional)
5. Train Service Recover
6. Publish recover message (optional)

During normal scenario (No train Disruption)

```
{
  "odata.metadata": "http://datamall12.mytransport.sg/ltaodataservice/$metadata#TrainServicesAlerts",
  "value": {
    "Status": 1,
    "AffectedSegments": [],
    "Message": []
  }
}
```

Sample Scenario #1 - Single Line affected

This scenario depicts

- a. NEL – Boon Keng to Dhoby Ghaut, towards Harbourfront station
- b. Free public bus services and free MRT shuttle (towards Harbourfront station)

Step 1: Activate contingency mode - NEL – Boon Keng to Dhoby Ghaut, towards Harbourfront station

```
{  
  "odata.metadata": "http://datamall2.mytransport.sg/ltaodataservice/$metadata#TrainServicesAlerts",  
  "value": [  
    {  
      "Status": 2,  
      "AffectedSegments": [  
        {  
          "Line": "NEL",  
          "Direction": "HarbourFront",  
          "Stations": "NE9,NE8,NE7,NE6",  
          "FreePublicBus": "",  
          "FreeMRTShuttle": "",  
          "MRTShuttleDirection": ""  
        }  
      ]  
    }  
  ],  
  "Message": []  
}
```

Step 2: Publish new message

```
{
  "odata.metadata": "http://datamall2.mytransport.sg/ltaodataservice/$metadata#TrainServicesAlerts",
  "value": {
    "Status": 2,
    "AffectedSegments": [
      {
        "Line": "NEL",
        "Direction": "HarbourFront",
        "Stations": "NE9,NE8,NE7,NE6",
        "FreePublicBus": "",
        "FreeMRTShuttle": "",
        "MRTShuttleDirection": ""
      }
    ],
    "Message": [
      {
        "Content": "1657hrs : NEL - Additional travelling time of 20 minutes between Boon Keng and Dhoby Ghaut stations towards HarbourFront station due to a signal fault.",
        "CreateDate": "2017-12-11 16:57:25"
      }
    ]
  }
}
```

Step 3: Edit activated contingency mode – Free Public Bus Service and free MRT Shuttle Service (towards HarbourFront)

```
{
  "odata.metadata": "http://datamall2.mytransport.sg/ltaodataservice/$metadata#TrainServicesAlerts",
  "value": {
    "Status": 2,
    "AffectedSegments": [
      {
        "Line": "NEL",
        "Direction": "HarbourFront",
        "Stations": "NE9,NE8,NE7,NE6",
        "FreePublicBus": "NE9,NE8,NE7,NE6",
        "FreeMRTShuttle": "NE9,NE8,NE7,NE6",
        "MRTShuttleDirection": "HarbourFront"
      }
    ],
    "Message": [
      {
        "Content": "1657hrs : NEL - Additional travelling time of 20 minutes between Boon Keng and Dhoby Ghaut stations towards HarbourFront station due to a signal fault.",
        "CreateDate": "2017-12-11 16:57:25"
      }
    ]
  }
}
```


Step 4: Publish new message

```
{
  "odata.metadata": "http://datamall2.mytransport.sg/ltaodataservice/$metadata#TrainServicesAlerts",
  "value": {
    "Status": 2,
    "AffectedSegments": [
      {
        "Line": "NEL",
        "Direction": "HarbourFront",
        "Stations": "NE9,NE8,NE7,NE6",
        "FreePublicBus": "NE9,NE8,NE7,NE6",
        "FreeMRTShuttle": "NE9,NE8,NE7,NE6",
        "MRTShuttleDirection": "HarbourFront"
      }
    ],
    "Message": [
      {
        "Content": "1711hrs : NEL - Additional travelling time of 40 minutes between Boon Keng and Dhoby Ghaut stations towards HarbourFront station due to a signal fault. Free bus rides available at designated stops towards HarbourFront station.",
        "CreateDate": "2017-12-11 17:11:27"
      },
      {
        "Content": "1657hrs : NEL - Additional travelling time of 20 minutes between Boon Keng and Dhoby Ghaut stations towards HarbourFront station due to a signal fault.",
        "CreateDate": "2017-12-11 16:57:25"
      }
    ]
  }
}
```

Step 5: Train service recover with Free Public Bus and MRT shuttle still available

```
{
  "odata.metadata": "http://datamall2.mytransport.sg/ltaodataservice/$metadata#TrainServicesAlerts",
  "value": {
    "Status": 1,
    "AffectedSegments": [
      {
        "Line": "NEL",
        "Direction": "HarbourFront",
        "Stations": "",
        "FreePublicBus": "NE9,NE8,NE7,NE6",
        "FreeMRTShuttle": "NE9,NE8,NE7,NE6",
        "MRTShuttleDirection": "HarbourFront"
      }
    ],
    "Message": [
      {
        "Content": "1711hrs : NEL - Additional travelling time of 40 minutes between Boon Keng and Dhoby Ghaut stations towards HarbourFront station due to a signal fault. Free bus rides available at designated stops towards HarbourFront station.",
        "CreateDate": "2017-12-11 17:11:27"
      },
      {
        "Content": "1657hrs : NEL - Additional travelling time of 20 minutes between Boon Keng and Dhoby Ghaut stations towards HarbourFront station due to a signal fault.",
        "CreateDate": "2017-12-11 16:57:25"
      }
    ]
  }
}
```

Step 6: Publish new message

```
{
  "odata.metadata": "http://datamall2.mytransport.sg/ltaodataservice/$metadata#TrainServicesAlerts",
  "value": {
    "Status": 1,
    "AffectedSegments": [
      {
        "Line": "NEL",
        "Direction": "HarbourFront",
        "Stations": "",
        "FreePublicBus": "NE9,NE8,NE7,NE6",
        "FreeMRTShuttle": "NE9,NE8,NE7,NE6",
        "MRTShuttleDirection": "HarbourFront"
      }
    ],
    "Message": [
      {
        "Content": "1714hrs : NEL - Train service resumes. Free bus rides available at designated stops towards HarbourFront station.",
        "CreatedDate": "2017-12-11 17:14:14"
      },
      {
        "Content": "1711hrs : NEL - Additional travelling time of 40 minutes between Boon Keng and Dhoby Ghaut stations towards HarbourFront station due to a signal fault. Free bus rides available at designated stops towards HarbourFront station.",
        "CreatedDate": "2017-12-11 17:11:27"
      },
      {
        "Content": "1657hrs : NEL - Additional travelling time of 20 minutes between Boon Keng and Dhoby Ghaut stations towards HarbourFront station due to a signal fault.",
        "CreatedDate": "2017-12-11 16:57:25"
      }
    ]
  }
}
```

Step 7: After bus rides are ceased (no new published message)

```
{
  "odata.metadata": "http://datamall2.mytransport.sg/ltaodataservice/$metadata#TrainServicesAlerts",
  "value": {
    "Status": 1,
    "AffectedSegments": [],
    "Message": []
  }
}
```

Sample Scenario #2 - Multi Lines affected

This scenario depicts 3 lines: North South Line, East West Line, and Downtown Line are down.

- a. North South Line – between Bishan and Woodlands, towards Jurong East Station
- a. East West Line – between Paya Lebar and Pasir Ris, both direction
- b. MRT Shuttle Services that run along four predefined areas in both directions
- c. Downtown Line – between Downtown and Beauty World, both directions
- d. Free Bus Island-wide

Step 1: Activate contingency mode – North South Line down with new message published

```
{
  "odata.metadata": "http://datamall2.mytransport.sg/1taodataservice/$metadata#TrainServicesAlerts",
  "value": {
    "Status": 2,
    "AffectedSegments": [
      {
        "Line": "NSL",
        "Direction": "Jurong East",
        "Stations": "NS17,NS16,NS15,NS14,NS13,NS11,NS10,NS9",
        "FreePublicBus": "",
        "FreeMRTShuttle": "NS17,NS16,NS15,NS14,NS13,NS11,NS10,NS9",
        "MRTShuttleDirection": "Jurong East"
      }
    ],
    "Message": [
      {
        "Content": "1756hrs: NSL - No train service between Bishan and Woodlands stations towards Jurong East station due to a signal fault. Free bus shuttle are available at designated bus stops.",
        "CreateDate": "2017-12-11 17:56:50"
      }
    ]
  }
}
```

Step 2: Edit activated contingency mode –East West Line and North South line are down with new message published

```
{
  "odata.metadata": "http://datamall2.mytransport.sg/1taodataservice/$metadata#TrainServicesAlerts",
  "value": {
    "Status": 2,
    "AffectedSegments": [
      {
        "Line": "EWL",
        "Direction": "Both",
        "Stations": "EW8,EW7,EW6,EW5,EW4,EW3,EW2,EW1",
        "FreePublicBus": "EW8,EW7,EW6,EW5,EW4,EW3,EW2,EW1",
        "FreeMRTShuttle": "EW8,EW7,EW6,EW5,EW4,EW3,EW2,EW1",
        "MRTShuttleDirection": "Both"
      },
      {
        "Line": "NSL",
        "Direction": "Jurong East",
        "Stations": "NS17,NS16,NS15,NS14,NS13,NS11,NS10,NS9",
        "FreePublicBus": "",
        "FreeMRTShuttle": "NS16,NS15,NS14,NS13,NS11,NS10,NS9",
        "MRTShuttleDirection": "Jurong East"
      }
    ],
    "Message": [
      {
        "Content": "1811hrs: EWL - Additional travelling time of 30 minutes between Paya Lebar and Pasir Ris stations due to a train fault at Paya Lebar station. 1811hrs: NSL - No train service between Bishan and Woodlands stations towards Jurong East station due to a signal fault. Free bus rides are available at designated bus stops.",
        "CreatedDate": "2017-12-11 18:12:06"
      },
      {
        "Content": "1756hrs: NSL - No train service between Bishan and Woodlands stations towards Jurong East station due to a signal fault. Free bus shuttle are available at designated bus stops.",
        "CreatedDate": "2017-12-11 17:56:50"
      }
    ]
  }
}
```

Step 3: Edit activated contingency mode - Activate MRT shuttle services to run along four predefined areas in both directions (no new message published)

```
{
  "odata.metadata": "http://datamall2.mytransport.sg/ltaodataservice/$metadata#TrainServicesAlerts",
  "value": {
    "Status": 2,
    "AffectedSegments": [
      {
        "Line": "EWL",
        "Direction": "Both",
        "Stations": "EW8,EW7,EW6,EW5,EW4,EW3,EW2,EW1",
        "FreePublicBus": "EW8,EW7,EW6,EW5,EW4,EW3,EW2,EW1",
        "FreeMRTShuttle": "EW21|CC22,EW23,EW24|NS1,EW27;NS9,NS13,NS16,NS17|CC15;EW8|CC9,EW5,EW2;NS1|EW24,NS4|BP1",
        "MRTShuttleDirection": "Both"
      },
      {
        "Line": "NSL",
        "Direction": "Jurong East",
        "Stations": "NS17,NS16,NS15,NS14,NS13,NS11,NS10,NS9",
        "FreePublicBus": "",
        "FreeMRTShuttle": "EW21|CC22,EW23,EW24|NS1,EW27;NS9,NS13,NS16,NS17|CC15;EW8|CC9,EW5,EW2;NS1|EW24,NS4|BP1",
        "MRTShuttleDirection": "Both"
      }
    ],
    "Message": [
      {
        "Content": "1811hrs: EWL - Additional travelling time of 30 minutes between Paya Lebar and Pasir Ris stations due to a train fault at Paya Lebar station. 1811hrs: NSL - No train service between Bishan and Woodlands stations towards Jurong East station due to a signal fault. Free bus rides are available at designated bus stops.",
        "CreatedDate": "2017-12-11 18:12:06"
      },
      {
        "Content": "1756hrs: NSL - No train service between Bishan and Woodlands stations towards Jurong East station due to a signal fault. Free bus shuttle are available at designated bus stops.",
        "CreatedDate": "2017-12-11 17:56:50"
      }
    ]
  }
}
```

Step 4: Edit activated contingency mode – In addition to North South, East West lines, Downtown line is also down with new message published

```
{
  "odata.metadata": "http://datamall12.mytransport.sg/1taodataservice/$metadata#TrainServicesAlerts",
  "value": {
    "Status": 2,
    "AffectedSegments": [
      {
        "Line": "DTL",
        "Direction": "Both",
        "Stations": "DT5,DT6,DT7,DT8,DT9,DT10,DT11,DT12,DT13,DT14,DT15,DT16,DT17",
        "FreePublicBus": "DT5,DT6,DT7,DT8,DT9,DT10,DT11,DT12,DT13,DT14,DT15,DT16,DT17",
        "FreeMRTShuttle": "EW21|CC22,EW23,EW24|NS1,EW27;NS9,NS13,NS16,NS17|CC15;EW8|CC9,EW5,EW2;NS1|EW24,NS4|BP1",
        "MRTShuttleDirection": "Both"
      },
      {
        "Line": "EWL",
        "Direction": "Both",
        "Stations": "EW8,EW7,EW6,EW5,EW4,EW3,EW2,EW1",
        "FreePublicBus": "EW8,EW7,EW6,EW5,EW4,EW3,EW2,EW1",
        "FreeMRTShuttle": "EW21|CC22,EW23,EW24|NS1,EW27;NS9,NS13,NS16,NS17|CC15;EW8|CC9,EW5,EW2;NS1|EW24,NS4|BP1",
        "MRTShuttleDirection": "Both"
      },
      {
        "Line": "NSL",
        "Direction": "Jurong East",
        "Stations": "NS17,NS16,NS15,NS14,NS13,NS11,NS10,NS9",
        "FreePublicBus": "",
        "FreeMRTShuttle": "EW21|CC22,EW23,EW24|NS1,EW27;NS9,NS13,NS16,NS17|CC15;EW8|CC9,EW5,EW2;NS1|EW24,NS4|BP1",
        "MRTShuttleDirection": "Both"
      }
    ],
    "Message": [
      {
        "Content": "1815hrs: DTL - No train service between Downtown and Beauty World stations in both direction due to signal fault. 1815hrs: EWL - Additional travelling time of 30 minutes between Paya Lebar and Pasir Ris stations due to a train fault at Paya Lebar station. 1815hrs: NSL - No train service between Bishan and Woodlands stations towards Jurong East station due to a signal fault. Free bus rides are available at designated bus stops.",
        "CreateDate": "2017-12-11 18:15:12"
      },
      {
        "Content": "1811hrs: EWL - Additional travelling time of 30 minutes between Paya Lebar and Pasir Ris stations due to a train fault at Paya Lebar station. 1800hrs: NSL - No train service between Bishan and Woodlands stations towards Jurong East station due to a signal fault. Free bus rides are available at designated bus stops.",
        "CreateDate": "2017-12-11 18:12:06"
      },
      {
        "Content": "1756hrs: NSL - No train service between Bishan and Woodlands stations towards Jurong East station due to a signal fault. Free bus shuttle are available at designated bus stops.",
        "CreateDate": "2017-12-11 17:56:50"
      }
    ]
  }
}
```


Step 5: Edit activated contingency mode –Activate Free bus service island-wide with new message published

```
{
  "odata.metadata": "http://datamall2.mytransport.sg/ltaodataservice/$metadata#TrainServicesAlerts",
  "value": [
    {
      "Status": 2,
      "AffectedSegments": [
        {
          "Line": "DTL",
          "Direction": "Both",
          "Stations": "DT5,DT6,DT7,DT8,DT9,DT10,DT11,DT12,DT13,DT14,DT15,DT16,DT17",
          "FreePublicBus": "Free bus service island-wide",
          "FreeMRTShuttle": "EW21|CC22,EW23,EW24|NS1,EW27;NS9,NS13,NS16,NS17|CC15;EW8|CC9,EW5,EW2;NS1|EW24,NS4|BP1",
          "MRTShuttleDirection": "Both"
        },
        {
          "Line": "EWL",
          "Direction": "Both",
          "Stations": "EW8,EW7,EW6,EW5,EW4,EW3,EW2,EW1",
          "FreePublicBus": "Free bus service island-wide",
          "FreeMRTShuttle": "EW21|CC22,EW23,EW24|NS1,EW27;NS9,NS13,NS16,NS17|CC15;EW8|CC9,EW5,EW2;NS1|EW24,NS4|BP1",
          "MRTShuttleDirection": "Both"
        },
        {
          "Line": "NSL",
          "Direction": "Jurong East",
          "Stations": "NS17,NS16,NS15,NS14,NS13,NS11,NS10,NS9",
          "FreePublicBus": "Free bus service island-wide",
          "FreeMRTShuttle": "EW21|CC22,EW23,EW24|NS1,EW27;NS9,NS13,NS16,NS17|CC15;EW8|CC9,EW5,EW2;NS1|EW24,NS4|BP1",
          "MRTShuttleDirection": "Both"
        }
      ],
      "Message": [
        {
          "Content": "1818hrs: DTL - No train service between Downtown and Beauty World stations in both direction due to signal fault. 1818hrs: EWL - Additional travelling time of 30 minutes between Paya Lebar and Pasir Ris stations due to a train fault at Paya Lebar station. 1818hrs: NSL - No train service between Bishan and Woodlands stations towards Jurong East station due to a signal fault. Free bus rides are available island-wide.",
          "CreatedDate": "2017-12-11 18:18:40"
        },
        {
          "Content": "1815hrs: DTL - No train service between Downtown and Beauty World stations in both direction due to signal fault. 1815hrs: EWL - Additional travelling time of 30 minutes between Paya Lebar and Pasir Ris stations due to a train fault at Paya Lebar station. 1815hrs: NSL - No train service between Bishan and Woodlands stations towards Jurong East station due to a signal fault. Free bus rides are available at designated bus stops.",
          "CreatedDate": "2017-12-11 18:15:12"
        },
        {
          "Content": "1811hrs: EWL - Additional travelling time of 30 minutes between Paya Lebar and Pasir Ris stations due to a train fault at Paya Lebar station. 1800hrs: NSL - No train service between Bishan and Woodlands stations towards Jurong East station due to a signal fault. Free bus rides are available at designated bus stops.",
          "CreatedDate": "2017-12-11 18:12:06"
        },
        {
          "Content": "1756hrs: NSL - No train service between Bishan and Woodlands stations towards Jurong East station due to a signal fault. Free bus shuttle are available at designated bus stops.",
          "CreatedDate": "2017-12-11 17:56:50"
        }
      ]
    }
  ]
}
```

Step 6: Train service recover – North South and East West line recover with new message published

```
{
  "odata.metadata": "http://datamall2.mytransport.sg/1taodataservice/$metadata#TrainServicesAlerts",
  "value": {
    "Status": 2,
    "AffectedSegments": [
      {
        "Line": "DTL",
        "Direction": "Both",
        "Stations": "DT5,DT6,DT7,DT8,DT9,DT10,DT11,DT12,DT13,DT14,DT15,DT16,DT17",
        "FreePublicBus": "Free bus service island-wide",
        "FreeMRTShuttle": "EW21|CC22,EW23,EW24|NS1,EW27;NS9,NS13,NS16,NS17|CC15;EW8|CC9,EW5,EW2;NS1|EW24,NS4|BP1",
        "MRTShuttleDirection": "Both"
      }
    ],
    "Message": [
      {
        "Content": "1822hrs: DTL - No train service between Downtown and Beauty World stations in both direction due to signal fault. 1822hrs: EWL - Train service resumes. 1822hrs: NSL - Train service resumes. Free bus rides are still available island-wide.",
        "CreateDate": "2017-12-11 18:22:07"
      },
      {
        "Content": "1818hrs: DTL - No train service between Downtown and Beauty World stations in both direction due to signal fault. 1818hrs: EWL - Additional travelling time of 30 minutes between Paya Lebar and Pasir Ris stations due to a train fault at Paya Lebar station. 1818hrs: NSL - No train service between Bishan and Woodlands stations towards Jurong East station due to a signal fault. Free bus rides are available island-wide.",
        "CreateDate": "2017-12-11 18:18:40"
      },
      {
        "Content": "1815hrs: DTL - No train service between Downtown and Beauty World stations in both direction due to signal fault. 1815hrs: EWL - Additional travelling time of 30 minutes between Paya Lebar and Pasir Ris stations due to a train fault at Paya Lebar station. 1815hrs: NSL - No train service between Bishan and Woodlands stations towards Jurong East station due to a signal fault. Free bus rides are available at designated bus stops.",
        "CreateDate": "2017-12-11 18:15:12"
      },
      {
        "Content": "1811hrs: EWL - Additional travelling time of 30 minutes between Paya Lebar and Pasir Ris stations due to a train fault at Paya Lebar station. 1800hrs: NSL - No train service between Bishan and Woodlands stations towards Jurong East station due to a signal fault. Free bus rides are available at designated bus stops.",
        "CreateDate": "2017-12-11 18:12:06"
      },
      {
        "Content": "1756hrs: NSL - No train service between Bishan and Woodlands stations towards Jurong East station due to a signal fault. Free bus shuttle are available at designated bus stops.",
        "CreateDate": "2017-12-11 17:56:50"
      }
    ]
  }
}
```

Step 7: Train service recover – Downtown line recovers, free public bus service and MRT shuttle are still available with new message published

```
{
  "odata.metadata": "http://datamall2.mytransport.sg/ltaodataservice/$metadata#TrainServicesAlerts",
  "value": {
    "Status": 1,
    "AffectedSegments": [
      {
        "Line": "",
        "Direction": "",
        "Stations": "",
        "FreePublicBus": "Free bus service island-wide",
        "FreeMRTShuttle": "EW21|CC22,EW23,EW24|NS1,EW27;NS9,NS13,NS16,NS17|CC15;EW8|CC9,EW5,EW2;NS1|EW24,NS4|BP1",
        "MRTShuttleDirection": "Both"
      }
    ],
    "Message": [
      {
        "Content": "1825hrs: All train service resume. Free bus rides are still available island-wide.",
        "CreatedDate": "2017-12-11 18:25:24"
      }
    ]
  }
}
```

Step 8: Train service recover – Free public bus service and MRT shuttle have ceased

```
{
  "odata.metadata": "http://datamall2.mytransport.sg/ltaodataservice/$metadata#TrainServicesAlerts",
  "value": {
    "Status": 1,
    "AffectedSegments": [],
    "Message": [
      {
        "Content": "1827hrs: All train service resume. Free bus rides island-wide have ceased.",
        "CreateDate": "2017-12-11 18:27:06"
      },
      {
        "Content": "1825hrs: All train service resume. Free bus rides are still available island-wide.",
        "CreateDate": "2017-12-11 18:25:24"
      }
    ]
  }
}
```

Step 9: Train service recover - After message has expired

```
{
  "odata.metadata": "http://datamall2.mytransport.sg/ltaodataservice/$metadata#TrainServicesAlerts",
  "value": {
    "Status": 1,
    "AffectedSegments": [],
    "Message": []
  }
}
```

2.2 Train Delay

This scenario depicts there is a delay at Seng Kang West LRT (West Loop).

Step 1: New message published (Contingency mode is not activated)

```
{
  "odata.metadata": "http://datamall2.mytransport.sg/ltaodataservice/$metadata#TrainServicesAlerts",
  "value": {
    "Status": 1,
    "AffectedSegments": [],
    "Message": [
      {
        "Content": "Test : 1457hrs: SWL - Additional travelling time of 15 minutes on Seng Kang West LRT (West Loop).",
        "CreatedDate": "2017-11-16 14:58:08"
      }
    ]
  }
}
```

Step 2: Train Service Resumes

```
{
  "odata.metadata": "http://datamall2.mytransport.sg/ltaodataservice/$metadata#TrainServicesAlerts",
  "value": {
    "Status": 1,
    "AffectedSegments": [],
    "Message": []
  }
}
```

ANNEX D

ZONE ID ATTRIBUTE TO SPECIFIC ERP GANTRY/GANTRIES FOR 2.13 ERP RATES

Zone ID	ERP Gantry No.	ERP Gantry Location
BMC	1	Victoria Street
BMC	2	Nicoll Highway
CBD	3	Eu Tong Sen Street
OC1	4	Orchard Link
CBD	5	Lim Teck Kim Road
CBD	6	Anson Road
CBD	7	Tanjong Pagar Road
BMC	9	Bencoolen Street
BMC	10	Queen Street
BMC	11	North Bridge Road
OC1	12	Oxley Road
OC1	13	Orchard Road
OC1	14	Orchard Turn
OC1	15	Killiney Road
BMC	16	Beach Road
BMC	17	Temasek Boulevard
BMC	18	Republic Boulevard
CBD	19	Havelock Road/Clemenceau Ave
CBD	20	Havelock Road/CTE Exit
OC1	21	Buyong Road
OC1	22	Kramat Road
BMC	23	River Valley Road
CBD	24	Merchant Road/Clemenceau Ave
CBD	25	Merchant Road/CTE Exit
OC1	26	Clemenceau Ave
OC1	27	Cairnhill Road
CBD	28	Central Boulevard
CBD	29	Slip Road from Westbound MCE towards Maxwell Road
EC1	30	ECP to City
CT1	31	CTE after Braddell Road
PE1	32	PIE after Kallang Bahru on Woodsville Flyover

CT1	33	CTE from Serangoon Road
CT1	34	CTE from Balestier Road
CT4	35	CTE before Braddell Road
AY1	36	AYE to City before Alexandra Road
PE2	37	PIE to Changi after Adam Road Exit
PE2	38	PIE to Changi / Whitley Road
THM	39	Thomson Road after Toa Payoh Rise
OR1	40	Bendemeer Road
AYT	41	AYE to Tuas Before Clementi Road
PE3	42	PIE into CTE
DZ1	43	Dunearn Road / Wayang Satu Flyover
DZ1	44	Dunearn Road / Whitley Road
PE1	45	PIE slip road to Bendemeer Road
CT5	46	CTE Northbound after PIE
OC2	47	Orchard Road after YMCA
OC3	48	Orchard Road after Handy Road
OC2	49	Fort Canning Tunnel
KP2	50	KPE Southbound after Defu Flyover
CT6	51	CTE Northbound before exit to PIE
AYC	52	Clementi Avenue 6 into AYE (City)
AYC	53	Clementi Avenue 2 into AYE (City)
BKE	54	Bt Timah Expressway (Sb betw Dairy Farm Rd and PIE)
UBT	55	Upper Bt Timah Rd Southbound after Hume Ave
TPZ	56	Toa Payoh Lorong 6
KBZ	57	Kallang Bahru
GBZ	58	Geylang Bahru
BKZ	59	Upper Boon Keng Road
SR2	60	Eu Tong Sen Street at Central
SR1	61	New Bridge Road before Upper Circular Road
SR1	62	South Bridge Road before Upper Circular Road
SR2	63	Fullerton Road eastbound at Fullerton Hotel
SR1	64	Fullerton Road westbound at One Fullerton
PE4	65	PIE westbound before Eunos Link
SR2	66	Bayfront Avenue towards Raffles Avenue
CT5	67	PIE to CTE Northbound before Braddell Road
CT2	68	CTE slip road to PIE (Changi) / Serangoon Road
SR1	69	Bayfront Avenue Towards Marina Boulevard
KAL	70	Geylang Road
OR1	71	Woodsville Tunnel
CBD	72	Sheares Avenue towards Sheares Link
EC3	73	ECP eastbound before exit to KPE

AYC	74	AYE to City Before Clementi Avenue 6
KP1	80	KPE Southbound exit to ECP (City)
MC1	90	MCE westbound exit to Marina Coastal Drive
MC1	91	MCE westbound before exit to Maxwell Road
MC2	92	Marina Boulevard to MCE eastbound
MC2	93	MCE eastbound before exit to Central Boulevard

ANNEX E

GEOSPATIAL WHOLE ISLAND LAYER ID FOR 2.23 GEOSPATIAL WHOLE ISLAND

S/N o	Geospatial Whole Island Layers	ID
1.	Arrow Marking	ArrowMarking
2.	Bollard	Bollard
3.	Bus Stop Location	BusStopLocation
4.	Control Box	ControlBox
5.	Convex Mirror	ConvexMirror
6.	Covered Link Way	CoveredLinkWay
7.	Cycling Path	CyclingPath
8.	Detector Loop	DetectorLoop
9.	Emergency Gate	EmergencyGate
10.	ERP Gantry	ERPGantry
11.	Footpath	Footpath
12.	Guard Rail	GuardRail
13.	Kerb Line	KerbLine
14.	Lamp Post	LampPost
15.	Lane Marking	LaneMarking
16.	Parking Standards Zone	ParkingStandardsZone
17.	Passenger Pickup Bay	PassengerPickupBay
18.	Pedestrian Overheadbridge / Underpass	PedestrianOverheadbridge_Underpass
19.	Rail Construction	RailConstruction
20.	Railing	Railing
21.	Retaining Wall	RetainingWall
22.	Road Construction	RoadConstruction
23.	Road Crossing	RoadCrossing
24.	Road Hump	RoadHump
25.	Road Section Line	RoadSectionLine
26.	School Zone	SchoolZone
27.	Silver Zone	SilverZone
28.	Speed Regulating Strip	SpeedRegulatingStrip
29.	Street Paint	StreetPaint
30.	Taxi Stand	TaxiStand
31.	Traffic Light	TrafficLight
32.	Traffic Sign	TrafficSign
33.	Train Station	TrainStation
34.	Train Station Exit	TrainStationExit

35	Vehicular Bridge / Flyover / Underpass	VehicularBridge_Flyover_Underpass
36	Word Marking	WordMarking