

WWW.RALLYNAVIGATOR.COM

[UPGRADE TO PRO FOR CUSTOM HEADER IMAGE]



Roadbook Name

**73
Km**

Transit 1	4,99 Km
Special Stage 1	37,69 Km
Transit 2	30,29 Km

**15
Waypoints**

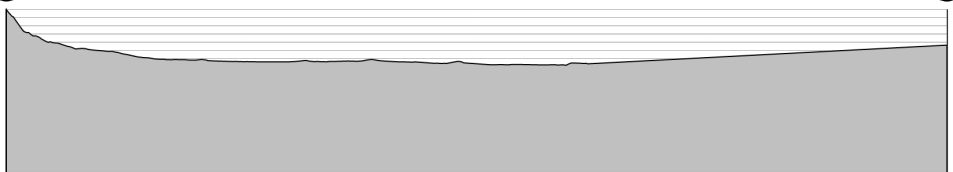
Total Transit	35,28 Km
Total Special	37,69 Km
Total Segment	73,19 Km

**73 Km
Fuel Range**

0 km



73 km



Minimum Altitude: 1,299m

Average Altitude: 1,441m

Maximum Altitude: 1,972m

Start:

41649, Reno, Washoe County, Nevada,
United States, 89523

Finish:

1525, East Ranger Road, North Valleys,
Reno, Washoe County, Nevada, United
States, 89506












WARNING!!!





This route may be dangerous. Follow this route at your own risk.


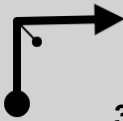



Conditions change over time. Route leads to remote areas many miles from help. This is not a "closed" course.


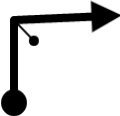


The route crosses and travels on public roads and highways where other vehicles, pedestrians, and animals may be present. Some hazards are identified here, for illustration purposes only, but most hazards are not identified or marked. Information provided is approximate, and should not be considered precise. Obey all laws and use caution at all times. If signs, maps, or other indicators suggest the route travels into closed, illegal, private property, or otherwise restricted areas, this roadbook should not be followed into such areas.

Rally Navigator is not responsible for the accuracy or safety of this route.

From TC 0		DISTANCE: 4,99 Km		DAY:	
To TC 1		AVERAGE: 0.0 kph		SECTION:	
				TIME ALLOWED: min	
DISTANCE		DIRECTION	INFORMATION	DISTANCE REGRESS	
TOTAL	PARTIAL				
0,00	0,00	<div>1</div> 	<div>TC 0</div> <div></div> <div><div>N-039°33.810 W-119°54.048 ALT: 1972 m</div></div>	4,99	
0,19	0,19	<div>2</div> 	 <div>Stay Left</div>	4,80	
3,85	3,66	<div>3</div> 	<div></div> <div><div>N-039°32.933 W-119°52.249 ALT: 1566 m</div></div>	1,14	
3,94	0,09	<div>4</div> 	<div>STOP</div> <div><div>N-039°32.920 W-119°52.188 ALT: 1567 m</div></div>	1,05	
4,01	0,07	<div>5</div> 		0,98	

From TC 0		DISTANCE: 4,99 Km	DAY:	
To TC 1			SECTION:	
		AVERAGE: 0.0 kph	TIME ALLOWED: min	
DISTANCE		DIRECTION	INFORMATION	DISTANCE REGRESS
TOTAL	PARTIAL			
4,99	0,98		 TC 1  <div> (-4,99) N-039°32.624 W-119°51.615 ALT: 1519 m </div>	0,00 
<div> <div>6</div> </div>				
PROXIMA NOTA PROCH NOTE NEXT NOTE 0,00		TURN QUICKLY !		

From TC 1		DISTANCE: 68,18 Km		DAY:	
To TC 2		RECORD: Revised Route		SECTION:	
SPECIAL STAGE		1 37,69 Km		TIME ALLOWED:	
DISTANCE		DIRECTION	INFORMATION	DISTANCE REGRESS	
TOTAL	PARTIAL				
0,00	0,00	<div>7</div>  37,69	<div>START</div> <div>START SS 1</div> <div>Special Stage 37,69 Km</div> <div> <div>N-039°32.613 W-119°51.604</div> <div>ALT: 1518 m</div> </div> <div>((()))</div>	68,18	
0,36	0,36	<div>8</div>  37,33		67,82	
2,85	2,49	<div>9</div>  34,84		65,33	
37,69	34,84	<div>10</div>  0,00	<div>FINISH</div> <div>SS 1</div> <div>Special Stage 37,69 Km</div> <div> <div>N-039°33.996 W-119°29.618</div> <div>ALT: 1305 m</div> </div> <div>((()))</div>	30,49	
37,89	0,20	<div>11</div> 	<div>STOP</div> <div>STOP</div> <div> <div>N-039°33.982 W-119°29.479</div> <div>ALT: 1301 m</div> </div> <div>((()))</div>	30,29	

From TC 1			DISTANCE:		DAY:
To TC 2			68,18 Km		SECTION:
			AVERAGE:		TIME ALLOWED:
			0.0 kph		min
DISTANCE		DIRECTION	INFORMATION		DISTANCE REGRESS
TOTAL	PARTIAL				
38,28	0,39	<div>12</div> 			29,90
39,58	1,30	<div>13</div> 			28,60
40,01	0,43	<div>14</div> 			28,17
68,18	28,17	<div>15</div> 			0,00