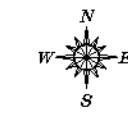
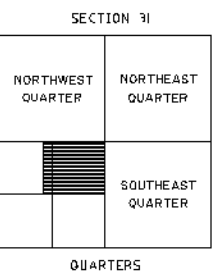
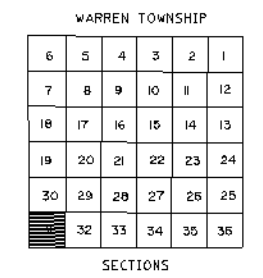
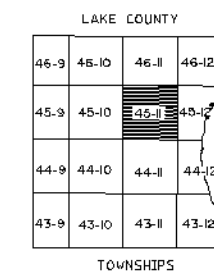


THE AREA SHOWN IS THE
NORTH 1/2 OF GOV'T LOT 1 AND PART
OF THE N 1/2 OF GOV'T LOT 2 IN
THE SW 1/4 SEC 31, T 45 N, R 11 E



07 - 31 - 300 - 000
TOWNSHIP SECTION P.I.M. BLOCK P.I.N. OVAL

TAX CODES

TAX CODE 8-64
ELEMENTARY SCHOOL DISTRICT 50
HIGH SCHOOL DISTRICT 121
JUNIOR COLLEGE DISTRICT 532
GRAYSLAKE COMMUNITY PARK DISTRICT
WARREN-NEWPORT PUBLIC LIBRARY DISTRICT
GRAYSLAKE FIRE PROTECTION DISTRICT
VILLAGE OF GRAYSLAKE
CENTRAL LAKE COUNTY JOINT ACTION
AGENCY

TAX CODE 8-66
ELEMENTARY SCHOOL DISTRICT 50
HIGH SCHOOL DISTRICT 121
JUNIOR COLLEGE DISTRICT 532
WARREN-NEWPORT PUBLIC LIBRARY DISTRICT
GRAYSLAKE FIRE PROTECTION DISTRICT
CENTRAL LAKE COUNTY JOINT ACTION
WATER AGENCY
REFUSE COLLECTION

SUBDIVISION AND CONDOMINIUM
LOCATION INDEX

LOCATION
"A"

SUBDIVISION NAME
PART OF ROBERT BARTLETT'S
ARBOR VISTA SUBDIVISION

LOCATION

CONDOMINIUM NAME

MAP REPRESENTATION

SECTION LINE	-----	SUBDIVISION	=====
QUARTER SECTION LINE	-----	LOT LINES	-----
QUARTER QUARTER LINE	-----	ROAD CENTERLINE	-----
QUARTER QUARTER QUARTER LINE	-----	ROAD RIGHT-OF-WAY	=====
PARCEL BOUNDARY	-----	PRIVATE PROPERTY ROAD (INGRESS AND EGRESS)	-----
SHORELINE	~~~~~	RAILROAD TRACK	-----
CENTERLINE OF RIVER OR STREAM	~~~~~	TAX CODE	=====



SCALE 1" = 100'
0 100 200 300 400

PREPARED BY : LAKE COUNTY MAP SERVICES
REVISED 18 NORTH COUNTY STREET
1998 WAUKEGAN, ILLINOIS
60085
(847) 360-6373