

```
In [1]: import pandas as pd
```

```
In [2]: data=pd.read_csv(r'C:\DA project\India census 2011\6. India Census 2011.csv')
```

```
In [3]: data
```

Out[3]:	District_code	State_name	District_name	Population	Male	Female	Literate	Workers	Male_Workers	Female_Workers	...	Christians	S
0	1	JAMMU AND KASHMIR	Kupwara	870354	474190	396164	439654	229064	190899	38165	...	1700	5
1	2	JAMMU AND KASHMIR	Badgam	753745	398041	355704	335649	214866	162578	52288	...	1489	5
2	3	JAMMU AND KASHMIR	Leh(Ladakh)	133487	78971	54516	93770	75079	53265	21814	...	658	1
3	4	JAMMU AND KASHMIR	Kargil	140802	77785	63017	86236	51873	39839	12034	...	604	1
4	5	JAMMU AND KASHMIR	Punch	476835	251899	224936	261724	161393	117677	43716	...	958	1
...	...	...	...	...	...	...	...	...	...	...	...	...	...
635	636	PONDICHERRY	Mahe	41816	19143	22673	36470	11802	9093	2709	...	958	1
636	637	PONDICHERRY	Karaikal	200222	97809	102413	154916	68301	53139	15162	...	18391	1
637	638	ANDAMAN AND NICOBAR ISLANDS	Nicobars	36842	20727	16115	25332	17125	12714	4411	...	26077	1
638	639	ANDAMAN AND NICOBAR ISLANDS	North AND Middle Andaman	105597	54861	50736	78683	38579	30612	7967	...	21870	1
639	640	ANDAMAN AND NICOBAR ISLANDS	South Andaman	238142	127283	110859	190266	96831	77563	19268	...	33037	1

640 rows × 25 columns



# Hide the indexes of the dataframe.

```
In [4]: data.head(2)
```

Out[4]:	District_code	State_name	District_name	Population	Male	Female	Literate	Workers	Male_Workers	Female_Workers	...	Christians	Sikhs
0	1	JAMMU AND KASHMIR	Kupwara	870354	474190	396164	439654	229064	190899	38165	...	1700	5600
1	2	JAMMU AND KASHMIR	Badgam	753745	398041	355704	335649	214866	162578	52288	...	1489	5559

2 rows × 25 columns



```
In [5]: data.style.hide_index()
```

Out[5]:	District_code	State_name	District_name	Population	Male	Female	Literate	Workers	Male_Workers	Female_Workers	Cultivator_Wor
	1	JAMMU AND KASHMIR	Kupwara	870354	474190	396164	439654	229064	190899	38165	34
	2	JAMMU AND KASHMIR	Badgam	753745	398041	355704	335649	214866	162578	52288	59
	3	JAMMU AND KASHMIR	Leh(Ladakh)	133487	78971	54516	93770	75079	53265	21814	20
	4	JAMMU AND KASHMIR	Kargil	140802	77785	63017	86236	51873	39839	12034	8
	5	JAMMU AND KASHMIR	Punch	476835	251899	224936	261724	161393	117677	43716	54
	6	JAMMU AND KASHMIR	Rajouri	642415	345351	297064	364109	290912	184752	106160	136
	7	JAMMU AND KASHMIR	Kathua	616435	326109	290326	389204	200431	161548	38883	69
	8	JAMMU AND KASHMIR	Baramula	1008039	534733	473306	545149	304200	249581	54619	57

District_code	State_name	District_name	Population	Male	Female	Literate	Workers	Male_Workers	Female_Workers	Cultivator_Wor
9	JAMMU AND KASHMIR	Bandipore	392232	207680	184552	185979	149317	101380	47937	28
10	JAMMU AND KASHMIR	Srinagar	1236829	651124	585705	748584	407188	333151	74037	12
11	JAMMU AND KASHMIR	Ganderbal	297446	158720	138726	143276	100890	73305	27585	15
12	JAMMU AND KASHMIR	Pulwama	560440	293064	267376	293958	188420	138428	49992	49
13	JAMMU AND KASHMIR	Shupiyan	266215	136480	129735	136500	87721	63931	23790	47
14	JAMMU AND KASHMIR	Anantnag	1078692	559767	518925	545532	389684	244032	145652	140
15	JAMMU AND KASHMIR	Kulgam	424483	217620	206863	209085	159990	102317	57673	69
16	JAMMU AND KASHMIR	Doda	409936	213641	196295	219083	151912	101144	50768	69
17	JAMMU AND KASHMIR	Ramban	283713	149132	134581	124065	87212	68476	18736	47
18	JAMMU AND KASHMIR	Kishtwar	230696	120165	110531	107506	82974	56779	26195	39
19	JAMMU AND KASHMIR	Udhampur	554985	296784	258201	322354	243672	163845	79827	115
20	JAMMU AND KASHMIR	Reasi	314667	166461	148206	150542	144767	88755	56012	96
21	JAMMU AND KASHMIR	Jammu	1529958	813821	716137	1137135	508622	417456	91166	68
22	JAMMU AND KASHMIR	Samba	318898	169124	149774	228139	92526	81952	10574	16
23	HIMACHAL PRADESH	Chamba	519080	261320	257760	323842	294035	158791	135244	196
24	HIMACHAL PRADESH	Kangra	1510075	750591	759484	1152640	675170	403756	271414	305

District_code	State_name	District_name	Population	Male	Female	Literate	Workers	Male_Workers	Female_Workers	Cultivator_Wor
25	HIMACHAL PRADESH	Lahul AND Spiti	31564	16588	14976	21845	19295	10763	8532	1
26	HIMACHAL PRADESH	Kullu	437903	225452	212451	307672	269084	148829	120255	19
27	HIMACHAL PRADESH	Mandi	999777	498065	501712	723747	572671	297464	275207	38
28	HIMACHAL PRADESH	Hamirpur	454768	217070	237698	358091	241931	118724	123207	14
29	HIMACHAL PRADESH	Una	521173	263692	257481	399715	215346	141612	73734	8
30	HIMACHAL PRADESH	Bilaspur	381956	192764	189192	287620	205871	111543	94328	12
31	HIMACHAL PRADESH	Solan	580320	308754	271566	428578	298737	190001	108736	14
32	HIMACHAL PRADESH	Sirmaur	529855	276289	253566	362645	280083	169399	110684	18
33	HIMACHAL PRADESH	Shimla	814010	425039	388971	612642	430926	258628	172298	24
34	HIMACHAL PRADESH	Kinnaur	84121	46249	37872	60699	56273	33863	22410	3
35	PUNJAB	Gurdaspur	2298323	1212617	1085706	1634719	757138	637652	119486	14
36	PUNJAB	Kapurthala	815168	426311	388857	576567	284165	235562	48603	5
37	PUNJAB	Jalandhar	2193590	1145211	1048379	1622537	774472	639484	134988	8
38	PUNJAB	Hoshiarpur	1586625	809057	777568	1199699	499822	412506	87316	8
39	PUNJAB	Shahid Bhagat Singh Nagar	612310	313291	299019	438459	204329	170252	34077	4
40	PUNJAB	Fatehgarh Sahib	600163	320795	279368	426033	214783	182777	32006	4
41	PUNJAB	Ludhiana	3498739	1867816	1630923	2560225	1284822	1053600	231222	14
42	PUNJAB	Moga	995746	525920	469826	627889	359172	292379	66793	9
43	PUNJAB	Firozpur	2029074	1071637	957437	1227511	756695	596406	160289	19

District_code	State_name	District_name	Population	Male	Female	Literate	Workers	Male_Workers	Female_Workers	Cultivator_Wor
44	PUNJAB	Muktsar	901896	475622	426274	524848	335326	272699	62627	86
45	PUNJAB	Faridkot	617508	326671	290837	381285	221555	185049	36506	55
46	PUNJAB	Bathinda	1388525	743197	645328	844868	549986	432988	116998	145
47	PUNJAB	Mansa	769751	408732	361019	423560	328512	230739	97773	109
48	PUNJAB	Patiala	1895686	1002522	893164	1266791	660267	549661	110606	115
49	PUNJAB	Amritsar	2490656	1318408	1172248	1684770	917856	735195	182661	125
50	PUNJAB	Tarn Taran	1119627	589369	530258	666162	380702	313639	67063	119
51	PUNJAB	Rupnagar	684627	357485	327142	502731	233676	186910	46766	49
52	PUNJAB	Sahibzada Ajit Singh Nagar	994628	529253	465375	736575	355995	283367	72628	40
53	PUNJAB	Sangrur	1655169	878029	777140	1002077	568758	485129	83629	155
54	PUNJAB	Barnala	595527	317522	278005	359831	209331	178163	31168	60
55	CHANDIGARH	Chandigarh	1055450	580663	474787	805438	404136	328159	75977	7
56	UTTARAKHAND	Uttarkashi	330086	168597	161489	215126	157276	84265	73011	117
57	UTTARAKHAND	Chamoli	391605	193991	197614	280556	180940	93832	87108	12
58	UTTARAKHAND	Rudraprayag	242285	114589	127696	170933	113032	52339	60693	85
59	UTTARAKHAND	Tehri Garhwal	618931	297986	320945	407994	280442	140821	139621	185
60	UTTARAKHAND	Dehradun	1696694	892199	804495	1259506	582768	458834	123934	75
61	UTTARAKHAND	Garhwal	687271	326829	360442	494889	274152	147373	126779	150
62	UTTARAKHAND	Pithoragarh	483439	239306	244133	345550	216490	113539	102951	135
63	UTTARAKHAND	Bageshwar	259898	124326	135572	179483	123638	58708	64930	89
64	UTTARAKHAND	Almora	622506	291081	331425	436497	298211	142460	155751	205
65	UTTARAKHAND	Champawat	259648	131125	128523	177726	99566	60427	39139	59
66	UTTARAKHAND	Nainital	954605	493666	460939	696500	376181	256935	119246	135
67	UTTARAKHAND	Udham Singh Nagar	1648902	858783	790119	1037839	591458	444578	146880	125

District_code	State_name	District_name	Population	Male	Female	Literate	Workers	Male_Workers	Female_Workers	Cultivator_Wor
68	UTTARAKHAND	Hardwar	1890422	1005295	885127	1178354	578121	497810	80311	90
69	HARYANA	Panchkula	561293	299679	261614	405318	211479	164865	46614	20
70	HARYANA	Ambala	1128350	598703	529647	818025	372139	320120	52019	50
71	HARYANA	Yamunanagar	1214205	646718	567487	832457	389233	342343	46890	60
72	HARYANA	Kurukshetra	964655	510976	453679	646893	336780	268556	68224	60
73	HARYANA	Kaithal	1074304	571003	503301	646529	373899	292696	81203	120
74	HARYANA	Karnal	1505324	797712	707612	978013	516062	411646	104416	110
75	HARYANA	Panipat	1205437	646857	558580	786599	412318	328667	83651	70
76	HARYANA	Sonipat	1450001	781299	668702	998316	523179	391085	132094	140
77	HARYANA	Jind	1334152	713006	621146	832758	523422	368277	155145	230
78	HARYANA	Fatehabad	942011	495360	446651	557578	369083	263498	105585	130
79	HARYANA	Sirsa	1295189	682582	612607	782897	502003	369462	132541	160
80	HARYANA	Hisar	1743931	931562	812369	1114311	691621	488321	203300	260
81	HARYANA	Bhiwani	1634445	866672	767773	1069871	623006	430678	192328	280
82	HARYANA	Rohtak	1061204	568479	492725	747582	345967	272646	73321	90
83	HARYANA	Jhajjar	958405	514667	443738	676091	326534	250020	76514	110
84	HARYANA	Mahendragarh	922088	486665	435423	630255	338584	232935	105649	140
85	HARYANA	Rewari	900332	474335	425997	636947	337727	235326	102401	100
86	HARYANA	Gurgaon	1514432	816690	697742	1111116	544716	432456	112260	50
87	HARYANA	Mewat	1089263	571162	518101	454897	289964	224642	65322	100
88	HARYANA	Faridabad	1809733	966110	843623	1272739	579229	476933	102296	20
89	HARYANA	Palwal	1042708	554497	488211	599796	309563	241464	68099	90
90	NCT OF DELHI	North West	3656539	1960922	1695617	2707855	1188545	1022419	166126	10
91	NCT OF DELHI	North	887978	475002	412976	681517	296446	257575	38871	20
92	NCT OF DELHI	North East	2241624	1188425	1053199	1611588	661386	594353	67033	20

District_code	State_name	District_name	Population	Male	Female	Literate	Workers	Male_Workers	Female_Workers	Cultivator_Wor
93	NCT OF DELHI	East	1709346	907500	801846	1352998	579692	486951	92741	
94	NCT OF DELHI	New Delhi	142004	77942	64062	114179	59541	46940	12601	
95	NCT OF DELHI	Central	582320	307821	274499	442360	207374	177621	29753	
96	NCT OF DELHI	West	2543243	1356240	1187003	1961179	874320	732598	141722	
97	NCT OF DELHI	South West	2292958	1246046	1046912	1787689	795352	667977	127375	
98	NCT OF DELHI	South	2731929	1467428	1264501	2078402	924393	775592	148801	
99	RAJASTHAN	Ganganagar	1969168	1043340	925828	1193343	912672	596320	316352	268
100	RAJASTHAN	Hanumangarh	1774692	931184	843508	1034136	835260	512802	322458	370
101	RAJASTHAN	Bikaner	2363937	1240801	1123136	1278801	986208	640572	345636	499
102	RAJASTHAN	Churu	2039547	1051446	988101	1149269	902829	541404	361425	572
103	RAJASTHAN	Jhunjhunun	2137045	1095896	1041149	1370360	894649	541392	353257	527
104	RAJASTHAN	Alwar	3674179	1939026	1735153	2182476	1708542	994171	714371	898
105	RAJASTHAN	Bharatpur	2548462	1355726	1192736	1480869	1071154	647198	423956	500
106	RAJASTHAN	Dhaulpur	1206516	653647	552869	683098	523212	339110	184102	229
107	RAJASTHAN	Karauli	1458248	783639	674609	805849	628726	371058	257668	339
108	RAJASTHAN	Sawai Madhopur	1335551	704031	631520	741748	578068	343802	234266	315
109	RAJASTHAN	Dausa	1634409	857787	776622	938051	684495	398151	286344	390
110	RAJASTHAN	Jaipur	6626178	3468507	3157671	4300965	2464893	1714947	749946	744
111	RAJASTHAN	Sikar	2677333	1374990	1302343	1652117	1006504	657854	348650	500
112	RAJASTHAN	Nagaur	3307743	1696325	1611418	1758624	1425882	857031	568851	734
113	RAJASTHAN	Jodhpur	3687165	1923928	1763237	2031532	1489741	965103	524638	592
114	RAJASTHAN	Jaisalmer	669919	361708	308211	308653	288903	182565	106338	132
115	RAJASTHAN	Barmer	2603751	1369022	1234729	1188322	1202482	696240	506242	754
116	RAJASTHAN	Jalor	1828730	936634	892096	829582	896644	494906	401738	492
117	RAJASTHAN	Sirohi	1036346	534231	502115	476806	419829	272196	147633	124

District_code	State_name	District_name	Population	Male	Female	Literate	Workers	Male_Workers	Female_Workers	Cultivator_Wor
118	RAJASTHAN	Pali	2037573	1025422	1012151	1085693	842327	523077	319250	245
119	RAJASTHAN	Ajmer	2583052	1324085	1258967	1526673	1053722	686149	367573	298
120	RAJASTHAN	Tonk	1421326	728136	693190	749659	649161	371848	277313	320
121	RAJASTHAN	Bundi	1110906	577160	533746	585044	526091	314806	211285	250
122	RAJASTHAN	Bhilwara	2408523	1220736	1187787	1256126	1148165	674589	473576	558
123	RAJASTHAN	Rajsamand	1156597	581339	575258	619139	550831	319534	231297	207
124	RAJASTHAN	Dungarpur	1388552	696532	692020	681591	641515	346624	294891	227
125	RAJASTHAN	Banswara	1797485	907754	889731	829343	916574	482236	434338	540
126	RAJASTHAN	Chittaurgarh	1544338	783171	761167	821825	802755	456632	346123	455
127	RAJASTHAN	Kota	1951014	1021161	929853	1298345	748811	534650	214161	140
128	RAJASTHAN	Baran	1222755	633945	588810	693307	552583	329754	222829	210
129	RAJASTHAN	Jhalawar	1411129	725143	685986	739792	685950	402825	283125	328
130	RAJASTHAN	Udaipur	3068420	1566801	1501619	1582629	1365783	835839	529944	538
131	RAJASTHAN	Pratapgarh	867848	437744	430104	401515	481294	251691	229603	300
132	UTTAR PRADESH	Saharanpur	3466382	1834106	1632276	2077108	1037344	911136	126208	227
133	UTTAR PRADESH	Muzaffarnagar	4143512	2193434	1950078	2417339	1291644	1081569	210075	330
134	UTTAR PRADESH	Bijnor	3682713	1921215	1761498	2135393	1088036	921497	166539	235
135	UTTAR PRADESH	Moradabad	4772006	2503186	2268820	2263848	1417811	1193439	224372	368
136	UTTAR PRADESH	Rampur	2335819	1223889	1111930	1043666	737261	609693	127568	214
137	UTTAR PRADESH	Jyotiba Phule Nagar	1840221	963449	876772	983110	599089	459037	140052	217
138	UTTAR PRADESH	Meerut	3443689	1825743	1617946	2141488	1090539	898810	191729	190



District_code	State_name	District_name	Population	Male	Female	Literate	Workers	Male_Workers	Female_Workers	Cultivator_Wor
139	UTTAR PRADESH	Baghpat	1303048	700070	602978	797970	416695	342604	74091	124
140	UTTAR PRADESH	Ghaziabad	4681645	2488834	2192811	3123264	1520538	1231615	288923	158
141	UTTAR PRADESH	Gautam Buddha Nagar	1648115	890214	757901	1122947	569109	443384	125725	74
142	UTTAR PRADESH	Bulandshahr	3499171	1845260	1653911	2031656	1173260	897815	275445	335
143	UTTAR PRADESH	Aligarh	3673889	1951996	1721893	2092567	1174361	929337	245024	285
144	UTTAR PRADESH	Mahamaya Nagar	1564708	836127	728581	942572	484115	398126	85989	124
145	UTTAR PRADESH	Mathura	2547184	1367125	1180059	1507746	840939	635142	205797	235
146	UTTAR PRADESH	Agra	4418797	2364953	2053844	2680510	1389844	1119701	270143	285
147	UTTAR PRADESH	Firozabad	2498156	1332046	1166110	1521806	761521	621840	139681	184
148	UTTAR PRADESH	Mainpuri	1868529	993377	875152	1203885	560840	466067	94773	270
149	UTTAR PRADESH	Budaun	3681896	1967759	1714137	1547477	1107343	939616	167727	575
150	UTTAR PRADESH	Bareilly	4448359	2357665	2090694	2191759	1401971	1153006	248965	365
151	UTTAR PRADESH	Pilibhit	2031007	1072002	959005	1061095	618605	534939	83666	210
152	UTTAR PRADESH	Shahjahanpur	3006538	1606403	1400135	1490930	892214	783313	108901	344
153	UTTAR PRADESH	Kheri	4021243	2123187	1898056	2034044	1264718	1058483	206235	525
154	UTTAR PRADESH	Sitapur	4483992	2375264	2108728	2283733	1422602	1171252	251350	575

District_code	State_name	District_name	Population	Male	Female	Literate	Workers	Male_Workers	Female_Workers	Cultivator_Wor
155	UTTAR PRADESH	Hardoi	4092845	2191442	1901403	2221601	1318946	1091952	226994	596
156	UTTAR PRADESH	Unnao	3108367	1630087	1478280	1773584	1124744	851014	273730	450
157	UTTAR PRADESH	Lucknow	4589838	2394476	2195362	3127260	1542806	1226399	316407	179
158	UTTAR PRADESH	Rae Bareli	3405559	1752542	1653017	1965843	1204710	867393	337317	310
159	UTTAR PRADESH	Farrukhabad	1885204	1006240	878964	1092677	592267	494545	97722	249
160	UTTAR PRADESH	Kannauj	1656616	881776	774840	1017087	524676	430934	93742	239
161	UTTAR PRADESH	Etawah	1581810	845856	735954	1062003	506072	413713	92359	170
162	UTTAR PRADESH	Auraiya	1379545	740040	639505	930836	442023	364543	77480	160
163	UTTAR PRADESH	Kanpur Dehat	1796184	963255	832929	1170243	628864	493991	134873	224
164	UTTAR PRADESH	Kanpur Nagar	4581268	2459806	2121462	3243022	1572232	1299871	272361	190
165	UTTAR PRADESH	Jalaun	1689974	906092	783882	1075196	620764	470969	149795	190
166	UTTAR PRADESH	Jhansi	1998603	1057436	941167	1304513	814914	565357	249557	228
167	UTTAR PRADESH	Lalitpur	1221592	641011	580581	641191	503351	326783	176568	260
168	UTTAR PRADESH	Hamirpur	1104285	593537	510748	653299	443655	308527	135128	130
169	UTTAR PRADESH	Mahoba	875958	466358	409600	488106	349676	237153	112523	114
170	UTTAR PRADESH	Banda	1799410	965876	833534	1002937	701689	485314	216375	250

District_code	State_name	District_name	Population	Male	Female	Literate	Workers	Male_Workers	Female_Workers	Cultivator_Wor
171	UTTAR PRADESH	Chitrakoot	991730	527721	464009	531072	394197	254977	139220	160
172	UTTAR PRADESH	Fatehpur	2632733	1384722	1248011	1512166	1063929	713736	350193	328
173	UTTAR PRADESH	Pratapgarh	3209141	1606085	1603056	1931559	1066601	704569	362032	309
174	UTTAR PRADESH	Kaushambi	1599596	838485	761111	813424	639086	402644	236442	14
175	UTTAR PRADESH	Allahabad	5954391	3131807	2822584	3665727	2111907	1426110	685797	474
176	UTTAR PRADESH	Bara Banki	3260699	1707073	1553626	1692458	1192850	871241	321609	458
177	UTTAR PRADESH	Faizabad	2470996	1259628	1211368	1450901	831209	597888	233321	260
178	UTTAR PRADESH	Ambedkar Nagar	2397888	1212410	1185478	1486939	787398	547406	239992	215
179	UTTAR PRADESH	Sultanpur	3797117	1914586	1882531	2239902	1242632	869838	372794	338
180	UTTAR PRADESH	Bahraich	3487731	1843884	1643847	1398368	1152160	895576	256584	430
181	UTTAR PRADESH	Shrawasti	1117361	593897	523464	423313	403755	293981	109774	165
182	UTTAR PRADESH	Balrampur	2148665	1114721	1033944	868357	760253	534332	225921	270
183	UTTAR PRADESH	Gonda	3433919	1787146	1646773	1679994	1170552	855848	314704	440
184	UTTAR PRADESH	Siddharthnagar	2559297	1295095	1264202	1228926	878898	583633	295265	298
185	UTTAR PRADESH	Basti	2464464	1255272	1209192	1393783	783688	558642	225046	290
186	UTTAR PRADESH	Sant Kabir Nagar	1715183	869656	845527	954949	539469	383482	155987	149

District_code	State_name	District_name	Population	Male	Female	Literate	Workers	Male_Workers	Female_Workers	Cultivator_Wor
187	UTTAR PRADESH	Mahrajganj	2684703	1381754	1302949	1419144	994253	659465	334788	229
188	UTTAR PRADESH	Gorakhpur	4440895	2277777	2163118	2700328	1351629	1016876	334753	259
189	UTTAR PRADESH	Kushinagar	3564544	1818055	1746489	1954820	1116973	804857	312116	269
190	UTTAR PRADESH	Deoria	3100946	1537436	1563510	1875239	876246	639073	237173	239
191	UTTAR PRADESH	Azamgarh	4613913	2285004	2328909	2771917	1372032	941890	430142	429
192	UTTAR PRADESH	Mau	2205968	1114709	1091259	1363044	696747	475413	221334	149
193	UTTAR PRADESH	Ballia	3239774	1672902	1566872	1963590	1019483	723060	296423	209
194	UTTAR PRADESH	Jaunpur	4494204	2220465	2273739	2731677	1437375	934157	503218	549
195	UTTAR PRADESH	Ghazipur	3620268	1855075	1765193	2197549	1204602	808700	395902	369
196	UTTAR PRADESH	Chandauli	1952756	1017905	934851	1174606	652543	462971	189572	129
197	UTTAR PRADESH	Varanasi	3676841	1921857	1754984	2403903	1220708	921234	299474	199
198	UTTAR PRADESH	Sant Ravidas Nagar (Bhadohi)	1578213	807099	771114	910146	470608	343155	127453	99
199	UTTAR PRADESH	Mirzapur	2496970	1312302	1184668	1428683	881996	613061	268935	179
200	UTTAR PRADESH	Sonbhadra	1862559	971344	891215	985708	730399	463611	266788	149
201	UTTAR PRADESH	Etah	1774480	947339	827141	1055202	545984	440244	105740	249
202	UTTAR PRADESH	Kanshiram Nagar	1436719	764165	672554	724850	472765	375213	97552	229

District_code	State_name	District_name	Population	Male	Female	Literate	Workers	Male_Workers	Female_Workers	Cultivator_Wor
203	BIHAR	Pashchim Champaran	3935042	2061110	1873932	1759481	1478947	999282	479665	211
204	BIHAR	Purba Champaran	5099371	2681209	2418162	2276957	1737539	1260774	476765	349
205	BIHAR	Sheohar	656246	346673	309573	283698	216372	166693	49679	38
206	BIHAR	Sitamarhi	3423574	1803252	1620322	1436794	1114583	865929	248654	216
207	BIHAR	Madhubani	4487379	2329313	2158066	2155338	1636938	1105947	530991	396
208	BIHAR	Supaul	2229076	1155283	1073793	1033283	877682	551718	325964	207
209	BIHAR	Araria	2811569	1463333	1348236	1195768	1069893	708391	361502	222
210	BIHAR	Kishanganj	1690400	866970	823430	745056	529064	421192	107872	107
211	BIHAR	Purnia	3264619	1699370	1565249	1332326	1143318	803275	340043	197
212	BIHAR	Katihar	3071029	1600430	1470599	1280190	1013566	760522	253044	168
213	BIHAR	Madhepura	2001762	1047559	954203	834577	777546	496046	281500	190
214	BIHAR	Saharsa	1900661	997174	903487	804996	649898	456724	193174	164
215	BIHAR	Darbhanga	3937385	2059949	1877436	1816634	1223640	947927	275713	236
216	BIHAR	Muzaffarpur	4801062	2527497	2273565	2509232	1547586	1195308	352278	275
217	BIHAR	Gopalganj	2562012	1267666	1294346	1382998	728201	539586	188615	208
218	BIHAR	Siwan	3330464	1675090	1655374	1930175	932416	730396	202020	264
219	BIHAR	Saran	3951862	2022821	1929041	2157454	1040231	857660	182571	232
220	BIHAR	Vaishali	3495021	1844535	1650486	1926740	1060344	858648	201696	259
221	BIHAR	Samastipur	4261566	2230003	2031563	2142880	1343400	1037576	305824	299
222	BIHAR	Begusarai	2970541	1567660	1402881	1548673	938182	715345	222837	146
223	BIHAR	Khagaria	1666886	883786	783100	768028	560805	398216	162589	104
224	BIHAR	Bhagalpur	3037766	1615663	1422103	1573066	983528	740056	243472	139
225	BIHAR	Banka	2034763	1067140	967623	965321	771080	517817	253263	172
226	BIHAR	Munger	1367765	729041	638724	801817	426658	327453	99205	49

District_code	State_name	District_name	Population	Male	Female	Literate	Workers	Male_Workers	Female_Workers	Cultivator_Wor
227	BIHAR	Lakhisarai	1000912	526345	474567	507270	326576	240494	86082	78
228	BIHAR	Sheikhpura	636342	329743	306599	328676	224655	151569	73086	50
229	BIHAR	Nalanda	2877653	1497060	1380593	1519933	1045420	703405	342015	22
230	BIHAR	Patna	5838465	3078512	2759953	3459679	1881886	1436411	445475	27
231	BIHAR	Bhojpur	2728407	1430380	1298027	1599151	822493	640283	182210	190
232	BIHAR	Buxar	1706352	887977	818375	989807	538322	402180	136142	130
233	BIHAR	Kaimur (Bhabua)	1626384	847006	779378	920276	511163	375959	135204	120
234	BIHAR	Rohtas	2959918	1543546	1416372	1799832	924879	707939	216940	210
235	BIHAR	Aurangabad	2540073	1318684	1221389	1466002	837770	599157	238613	170
236	BIHAR	Gaya	4391418	2266566	2124852	2297613	1664062	1076170	587892	370
237	BIHAR	Nawada	2219146	1144668	1074478	1091012	817041	539439	277602	210
238	BIHAR	Jamui	1760405	916064	844341	858588	727571	452288	275283	150
239	BIHAR	Jehanabad	1125313	585582	539731	618881	365378	266423	98955	80
240	BIHAR	Arwal	700843	363497	337346	386351	236354	167991	68363	40
241	SIKKIM	North District	43709	24730	18979	30450	23359	15935	7424	7
242	SIKKIM	West District	136435	70238	66197	93432	70348	40772	29576	40
243	SIKKIM	South District	146850	76670	70180	106741	74753	45300	29453	30
244	SIKKIM	East District	283583	151432	132151	214329	139678	92351	47327	30
245	ARUNACHAL PRADESH	Tawang	49977	29151	20826	26073	28561	19554	9007	7
246	ARUNACHAL PRADESH	West Kameng	83947	46155	37792	48492	42493	28313	14180	14
247	ARUNACHAL PRADESH	East Kameng	78690	38775	39915	38449	31710	16424	15286	20
248	ARUNACHAL PRADESH	Papum Pare	176573	89182	87391	121048	65772	41263	24509	14

District_code	State_name	District_name	Population	Male	Female	Literate	Workers	Male_Workers	Female_Workers	Cultivator_Wor
249	ARUNACHAL PRADESH	Upper Subansiri	83448	41758	41690	45278	33370	17898	15472	2
250	ARUNACHAL PRADESH	West Siang	112274	58168	54106	64746	49177	29156	20021	28
251	ARUNACHAL PRADESH	East Siang	99214	50116	49098	62576	40222	23591	16631	20
252	ARUNACHAL PRADESH	Upper Siang	35320	18699	16621	18195	17644	9968	7676	9
253	ARUNACHAL PRADESH	Changlang	148226	76948	71278	73174	62966	39329	23637	39
254	ARUNACHAL PRADESH	Tirap	111975	57604	54371	47974	50169	27545	22624	39
255	ARUNACHAL PRADESH	Lower Subansiri	83030	41843	41187	54057	30202	17339	12863	15
256	ARUNACHAL PRADESH	Kurung Kumey	92076	45318	46758	36606	38044	18429	19615	27
257	ARUNACHAL PRADESH	Dibang Valley	8004	4414	3590	4436	3555	2228	1327	5
258	ARUNACHAL PRADESH	Lower Dibang Valley	54080	28053	26027	31849	22326	14102	8224	9
259	ARUNACHAL PRADESH	Lohit	145726	76221	69505	83062	60945	38910	22035	29
260	ARUNACHAL PRADESH	Anjaw	21167	11507	9660	9990	10501	6224	4277	6
261	NAGALAND	Mon	250260	131753	118507	119626	147654	79425	68229	115
262	NAGALAND	Mokokchung	194622	101092	93530	159494	100067	57084	42983	48
263	NAGALAND	Zunheboto	140757	71217	69540	102881	79466	41178	38288	44
264	NAGALAND	Wokha	166343	84505	81838	128208	78412	42096	36316	47
265	NAGALAND	Dimapur	378811	197394	181417	278037	151350	99645	51705	24
266	NAGALAND	Phek	163418	83743	79675	105893	80277	41556	38721	58

District_code	State_name	District_name	Population	Male	Female	Literate	Workers	Male_Workers	Female_Workers	Cultivator_Wor
267	NAGALAND	Tuensang	196596	101933	94663	117511	98154	52931	45223	79
268	NAGALAND	Longleng	50484	26502	23982	29859	30568	16273	14295	22
269	NAGALAND	Kiphire	74004	37830	36174	41232	31959	16780	15179	21
270	NAGALAND	Kohima	267988	138966	129022	197489	114825	68140	46685	44
271	NAGALAND	Peren	95219	49714	45505	62204	61390	32249	29141	39
272	MANIPUR	Senapati	479148	247323	231825	264477	233622	124143	109479	179
273	MANIPUR	Tamenglong	140651	72371	68280	85006	70675	37237	33438	48
274	MANIPUR	Churachandpur	274143	138820	135323	195935	122655	70594	52061	64
275	MANIPUR	Bishnupur	237399	118782	118617	156333	109937	62807	47130	34
276	MANIPUR	Thoubal	422168	210845	211323	269304	195319	109377	85942	71
277	MANIPUR	Imphal West	517992	255054	262938	392626	213387	128540	84847	31
278	MANIPUR	Imphal East	456113	226094	230019	324664	194848	117562	77286	36
279	MANIPUR	Ukhrul	183998	94718	89280	129829	87929	46533	41396	56
280	MANIPUR	Chandel	144182	74579	69603	90302	76238	42615	33623	45
281	MIZORAM	Mamit	86364	44828	41536	60191	39339	24016	15323	28
282	MIZORAM	Kolasib	83955	42918	41037	65895	36672	22733	13939	11
283	MIZORAM	Aizawl	400309	199270	201039	340595	174636	104643	69993	39
284	MIZORAM	Champhai	125745	63388	62357	100802	60342	34129	26213	38
285	MIZORAM	Serchhip	64937	32851	32086	54476	32397	18261	14136	21
286	MIZORAM	Lunglei	161428	82891	78537	121122	78292	46230	32062	49
287	MIZORAM	Lawngtlai	117894	60599	57295	62861	45566	28517	17049	29
288	MIZORAM	Saiha	56574	28594	27980	42233	19461	12211	7250	8
289	TRIPURA	West Tripura	1725739	879428	846311	1361354	698178	500406	197772	119
290	TRIPURA	South Tripura	876001	447544	428457	646810	366845	253229	113616	89
291	TRIPURA	Dhalai	378230	194544	183686	276217	155831	105657	50174	49



District_code	State_name	District_name	Population	Male	Female	Literate	Workers	Male_Workers	Female_Workers	Cultivator_Wor
292	TRIPURA	North Tripura	693947	352860	341087	520402	248667	186034	62633	49
293	MEGHALAYA	West Garo Hills	643291	324159	319132	358702	255693	151914	103779	120
294	MEGHALAYA	East Garo Hills	317917	161223	156694	192147	126073	72262	53811	70
295	MEGHALAYA	South Garo Hills	142334	73170	69164	82062	53069	32826	20243	28
296	MEGHALAYA	West Khasi Hills	383461	193715	189746	230678	163345	89694	73651	84
297	MEGHALAYA	Ribhoi	258840	132531	126309	155859	106473	63871	42602	59
298	MEGHALAYA	East Khasi Hills	825922	410749	415173	578030	326786	204303	122483	70
299	MEGHALAYA	Jaintia Hills	395124	196285	198839	187527	154180	88839	65341	50
300	ASSAM	Kokrajhar	887142	452905	434237	489305	341131	236322	104809	150
301	ASSAM	Dhubri	1949258	997848	951410	922341	669819	524898	144921	209
302	ASSAM	Goalpara	1008183	513292	494891	563577	362573	267118	95455	120
303	ASSAM	Barpeta	1693622	867004	826618	897058	561824	445297	116527	209
304	ASSAM	Morigaon	957423	486651	470772	539902	351148	257984	93164	150
305	ASSAM	Nagaon	2823768	1439112	1384656	1710716	979998	766728	213270	340
306	ASSAM	Sonitpur	1924110	983904	940206	1108572	770606	537195	233411	249
307	ASSAM	Lakhimpur	1042137	529674	512463	683486	429995	282250	147745	239
308	ASSAM	Dhemaji	686133	351249	334884	423028	316800	186577	130223	230
309	ASSAM	Tinsukia	1327929	680231	647698	798322	557196	366623	190573	149
310	ASSAM	Dibrugarh	1326335	676434	649901	884531	560557	368013	192544	139
311	ASSAM	Sivasagar	1151050	589216	561834	813505	485717	325071	160646	138
312	ASSAM	Jorhat	1092256	556805	535451	794929	498618	320746	177872	149
313	ASSAM	Golaghat	1066888	543161	523727	721764	479928	309104	170824	190
314	ASSAM	Karbi Anglong	956313	490167	466146	557214	383441	246193	137248	220
315	ASSAM	Dima Hasao	214102	110802	103300	140873	85028	56323	28705	44
316	ASSAM	Cachar	1736617	886284	850333	1174128	608062	469752	138310	120

District_code	State_name	District_name	Population	Male	Female	Literate	Workers	Male_Workers	Female_Workers	Cultivator_Wor
317	ASSAM	Karimganj	1228686	625864	602822	795297	399171	319798	79373	94
318	ASSAM	Hailakandi	659296	337890	321406	407366	214240	170792	43448	64
319	ASSAM	Bongaigaon	738804	375818	362986	434078	255806	197542	58264	85
320	ASSAM	Chirang	482162	244860	237302	259902	193894	128762	65132	80
321	ASSAM	Kamrup	1517542	778461	739081	995319	628954	428492	200462	184
322	ASSAM	Kamrup Metropolitan	1253938	647585	606353	1001191	490932	375613	115319	244
323	ASSAM	Nalbari	771639	396006	375633	531771	267623	210202	57421	58
324	ASSAM	Baksa	950075	481330	468745	572837	406756	266611	140145	149
325	ASSAM	Darrang	928500	475273	453227	487039	324843	246864	77979	129
326	ASSAM	Udalguri	831668	421617	410051	469926	345030	230690	114340	124
327	WEST BENGAL	Darjiling	1846823	937259	909564	1315585	683726	479586	204140	704
328	WEST BENGAL	Jalpaiguri	3872846	1983064	1889782	2498780	1512910	1091361	421549	214
329	WEST BENGAL	Koch Bihar	2819086	1451542	1367544	1850504	1127977	845308	282669	364
330	WEST BENGAL	Uttar Dinajpur	3007134	1551066	1456068	1489667	1075626	799627	275999	255
331	WEST BENGAL	Dakshin Dinajpur	1676276	857199	819077	1083685	702987	499560	203427	190
332	WEST BENGAL	Maldah	3988845	2051541	1937304	2086432	1537847	1086461	451386	254
333	WEST BENGAL	Murshidabad	7103807	3627564	3476243	4055834	2589907	1985667	604240	384
334	WEST BENGAL	Birbhum	3502404	1790920	1711484	2158447	1331603	1029770	301833	225
335	WEST BENGAL	Barddhaman	7717563	3966889	3750674	5247208	2911251	2293083	618168	344
336	WEST BENGAL	Nadia	5167600	2653768	2513832	3480555	1842607	1554090	288517	308
337	WEST BENGAL	North Twenty Four Parganas	10009781	5119389	4890392	7608693	3571624	2945189	626435	284
338	WEST BENGAL	Hugli	5519145	2814653	2704492	4078388	2152870	1713608	439262	254
339	WEST BENGAL	Bankura	3596674	1838095	1758579	2232992	1466220	1050822	415398	309
340	WEST BENGAL	Puruliya	2930115	1496996	1433119	1624905	1249642	801254	448388	264

District_code	State_name	District_name	Population	Male	Female	Literate	Workers	Male_Workers	Female_Workers	Cultivator_Wor
341	WEST BENGAL	Haora	4850029	2500819	2349210	3605206	1819845	1498170	321675	80
342	WEST BENGAL	Kolkata	4496694	2356766	2139928	3588137	1795740	1412466	383274	10
343	WEST BENGAL	South Twenty Four Parganas	8161961	4173778	3988183	5531657	2964494	2356571	607923	35
344	WEST BENGAL	Paschim Medinipur	5913457	3007885	2905572	4078412	2509159	1757358	751801	57
345	WEST BENGAL	Purba Medinipur	5095875	2629834	2466041	3923194	1910320	1516096	394224	34
346	JHARKHAND	Garhwa	1322784	683575	639209	653476	571431	335451	235980	11
347	JHARKHAND	Chatra	1042886	533935	508951	510061	397690	251213	146477	11
348	JHARKHAND	Kodarma	716259	367222	349037	390249	257418	173993	83425	8
349	JHARKHAND	Giridih	2445474	1258098	1187376	1253475	1036277	623946	412331	36
350	JHARKHAND	Deoghar	1492073	775022	717051	793538	551467	383691	167776	12
351	JHARKHAND	Godda	1313551	677927	635624	604519	552191	344019	208172	14
352	JHARKHAND	Sahibganj	1150567	589391	561176	483263	490202	295690	194512	10
353	JHARKHAND	Pakur	900422	452661	447761	352881	404584	234012	170572	10
354	JHARKHAND	Dhanbad	2684487	1405956	1278531	1722204	844504	658851	185653	9
355	JHARKHAND	Bokaro	2062330	1072807	989523	1273520	685368	507677	177691	13
356	JHARKHAND	Lohardaga	461790	232629	229161	259707	221332	121605	99727	9
357	JHARKHAND	Purbi Singhbhum	2293919	1176902	1117017	1507699	837167	616249	220918	11
358	JHARKHAND	Palamu	1939869	1006302	933567	1024563	713175	473042	240133	13
359	JHARKHAND	Latehar	726978	369666	357312	350682	313379	180106	133273	10
360	JHARKHAND	Hazaribagh	1734495	890881	843614	1013249	654636	423472	231164	24
361	JHARKHAND	Ramgarh	949443	494230	455213	596497	312125	234202	77923	9
362	JHARKHAND	Dumka	1321442	668514	652928	672409	624779	367108	257671	19
363	JHARKHAND	Jamtara	791042	404830	386212	426312	326631	214740	111891	10
364	JHARKHAND	Ranchi	2914253	1494937	1419316	1911433	1142867	743967	398900	31

District_code	State_name	District_name	Population	Male	Female	Literate	Workers	Male_Workers	Female_Workers	Cultivator_Wor
365	JHARKHAND	Khunti	531885	266335	265550	284575	259984	141123	118861	160
366	JHARKHAND	Gumla	1025213	514390	510823	559720	487508	264774	222734	32
367	JHARKHAND	Simdega	599578	300309	299269	343483	288645	159867	128778	150
368	JHARKHAND	Pashchimi Singhbhum	1502338	749385	752953	727561	694863	392690	302173	240
369	JHARKHAND	Saraikela-Kharsawan	1065056	544411	520645	612993	430051	283281	146770	110
370	ORISSA	Bargarh	1481255	749161	732094	983783	762092	473305	288787	210
371	ORISSA	Jharsuguda	579505	296690	282815	405879	247707	172018	75689	40
372	ORISSA	Sambalpur	1041099	526877	514222	703691	505840	313161	192679	80
373	ORISSA	Debagarh	312520	158230	154290	197819	165435	92384	73051	40
374	ORISSA	Sundargarh	2093437	1061147	1032290	1342322	873227	584687	288540	180
375	ORISSA	Kendujhar	1801733	906487	895246	1052518	766514	498077	268437	190
376	ORISSA	Mayurbhanj	2519738	1256213	1263525	1369397	1223534	697782	525752	230
377	ORISSA	Baleshwar	2320529	1185787	1134742	1621232	932707	684020	248687	280
378	ORISSA	Bhadrak	1506337	760260	746077	1094140	468599	409559	59040	150
379	ORISSA	Kendrapara	1440361	717814	722547	1089265	466890	386382	80508	140
380	ORISSA	Jagatsinghapur	1136971	577865	559106	889027	403649	325589	78060	110
381	ORISSA	Cuttack	2624470	1352760	1271710	2011469	936365	761876	174489	130
382	ORISSA	Jajapur	1827192	926034	901158	1290455	552234	486091	66143	120
383	ORISSA	Dhenkanal	1192811	612593	580218	829910	435533	340552	94981	70
384	ORISSA	Anugul	1273821	655718	618103	869456	526520	360947	165573	100
385	ORISSA	Nayagarh	962789	502636	460153	688362	343633	284591	59042	80
386	ORISSA	Khordha	2251673	1167137	1084536	1749936	792193	645880	146313	90
387	ORISSA	Puri	1698730	865380	833350	1291939	621676	498461	123215	170
388	ORISSA	Ganjam	3529031	1779218	1749813	2210050	1501772	990027	511745	280

District_code	State_name	District_name	Population	Male	Female	Literate	Workers	Male_Workers	Female_Workers	Cultivator_Wor
389	ORISSA	Gajapati	577817	282882	294935	262537	293933	155907	138026	68
390	ORISSA	Kandhamal	733110	359945	373165	399786	355349	193515	161834	79
391	ORISSA	Baudh	441162	221625	219537	271612	219457	125627	93830	63
392	ORISSA	Subarnapur	610183	311312	298871	398421	286661	181595	105066	74
393	ORISSA	Balangir	1648997	830097	818900	927260	720601	469956	250645	166
394	ORISSA	Nuapada	610382	301962	308420	299383	305438	168155	137283	94
395	ORISSA	Kalahandi	1576869	787101	789768	802036	751930	447290	304640	144
396	ORISSA	Rayagada	967911	471960	495951	407735	467122	258032	209090	99
397	ORISSA	Nabarangapur	1220946	604812	616134	470379	610906	342641	268265	173
398	ORISSA	Koraput	1379647	678809	700838	568090	693406	384053	309353	203
399	ORISSA	Malkangiri	613192	303624	309568	244706	310666	170495	140171	153
400	CHHATTISGARH	Koriya	658917	334737	324180	397823	307071	185483	121588	118
401	CHHATTISGARH	Surguja	2359886	1193129	1166757	1187941	1155807	649888	505919	468
402	CHHATTISGARH	Jashpur	851669	424747	426922	495415	487360	263645	223715	226
403	CHHATTISGARH	Raigarh	1493984	750278	743706	951639	690167	429211	260956	208
404	CHHATTISGARH	Korba	1206640	612915	593725	748759	521186	333329	187857	113
405	CHHATTISGARH	Janjgir - Champa	1619707	815717	803990	1019634	846466	478278	368188	283
406	CHHATTISGARH	Bilaspur	2663629	1351574	1312055	1596560	1203197	715467	487730	276
407	CHHATTISGARH	Kabeerddham	822526	412058	410468	414167	404156	217073	187083	163
408	CHHATTISGARH	Rajnandgaon	1537133	762855	774278	1008379	800092	436611	363481	343
409	CHHATTISGARH	Durg	3343872	1682101	1661771	2303378	1496805	921729	575076	393
410	CHHATTISGARH	Raipur	4063872	2048186	2015686	2629749	1757664	1099964	657700	383
411	CHHATTISGARH	Mahasamund	1032754	511967	520787	637963	499260	291858	207402	139
412	CHHATTISGARH	Dhamtari	799781	397897	401884	546833	402895	226382	176513	139
413	CHHATTISGARH	Uttar Bastar Kanker	748941	373338	375603	456042	389359	217513	171846	194

District_code	State_name	District_name	Population	Male	Female	Literate	Workers	Male_Workers	Female_Workers	Cultivator_Wor
414	CHHATTISGARH	Bastar	1413199	698487	714712	650863	726531	404364	322167	284
415	CHHATTISGARH	Narayanpur	139820	70104	69716	56621	71089	38186	32903	44
416	CHHATTISGARH	Dakshin Bastar Dantewada	533638	264142	269496	191237	286595	153294	133301	169
417	CHHATTISGARH	Bijapur	255230	128663	126567	86919	134525	71591	62934	60
418	MADHYA PRADESH	Sheopur	687861	361784	326077	328025	277455	183788	93667	100
419	MADHYA PRADESH	Morena	1965970	1068417	897553	1179685	675993	525329	150664	304
420	MADHYA PRADESH	Bhind	1703005	926843	776162	1094917	520768	455775	64993	23
421	MADHYA PRADESH	Gwalior	2032036	1090327	941709	1357210	685311	548820	136491	130
422	MADHYA PRADESH	Datia	786754	420157	366597	491445	321160	225662	95498	152
423	MADHYA PRADESH	Shivpuri	1726050	919795	806255	900846	759281	481001	278280	382
424	MADHYA PRADESH	Tikamgarh	1445166	760355	684811	747940	655318	402776	252542	309
425	MADHYA PRADESH	Chhatarpur	1762375	936121	826254	943033	751797	481518	270279	302
426	MADHYA PRADESH	Panna	1016520	533480	483040	552559	431998	275375	156623	139
427	MADHYA PRADESH	Sagar	2378458	1256257	1122201	1545719	1006035	682077	323958	202
428	MADHYA PRADESH	Damoh	1264219	661873	602346	747715	574595	367711	206884	114
429	MADHYA PRADESH	Satna	2228935	1157495	1071440	1371781	911349	590487	320862	222
430	MADHYA PRADESH	Rewa	2365106	1225100	1140006	1441757	991946	617184	374762	258

District_code	State_name	District_name	Population	Male	Female	Literate	Workers	Male_Workers	Female_Workers	Cultivator_Wor
431	MADHYA PRADESH	Umaria	644758	330674	314084	356672	289691	175698	113993	64
432	MADHYA PRADESH	Neemuch	826067	422653	403414	508834	418682	245708	172974	17
433	MADHYA PRADESH	Mandsaur	1340411	682851	657560	834591	679723	397714	282009	28
434	MADHYA PRADESH	Ratlam	1455069	738241	716828	825880	690980	411446	279534	21
435	MADHYA PRADESH	Ujjain	1986864	1016289	970575	1240990	897442	569425	328017	28
436	MADHYA PRADESH	Shajapur	1512681	780520	732161	894612	717871	431857	286014	28
437	MADHYA PRADESH	Dewas	1563715	805359	758356	925369	742676	451501	291175	26
438	MADHYA PRADESH	Dhar	2185793	1112725	1073068	1077338	1027974	597079	430895	38
439	MADHYA PRADESH	Indore	3276697	1699627	1577070	2309130	1268195	939055	329140	15
440	MADHYA PRADESH	Khargone (West Nimar)	1873046	953121	919925	986234	894119	518254	375865	30
441	MADHYA PRADESH	Barwani	1385881	699340	686541	549926	653897	365928	287969	28
442	MADHYA PRADESH	Rajgarh	1545814	790212	755602	804245	745603	429768	315835	28
443	MADHYA PRADESH	Vidisha	1458875	769568	689307	862918	550402	401583	148819	16
444	MADHYA PRADESH	Bhopal	2371061	1236130	1134931	1660690	867457	644960	222497	7
445	MADHYA PRADESH	Sehore	1311332	683743	627589	780362	586087	364559	221528	20
446	MADHYA PRADESH	Raisen	1331597	700358	631239	820220	517838	370366	147472	13

District_code	State_name	District_name	Population	Male	Female	Literate	Workers	Male_Workers	Female_Workers	Cultivator_Wor
447	MADHYA PRADESH	Betul	1575362	799236	776126	939769	786980	453887	333093	251
448	MADHYA PRADESH	Harda	570465	294838	275627	352550	230979	156852	74127	68
449	MADHYA PRADESH	Hoshangabad	1241350	648725	592625	810644	478082	345435	132647	116
450	MADHYA PRADESH	Katni	1292042	662013	630029	790773	543874	348410	195464	112
451	MADHYA PRADESH	Jabalpur	2463289	1277278	1186011	1756468	1005624	705970	299654	106
452	MADHYA PRADESH	Narsimhapur	1091854	568810	523044	718785	477818	323464	154354	113
453	MADHYA PRADESH	Dindori	704524	351913	352611	378714	389925	203383	186542	150
454	MADHYA PRADESH	Mandla	1054905	525272	529633	604962	559649	300235	259414	148
455	MADHYA PRADESH	Chhindwara	2090922	1064468	1026454	1294198	957984	582263	375721	28
456	MADHYA PRADESH	Seoni	1379131	695879	683252	864194	684434	394660	289774	173
457	MADHYA PRADESH	Balaghat	1701698	842178	859520	1147623	893014	488610	404404	251
458	MADHYA PRADESH	Guna	1241519	649362	592157	653980	514897	335454	179443	213
459	MADHYA PRADESH	Ashoknagar	845071	443837	401234	469109	315270	231829	83441	116
460	MADHYA PRADESH	Shahdol	1066063	540021	526042	604194	493057	292402	200655	98
461	MADHYA PRADESH	Anuppur	749237	379114	370123	436595	346471	207401	139070	113
462	MADHYA PRADESH	Sidhi	1127033	575912	551121	600785	461760	284289	177471	102



District_code	State_name	District_name	Population	Male	Female	Literate	Workers	Male_Workers	Female_Workers	Cultivator_Wor
463	MADHYA PRADESH	Singrauli	1178273	613637	564636	585054	499439	304234	195205	145
464	MADHYA PRADESH	Jhabua	1025048	515023	510025	352081	515121	265489	249632	329
465	MADHYA PRADESH	Alirajpur	728999	362542	366457	209754	366797	188698	178099	256
466	MADHYA PRADESH	Khandwa (East Nimar)	1310061	674329	635732	731615	612976	369676	243300	179
467	MADHYA PRADESH	Burhanpur	757847	388504	369343	408679	328339	211925	116414	65
468	GUJARAT	Kachchh	2092371	1096737	995634	1252319	776228	624704	151524	109
469	GUJARAT	Banas Kantha	3120506	1610379	1510127	1704923	1248600	836268	412332	475
470	GUJARAT	Patan	1343734	694397	649337	837913	554830	383074	171756	136
471	GUJARAT	Mahesana	2035064	1056520	978544	1502645	812064	588699	223365	189
472	GUJARAT	Sabar Kantha	2428589	1244231	1184358	1578734	1084878	681435	403443	360
473	GUJARAT	Gandhinagar	1391753	723864	667889	1030494	534976	408075	126901	104
474	GUJARAT	Ahmadabad	7214225	3788051	3426174	5435760	2594952	2127547	467405	142
475	GUJARAT	Surendranagar	1756268	909917	846351	1093626	723500	504038	219462	189
476	GUJARAT	Rajkot	3804558	1974445	1830113	2725056	1479050	1159480	319570	349
477	GUJARAT	Jamnagar	2160119	1114192	1045927	1396534	847440	646822	200618	264
478	GUJARAT	Porbandar	585449	300209	285240	393678	231169	174118	57051	69
479	GUJARAT	Junagadh	2743082	1404356	1338726	1842818	1123709	801859	321850	365
480	GUJARAT	Amreli	1514190	771049	743141	995459	657139	453642	203497	235
481	GUJARAT	Bhavnagar	2880365	1490201	1390164	1887255	1150632	838781	311851	235
482	GUJARAT	Anand	2092745	1087224	1005521	1551253	844794	627561	217233	152
483	GUJARAT	Kheda	2299885	1185727	1114158	1660243	933983	674586	259397	239
484	GUJARAT	Panch Mahals	2390776	1226961	1163815	1440805	1097507	673565	423942	456

District_code	State_name	District_name	Population	Male	Female	Literate	Workers	Male_Workers	Female_Workers	Cultivator_Wor
485	GUJARAT	Dohad	2127086	1068651	1058435	1007171	999124	540881	458243	388
486	GUJARAT	Vadodara	4165626	2153736	2011890	2893080	1693473	1233312	460161	312
487	GUJARAT	Narmada	590297	301086	289211	370336	294795	174282	120513	62
488	GUJARAT	Bharuch	1551019	805707	745312	1118276	627124	468919	158205	78
489	GUJARAT	The Dangs	228291	113821	114470	140968	118257	61329	56928	64
490	GUJARAT	Navsari	1329672	678165	651507	1001909	591834	407881	183953	112
491	GUJARAT	Valsad	1705678	887222	818456	1170657	743245	516188	227057	145
492	GUJARAT	Surat	6081322	3402224	2679098	4571410	2553542	2142819	410723	109
493	GUJARAT	Tapi	807022	402188	404834	490036	450902	251049	199853	109
494	DAMAN AND DIU	Diu	52074	25642	26432	38058	15750	12932	2818	
495	DAMAN AND DIU	Daman	191173	124659	66514	150348	105521	94502	11019	
496	DADRA AND NAGAR HAVELI	Dadra AND Nagar Haveli	343709	193760	149949	223230	157161	119293	37868	28
497	MAHARASHTRA	Nandurbar	1648295	833170	815125	906509	792065	442898	349167	215
498	MAHARASHTRA	Dhule	2050862	1054031	996831	1293916	936370	570448	365922	239
499	MAHARASHTRA	Jalgaon	4229917	2197365	2032552	2891882	1863571	1186472	677099	384
500	MAHARASHTRA	Buldana	2586258	1337560	1248698	1879874	1219641	734024	485617	389
501	MAHARASHTRA	Akola	1813906	932334	881572	1411281	768154	520362	247792	129
502	MAHARASHTRA	Washim	1197160	620302	576858	869917	569792	340353	229439	169
503	MAHARASHTRA	Amravati	2888445	1480768	1407677	2251875	1236322	837577	398745	198
504	MAHARASHTRA	Wardha	1300774	668385	632389	1019458	608235	392316	215919	132
505	MAHARASHTRA	Nagpur	4653570	2384975	2268595	3673808	1868560	1334211	534349	206
506	MAHARASHTRA	Bhandara	1200334	605520	594814	899860	597305	345054	252251	122
507	MAHARASHTRA	Gondiya	1322507	661554	660953	1004243	665419	383151	282268	186

District_code	State_name	District_name	Population	Male	Female	Literate	Workers	Male_Workers	Female_Workers	Cultivator_Wor
508	MAHARASHTRA	Gadchiroli	1072942	541328	531614	708365	584237	323338	260899	229
509	MAHARASHTRA	Chandrapur	2204307	1123834	1080473	1578615	1058172	648565	409607	220
510	MAHARASHTRA	Yavatmal	2772348	1419965	1352383	2022574	1355999	815475	540524	335
511	MAHARASHTRA	Nanded	3361292	1730075	1631217	2189425	1493953	925232	568721	447
512	MAHARASHTRA	Hingoli	1177345	606294	571051	790743	569182	330903	238279	247
513	MAHARASHTRA	Parbhani	1836086	942870	893216	1157814	822797	501422	321375	299
514	MAHARASHTRA	Jalna	1959046	1011473	947573	1195523	930886	545030	385856	418
515	MAHARASHTRA	Aurangabad	3701282	1924469	1776813	2503837	1575079	1015864	559215	554
516	MAHARASHTRA	Nashik	6107187	3157186	2950001	4345366	2763328	1746286	1017042	967
517	MAHARASHTRA	Thane	11060148	5865078	5195070	8227161	4492767	3363123	1129644	349
518	MAHARASHTRA	Mumbai Suburban	9356962	5031323	4325639	7575485	3735021	2944322	790699	16
519	MAHARASHTRA	Mumbai	3085411	1684608	1400803	2509022	1284396	1021009	263387	6
520	MAHARASHTRA	Raigarh	2634200	1344345	1289855	1939994	1072969	753843	319126	206
521	MAHARASHTRA	Pune	9429408	4924105	4505303	7171723	4048993	2809816	1239177	886
522	MAHARASHTRA	Ahmadnagar	4543159	2342825	2200334	3151890	2204590	1300309	904281	1015
523	MAHARASHTRA	Bid	2585049	1349106	1235943	1718507	1255548	727819	527729	606
524	MAHARASHTRA	Latur	2454196	1273140	1181056	1650672	1046857	670018	376839	337
525	MAHARASHTRA	Osmanabad	1657576	861535	796041	1137810	773916	473795	300121	297
526	MAHARASHTRA	Solapur	4317756	2227852	2089904	2910676	1898395	1206933	691462	637
527	MAHARASHTRA	Satara	3003741	1510842	1492899	2225694	1354947	844805	510142	589
528	MAHARASHTRA	Ratnagiri	1615069	761121	853948	1199392	714076	407008	307068	296
529	MAHARASHTRA	Sindhudurg	849651	417332	432319	666067	347178	229676	117502	124
530	MAHARASHTRA	Kolhapur	3876001	1980658	1895343	2825845	1704054	1125204	578850	660
531	MAHARASHTRA	Sangli	2822143	1435728	1386415	2049467	1215104	800214	414890	480

District_code	State_name	District_name	Population	Male	Female	Literate	Workers	Male_Workers	Female_Workers	Cultivator_Wor
532	ANDHRA PRADESH	Adilabad	2741239	1369597	1371642	1483347	1323667	748939	574728	360
533	ANDHRA PRADESH	Nizamabad	2551335	1250641	1300694	1389810	1261076	684320	576756	270
534	ANDHRA PRADESH	Karimnagar	3776269	1880800	1895469	2206829	1876768	1049463	827305	360
535	ANDHRA PRADESH	Medak	3033288	1523030	1510258	1637137	1442203	837874	604329	350
536	ANDHRA PRADESH	Hyderabad	3943323	2018575	1924748	2892155	1413297	1045585	367712	200
537	ANDHRA PRADESH	Rangareddy	5296741	2701008	2595733	3538028	2196078	1488916	707162	270
538	ANDHRA PRADESH	Mahbubnagar	4053028	2050386	2002642	1940646	2082501	1140067	942434	560
539	ANDHRA PRADESH	Nalgonda	3488809	1759772	1729037	2001019	1741693	976428	765265	320
540	ANDHRA PRADESH	Warangal	3512576	1759281	1753295	2065023	1705655	960926	744729	400
541	ANDHRA PRADESH	Khammam	2797370	1390988	1406382	1630234	1410062	802906	607156	220
542	ANDHRA PRADESH	Srikakulam	2703114	1341738	1361376	1495381	1290288	766483	523805	160
543	ANDHRA PRADESH	Vizianagaram	2344474	1161477	1182997	1238388	1157962	679289	478673	210
544	ANDHRA PRADESH	Visakhapatnam	4290589	2138910	2151679	2568249	1889879	1239064	650815	320
545	ANDHRA PRADESH	East Godavari	5154296	2569688	2584608	3288577	2093681	1545831	547850	160
546	ANDHRA PRADESH	West Godavari	3936966	1964918	1972048	2652389	1773112	1199338	573774	150
547	ANDHRA PRADESH	Krishna	4517398	2267375	2250023	3009718	2048880	1327299	721581	150

District_code	State_name	District_name	Population	Male	Female	Literate	Workers	Male_Workers	Female_Workers	Cultivator_Wor
548	ANDHRA PRADESH	Guntur	4887813	2440521	2447292	2960441	2381624	1442370	939254	300
549	ANDHRA PRADESH	Prakasam	3397448	1714764	1682684	1904435	1700567	991842	708725	280
550	ANDHRA PRADESH	Sri Potti Sriramulu Nellore	2963557	1492974	1470583	1832189	1314561	859880	454681	160
551	ANDHRA PRADESH	Y.S.R.	2882469	1451777	1430692	1716766	1320404	823886	496518	240
552	ANDHRA PRADESH	Kurnool	4053463	2039227	2014236	2127161	2029425	1164122	865303	310
553	ANDHRA PRADESH	Anantapur	4081148	2064495	2016653	2310960	2036166	1208544	827622	410
554	ANDHRA PRADESH	Chittoor	4174064	2090204	2083860	2667878	1933357	1202223	731134	430
555	KARNATAKA	Belgaum	4779661	2423063	2356598	3052032	2105668	1372422	733246	710
556	KARNATAKA	Bagalkot	1889752	950111	939641	1113412	818081	511575	306506	190
557	KARNATAKA	Bijapur	2177331	1111022	1066309	1248268	927722	580111	347611	260
558	KARNATAKA	Bidar	1703300	870665	832635	1042673	702608	459050	243558	140
559	KARNATAKA	Raichur	1928812	964511	964301	979769	903413	530373	373040	240
560	KARNATAKA	Koppal	1389920	699926	689994	809085	654766	387974	266792	160
561	KARNATAKA	Gadag	1064570	537147	527423	700177	495722	310412	185310	120
562	KARNATAKA	Dharwad	1847023	937206	909817	1301664	784833	543776	241057	160
563	KARNATAKA	Uttara Kannada	1437169	726256	710913	1081906	608526	430565	177961	110
564	KARNATAKA	Haveri	1597668	819128	778540	1085443	730066	490731	239335	200
565	KARNATAKA	Bellary	2452595	1236954	1215641	1421621	1116880	703258	413622	250
566	KARNATAKA	Chitradurga	1659456	840843	818613	1087392	856587	513311	343276	280
567	KARNATAKA	Davanagere	1945497	986400	959097	1308540	875207	585639	289568	230
568	KARNATAKA	Shimoga	1752753	877415	875338	1263016	780598	534487	246111	200

District_code	State_name	District_name	Population	Male	Female	Literate	Workers	Male_Workers	Female_Workers	Cultivator_Wor
569	KARNATAKA	Udupi	1177361	562131	615230	926429	513241	335399	177842	60
570	KARNATAKA	Chikmagalur	1137961	566622	571339	818345	565774	357889	207885	150
571	KARNATAKA	Tumkur	2678980	1350594	1328386	1813391	1354646	837512	517134	500
572	KARNATAKA	Bangalore	9621551	5022661	4598890	7512276	4246927	3115361	1131566	900
573	KARNATAKA	Mandya	1805769	905085	900684	1149649	871408	575203	296205	380
574	KARNATAKA	Hassan	1776421	883667	892754	1225256	903580	560452	343128	430
575	KARNATAKA	Dakshina Kannada	2089649	1034714	1054935	1666323	997721	620903	376818	300
576	KARNATAKA	Kodagu	554519	274608	279911	412877	278938	172100	106838	200
577	KARNATAKA	Mysore	3001127	1511600	1489527	1962180	1314268	921803	392465	340
578	KARNATAKA	Chamarajanagar	1020791	512231	508560	565279	481693	324326	157367	110
579	KARNATAKA	Gulbarga	2566326	1301755	1264571	1427368	1087028	680001	407027	220
580	KARNATAKA	Yadgir	1174271	590329	583942	510003	547696	317135	230561	150
581	KARNATAKA	Kolar	1536401	776396	760005	1016219	717872	454048	263824	180
582	KARNATAKA	Chikkaballapura	1255104	636437	618667	783222	639778	384452	255326	210
583	KARNATAKA	Bangalore Rural	990923	509172	481751	688749	459891	315499	144392	120
584	KARNATAKA	Ramanagara	1082636	548008	534628	674758	531459	344349	187110	200
585	GOA	North Goa	818008	416677	401331	663060	327658	239125	88533	100
586	GOA	South Goa	640537	322463	318074	502427	249590	180411	69179	100
587	LAKSHADWEEP	Lakshadweep	64473	33123	31350	52553	18753	15318	3435	0
588	KERALA	Kasaragod	1307375	628613	678762	1037492	462998	325095	137903	200
589	KERALA	Kannur	2523003	1181446	1341557	2138434	824116	609377	214739	300
590	KERALA	Wayanad	817420	401684	415736	645585	340077	228639	111438	500
591	KERALA	Kozhikode	3086293	1470942	1615351	2615443	948981	752333	196648	200
592	KERALA	Malappuram	4112920	1960328	2152592	3311315	1062424	898157	164267	500
593	KERALA	Palakkad	2809934	1359478	1450456	2239492	1042340	746121	296219	600

District_code	State_name	District_name	Population	Male	Female	Literate	Workers	Male_Workers	Female_Workers	Cultivator_Wor
594	KERALA	Thrissur	3121200	1480763	1640437	2678548	1095727	789511	306216	4
595	KERALA	Ernakulam	3282388	1619557	1662831	2855676	1249343	913249	336094	50
596	KERALA	Idukki	1108974	552808	556166	923010	516363	331710	184653	100
597	KERALA	Kottayam	1974551	968289	1006262	1749798	735735	530322	205413	49
598	KERALA	Alappuzha	2127789	1013142	1114647	1852797	804471	536738	267733	29
599	KERALA	Pathanamthitta	1197412	561716	635696	1062553	392794	281854	110940	4
600	KERALA	Kollam	2635375	1246968	1388407	2240273	912025	644362	267663	50
601	KERALA	Thiruvananthapuram	3301427	1581678	1719749	2785408	1231669	864101	367568	38
602	TAMIL NADU	Thiruvallur	3728104	1876062	1852042	2791721	1538054	1103563	434491	75
603	TAMIL NADU	Chennai	4646732	2335844	2310888	3776276	1817297	1369302	447995	14
604	TAMIL NADU	Kancheepuram	3998252	2012958	1985294	3013382	1673814	1181308	492506	89
605	TAMIL NADU	Vellore	3936331	1961688	1974643	2773928	1689330	1123874	565456	179
606	TAMIL NADU	Tiruvannamalai	2464875	1235889	1228986	1626813	1238177	738995	499182	299
607	TAMIL NADU	Viluppuram	3458873	1740819	1718054	2195776	1703249	1017383	685866	369
608	TAMIL NADU	Salem	3482056	1781571	1700485	2285562	1694160	1083797	610363	259
609	TAMIL NADU	Namakkal	1726601	869280	857321	1176131	898245	531463	366782	158
610	TAMIL NADU	Erode	2251744	1129868	1121876	1492662	1195773	732083	463690	178
611	TAMIL NADU	The Nilgiris	735394	360143	375251	569647	349974	212172	137802	19
612	TAMIL NADU	Dindigul	2159775	1080938	1078837	1481834	1105155	665469	439686	169
613	TAMIL NADU	Karur	1064493	528184	536309	727044	543298	329034	214264	89
614	TAMIL NADU	Tiruchirappalli	2722290	1352284	1370006	2038981	1213979	789206	424773	170
615	TAMIL NADU	Perambalur	565223	282157	283066	375823	299726	162639	137087	119
616	TAMIL NADU	Ariyalur	754894	374703	380191	480604	359851	212547	147304	109
617	TAMIL NADU	Cuddalore	2605914	1311697	1294217	1815281	1169880	749633	420247	169
618	TAMIL NADU	Nagapattinam	1616450	798127	818323	1213008	671994	461174	210820	69

District_code	State_name	District_name	Population	Male	Female	Literate	Workers	Male_Workers	Female_Workers	Cultivator_Wor
619	TAMIL NADU	Thiruvavur	1264277	626693	637584	946471	540168	369853	170315	69
620	TAMIL NADU	Thanjavur	2405890	1182416	1223474	1790998	974079	680483	293596	129
621	TAMIL NADU	Pudukkottai	1618345	803188	815157	1110545	761693	471099	290594	209
622	TAMIL NADU	Sivaganga	1339101	668672	670429	959744	620171	391305	228866	14
623	TAMIL NADU	Madurai	3038252	1526475	1511777	2273430	1354632	902704	451928	9
624	TAMIL NADU	Theni	1245899	625683	620216	870080	591642	368900	222742	38
625	TAMIL NADU	Virudhunagar	1942288	967709	974579	1398788	950158	579111	371047	5
626	TAMIL NADU	Ramanathapuram	1353445	682658	670787	978946	602977	392751	210226	17
627	TAMIL NADU	Thoothukkudi	1750176	865021	885155	1349697	748095	503727	244368	48
628	TAMIL NADU	Tirunelveli	3077233	1520912	1556321	2273457	1436454	876175	560279	11
629	TAMIL NADU	Kanniyakumari	1870374	926345	944029	1548738	679620	524629	154991	1
630	TAMIL NADU	Dharmapuri	1506843	774303	732540	917709	751170	446057	305113	20
631	TAMIL NADU	Krishnagiri	1879809	960232	919577	1187958	877779	561634	316145	236
632	TAMIL NADU	Coimbatore	3458045	1729297	1728748	2635907	1567950	1083125	484825	86
633	TAMIL NADU	Tiruppur	2479052	1246159	1232893	1760566	1266137	819783	446354	139
634	PONDICHERRY	Yanam	55626	27301	28325	39274	16760	14047	2713	
635	PONDICHERRY	PONDICHERRY	950289	468258	482031	726649	348105	256652	91453	9
636	PONDICHERRY	Mahe	41816	19143	22673	36470	11802	9093	2709	
637	PONDICHERRY	Karaikal	200222	97809	102413	154916	68301	53139	15162	2
638	ANDAMAN AND NICOBAR ISLANDS	Nicobars	36842	20727	16115	25332	17125	12714	4411	
639	ANDAMAN AND NICOBAR ISLANDS	North AND Middle Andaman	105597	54861	50736	78683	38579	30612	7967	10



District_code	State_name	District_name	Population	Male	Female	Literate	Workers	Male_Workers	Female_Workers	Cultivator_Wor
640	ANDAMAN AND NICOBAR ISLANDS	South Andaman	238142	127283	110859	190266	96831	77563	19268	

Set the caption/heading on the dataframe.

```
In [6]: #df.style.set_caption('caption')
```

```
In [7]: data.head(2)
```

```
Out[7]:
```

	District_code	State_name	District_name	Population	Male	Female	Literate	Workers	Male_Workers	Female_Workers	...	Christians	Sikhs
0	1	JAMMU AND KASHMIR	Kupwara	870354	474190	396164	439654	229064	190899	38165	...	1700	5600
1	2	JAMMU AND KASHMIR	Badgam	753745	398041	355704	335649	214866	162578	52288	...	1489	5559

2 rows × 25 columns

```
In [8]: data.style.set_caption('BHARAT Census 2011 Dataset')
```

```
Out[8]:
```

	District_code	State_name	District_name	Population	Male	Female	Literate	Workers	Male_Workers	Female_Workers	Cultivator
0	1	JAMMU AND KASHMIR	Kupwara	870354	474190	396164	439654	229064	190899	38165	
1	2	JAMMU AND KASHMIR	Badgam	753745	398041	355704	335649	214866	162578	52288	
2	3	JAMMU AND KASHMIR	Leh(Ladakh)	133487	78971	54516	93770	75079	53265	21814	

	District_code	State_name	District_name	Population	Male	Female	Literate	Workers	Male_Workers	Female_Workers	Cultivator
3	4	JAMMU AND KASHMIR	Kargil	140802	77785	63017	86236	51873	39839	12034	
4	5	JAMMU AND KASHMIR	Punch	476835	251899	224936	261724	161393	117677	43716	
5	6	JAMMU AND KASHMIR	Rajouri	642415	345351	297064	364109	290912	184752	106160	
6	7	JAMMU AND KASHMIR	Kathua	616435	326109	290326	389204	200431	161548	38883	
7	8	JAMMU AND KASHMIR	Baramula	1008039	534733	473306	545149	304200	249581	54619	
8	9	JAMMU AND KASHMIR	Bandipore	392232	207680	184552	185979	149317	101380	47937	
9	10	JAMMU AND KASHMIR	Srinagar	1236829	651124	585705	748584	407188	333151	74037	
10	11	JAMMU AND KASHMIR	Ganderbal	297446	158720	138726	143276	100890	73305	27585	
11	12	JAMMU AND KASHMIR	Pulwama	560440	293064	267376	293958	188420	138428	49992	
12	13	JAMMU AND KASHMIR	Shupiyan	266215	136480	129735	136500	87721	63931	23790	
13	14	JAMMU AND KASHMIR	Anantnag	1078692	559767	518925	545532	389684	244032	145652	
14	15	JAMMU AND KASHMIR	Kulgam	424483	217620	206863	209085	159990	102317	57673	
15	16	JAMMU AND KASHMIR	Doda	409936	213641	196295	219083	151912	101144	50768	
16	17	JAMMU AND KASHMIR	Ramban	283713	149132	134581	124065	87212	68476	18736	
17	18	JAMMU AND KASHMIR	Kishtwar	230696	120165	110531	107506	82974	56779	26195	
18	19	JAMMU AND KASHMIR	Udhampur	554985	296784	258201	322354	243672	163845	79827	

	District_code	State_name	District_name	Population	Male	Female	Literate	Workers	Male_Workers	Female_Workers	Cultivator
19	20	JAMMU AND KASHMIR	Reasi	314667	166461	148206	150542	144767	88755	56012	
20	21	JAMMU AND KASHMIR	Jammu	1529958	813821	716137	1137135	508622	417456	91166	
21	22	JAMMU AND KASHMIR	Samba	318898	169124	149774	228139	92526	81952	10574	
22	23	HIMACHAL PRADESH	Chamba	519080	261320	257760	323842	294035	158791	135244	
23	24	HIMACHAL PRADESH	Kangra	1510075	750591	759484	1152640	675170	403756	271414	
24	25	HIMACHAL PRADESH	Lahul AND Spiti	31564	16588	14976	21845	19295	10763	8532	
25	26	HIMACHAL PRADESH	Kullu	437903	225452	212451	307672	269084	148829	120255	
26	27	HIMACHAL PRADESH	Mandi	999777	498065	501712	723747	572671	297464	275207	
27	28	HIMACHAL PRADESH	Hamirpur	454768	217070	237698	358091	241931	118724	123207	
28	29	HIMACHAL PRADESH	Una	521173	263692	257481	399715	215346	141612	73734	
29	30	HIMACHAL PRADESH	Bilaspur	381956	192764	189192	287620	205871	111543	94328	
30	31	HIMACHAL PRADESH	Solan	580320	308754	271566	428578	298737	190001	108736	
31	32	HIMACHAL PRADESH	Sirmaur	529855	276289	253566	362645	280083	169399	110684	
32	33	HIMACHAL PRADESH	Shimla	814010	425039	388971	612642	430926	258628	172298	
33	34	HIMACHAL PRADESH	Kinnaur	84121	46249	37872	60699	56273	33863	22410	
34	35	PUNJAB	Gurdaspur	2298323	1212617	1085706	1634719	757138	637652	119486	
35	36	PUNJAB	Kapurthala	815168	426311	388857	576567	284165	235562	48603	

	District_code	State_name	District_name	Population	Male	Female	Literate	Workers	Male_Workers	Female_Workers	Cultivator
36	37	PUNJAB	Jalandhar	2193590	1145211	1048379	1622537	774472	639484	134988	
37	38	PUNJAB	Hoshiarpur	1586625	809057	777568	1199699	499822	412506	87316	
38	39	PUNJAB	Shahid Bhagat Singh Nagar	612310	313291	299019	438459	204329	170252	34077	
39	40	PUNJAB	Fatehgarh Sahib	600163	320795	279368	426033	214783	182777	32006	
40	41	PUNJAB	Ludhiana	3498739	1867816	1630923	2560225	1284822	1053600	231222	
41	42	PUNJAB	Moga	995746	525920	469826	627889	359172	292379	66793	
42	43	PUNJAB	Firozpur	2029074	1071637	957437	1227511	756695	596406	160289	
43	44	PUNJAB	Muktsar	901896	475622	426274	524848	335326	272699	62627	
44	45	PUNJAB	Faridkot	617508	326671	290837	381285	221555	185049	36506	
45	46	PUNJAB	Bathinda	1388525	743197	645328	844868	549986	432988	116998	
46	47	PUNJAB	Mansa	769751	408732	361019	423560	328512	230739	97773	
47	48	PUNJAB	Patiala	1895686	1002522	893164	1266791	660267	549661	110606	
48	49	PUNJAB	Amritsar	2490656	1318408	1172248	1684770	917856	735195	182661	
49	50	PUNJAB	Tarn Taran	1119627	589369	530258	666162	380702	313639	67063	
50	51	PUNJAB	Rupnagar	684627	357485	327142	502731	233676	186910	46766	
51	52	PUNJAB	Sahibzada Ajit Singh Nagar	994628	529253	465375	736575	355995	283367	72628	
52	53	PUNJAB	Sangrur	1655169	878029	777140	1002077	568758	485129	83629	
53	54	PUNJAB	Barnala	595527	317522	278005	359831	209331	178163	31168	
54	55	CHANDIGARH	Chandigarh	1055450	580663	474787	805438	404136	328159	75977	
55	56	UTTARAKHAND	Uttarkashi	330086	168597	161489	215126	157276	84265	73011	
56	57	UTTARAKHAND	Chamoli	391605	193991	197614	280556	180940	93832	87108	
57	58	UTTARAKHAND	Rudraprayag	242285	114589	127696	170933	113032	52339	60693	
58	59	UTTARAKHAND	Tehri Garhwal	618931	297986	320945	407994	280442	140821	139621	
59	60	UTTARAKHAND	Dehradun	1696694	892199	804495	1259506	582768	458834	123934	

	District_code	State_name	District_name	Population	Male	Female	Literate	Workers	Male_Workers	Female_Workers	Cultivator
60	61	UTTARAKHAND	Garhwal	687271	326829	360442	494889	274152	147373	126779	
61	62	UTTARAKHAND	Pithoragarh	483439	239306	244133	345550	216490	113539	102951	
62	63	UTTARAKHAND	Bageshwar	259898	124326	135572	179483	123638	58708	64930	
63	64	UTTARAKHAND	Almora	622506	291081	331425	436497	298211	142460	155751	
64	65	UTTARAKHAND	Champawat	259648	131125	128523	177726	99566	60427	39139	
65	66	UTTARAKHAND	Nainital	954605	493666	460939	696500	376181	256935	119246	
66	67	UTTARAKHAND	Udham Singh Nagar	1648902	858783	790119	1037839	591458	444578	146880	
67	68	UTTARAKHAND	Hardwar	1890422	1005295	885127	1178354	578121	497810	80311	
68	69	HARYANA	Panchkula	561293	299679	261614	405318	211479	164865	46614	
69	70	HARYANA	Ambala	1128350	598703	529647	818025	372139	320120	52019	
70	71	HARYANA	Yamunanagar	1214205	646718	567487	832457	389233	342343	46890	
71	72	HARYANA	Kurukshetra	964655	510976	453679	646893	336780	268556	68224	
72	73	HARYANA	Kaithal	1074304	571003	503301	646529	373899	292696	81203	
73	74	HARYANA	Karnal	1505324	797712	707612	978013	516062	411646	104416	
74	75	HARYANA	Panipat	1205437	646857	558580	786599	412318	328667	83651	
75	76	HARYANA	Sonipat	1450001	781299	668702	998316	523179	391085	132094	
76	77	HARYANA	Jind	1334152	713006	621146	832758	523422	368277	155145	
77	78	HARYANA	Fatehabad	942011	495360	446651	557578	369083	263498	105585	
78	79	HARYANA	Sirsa	1295189	682582	612607	782897	502003	369462	132541	
79	80	HARYANA	Hisar	1743931	931562	812369	1114311	691621	488321	203300	
80	81	HARYANA	Bhiwani	1634445	866672	767773	1069871	623006	430678	192328	
81	82	HARYANA	Rohtak	1061204	568479	492725	747582	345967	272646	73321	
82	83	HARYANA	Jhajjar	958405	514667	443738	676091	326534	250020	76514	
83	84	HARYANA	Mahendragarh	922088	486665	435423	630255	338584	232935	105649	
84	85	HARYANA	Rewari	900332	474335	425997	636947	337727	235326	102401	

	District_code	State_name	District_name	Population	Male	Female	Literate	Workers	Male_Workers	Female_Workers	Cultivator
85	86	HARYANA	Gurgaon	1514432	816690	697742	1111116	544716	432456	112260	
86	87	HARYANA	Mewat	1089263	571162	518101	454897	289964	224642	65322	
87	88	HARYANA	Faridabad	1809733	966110	843623	1272739	579229	476933	102296	
88	89	HARYANA	Palwal	1042708	554497	488211	599796	309563	241464	68099	
89	90	NCT OF DELHI	North West	3656539	1960922	1695617	2707855	1188545	1022419	166126	
90	91	NCT OF DELHI	North	887978	475002	412976	681517	296446	257575	38871	
91	92	NCT OF DELHI	North East	2241624	1188425	1053199	1611588	661386	594353	67033	
92	93	NCT OF DELHI	East	1709346	907500	801846	1352998	579692	486951	92741	
93	94	NCT OF DELHI	New Delhi	142004	77942	64062	114179	59541	46940	12601	
94	95	NCT OF DELHI	Central	582320	307821	274499	442360	207374	177621	29753	
95	96	NCT OF DELHI	West	2543243	1356240	1187003	1961179	874320	732598	141722	
96	97	NCT OF DELHI	South West	2292958	1246046	1046912	1787689	795352	667977	127375	
97	98	NCT OF DELHI	South	2731929	1467428	1264501	2078402	924393	775592	148801	
98	99	RAJASTHAN	Ganganagar	1969168	1043340	925828	1193343	912672	596320	316352	
99	100	RAJASTHAN	Hanumangarh	1774692	931184	843508	1034136	835260	512802	322458	
100	101	RAJASTHAN	Bikaner	2363937	1240801	1123136	1278801	986208	640572	345636	
101	102	RAJASTHAN	Churu	2039547	1051446	988101	1149269	902829	541404	361425	
102	103	RAJASTHAN	Jhunjhunun	2137045	1095896	1041149	1370360	894649	541392	353257	
103	104	RAJASTHAN	Alwar	3674179	1939026	1735153	2182476	1708542	994171	714371	
104	105	RAJASTHAN	Bharatpur	2548462	1355726	1192736	1480869	1071154	647198	423956	
105	106	RAJASTHAN	Dhaulpur	1206516	653647	552869	683098	523212	339110	184102	
106	107	RAJASTHAN	Karauli	1458248	783639	674609	805849	628726	371058	257668	
107	108	RAJASTHAN	Sawai Madhopur	1335551	704031	631520	741748	578068	343802	234266	
108	109	RAJASTHAN	Dausa	1634409	857787	776622	938051	684495	398151	286344	
109	110	RAJASTHAN	Jaipur	6626178	3468507	3157671	4300965	2464893	1714947	749946	

	District_code	State_name	District_name	Population	Male	Female	Literate	Workers	Male_Workers	Female_Workers	Cultivator
110	111	RAJASTHAN	Sikar	2677333	1374990	1302343	1652117	1006504	657854	348650	
111	112	RAJASTHAN	Nagaur	3307743	1696325	1611418	1758624	1425882	857031	568851	
112	113	RAJASTHAN	Jodhpur	3687165	1923928	1763237	2031532	1489741	965103	524638	
113	114	RAJASTHAN	Jaisalmer	669919	361708	308211	308653	288903	182565	106338	
114	115	RAJASTHAN	Barmer	2603751	1369022	1234729	1188322	1202482	696240	506242	
115	116	RAJASTHAN	Jalor	1828730	936634	892096	829582	896644	494906	401738	
116	117	RAJASTHAN	Sirohi	1036346	534231	502115	476806	419829	272196	147633	
117	118	RAJASTHAN	Pali	2037573	1025422	1012151	1085693	842327	523077	319250	
118	119	RAJASTHAN	Ajmer	2583052	1324085	1258967	1526673	1053722	686149	367573	
119	120	RAJASTHAN	Tonk	1421326	728136	693190	749659	649161	371848	277313	
120	121	RAJASTHAN	Bundi	1110906	577160	533746	585044	526091	314806	211285	
121	122	RAJASTHAN	Bhilwara	2408523	1220736	1187787	1256126	1148165	674589	473576	
122	123	RAJASTHAN	Rajsamand	1156597	581339	575258	619139	550831	319534	231297	
123	124	RAJASTHAN	Dungarpur	1388552	696532	692020	681591	641515	346624	294891	
124	125	RAJASTHAN	Banswara	1797485	907754	889731	829343	916574	482236	434338	
125	126	RAJASTHAN	Chittaurgarh	1544338	783171	761167	821825	802755	456632	346123	
126	127	RAJASTHAN	Kota	1951014	1021161	929853	1298345	748811	534650	214161	
127	128	RAJASTHAN	Baran	1222755	633945	588810	693307	552583	329754	222829	
128	129	RAJASTHAN	Jhalawar	1411129	725143	685986	739792	685950	402825	283125	
129	130	RAJASTHAN	Udaipur	3068420	1566801	1501619	1582629	1365783	835839	529944	
130	131	RAJASTHAN	Pratapgarh	867848	437744	430104	401515	481294	251691	229603	
131	132	UTTAR PRADESH	Saharanpur	3466382	1834106	1632276	2077108	1037344	911136	126208	
132	133	UTTAR PRADESH	Muzaffarnagar	4143512	2193434	1950078	2417339	1291644	1081569	210075	

	District_code	State_name	District_name	Population	Male	Female	Literate	Workers	Male_Workers	Female_Workers	Cultivator
133	134	UTTAR PRADESH	Bijnor	3682713	1921215	1761498	2135393	1088036	921497	166539	
134	135	UTTAR PRADESH	Moradabad	4772006	2503186	2268820	2263848	1417811	1193439	224372	
135	136	UTTAR PRADESH	Rampur	2335819	1223889	1111930	1043666	737261	609693	127568	
136	137	UTTAR PRADESH	Jyotiba Phule Nagar	1840221	963449	876772	983110	599089	459037	140052	
137	138	UTTAR PRADESH	Meerut	3443689	1825743	1617946	2141488	1090539	898810	191729	
138	139	UTTAR PRADESH	Baghpat	1303048	700070	602978	797970	416695	342604	74091	
139	140	UTTAR PRADESH	Ghaziabad	4681645	2488834	2192811	3123264	1520538	1231615	288923	
140	141	UTTAR PRADESH	Gautam Buddha Nagar	1648115	890214	757901	1122947	569109	443384	125725	
141	142	UTTAR PRADESH	Bulandshahr	3499171	1845260	1653911	2031656	1173260	897815	275445	
142	143	UTTAR PRADESH	Aligarh	3673889	1951996	1721893	2092567	1174361	929337	245024	
143	144	UTTAR PRADESH	Mahamaya Nagar	1564708	836127	728581	942572	484115	398126	85989	
144	145	UTTAR PRADESH	Mathura	2547184	1367125	1180059	1507746	840939	635142	205797	
145	146	UTTAR PRADESH	Agra	4418797	2364953	2053844	2680510	1389844	1119701	270143	
146	147	UTTAR PRADESH	Firozabad	2498156	1332046	1166110	1521806	761521	621840	139681	
147	148	UTTAR PRADESH	Mainpuri	1868529	993377	875152	1203885	560840	466067	94773	
148	149	UTTAR PRADESH	Budaun	3681896	1967759	1714137	1547477	1107343	939616	167727	



	District_code	State_name	District_name	Population	Male	Female	Literate	Workers	Male_Workers	Female_Workers	Cultivator
149	150	UTTAR PRADESH	Bareilly	4448359	2357665	2090694	2191759	1401971	1153006	248965	
150	151	UTTAR PRADESH	Pilibhit	2031007	1072002	959005	1061095	618605	534939	83666	
151	152	UTTAR PRADESH	Shahjahanpur	3006538	1606403	1400135	1490930	892214	783313	108901	
152	153	UTTAR PRADESH	Kheri	4021243	2123187	1898056	2034044	1264718	1058483	206235	
153	154	UTTAR PRADESH	Sitapur	4483992	2375264	2108728	2283733	1422602	1171252	251350	
154	155	UTTAR PRADESH	Hardoi	4092845	2191442	1901403	2221601	1318946	1091952	226994	
155	156	UTTAR PRADESH	Unnao	3108367	1630087	1478280	1773584	1124744	851014	273730	
156	157	UTTAR PRADESH	Lucknow	4589838	2394476	2195362	3127260	1542806	1226399	316407	
157	158	UTTAR PRADESH	Rae Bareli	3405559	1752542	1653017	1965843	1204710	867393	337317	
158	159	UTTAR PRADESH	Farrukhabad	1885204	1006240	878964	1092677	592267	494545	97722	
159	160	UTTAR PRADESH	Kannauj	1656616	881776	774840	1017087	524676	430934	93742	
160	161	UTTAR PRADESH	Etawah	1581810	845856	735954	1062003	506072	413713	92359	
161	162	UTTAR PRADESH	Auraiya	1379545	740040	639505	930836	442023	364543	77480	
162	163	UTTAR PRADESH	Kanpur Dehat	1796184	963255	832929	1170243	628864	493991	134873	
163	164	UTTAR PRADESH	Kanpur Nagar	4581268	2459806	2121462	3243022	1572232	1299871	272361	
164	165	UTTAR PRADESH	Jalaun	1689974	906092	783882	1075196	620764	470969	149795	

	District_code	State_name	District_name	Population	Male	Female	Literate	Workers	Male_Workers	Female_Workers	Cultivator
165	166	UTTAR PRADESH	Jhansi	1998603	1057436	941167	1304513	814914	565357	249557	
166	167	UTTAR PRADESH	Lalitpur	1221592	641011	580581	641191	503351	326783	176568	
167	168	UTTAR PRADESH	Hamirpur	1104285	593537	510748	653299	443655	308527	135128	
168	169	UTTAR PRADESH	Mahoba	875958	466358	409600	488106	349676	237153	112523	
169	170	UTTAR PRADESH	Banda	1799410	965876	833534	1002937	701689	485314	216375	
170	171	UTTAR PRADESH	Chitrakoot	991730	527721	464009	531072	394197	254977	139220	
171	172	UTTAR PRADESH	Fatehpur	2632733	1384722	1248011	1512166	1063929	713736	350193	
172	173	UTTAR PRADESH	Pratapgarh	3209141	1606085	1603056	1931559	1066601	704569	362032	
173	174	UTTAR PRADESH	Kaushambi	1599596	838485	761111	813424	639086	402644	236442	
174	175	UTTAR PRADESH	Allahabad	5954391	3131807	2822584	3665727	2111907	1426110	685797	
175	176	UTTAR PRADESH	Bara Banki	3260699	1707073	1553626	1692458	1192850	871241	321609	
176	177	UTTAR PRADESH	Faizabad	2470996	1259628	1211368	1450901	831209	597888	233321	
177	178	UTTAR PRADESH	Ambedkar Nagar	2397888	1212410	1185478	1486939	787398	547406	239992	
178	179	UTTAR PRADESH	Sultanpur	3797117	1914586	1882531	2239902	1242632	869838	372794	
179	180	UTTAR PRADESH	Bahraich	3487731	1843884	1643847	1398368	1152160	895576	256584	
180	181	UTTAR PRADESH	Shrawasti	1117361	593897	523464	423313	403755	293981	109774	

	District_code	State_name	District_name	Population	Male	Female	Literate	Workers	Male_Workers	Female_Workers	Cultivator
181	182	UTTAR PRADESH	Balrampur	2148665	1114721	1033944	868357	760253	534332	225921	
182	183	UTTAR PRADESH	Gonda	3433919	1787146	1646773	1679994	1170552	855848	314704	
183	184	UTTAR PRADESH	Siddharthnagar	2559297	1295095	1264202	1228926	878898	583633	295265	
184	185	UTTAR PRADESH	Basti	2464464	1255272	1209192	1393783	783688	558642	225046	
185	186	UTTAR PRADESH	Sant Kabir Nagar	1715183	869656	845527	954949	539469	383482	155987	
186	187	UTTAR PRADESH	Mahrajganj	2684703	1381754	1302949	1419144	994253	659465	334788	
187	188	UTTAR PRADESH	Gorakhpur	4440895	2277777	2163118	2700328	1351629	1016876	334753	
188	189	UTTAR PRADESH	Kushinagar	3564544	1818055	1746489	1954820	1116973	804857	312116	
189	190	UTTAR PRADESH	Deoria	3100946	1537436	1563510	1875239	876246	639073	237173	
190	191	UTTAR PRADESH	Azamgarh	4613913	2285004	2328909	2771917	1372032	941890	430142	
191	192	UTTAR PRADESH	Mau	2205968	1114709	1091259	1363044	696747	475413	221334	
192	193	UTTAR PRADESH	Ballia	3239774	1672902	1566872	1963590	1019483	723060	296423	
193	194	UTTAR PRADESH	Jaunpur	4494204	2220465	2273739	2731677	1437375	934157	503218	
194	195	UTTAR PRADESH	Ghazipur	3620268	1855075	1765193	2197549	1204602	808700	395902	
195	196	UTTAR PRADESH	Chandauli	1952756	1017905	934851	1174606	652543	462971	189572	
196	197	UTTAR PRADESH	Varanasi	3676841	1921857	1754984	2403903	1220708	921234	299474	

	District_code	State_name	District_name	Population	Male	Female	Literate	Workers	Male_Workers	Female_Workers	Cultivator
197	198	UTTAR PRADESH	Sant Ravidas Nagar (Bhadohi)	1578213	807099	771114	910146	470608	343155	127453	
198	199	UTTAR PRADESH	Mirzapur	2496970	1312302	1184668	1428683	881996	613061	268935	
199	200	UTTAR PRADESH	Sonbhadra	1862559	971344	891215	985708	730399	463611	266788	
200	201	UTTAR PRADESH	Etah	1774480	947339	827141	1055202	545984	440244	105740	
201	202	UTTAR PRADESH	Kanshiram Nagar	1436719	764165	672554	724850	472765	375213	97552	
202	203	BIHAR	Pashchim Champaran	3935042	2061110	1873932	1759481	1478947	999282	479665	
203	204	BIHAR	Purba Champaran	5099371	2681209	2418162	2276957	1737539	1260774	476765	
204	205	BIHAR	Sheohar	656246	346673	309573	283698	216372	166693	49679	
205	206	BIHAR	Sitamarhi	3423574	1803252	1620322	1436794	1114583	865929	248654	
206	207	BIHAR	Madhubani	4487379	2329313	2158066	2155338	1636938	1105947	530991	
207	208	BIHAR	Supaul	2229076	1155283	1073793	1033283	877682	551718	325964	
208	209	BIHAR	Araria	2811569	1463333	1348236	1195768	1069893	708391	361502	
209	210	BIHAR	Kishanganj	1690400	866970	823430	745056	529064	421192	107872	
210	211	BIHAR	Purnia	3264619	1699370	1565249	1332326	1143318	803275	340043	
211	212	BIHAR	Katihar	3071029	1600430	1470599	1280190	1013566	760522	253044	
212	213	BIHAR	Madhepura	2001762	1047559	954203	834577	777546	496046	281500	
213	214	BIHAR	Saharsa	1900661	997174	903487	804996	649898	456724	193174	
214	215	BIHAR	Darbhanga	3937385	2059949	1877436	1816634	1223640	947927	275713	
215	216	BIHAR	Muzaffarpur	4801062	2527497	2273565	2509232	1547586	1195308	352278	
216	217	BIHAR	Gopalganj	2562012	1267666	1294346	1382998	728201	539586	188615	
217	218	BIHAR	Siwan	3330464	1675090	1655374	1930175	932416	730396	202020	

	District_code	State_name	District_name	Population	Male	Female	Literate	Workers	Male_Workers	Female_Workers	Cultivator
218	219	BIHAR	Saran	3951862	2022821	1929041	2157454	1040231	857660	182571	
219	220	BIHAR	Vaishali	3495021	1844535	1650486	1926740	1060344	858648	201696	
220	221	BIHAR	Samastipur	4261566	2230003	2031563	2142880	1343400	1037576	305824	
221	222	BIHAR	Begusarai	2970541	1567660	1402881	1548673	938182	715345	222837	
222	223	BIHAR	Khagaria	1666886	883786	783100	768028	560805	398216	162589	
223	224	BIHAR	Bhagalpur	3037766	1615663	1422103	1573066	983528	740056	243472	
224	225	BIHAR	Banka	2034763	1067140	967623	965321	771080	517817	253263	
225	226	BIHAR	Munger	1367765	729041	638724	801817	426658	327453	99205	
226	227	BIHAR	Lakhisarai	1000912	526345	474567	507270	326576	240494	86082	
227	228	BIHAR	Sheikhpura	636342	329743	306599	328676	224655	151569	73086	
228	229	BIHAR	Nalanda	2877653	1497060	1380593	1519933	1045420	703405	342015	
229	230	BIHAR	Patna	5838465	3078512	2759953	3459679	1881886	1436411	445475	
230	231	BIHAR	Bhojpur	2728407	1430380	1298027	1599151	822493	640283	182210	
231	232	BIHAR	Buxar	1706352	887977	818375	989807	538322	402180	136142	
232	233	BIHAR	Kaimur (Bhabua)	1626384	847006	779378	920276	511163	375959	135204	
233	234	BIHAR	Rohtas	2959918	1543546	1416372	1799832	924879	707939	216940	
234	235	BIHAR	Aurangabad	2540073	1318684	1221389	1466002	837770	599157	238613	
235	236	BIHAR	Gaya	4391418	2266566	2124852	2297613	1664062	1076170	587892	
236	237	BIHAR	Nawada	2219146	1144668	1074478	1091012	817041	539439	277602	
237	238	BIHAR	Jamui	1760405	916064	844341	858588	727571	452288	275283	
238	239	BIHAR	Jehanabad	1125313	585582	539731	618881	365378	266423	98955	
239	240	BIHAR	Arwal	700843	363497	337346	386351	236354	167991	68363	
240	241	SIKKIM	North District	43709	24730	18979	30450	23359	15935	7424	
241	242	SIKKIM	West District	136435	70238	66197	93432	70348	40772	29576	
242	243	SIKKIM	South District	146850	76670	70180	106741	74753	45300	29453	

	District_code	State_name	District_name	Population	Male	Female	Literate	Workers	Male_Workers	Female_Workers	Cultivator
243	244	SIKKIM	East District	283583	151432	132151	214329	139678	92351	47327	
244	245	ARUNACHAL PRADESH	Tawang	49977	29151	20826	26073	28561	19554	9007	
245	246	ARUNACHAL PRADESH	West Kameng	83947	46155	37792	48492	42493	28313	14180	
246	247	ARUNACHAL PRADESH	East Kameng	78690	38775	39915	38449	31710	16424	15286	
247	248	ARUNACHAL PRADESH	Papum Pare	176573	89182	87391	121048	65772	41263	24509	
248	249	ARUNACHAL PRADESH	Upper Subansiri	83448	41758	41690	45278	33370	17898	15472	
249	250	ARUNACHAL PRADESH	West Siang	112274	58168	54106	64746	49177	29156	20021	
250	251	ARUNACHAL PRADESH	East Siang	99214	50116	49098	62576	40222	23591	16631	
251	252	ARUNACHAL PRADESH	Upper Siang	35320	18699	16621	18195	17644	9968	7676	
252	253	ARUNACHAL PRADESH	Changlang	148226	76948	71278	73174	62966	39329	23637	
253	254	ARUNACHAL PRADESH	Tirap	111975	57604	54371	47974	50169	27545	22624	
254	255	ARUNACHAL PRADESH	Lower Subansiri	83030	41843	41187	54057	30202	17339	12863	
255	256	ARUNACHAL PRADESH	Kurung Kumey	92076	45318	46758	36606	38044	18429	19615	
256	257	ARUNACHAL PRADESH	Dibang Valley	8004	4414	3590	4436	3555	2228	1327	
257	258	ARUNACHAL PRADESH	Lower Dibang Valley	54080	28053	26027	31849	22326	14102	8224	
258	259	ARUNACHAL PRADESH	Lohit	145726	76221	69505	83062	60945	38910	22035	

	District_code	State_name	District_name	Population	Male	Female	Literate	Workers	Male_Workers	Female_Workers	Cultivator
259	260	ARUNACHAL PRADESH	Anjaw	21167	11507	9660	9990	10501	6224	4277	
260	261	NAGALAND	Mon	250260	131753	118507	119626	147654	79425	68229	
261	262	NAGALAND	Mokokchung	194622	101092	93530	159494	100067	57084	42983	
262	263	NAGALAND	Zunheboto	140757	71217	69540	102881	79466	41178	38288	
263	264	NAGALAND	Wokha	166343	84505	81838	128208	78412	42096	36316	
264	265	NAGALAND	Dimapur	378811	197394	181417	278037	151350	99645	51705	
265	266	NAGALAND	Phek	163418	83743	79675	105893	80277	41556	38721	
266	267	NAGALAND	Tuensang	196596	101933	94663	117511	98154	52931	45223	
267	268	NAGALAND	Longleng	50484	26502	23982	29859	30568	16273	14295	
268	269	NAGALAND	Kiphire	74004	37830	36174	41232	31959	16780	15179	
269	270	NAGALAND	Kohima	267988	138966	129022	197489	114825	68140	46685	
270	271	NAGALAND	Peren	95219	49714	45505	62204	61390	32249	29141	
271	272	MANIPUR	Senapati	479148	247323	231825	264477	233622	124143	109479	
272	273	MANIPUR	Tamenglong	140651	72371	68280	85006	70675	37237	33438	
273	274	MANIPUR	Churachandpur	274143	138820	135323	195935	122655	70594	52061	
274	275	MANIPUR	Bishnupur	237399	118782	118617	156333	109937	62807	47130	
275	276	MANIPUR	Thoubal	422168	210845	211323	269304	195319	109377	85942	
276	277	MANIPUR	Imphal West	517992	255054	262938	392626	213387	128540	84847	
277	278	MANIPUR	Imphal East	456113	226094	230019	324664	194848	117562	77286	
278	279	MANIPUR	Ukhrul	183998	94718	89280	129829	87929	46533	41396	
279	280	MANIPUR	Chandel	144182	74579	69603	90302	76238	42615	33623	
280	281	MIZORAM	Mamit	86364	44828	41536	60191	39339	24016	15323	
281	282	MIZORAM	Kolasib	83955	42918	41037	65895	36672	22733	13939	
282	283	MIZORAM	Aizawl	400309	199270	201039	340595	174636	104643	69993	

	District_code	State_name	District_name	Population	Male	Female	Literate	Workers	Male_Workers	Female_Workers	Cultivator
283	284	MIZORAM	Champhai	125745	63388	62357	100802	60342	34129	26213	
284	285	MIZORAM	Serchhip	64937	32851	32086	54476	32397	18261	14136	
285	286	MIZORAM	Lunglei	161428	82891	78537	121122	78292	46230	32062	
286	287	MIZORAM	Lawngtlai	117894	60599	57295	62861	45566	28517	17049	
287	288	MIZORAM	Saiha	56574	28594	27980	42233	19461	12211	7250	
288	289	TRIPURA	West Tripura	1725739	879428	846311	1361354	698178	500406	197772	
289	290	TRIPURA	South Tripura	876001	447544	428457	646810	366845	253229	113616	
290	291	TRIPURA	Dhalai	378230	194544	183686	276217	155831	105657	50174	
291	292	TRIPURA	North Tripura	693947	352860	341087	520402	248667	186034	62633	
292	293	MEGHALAYA	West Garo Hills	643291	324159	319132	358702	255693	151914	103779	
293	294	MEGHALAYA	East Garo Hills	317917	161223	156694	192147	126073	72262	53811	
294	295	MEGHALAYA	South Garo Hills	142334	73170	69164	82062	53069	32826	20243	
295	296	MEGHALAYA	West Khasi Hills	383461	193715	189746	230678	163345	89694	73651	
296	297	MEGHALAYA	Ribhoi	258840	132531	126309	155859	106473	63871	42602	
297	298	MEGHALAYA	East Khasi Hills	825922	410749	415173	578030	326786	204303	122483	
298	299	MEGHALAYA	Jaintia Hills	395124	196285	198839	187527	154180	88839	65341	
299	300	ASSAM	Kokrajhar	887142	452905	434237	489305	341131	236322	104809	
300	301	ASSAM	Dhubri	1949258	997848	951410	922341	669819	524898	144921	
301	302	ASSAM	Goalpara	1008183	513292	494891	563577	362573	267118	95455	
302	303	ASSAM	Barpeta	1693622	867004	826618	897058	561824	445297	116527	
303	304	ASSAM	Morigaon	957423	486651	470772	539902	351148	257984	93164	
304	305	ASSAM	Nagaon	2823768	1439112	1384656	1710716	979998	766728	213270	
305	306	ASSAM	Sonitpur	1924110	983904	940206	1108572	770606	537195	233411	
306	307	ASSAM	Lakhimpur	1042137	529674	512463	683486	429995	282250	147745	
307	308	ASSAM	Dhemaji	686133	351249	334884	423028	316800	186577	130223	



	District_code	State_name	District_name	Population	Male	Female	Literate	Workers	Male_Workers	Female_Workers	Cultivator
308	309	ASSAM	Tinsukia	1327929	680231	647698	798322	557196	366623	190573	
309	310	ASSAM	Dibrugarh	1326335	676434	649901	884531	560557	368013	192544	
310	311	ASSAM	Sivasagar	1151050	589216	561834	813505	485717	325071	160646	
311	312	ASSAM	Jorhat	1092256	556805	535451	794929	498618	320746	177872	
312	313	ASSAM	Golaghat	1066888	543161	523727	721764	479928	309104	170824	
313	314	ASSAM	Karbi Anglong	956313	490167	466146	557214	383441	246193	137248	
314	315	ASSAM	Dima Hasao	214102	110802	103300	140873	85028	56323	28705	
315	316	ASSAM	Cachar	1736617	886284	850333	1174128	608062	469752	138310	
316	317	ASSAM	Karimganj	1228686	625864	602822	795297	399171	319798	79373	
317	318	ASSAM	Hailakandi	659296	337890	321406	407366	214240	170792	43448	
318	319	ASSAM	Bongaigaon	738804	375818	362986	434078	255806	197542	58264	
319	320	ASSAM	Chirang	482162	244860	237302	259902	193894	128762	65132	
320	321	ASSAM	Kamrup	1517542	778461	739081	995319	628954	428492	200462	
321	322	ASSAM	Kamrup Metropolitan	1253938	647585	606353	1001191	490932	375613	115319	
322	323	ASSAM	Nalbari	771639	396006	375633	531771	267623	210202	57421	
323	324	ASSAM	Baksa	950075	481330	468745	572837	406756	266611	140145	
324	325	ASSAM	Darrang	928500	475273	453227	487039	324843	246864	77979	
325	326	ASSAM	Udalguri	831668	421617	410051	469926	345030	230690	114340	
326	327	WEST BENGAL	Darjiling	1846823	937259	909564	1315585	683726	479586	204140	
327	328	WEST BENGAL	Jalpaiguri	3872846	1983064	1889782	2498780	1512910	1091361	421549	
328	329	WEST BENGAL	Koch Bihar	2819086	1451542	1367544	1850504	1127977	845308	282669	
329	330	WEST BENGAL	Uttar Dinajpur	3007134	1551066	1456068	1489667	1075626	799627	275999	
330	331	WEST BENGAL	Dakshin Dinajpur	1676276	857199	819077	1083685	702987	499560	203427	
331	332	WEST BENGAL	Maldah	3988845	2051541	1937304	2086432	1537847	1086461	451386	

	District_code	State_name	District_name	Population	Male	Female	Literate	Workers	Male_Workers	Female_Workers	Cultivator
332	333	WEST BENGAL	Murshidabad	7103807	3627564	3476243	4055834	2589907	1985667	604240	
333	334	WEST BENGAL	Birbhum	3502404	1790920	1711484	2158447	1331603	1029770	301833	
334	335	WEST BENGAL	Bardhaman	7717563	3966889	3750674	5247208	2911251	2293083	618168	
335	336	WEST BENGAL	Nadia	5167600	2653768	2513832	3480555	1842607	1554090	288517	
336	337	WEST BENGAL	North Twenty Four Parganas	10009781	5119389	4890392	7608693	3571624	2945189	626435	
337	338	WEST BENGAL	Hugli	5519145	2814653	2704492	4078388	2152870	1713608	439262	
338	339	WEST BENGAL	Bankura	3596674	1838095	1758579	2232992	1466220	1050822	415398	
339	340	WEST BENGAL	Puruliya	2930115	1496996	1433119	1624905	1249642	801254	448388	
340	341	WEST BENGAL	Haora	4850029	2500819	2349210	3605206	1819845	1498170	321675	
341	342	WEST BENGAL	Kolkata	4496694	2356766	2139928	3588137	1795740	1412466	383274	
342	343	WEST BENGAL	South Twenty Four Parganas	8161961	4173778	3988183	5531657	2964494	2356571	607923	
343	344	WEST BENGAL	Paschim Medinipur	5913457	3007885	2905572	4078412	2509159	1757358	751801	
344	345	WEST BENGAL	Purba Medinipur	5095875	2629834	2466041	3923194	1910320	1516096	394224	
345	346	JHARKHAND	Garhwa	1322784	683575	639209	653476	571431	335451	235980	
346	347	JHARKHAND	Chatra	1042886	533935	508951	510061	397690	251213	146477	
347	348	JHARKHAND	Kodarma	716259	367222	349037	390249	257418	173993	83425	
348	349	JHARKHAND	Giridih	2445474	1258098	1187376	1253475	1036277	623946	412331	
349	350	JHARKHAND	Deoghar	1492073	775022	717051	793538	551467	383691	167776	
350	351	JHARKHAND	Godda	1313551	677927	635624	604519	552191	344019	208172	
351	352	JHARKHAND	Sahibganj	1150567	589391	561176	483263	490202	295690	194512	
352	353	JHARKHAND	Pakur	900422	452661	447761	352881	404584	234012	170572	
353	354	JHARKHAND	Dhanbad	2684487	1405956	1278531	1722204	844504	658851	185653	
354	355	JHARKHAND	Bokaro	2062330	1072807	989523	1273520	685368	507677	177691	
355	356	JHARKHAND	Lohardaga	461790	232629	229161	259707	221332	121605	99727	

	District_code	State_name	District_name	Population	Male	Female	Literate	Workers	Male_Workers	Female_Workers	Cultivator
356	357	JHARKHAND	Purbi Singhbhum	2293919	1176902	1117017	1507699	837167	616249	220918	
357	358	JHARKHAND	Palamu	1939869	1006302	933567	1024563	713175	473042	240133	
358	359	JHARKHAND	Latehar	726978	369666	357312	350682	313379	180106	133273	
359	360	JHARKHAND	Hazaribagh	1734495	890881	843614	1013249	654636	423472	231164	
360	361	JHARKHAND	Ramgarh	949443	494230	455213	596497	312125	234202	77923	
361	362	JHARKHAND	Dumka	1321442	668514	652928	672409	624779	367108	257671	
362	363	JHARKHAND	Jamtara	791042	404830	386212	426312	326631	214740	111891	
363	364	JHARKHAND	Ranchi	2914253	1494937	1419316	1911433	1142867	743967	398900	
364	365	JHARKHAND	Khunti	531885	266335	265550	284575	259984	141123	118861	
365	366	JHARKHAND	Gumla	1025213	514390	510823	559720	487508	264774	222734	
366	367	JHARKHAND	Simdega	599578	300309	299269	343483	288645	159867	128778	
367	368	JHARKHAND	Pashchimi Singhbhum	1502338	749385	752953	727561	694863	392690	302173	
368	369	JHARKHAND	Saraikela-Kharsawan	1065056	544411	520645	612993	430051	283281	146770	
369	370	ORISSA	Bargarh	1481255	749161	732094	983783	762092	473305	288787	
370	371	ORISSA	Jharsuguda	579505	296690	282815	405879	247707	172018	75689	
371	372	ORISSA	Sambalpur	1041099	526877	514222	703691	505840	313161	192679	
372	373	ORISSA	Debagarh	312520	158230	154290	197819	165435	92384	73051	
373	374	ORISSA	Sundargarh	2093437	1061147	1032290	1342322	873227	584687	288540	
374	375	ORISSA	Kendujhar	1801733	906487	895246	1052518	766514	498077	268437	
375	376	ORISSA	Mayurbhanj	2519738	1256213	1263525	1369397	1223534	697782	525752	
376	377	ORISSA	Baleshwar	2320529	1185787	1134742	1621232	932707	684020	248687	
377	378	ORISSA	Bhadrak	1506337	760260	746077	1094140	468599	409559	59040	
378	379	ORISSA	Kendrapara	1440361	717814	722547	1089265	466890	386382	80508	
379	380	ORISSA	Jagatsinghapur	1136971	577865	559106	889027	403649	325589	78060	

	District_code	State_name	District_name	Population	Male	Female	Literate	Workers	Male_Workers	Female_Workers	Cultivator
380	381	ORISSA	Cuttack	2624470	1352760	1271710	2011469	936365	761876	174489	
381	382	ORISSA	Jajapur	1827192	926034	901158	1290455	552234	486091	66143	
382	383	ORISSA	Dhenkanal	1192811	612593	580218	829910	435533	340552	94981	
383	384	ORISSA	Anugul	1273821	655718	618103	869456	526520	360947	165573	
384	385	ORISSA	Nayagarh	962789	502636	460153	688362	343633	284591	59042	
385	386	ORISSA	Khordha	2251673	1167137	1084536	1749936	792193	645880	146313	
386	387	ORISSA	Puri	1698730	865380	833350	1291939	621676	498461	123215	
387	388	ORISSA	Ganjam	3529031	1779218	1749813	2210050	1501772	990027	511745	
388	389	ORISSA	Gajapati	577817	282882	294935	262537	293933	155907	138026	
389	390	ORISSA	Kandhamal	733110	359945	373165	399786	355349	193515	161834	
390	391	ORISSA	Baudh	441162	221625	219537	271612	219457	125627	93830	
391	392	ORISSA	Subarnapur	610183	311312	298871	398421	286661	181595	105066	
392	393	ORISSA	Balangir	1648997	830097	818900	927260	720601	469956	250645	
393	394	ORISSA	Nuapada	610382	301962	308420	299383	305438	168155	137283	
394	395	ORISSA	Kalahandi	1576869	787101	789768	802036	751930	447290	304640	
395	396	ORISSA	Rayagada	967911	471960	495951	407735	467122	258032	209090	
396	397	ORISSA	Nabarangapur	1220946	604812	616134	470379	610906	342641	268265	
397	398	ORISSA	Koraput	1379647	678809	700838	568090	693406	384053	309353	
398	399	ORISSA	Malkangiri	613192	303624	309568	244706	310666	170495	140171	
399	400	CHHATTISGARH	Koriya	658917	334737	324180	397823	307071	185483	121588	
400	401	CHHATTISGARH	Surguja	2359886	1193129	1166757	1187941	1155807	649888	505919	
401	402	CHHATTISGARH	Jashpur	851669	424747	426922	495415	487360	263645	223715	
402	403	CHHATTISGARH	Raigarh	1493984	750278	743706	951639	690167	429211	260956	
403	404	CHHATTISGARH	Korba	1206640	612915	593725	748759	521186	333329	187857	
404	405	CHHATTISGARH	Janjgir - Champa	1619707	815717	803990	1019634	846466	478278	368188	

	District_code	State_name	District_name	Population	Male	Female	Literate	Workers	Male_Workers	Female_Workers	Cultivator
405	406	CHHATTISGARH	Bilaspur	2663629	1351574	1312055	1596560	1203197	715467	487730	
406	407	CHHATTISGARH	Kabeerdham	822526	412058	410468	414167	404156	217073	187083	
407	408	CHHATTISGARH	Rajnandgaon	1537133	762855	774278	1008379	800092	436611	363481	
408	409	CHHATTISGARH	Durg	3343872	1682101	1661771	2303378	1496805	921729	575076	
409	410	CHHATTISGARH	Raipur	4063872	2048186	2015686	2629749	1757664	1099964	657700	
410	411	CHHATTISGARH	Mahasamund	1032754	511967	520787	637963	499260	291858	207402	
411	412	CHHATTISGARH	Dhamtari	799781	397897	401884	546833	402895	226382	176513	
412	413	CHHATTISGARH	Uttar Bastar Kanker	748941	373338	375603	456042	389359	217513	171846	
413	414	CHHATTISGARH	Bastar	1413199	698487	714712	650863	726531	404364	322167	
414	415	CHHATTISGARH	Narayanpur	139820	70104	69716	56621	71089	38186	32903	
415	416	CHHATTISGARH	Dakshin Bastar Dantewada	533638	264142	269496	191237	286595	153294	133301	
416	417	CHHATTISGARH	Bijapur	255230	128663	126567	86919	134525	71591	62934	
417	418	MADHYA PRADESH	Sheopur	687861	361784	326077	328025	277455	183788	93667	
418	419	MADHYA PRADESH	Morena	1965970	1068417	897553	1179685	675993	525329	150664	
419	420	MADHYA PRADESH	Bhind	1703005	926843	776162	1094917	520768	455775	64993	
420	421	MADHYA PRADESH	Gwalior	2032036	1090327	941709	1357210	685311	548820	136491	
421	422	MADHYA PRADESH	Datia	786754	420157	366597	491445	321160	225662	95498	
422	423	MADHYA PRADESH	Shivpuri	1726050	919795	806255	900846	759281	481001	278280	
423	424	MADHYA PRADESH	Tikamgarh	1445166	760355	684811	747940	655318	402776	252542	
424	425	MADHYA PRADESH	Chhatarpur	1762375	936121	826254	943033	751797	481518	270279	

	District_code	State_name	District_name	Population	Male	Female	Literate	Workers	Male_Workers	Female_Workers	Cultivator
425	426	MADHYA PRADESH	Panna	1016520	533480	483040	552559	431998	275375	156623	
426	427	MADHYA PRADESH	Sagar	2378458	1256257	1122201	1545719	1006035	682077	323958	
427	428	MADHYA PRADESH	Damoh	1264219	661873	602346	747715	574595	367711	206884	
428	429	MADHYA PRADESH	Satna	2228935	1157495	1071440	1371781	911349	590487	320862	
429	430	MADHYA PRADESH	Rewa	2365106	1225100	1140006	1441757	991946	617184	374762	
430	431	MADHYA PRADESH	Umaria	644758	330674	314084	356672	289691	175698	113993	
431	432	MADHYA PRADESH	Neemuch	826067	422653	403414	508834	418682	245708	172974	
432	433	MADHYA PRADESH	Mandsaur	1340411	682851	657560	834591	679723	397714	282009	
433	434	MADHYA PRADESH	Ratlam	1455069	738241	716828	825880	690980	411446	279534	
434	435	MADHYA PRADESH	Ujjain	1986864	1016289	970575	1240990	897442	569425	328017	
435	436	MADHYA PRADESH	Shajapur	1512681	780520	732161	894612	717871	431857	286014	
436	437	MADHYA PRADESH	Dewas	1563715	805359	758356	925369	742676	451501	291175	
437	438	MADHYA PRADESH	Dhar	2185793	1112725	1073068	1077338	1027974	597079	430895	
438	439	MADHYA PRADESH	Indore	3276697	1699627	1577070	2309130	1268195	939055	329140	
439	440	MADHYA PRADESH	Khargone (West Nimar)	1873046	953121	919925	986234	894119	518254	375865	
440	441	MADHYA PRADESH	Barwani	1385881	699340	686541	549926	653897	365928	287969	

	District_code	State_name	District_name	Population	Male	Female	Literate	Workers	Male_Workers	Female_Workers	Cultivator
441	442	MADHYA PRADESH	Rajgarh	1545814	790212	755602	804245	745603	429768	315835	
442	443	MADHYA PRADESH	Vidisha	1458875	769568	689307	862918	550402	401583	148819	
443	444	MADHYA PRADESH	Bhopal	2371061	1236130	1134931	1660690	867457	644960	222497	
444	445	MADHYA PRADESH	Sehore	1311332	683743	627589	780362	586087	364559	221528	
445	446	MADHYA PRADESH	Raisen	1331597	700358	631239	820220	517838	370366	147472	
446	447	MADHYA PRADESH	Betul	1575362	799236	776126	939769	786980	453887	333093	
447	448	MADHYA PRADESH	Harda	570465	294838	275627	352550	230979	156852	74127	
448	449	MADHYA PRADESH	Hoshangabad	1241350	648725	592625	810644	478082	345435	132647	
449	450	MADHYA PRADESH	Katni	1292042	662013	630029	790773	543874	348410	195464	
450	451	MADHYA PRADESH	Jabalpur	2463289	1277278	1186011	1756468	1005624	705970	299654	
451	452	MADHYA PRADESH	Narsimhapur	1091854	568810	523044	718785	477818	323464	154354	
452	453	MADHYA PRADESH	Dindori	704524	351913	352611	378714	389925	203383	186542	
453	454	MADHYA PRADESH	Mandla	1054905	525272	529633	604962	559649	300235	259414	
454	455	MADHYA PRADESH	Chhindwara	2090922	1064468	1026454	1294198	957984	582263	375721	
455	456	MADHYA PRADESH	Seoni	1379131	695879	683252	864194	684434	394660	289774	
456	457	MADHYA PRADESH	Balaghat	1701698	842178	859520	1147623	893014	488610	404404	

	District_code	State_name	District_name	Population	Male	Female	Literate	Workers	Male_Workers	Female_Workers	Cultivator
457	458	MADHYA PRADESH	Guna	1241519	649362	592157	653980	514897	335454	179443	
458	459	MADHYA PRADESH	Ashoknagar	845071	443837	401234	469109	315270	231829	83441	
459	460	MADHYA PRADESH	Shahdol	1066063	540021	526042	604194	493057	292402	200655	
460	461	MADHYA PRADESH	Anuppur	749237	379114	370123	436595	346471	207401	139070	
461	462	MADHYA PRADESH	Sidhi	1127033	575912	551121	600785	461760	284289	177471	
462	463	MADHYA PRADESH	Singrauli	1178273	613637	564636	585054	499439	304234	195205	
463	464	MADHYA PRADESH	Jhabua	1025048	515023	510025	352081	515121	265489	249632	
464	465	MADHYA PRADESH	Alirajpur	728999	362542	366457	209754	366797	188698	178099	
465	466	MADHYA PRADESH	Khandwa (East Nimar)	1310061	674329	635732	731615	612976	369676	243300	
466	467	MADHYA PRADESH	Burhanpur	757847	388504	369343	408679	328339	211925	116414	
467	468	GUJARAT	Kachchh	2092371	1096737	995634	1252319	776228	624704	151524	
468	469	GUJARAT	Banas Kantha	3120506	1610379	1510127	1704923	1248600	836268	412332	
469	470	GUJARAT	Patan	1343734	694397	649337	837913	554830	383074	171756	
470	471	GUJARAT	Mahesana	2035064	1056520	978544	1502645	812064	588699	223365	
471	472	GUJARAT	Sabar Kantha	2428589	1244231	1184358	1578734	1084878	681435	403443	
472	473	GUJARAT	Gandhinagar	1391753	723864	667889	1030494	534976	408075	126901	
473	474	GUJARAT	Ahmadabad	7214225	3788051	3426174	5435760	2594952	2127547	467405	
474	475	GUJARAT	Surendranagar	1756268	909917	846351	1093626	723500	504038	219462	
475	476	GUJARAT	Rajkot	3804558	1974445	1830113	2725056	1479050	1159480	319570	



	District_code	State_name	District_name	Population	Male	Female	Literate	Workers	Male_Workers	Female_Workers	Cultivator
476	477	GUJARAT	Jamnagar	2160119	1114192	1045927	1396534	847440	646822	200618	
477	478	GUJARAT	Porbandar	585449	300209	285240	393678	231169	174118	57051	
478	479	GUJARAT	Junagadh	2743082	1404356	1338726	1842818	1123709	801859	321850	
479	480	GUJARAT	Amreli	1514190	771049	743141	995459	657139	453642	203497	
480	481	GUJARAT	Bhavnagar	2880365	1490201	1390164	1887255	1150632	838781	311851	
481	482	GUJARAT	Anand	2092745	1087224	1005521	1551253	844794	627561	217233	
482	483	GUJARAT	Kheda	2299885	1185727	1114158	1660243	933983	674586	259397	
483	484	GUJARAT	Panch Mahals	2390776	1226961	1163815	1440805	1097507	673565	423942	
484	485	GUJARAT	Dohad	2127086	1068651	1058435	1007171	999124	540881	458243	
485	486	GUJARAT	Vadodara	4165626	2153736	2011890	2893080	1693473	1233312	460161	
486	487	GUJARAT	Narmada	590297	301086	289211	370336	294795	174282	120513	
487	488	GUJARAT	Bharuch	1551019	805707	745312	1118276	627124	468919	158205	
488	489	GUJARAT	The Dangs	228291	113821	114470	140968	118257	61329	56928	
489	490	GUJARAT	Navsari	1329672	678165	651507	1001909	591834	407881	183953	
490	491	GUJARAT	Valsad	1705678	887222	818456	1170657	743245	516188	227057	
491	492	GUJARAT	Surat	6081322	3402224	2679098	4571410	2553542	2142819	410723	
492	493	GUJARAT	Tapi	807022	402188	404834	490036	450902	251049	199853	
493	494	DAMAN AND DIU	Diu	52074	25642	26432	38058	15750	12932	2818	
494	495	DAMAN AND DIU	Daman	191173	124659	66514	150348	105521	94502	11019	
495	496	DADRA AND NAGAR HAVELI	Dadra AND Nagar Haveli	343709	193760	149949	223230	157161	119293	37868	
496	497	MAHARASHTRA	Nandurbar	1648295	833170	815125	906509	792065	442898	349167	
497	498	MAHARASHTRA	Dhule	2050862	1054031	996831	1293916	936370	570448	365922	
498	499	MAHARASHTRA	Jalgaon	4229917	2197365	2032552	2891882	1863571	1186472	677099	

	District_code	State_name	District_name	Population	Male	Female	Literate	Workers	Male_Workers	Female_Workers	Cultivator
499	500	MAHARASHTRA	Buldana	2586258	1337560	1248698	1879874	1219641	734024	485617	
500	501	MAHARASHTRA	Akola	1813906	932334	881572	1411281	768154	520362	247792	
501	502	MAHARASHTRA	Washim	1197160	620302	576858	869917	569792	340353	229439	
502	503	MAHARASHTRA	Amravati	2888445	1480768	1407677	2251875	1236322	837577	398745	
503	504	MAHARASHTRA	Wardha	1300774	668385	632389	1019458	608235	392316	215919	
504	505	MAHARASHTRA	Nagpur	4653570	2384975	2268595	3673808	1868560	1334211	534349	
505	506	MAHARASHTRA	Bhandara	1200334	605520	594814	899860	597305	345054	252251	
506	507	MAHARASHTRA	Gondiya	1322507	661554	660953	1004243	665419	383151	282268	
507	508	MAHARASHTRA	Gadchiroli	1072942	541328	531614	708365	584237	323338	260899	
508	509	MAHARASHTRA	Chandrapur	2204307	1123834	1080473	1578615	1058172	648565	409607	
509	510	MAHARASHTRA	Yavatmal	2772348	1419965	1352383	2022574	1355999	815475	540524	
510	511	MAHARASHTRA	Nanded	3361292	1730075	1631217	2189425	1493953	925232	568721	
511	512	MAHARASHTRA	Hingoli	1177345	606294	571051	790743	569182	330903	238279	
512	513	MAHARASHTRA	Parbhani	1836086	942870	893216	1157814	822797	501422	321375	
513	514	MAHARASHTRA	Jalna	1959046	1011473	947573	1195523	930886	545030	385856	
514	515	MAHARASHTRA	Aurangabad	3701282	1924469	1776813	2503837	1575079	1015864	559215	
515	516	MAHARASHTRA	Nashik	6107187	3157186	2950001	4345366	2763328	1746286	1017042	
516	517	MAHARASHTRA	Thane	11060148	5865078	5195070	8227161	4492767	3363123	1129644	
517	518	MAHARASHTRA	Mumbai Suburban	9356962	5031323	4325639	7575485	3735021	2944322	790699	
518	519	MAHARASHTRA	Mumbai	3085411	1684608	1400803	2509022	1284396	1021009	263387	
519	520	MAHARASHTRA	Raigarh	2634200	1344345	1289855	1939994	1072969	753843	319126	
520	521	MAHARASHTRA	Pune	9429408	4924105	4505303	7171723	4048993	2809816	1239177	
521	522	MAHARASHTRA	Ahmadnagar	4543159	2342825	2200334	3151890	2204590	1300309	904281	
522	523	MAHARASHTRA	Bid	2585049	1349106	1235943	1718507	1255548	727819	527729	
523	524	MAHARASHTRA	Latur	2454196	1273140	1181056	1650672	1046857	670018	376839	

	District_code	State_name	District_name	Population	Male	Female	Literate	Workers	Male_Workers	Female_Workers	Cultivator
524	525	MAHARASHTRA	Osmanabad	1657576	861535	796041	1137810	773916	473795	300121	
525	526	MAHARASHTRA	Solapur	4317756	2227852	2089904	2910676	1898395	1206933	691462	
526	527	MAHARASHTRA	Satara	3003741	1510842	1492899	2225694	1354947	844805	510142	
527	528	MAHARASHTRA	Ratnagiri	1615069	761121	853948	1199392	714076	407008	307068	
528	529	MAHARASHTRA	Sindhudurg	849651	417332	432319	666067	347178	229676	117502	
529	530	MAHARASHTRA	Kolhapur	3876001	1980658	1895343	2825845	1704054	1125204	578850	
530	531	MAHARASHTRA	Sangli	2822143	1435728	1386415	2049467	1215104	800214	414890	
531	532	ANDHRA PRADESH	Adilabad	2741239	1369597	1371642	1483347	1323667	748939	574728	
532	533	ANDHRA PRADESH	Nizamabad	2551335	1250641	1300694	1389810	1261076	684320	576756	
533	534	ANDHRA PRADESH	Karimnagar	3776269	1880800	1895469	2206829	1876768	1049463	827305	
534	535	ANDHRA PRADESH	Medak	3033288	1523030	1510258	1637137	1442203	837874	604329	
535	536	ANDHRA PRADESH	Hyderabad	3943323	2018575	1924748	2892155	1413297	1045585	367712	
536	537	ANDHRA PRADESH	Rangareddy	5296741	2701008	2595733	3538028	2196078	1488916	707162	
537	538	ANDHRA PRADESH	Mahbubnagar	4053028	2050386	2002642	1940646	2082501	1140067	942434	
538	539	ANDHRA PRADESH	Nalgonda	3488809	1759772	1729037	2001019	1741693	976428	765265	
539	540	ANDHRA PRADESH	Warangal	3512576	1759281	1753295	2065023	1705655	960926	744729	
540	541	ANDHRA PRADESH	Khammam	2797370	1390988	1406382	1630234	1410062	802906	607156	
541	542	ANDHRA PRADESH	Srikakulam	2703114	1341738	1361376	1495381	1290288	766483	523805	

	District_code	State_name	District_name	Population	Male	Female	Literate	Workers	Male_Workers	Female_Workers	Cultivator
542	543	ANDHRA PRADESH	Vizianagaram	2344474	1161477	1182997	1238388	1157962	679289	478673	
543	544	ANDHRA PRADESH	Visakhapatnam	4290589	2138910	2151679	2568249	1889879	1239064	650815	
544	545	ANDHRA PRADESH	East Godavari	5154296	2569688	2584608	3288577	2093681	1545831	547850	
545	546	ANDHRA PRADESH	West Godavari	3936966	1964918	1972048	2652389	1773112	1199338	573774	
546	547	ANDHRA PRADESH	Krishna	4517398	2267375	2250023	3009718	2048880	1327299	721581	
547	548	ANDHRA PRADESH	Guntur	4887813	2440521	2447292	2960441	2381624	1442370	939254	
548	549	ANDHRA PRADESH	Prakasam	3397448	1714764	1682684	1904435	1700567	991842	708725	
549	550	ANDHRA PRADESH	Sri Potti Sriramulu Nellore	2963557	1492974	1470583	1832189	1314561	859880	454681	
550	551	ANDHRA PRADESH	Y.S.R.	2882469	1451777	1430692	1716766	1320404	823886	496518	
551	552	ANDHRA PRADESH	Kurnool	4053463	2039227	2014236	2127161	2029425	1164122	865303	
552	553	ANDHRA PRADESH	Anantapur	4081148	2064495	2016653	2310960	2036166	1208544	827622	
553	554	ANDHRA PRADESH	Chittoor	4174064	2090204	2083860	2667878	1933357	1202223	731134	
554	555	KARNATAKA	Belgaum	4779661	2423063	2356598	3052032	2105668	1372422	733246	
555	556	KARNATAKA	Bagalkot	1889752	950111	939641	1113412	818081	511575	306506	
556	557	KARNATAKA	Bijapur	2177331	1111022	1066309	1248268	927722	580111	347611	
557	558	KARNATAKA	Bidar	1703300	870665	832635	1042673	702608	459050	243558	
558	559	KARNATAKA	Raichur	1928812	964511	964301	979769	903413	530373	373040	
559	560	KARNATAKA	Koppal	1389920	699926	689994	809085	654766	387974	266792	

	District_code	State_name	District_name	Population	Male	Female	Literate	Workers	Male_Workers	Female_Workers	Cultivator
560	561	KARNATAKA	Gadag	1064570	537147	527423	700177	495722	310412	185310	
561	562	KARNATAKA	Dharwad	1847023	937206	909817	1301664	784833	543776	241057	
562	563	KARNATAKA	Uttara Kannada	1437169	726256	710913	1081906	608526	430565	177961	
563	564	KARNATAKA	Haveri	1597668	819128	778540	1085443	730066	490731	239335	
564	565	KARNATAKA	Bellary	2452595	1236954	1215641	1421621	1116880	703258	413622	
565	566	KARNATAKA	Chitradurga	1659456	840843	818613	1087392	856587	513311	343276	
566	567	KARNATAKA	Davanagere	1945497	986400	959097	1308540	875207	585639	289568	
567	568	KARNATAKA	Shimoga	1752753	877415	875338	1263016	780598	534487	246111	
568	569	KARNATAKA	Udupi	1177361	562131	615230	926429	513241	335399	177842	
569	570	KARNATAKA	Chikmagalur	1137961	566622	571339	818345	565774	357889	207885	
570	571	KARNATAKA	Tumkur	2678980	1350594	1328386	1813391	1354646	837512	517134	
571	572	KARNATAKA	Bangalore	9621551	5022661	4598890	7512276	4246927	3115361	1131566	
572	573	KARNATAKA	Mandya	1805769	905085	900684	1149649	871408	575203	296205	
573	574	KARNATAKA	Hassan	1776421	883667	892754	1225256	903580	560452	343128	
574	575	KARNATAKA	Dakshina Kannada	2089649	1034714	1054935	1666323	997721	620903	376818	
575	576	KARNATAKA	Kodagu	554519	274608	279911	412877	278938	172100	106838	
576	577	KARNATAKA	Mysore	3001127	1511600	1489527	1962180	1314268	921803	392465	
577	578	KARNATAKA	Chamarajanagar	1020791	512231	508560	565279	481693	324326	157367	
578	579	KARNATAKA	Gulbarga	2566326	1301755	1264571	1427368	1087028	680001	407027	
579	580	KARNATAKA	Yadgir	1174271	590329	583942	510003	547696	317135	230561	
580	581	KARNATAKA	Kolar	1536401	776396	760005	1016219	717872	454048	263824	
581	582	KARNATAKA	Chikkaballapura	1255104	636437	618667	783222	639778	384452	255326	
582	583	KARNATAKA	Bangalore Rural	990923	509172	481751	688749	459891	315499	144392	
583	584	KARNATAKA	Ramanagara	1082636	548008	534628	674758	531459	344349	187110	
584	585	GOA	North Goa	818008	416677	401331	663060	327658	239125	88533	

	District_code	State_name	District_name	Population	Male	Female	Literate	Workers	Male_Workers	Female_Workers	Cultivator
585	586	GOA	South Goa	640537	322463	318074	502427	249590	180411	69179	
586	587	LAKSHADWEEP	Lakshadweep	64473	33123	31350	52553	18753	15318	3435	
587	588	KERALA	Kasaragod	1307375	628613	678762	1037492	462998	325095	137903	
588	589	KERALA	Kannur	2523003	1181446	1341557	2138434	824116	609377	214739	
589	590	KERALA	Wayanad	817420	401684	415736	645585	340077	228639	111438	
590	591	KERALA	Kozhikode	3086293	1470942	1615351	2615443	948981	752333	196648	
591	592	KERALA	Malappuram	4112920	1960328	2152592	3311315	1062424	898157	164267	
592	593	KERALA	Palakkad	2809934	1359478	1450456	2239492	1042340	746121	296219	
593	594	KERALA	Thrissur	3121200	1480763	1640437	2678548	1095727	789511	306216	
594	595	KERALA	Ernakulam	3282388	1619557	1662831	2855676	1249343	913249	336094	
595	596	KERALA	Idukki	1108974	552808	556166	923010	516363	331710	184653	
596	597	KERALA	Kottayam	1974551	968289	1006262	1749798	735735	530322	205413	
597	598	KERALA	Alappuzha	2127789	1013142	1114647	1852797	804471	536738	267733	
598	599	KERALA	Pathanamthitta	1197412	561716	635696	1062553	392794	281854	110940	
599	600	KERALA	Kollam	2635375	1246968	1388407	2240273	912025	644362	267663	
600	601	KERALA	Thiruvananthapuram	3301427	1581678	1719749	2785408	1231669	864101	367568	
601	602	TAMIL NADU	Thiruvallur	3728104	1876062	1852042	2791721	1538054	1103563	434491	
602	603	TAMIL NADU	Chennai	4646732	2335844	2310888	3776276	1817297	1369302	447995	
603	604	TAMIL NADU	Kancheepuram	3998252	2012958	1985294	3013382	1673814	1181308	492506	
604	605	TAMIL NADU	Vellore	3936331	1961688	1974643	2773928	1689330	1123874	565456	
605	606	TAMIL NADU	Tiruvannamalai	2464875	1235889	1228986	1626813	1238177	738995	499182	
606	607	TAMIL NADU	Viluppuram	3458873	1740819	1718054	2195776	1703249	1017383	685866	
607	608	TAMIL NADU	Salem	3482056	1781571	1700485	2285562	1694160	1083797	610363	
608	609	TAMIL NADU	Namakkal	1726601	869280	857321	1176131	898245	531463	366782	
609	610	TAMIL NADU	Erode	2251744	1129868	1121876	1492662	1195773	732083	463690	

	District_code	State_name	District_name	Population	Male	Female	Literate	Workers	Male_Workers	Female_Workers	Cultivator
610	611	TAMIL NADU	The Nilgiris	735394	360143	375251	569647	349974	212172	137802	
611	612	TAMIL NADU	Dindigul	2159775	1080938	1078837	1481834	1105155	665469	439686	
612	613	TAMIL NADU	Karur	1064493	528184	536309	727044	543298	329034	214264	
613	614	TAMIL NADU	Tiruchirappalli	2722290	1352284	1370006	2038981	1213979	789206	424773	
614	615	TAMIL NADU	Perambalur	565223	282157	283066	375823	299726	162639	137087	
615	616	TAMIL NADU	Ariyalur	754894	374703	380191	480604	359851	212547	147304	
616	617	TAMIL NADU	Cuddalore	2605914	1311697	1294217	1815281	1169880	749633	420247	
617	618	TAMIL NADU	Nagapattinam	1616450	798127	818323	1213008	671994	461174	210820	
618	619	TAMIL NADU	Thiruvavur	1264277	626693	637584	946471	540168	369853	170315	
619	620	TAMIL NADU	Thanjavur	2405890	1182416	1223474	1790998	974079	680483	293596	
620	621	TAMIL NADU	Pudukkottai	1618345	803188	815157	1110545	761693	471099	290594	
621	622	TAMIL NADU	Sivaganga	1339101	668672	670429	959744	620171	391305	228866	
622	623	TAMIL NADU	Madurai	3038252	1526475	1511777	2273430	1354632	902704	451928	
623	624	TAMIL NADU	Theni	1245899	625683	620216	870080	591642	368900	222742	
624	625	TAMIL NADU	Virudhunagar	1942288	967709	974579	1398788	950158	579111	371047	
625	626	TAMIL NADU	Ramanathapuram	1353445	682658	670787	978946	602977	392751	210226	
626	627	TAMIL NADU	Thoothukkudi	1750176	865021	885155	1349697	748095	503727	244368	
627	628	TAMIL NADU	Tirunelveli	3077233	1520912	1556321	2273457	1436454	876175	560279	
628	629	TAMIL NADU	Kanniyakumari	1870374	926345	944029	1548738	679620	524629	154991	
629	630	TAMIL NADU	Dharmapuri	1506843	774303	732540	917709	751170	446057	305113	
630	631	TAMIL NADU	Krishnagiri	1879809	960232	919577	1187958	877779	561634	316145	
631	632	TAMIL NADU	Coimbatore	3458045	1729297	1728748	2635907	1567950	1083125	484825	
632	633	TAMIL NADU	Tiruppur	2479052	1246159	1232893	1760566	1266137	819783	446354	
633	634	PONDICHERRY	Yanam	55626	27301	28325	39274	16760	14047	2713	
634	635	PONDICHERRY	PONDICHERRY	950289	468258	482031	726649	348105	256652	91453	

	District_code	State_name	District_name	Population	Male	Female	Literate	Workers	Male_Workers	Female_Workers	Cultivator
<b>635</b>	636	PONDICHERRY	Mahe	41816	19143	22673	36470	11802	9093	2709	
<b>636</b>	637	PONDICHERRY	Karaikal	200222	97809	102413	154916	68301	53139	15162	
<b>637</b>	638	ANDAMAN AND NICOBAR ISLANDS	Nicobars	36842	20727	16115	25332	17125	12714	4411	
<b>638</b>	639	ANDAMAN AND NICOBAR ISLANDS	North AND Middle Andaman	105597	54861	50736	78683	38579	30612	7967	
<b>639</b>	640	ANDAMAN AND NICOBAR ISLANDS	South Andaman	238142	127283	110859	190266	96831	77563	19268	

Show the records related with districts- Mumbai, Hyderabad, Pune.

```
In [9]: #df[df['col_name'].isin(['item_1','item_2'])]
```

```
In [10]: data.columns
```

```
Out[10]: Index(['District_code', 'State_name', 'District_name', 'Population', 'Male',
               'Female', 'Literate', 'Workers', 'Male_Workers', 'Female_Workers',
               'Cultivator_Workers', 'Agricultural_Workers', 'Household_Workers',
               'Hindus', 'Muslims', 'Christians', 'Sikhs', 'Buddhists', 'Jains',
               'Secondary_Education', 'Higher_Education', 'Graduate_Education',
               'Age_Group_0_29', 'Age_Group_30_49', 'Age_Group_50'],
              dtype='object')
```

```
In [11]: data.District_name
```

```
Out[11]: 0      Kupwara
          1      Badgam
          2  Leh(Ladakh)
          3      Kargil
          4      Punch
          ...
          635      Mahe
```



```

636          Karaikal
637          Nicobars
638  North  AND Middle Andaman
639          South Andaman
Name: District_name, Length: 640, dtype: object

```

```
In [16]: data['District_name'].isin(['Mumbai', 'Hyderabad', 'pune'])
```

```

Out[16]: 0      False
         1      False
         2      False
         3      False
         4      False
         ...
        635     False
        636     False
        637     False
        638     False
        639     False
Name: District_name, Length: 640, dtype: bool

```

```
In [17]: data[data['District_name'].isin(['Mumbai', 'Hyderabad', 'pune'])]
```

```

Out[17]:
   District_code  State_name District_name  Population   Male   Female  Literate  Workers  Male_Workers  Female_Workers  ...  Christians
518          519  MAHARASHTRA      Mumbai    3085411  1684608  1400803   2509022   1284396       1021009       263387  ...      84555
535          536    ANDHRA PRADESH    Hyderabad    3943323  2018575  1924748   2892155   1413297       1045585       367712  ...      87522

```

2 rows × 25 columns

## Calculate state-wise:

### A. Total no. population

```
In [18]: data.head(2)
```

Out[18]:

	District_code	State_name	District_name	Population	Male	Female	Literate	Workers	Male_Workers	Female_Workers	...	Christians	Sikhs
0	1	JAMMU AND KASHMIR	Kupwara	870354	474190	396164	439654	229064	190899	38165	...	1700	5600
1	2	JAMMU AND KASHMIR	Badgam	753745	398041	355704	335649	214866	162578	52288	...	1489	5559

2 rows × 25 columns



In [19]: `data.groupby('State_name').Population.sum()`

Out[19]:

State_name	
ANDAMAN AND NICOBAR ISLANDS	380581
ANDHRA PRADESH	84580777
ARUNACHAL PRADESH	1383727
ASSAM	31205576
BIHAR	104099452
CHANDIGARH	1055450
CHHATTISGARH	25545198
DADRA AND NAGAR HAVELI	343709
DAMAN AND DIU	243247
GOA	1458545
GUJARAT	60439692
HARYANA	25351462
HIMACHAL PRADESH	6864602
JAMMU AND KASHMIR	12541302
JHARKHAND	32988134
KARNATAKA	61095297
KERALA	33406061
LAKSHADWEEP	64473
MADHYA PRADESH	72626809
MAHARASHTRA	112374333
MANIPUR	2855794
MEGHALAYA	2966889
MIZORAM	1097206
NAGALAND	1978502
NCT OF DELHI	16787941
ORISSA	41974218
PONDICHERRY	1247953

```
PUNJAB                27743338
RAJASTHAN             68548437
SIKKIM                610577
TAMIL NADU           72147030
TRIPURA              3673917
UTTAR PRADESH        199812341
UTTARAKHAND          10086292
WEST BENGAL           91276115
Name: Population, dtype: int64
```

```
In [21]: data.groupby('State_name').Population.sum().sort_values()
```

```
Out[21]: State_name
LAKSHADWEEP                64473
DAMAN AND DIU              243247
DADRA AND NAGAR HAVELI     343709
ANDAMAN AND NICOBAR ISLANDS 380581
SIKKIM                     610577
CHANDIGARH                1055450
MIZORAM                   1097206
PONDICHERRY               1247953
ARUNACHAL PRADESH         1383727
GOA                       1458545
NAGALAND                  1978502
MANIPUR                   2855794
MEGHALAYA                 2966889
TRIPURA                  3673917
HIMACHAL PRADESH          6864602
UTTARAKHAND              10086292
JAMMU AND KASHMIR         12541302
NCT OF DELHI              16787941
HARYANA                   25351462
CHHATTISGARH             25545198
PUNJAB                    27743338
ASSAM                     31205576
JHARKHAND                 32988134
KERALA                    33406061
ORISSA                    41974218
GUJARAT                   60439692
KARNATAKA                 61095297
RAJASTHAN                 68548437
TAMIL NADU               72147030
MADHYA PRADESH            72626809
ANDHRA PRADESH            84580777
WEST BENGAL               91276115
```

```
BIHAR                104099452
MAHARASHTRA          112374333
UTTAR PRADESH        199812341
Name: Population, dtype: int64
```

```
In [22]: data.groupby('State_name').Population.sum().sort_values(ascending=False)
```

```
Out[22]: State_name
UTTAR PRADESH        199812341
MAHARASHTRA          112374333
BIHAR                104099452
WEST BENGAL          91276115
ANDHRA PRADESH        84580777
MADHYA PRADESH        72626809
TAMIL NADU           72147030
RAJASTHAN             68548437
KARNATAKA             61095297
GUJARAT              60439692
ORISSA               41974218
KERALA               33406061
JHARKHAND            32988134
ASSAM                31205576
PUNJAB              27743338
CHHATTISGARH         25545198
HARYANA              25351462
NCT OF DELHI         16787941
JAMMU AND KASHMIR    12541302
UTTARAKHAND          10086292
HIMACHAL PRADESH     6864602
TRIPURA             3673917
MEGHALAYA            2966889
MANIPUR              2855794
NAGALAND             1978502
GOA                  1458545
ARUNACHAL PRADESH    1383727
PONDICHERRY          1247953
MIZORAM              1097206
CHANDIGARH          1055450
SIKKIM               610577
ANDAMAN AND NICOBAR ISLANDS 380581
DADRA AND NAGAR HAVELI 343709
DAMAN AND DIU        243247
LAKSHADWEEP          64473
Name: Population, dtype: int64
```

## B. Total no. of Population with different religions

```
In [23]: data.columns
```

```
Out[23]: Index(['District_code', 'State_name', 'District_name', 'Population', 'Male',  
              'Female', 'Literate', 'Workers', 'Male_Workers', 'Female_Workers',  
              'Cultivator_Workers', 'Agricultural_Workers', 'Household_Workers',  
              'Hindus', 'Muslims', 'Christians', 'Sikhs', 'Buddhists', 'Jains',  
              'Secondary_Education', 'Higher_Education', 'Graduate_Education',  
              'Age_Group_0_29', 'Age_Group_30_49', 'Age_Group_50'],  
             dtype='object')
```

```
In [24]: data.head(2)
```

```
Out[24]:
```

	District_code	State_name	District_name	Population	Male	Female	Literate	Workers	Male_Workers	Female_Workers	...	Christians	Sikhs
0	1	JAMMU AND KASHMIR	Kupwara	870354	474190	396164	439654	229064	190899	38165	...	1700	5600
1	2	JAMMU AND KASHMIR	Badgam	753745	398041	355704	335649	214866	162578	52288	...	1489	5559

2 rows × 25 columns



```
In [28]: data.dtypes
```

```
Out[28]: District_code      int64  
State_name      object  
District_name    object  
Population      int64  
Male            int64  
Female          int64  
Literate        int64  
Workers         int64  
Male_Workers    int64  
Female_Workers  int64  
Cultivator_Workers  int64  
Agricultural_Workers  int64  
Household_Workers  int64
```

```
Hindus          int64
Muslims         int64
Christians      int64
Sikhs           int64
Buddhists       int64
Jains           int64
Secondary_Education int64
Higher_Education int64
Graduate_Education int64
Age_Group_0_29  int64
Age_Group_30_49 int64
Age_Group_50    int64
dtype: object
```

```
In [33]: data.groupby('State_name')['Hindus', 'Muslims', 'Christians', 'Sikhs', 'Buddhists', 'Jains']
```

```
<ipython-input-33-a6de278efaf5>:1: FutureWarning: Indexing with multiple keys (implicitly converted to a tuple of key
s) will be deprecated, use a list instead.
```

```
data.groupby('State_name')['Hindus', 'Muslims', 'Christians', 'Sikhs', 'Buddhists', 'Jains']
```

```
Out[33]: <pandas.core.groupby.generic.DataFrameGroupBy object at 0x0000009924DC9250>
```

```
In [34]: data.groupby('State_name')['Hindus', 'Muslims', 'Christians', 'Sikhs', 'Buddhists', 'Jains'].sum()
```

```
<ipython-input-34-50cb020e91cf>:1: FutureWarning: Indexing with multiple keys (implicitly converted to a tuple of key
s) will be deprecated, use a list instead.
```

```
data.groupby('State_name')['Hindus', 'Muslims', 'Christians', 'Sikhs', 'Buddhists', 'Jains'].sum()
```

```
Out[34]:
```

	Hindus	Muslims	Christians	Sikhs	Buddhists	Jains
State_name						
ANDAMAN AND NICOBAR ISLANDS	264296	32413	80984	1286	338	31
ANDHRA PRADESH	74824149	8082412	1129784	40244	36692	53849
ARUNACHAL PRADESH	401876	27045	418732	3287	162815	771
ASSAM	19180759	10679345	1165867	20672	54993	25949
BIHAR	86078686	17557809	129247	23779	25453	18914
CHANDIGARH	852574	51447	8720	138329	1160	1960
CHHATTISGARH	23819789	514998	490542	70036	70467	61510
DADRA AND NAGAR HAVELI	322857	12922	5113	217	634	1186

	Hindus	Muslims	Christians	Sikhs	Buddhists	Jains
State_name						
DAMAN AND DIU	220150	19277	2820	172	217	287
GOA	963877	121564	366130	1473	1095	1109
GUJARAT	53533988	5846761	316178	58246	30483	579654
HARYANA	22171128	1781342	50353	1243752	7514	52613
HIMACHAL PRADESH	6532765	149881	12646	79896	78659	1805
JAMMU AND KASHMIR	3566674	8567485	35631	234848	112584	2490
JHARKHAND	22376051	4793994	1418608	71422	8956	14974
KARNATAKA	51317472	7893065	1142647	28773	95710	440280
KERALA	18282492	8873472	6141269	3814	4752	4489
LAKSHADWEEP	1788	62268	317	8	10	11
MADHYA PRADESH	66007121	4774695	213282	151412	216052	567028
MAHARASHTRA	89703057	12971152	1080073	223247	6531200	1400349
MANIPUR	1181876	239836	1179043	1527	7084	1692
MEGHALAYA	342078	130399	2213027	3045	9864	627
MIZORAM	30136	14832	956331	286	93411	376
NAGALAND	173054	48963	1739651	1890	6759	2655
NCT OF DELHI	13712100	2158684	146093	570581	18449	166231
ORISSA	39300341	911670	1161708	21991	13852	9420
PONDICHERRY	1089409	75556	78550	297	451	1400
PUNJAB	10678138	535489	348230	16004754	33237	45040
RAJASTHAN	60657103	6215377	96430	872930	12185	622023
SIKKIM	352662	9867	60522	1868	167216	314
TAMIL NADU	63188168	4229479	4418331	14601	11186	89265
TRIPURA	3063903	316042	159882	1070	125385	860

	Hindus	Muslims	Christians	Sikhs	Buddhists	Jains
State_name						
UTTAR PRADESH	159312654	38483967	356448	643500	206285	213267
UTTARAKHAND	8368636	1406825	37781	236340	14926	9183
WEST BENGAL	64385546	24654825	658618	63523	282898	60141

In [40]: `data.groupby('State_name')['Hindus', 'Muslims', 'Christians', 'Sikhs', 'Buddhists', 'Jains'].sum().sort_values(by='Hi`

<ipython-input-40-7b084a803f06>:1: FutureWarning: Indexing with multiple keys (implicitly converted to a tuple of keys) will be deprecated, use a list instead.  
`data.groupby('State_name')['Hindus', 'Muslims', 'Christians', 'Sikhs', 'Buddhists', 'Jains'].sum().sort_values(by='Hindus')`

Out[40]:

	Hindus	Muslims	Christians	Sikhs	Buddhists	Jains
State_name						
LAKSHADWEEP	1788	62268	317	8	10	11
MIZORAM	30136	14832	956331	286	93411	376
NAGALAND	173054	48963	1739651	1890	6759	2655
DAMAN AND DIU	220150	19277	2820	172	217	287
ANDAMAN AND NICOBAR ISLANDS	264296	32413	80984	1286	338	31
DADRA AND NAGAR HAVELI	322857	12922	5113	217	634	1186
MEGHALAYA	342078	130399	2213027	3045	9864	627
SIKKIM	352662	9867	60522	1868	167216	314
ARUNACHAL PRADESH	401876	27045	418732	3287	162815	771
CHANDIGARH	852574	51447	8720	138329	1160	1960
GOA	963877	121564	366130	1473	1095	1109
PONDICHERRY	1089409	75556	78550	297	451	1400
MANIPUR	1181876	239836	1179043	1527	7084	1692
TRIPURA	3063903	316042	159882	1070	125385	860



	Hindus	Muslims	Christians	Sikhs	Buddhists	Jains
State_name						
JAMMU AND KASHMIR	3566674	8567485	35631	234848	112584	2490
HIMACHAL PRADESH	6532765	149881	12646	79896	78659	1805
UTTARAKHAND	8368636	1406825	37781	236340	14926	9183
PUNJAB	10678138	535489	348230	16004754	33237	45040
NCT OF DELHI	13712100	2158684	146093	570581	18449	166231
KERALA	18282492	8873472	6141269	3814	4752	4489
ASSAM	19180759	10679345	1165867	20672	54993	25949
HARYANA	22171128	1781342	50353	1243752	7514	52613
JHARKHAND	22376051	4793994	1418608	71422	8956	14974
CHHATTISGARH	23819789	514998	490542	70036	70467	61510
ORISSA	39300341	911670	1161708	21991	13852	9420
KARNATAKA	51317472	7893065	1142647	28773	95710	440280
GUJARAT	53533988	5846761	316178	58246	30483	579654
RAJASTHAN	60657103	6215377	96430	872930	12185	622023
TAMIL NADU	63188168	4229479	4418331	14601	11186	89265
WEST BENGAL	64385546	24654825	658618	63523	282898	60141
MADHYA PRADESH	66007121	4774695	213282	151412	216052	567028
ANDHRA PRADESH	74824149	8082412	1129784	40244	36692	53849
BIHAR	86078686	17557809	129247	23779	25453	18914
MAHARASHTRA	89703057	12971152	1080073	223247	6531200	1400349
UTTAR PRADESH	159312654	38483967	356448	643500	206285	213267

How many female workers were there in Karnataka state?

```
In [41]: data.head(2)
```

```
Out[41]:
```

	District_code	State_name	District_name	Population	Male	Female	Literate	Workers	Male_Workers	Female_Workers	...	Christians	Sikhs
0	1	JAMMU AND KASHMIR	Kupwara	870354	474190	396164	439654	229064	190899	38165	...	1700	5600
1	2	JAMMU AND KASHMIR	Badgam	753745	398041	355704	335649	214866	162578	52288	...	1489	5559

2 rows × 25 columns



```
In [42]: data.State_name
```

```
Out[42]:
```

0	JAMMU AND KASHMIR
1	JAMMU AND KASHMIR
2	JAMMU AND KASHMIR
3	JAMMU AND KASHMIR
4	JAMMU AND KASHMIR
...	
635	PONDICHERRY
636	PONDICHERRY
637	ANDAMAN AND NICOBAR ISLANDS
638	ANDAMAN AND NICOBAR ISLANDS
639	ANDAMAN AND NICOBAR ISLANDS

Name: State\_name, Length: 640, dtype: object

```
In [43]: data.State_name=='KARNATAKA'
```

```
Out[43]:
```

0	False
1	False
2	False
3	False
4	False
...	
635	False
636	False
637	False
638	False

```
639     False
Name: State_name, Length: 640, dtype: bool
```

```
In [45]: data[data.State_name=='KARNATAKA']['Female_Workers']
```

```
Out[45]: 554      733246
555      306506
556      347611
557      243558
558      373040
559      266792
560      185310
561      241057
562      177961
563      239335
564      413622
565      343276
566      289568
567      246111
568      177842
569      207885
570      517134
571     1131566
572      296205
573      343128
574      376818
575      106838
576      392465
577      157367
578      407027
579      230561
580      263824
581      255326
582      144392
583      187110
Name: Female_Workers, dtype: int64
```

```
In [46]: data[data.State_name=='KARNATAKA']['Female_Workers'].sum()
```

```
Out[46]: 9602481
```

## How to set a column as index of the dataframe?

```
In [47]: data.set_index('District_code')
```

Out[47]:

	State_name	District_name	Population	Male	Female	Literate	Workers	Male_Workers	Female_Workers	Cultivator_Workers	...
District_code											
1	JAMMU AND KASHMIR	Kupwara	870354	474190	396164	439654	229064	190899	38165	34680	...
2	JAMMU AND KASHMIR	Badgam	753745	398041	355704	335649	214866	162578	52288	55299	...
3	JAMMU AND KASHMIR	Leh(Ladakh)	133487	78971	54516	93770	75079	53265	21814	20869	...
4	JAMMU AND KASHMIR	Kargil	140802	77785	63017	86236	51873	39839	12034	8266	...
5	JAMMU AND KASHMIR	Punch	476835	251899	224936	261724	161393	117677	43716	54264	...
...	...	...	...	...	...	...	...	...	...	...	...
636	PONDICHERRY	Mahe	41816	19143	22673	36470	11802	9093	2709	43	...
637	PONDICHERRY	Karaikal	200222	97809	102413	154916	68301	53139	15162	2372	...
638	ANDAMAN AND NICOBAR ISLANDS	Nicobars	36842	20727	16115	25332	17125	12714	4411	322	...
639	ANDAMAN AND NICOBAR ISLANDS	North AND Middle Andaman	105597	54861	50736	78683	38579	30612	7967	10727	...
640	ANDAMAN AND NICOBAR ISLANDS	South Andaman	238142	127283	110859	190266	96831	77563	19268	5518	...

640 rows × 24 columns



Add a suffix to the coulumn names.

```
In [48]: data.head(2)
```

Out[48]:	District_code	State_name	District_name	Population	Male	Female	Literate	Workers	Male_Workers	Female_Workers	...	Christians	Sikhs
0	1	JAMMU AND KASHMIR	Kupwara	870354	474190	396164	439654	229064	190899	38165	...	1700	5600
1	2	JAMMU AND KASHMIR	Badgam	753745	398041	355704	335649	214866	162578	52288	...	1489	5559

2 rows × 25 columns




```
In [49]: data.add_suffix('_Ritesh')
```

Out[49]:	District_code_Ritesh	State_name_Ritesh	District_name_Ritesh	Population_Ritesh	Male_Ritesh	Female_Ritesh	Literate_Ritesh	Workers_Ritesh
0	1	JAMMU AND KASHMIR	Kupwara	870354	474190	396164	439654	229064
1	2	JAMMU AND KASHMIR	Badgam	753745	398041	355704	335649	214866
2	3	JAMMU AND KASHMIR	Leh(Ladakh)	133487	78971	54516	93770	75079
3	4	JAMMU AND KASHMIR	Kargil	140802	77785	63017	86236	51873
4	5	JAMMU AND KASHMIR	Punch	476835	251899	224936	261724	161393
...	...	...	...	...	...	...	...	...
635	636	PONDICHERRY	Mahe	41816	19143	22673	36470	11802
636	637	PONDICHERRY	Karaikal	200222	97809	102413	154916	68301
637	638	ANDAMAN AND NICOBAR ISLANDS	Nicobars	36842	20727	16115	25332	17125
638	639	ANDAMAN AND NICOBAR ISLANDS	North AND Middle Andaman	105597	54861	50736	78683	38579

	District_code_Ritesh	State_name_Ritesh	District_name_Ritesh	Population_Ritesh	Male_Ritesh	Female_Ritesh	Literate_Ritesh	Workers_Ritesh
639	640	ANDAMAN AND NICOBAR ISLANDS	South Andaman	238142	127283	110859	190266	96831

640 rows × 25 columns




## Add a prefix to the column names.

In [50]: `data.head(2)`

	District_code	State_name	District_name	Population	Male	Female	Literate	Workers	Male_Workers	Female_Workers	...	Christians	Sikhs
0	1	JAMMU AND KASHMIR	Kupwara	870354	474190	396164	439654	229064	190899	38165	...	1700	5600
1	2	JAMMU AND KASHMIR	Badgam	753745	398041	355704	335649	214866	162578	52288	...	1489	5559

2 rows × 25 columns




In [51]: `data.add_prefix('Gupta_')`

	Gupta_District_code	Gupta_State_name	Gupta_District_name	Gupta_Population	Gupta_Male	Gupta_Female	Gupta_Literate	Gupta_Workers	G
0	1	JAMMU AND KASHMIR	Kupwara	870354	474190	396164	439654	229064	
1	2	JAMMU AND KASHMIR	Badgam	753745	398041	355704	335649	214866	
2	3	JAMMU AND KASHMIR	Leh(Ladakh)	133487	78971	54516	93770	75079	
3	4	JAMMU AND KASHMIR	Kargil	140802	77785	63017	86236	51873	

	Gupta_District_code	Gupta_State_name	Gupta_District_name	Gupta_Population	Gupta_Male	Gupta_Female	Gupta_Literate	Gupta_Workers	G
4	5	JAMMU AND KASHMIR	Punch	476835	251899	224936	261724	161393	
...	...	...	...	...	...	...	...	...	
635	636	PONDICHERRY	Mahe	41816	19143	22673	36470	11802	
636	637	PONDICHERRY	Karaikal	200222	97809	102413	154916	68301	
637	638	ANDAMAN AND NICOBAR ISLANDS	Nicobars	36842	20727	16115	25332	17125	
638	639	ANDAMAN AND NICOBAR ISLANDS	North AND Middle Andaman	105597	54861	50736	78683	38579	
639	640	ANDAMAN AND NICOBAR ISLANDS	South Andaman	238142	127283	110859	190266	96831	

640 rows × 25 columns



```
In [52]: # For permanent data
data=data.add_prefix('Gupta_')
```

In [ ]: