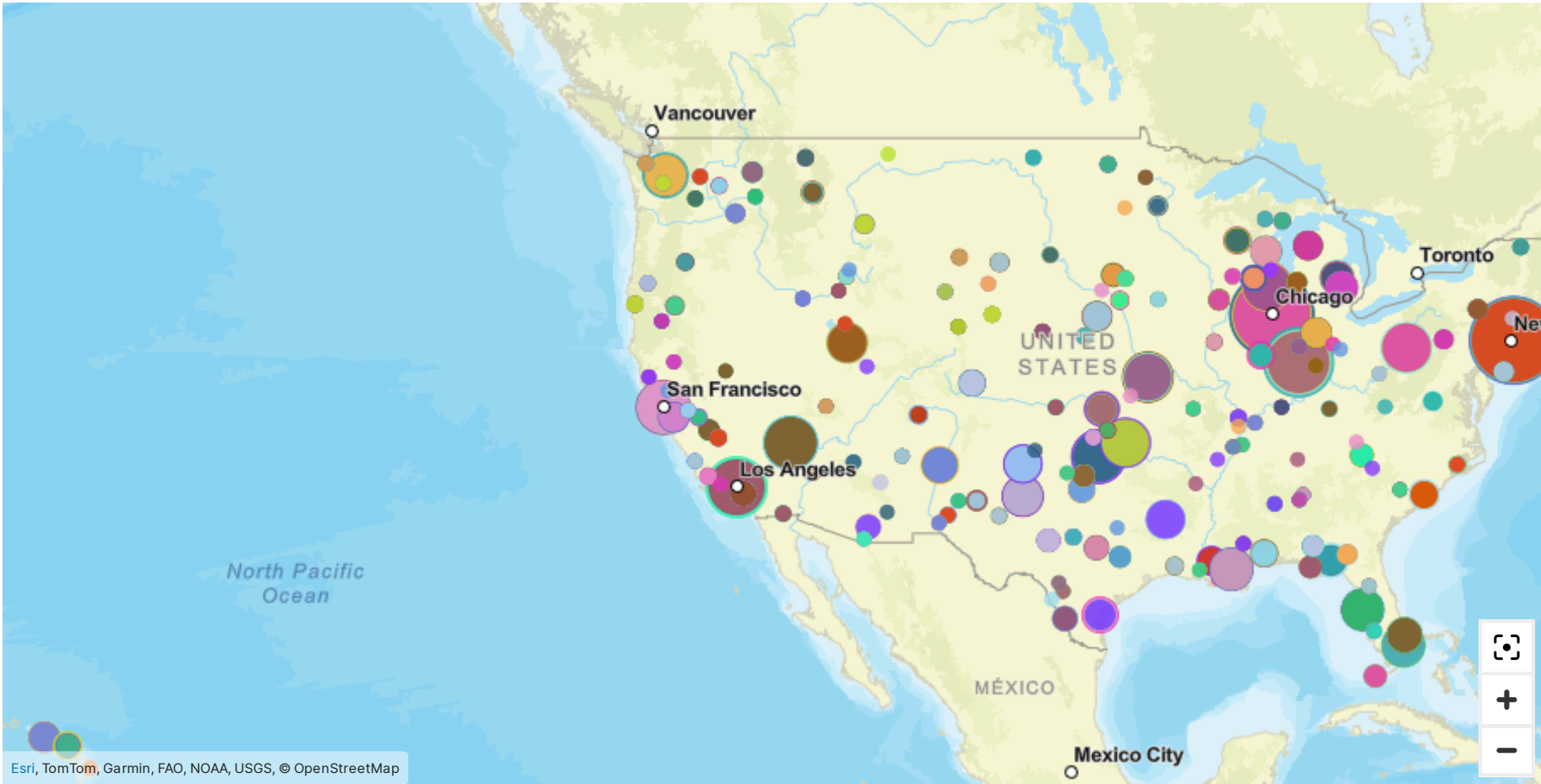


FLIGHT ROUTES AND DESTINATION WITH LAT AND LONG VISUALIZATION CHART

GEOSPACIAL VISUALS - SECTION 2

ORIGIN AIRPORT MAP

SHOWING TOP 437 IN ORIGIN_CITY AND TOP 575 IN ORG_AIRPORT_LONG



DESTINATION AIRPORTS WITH POPULATION

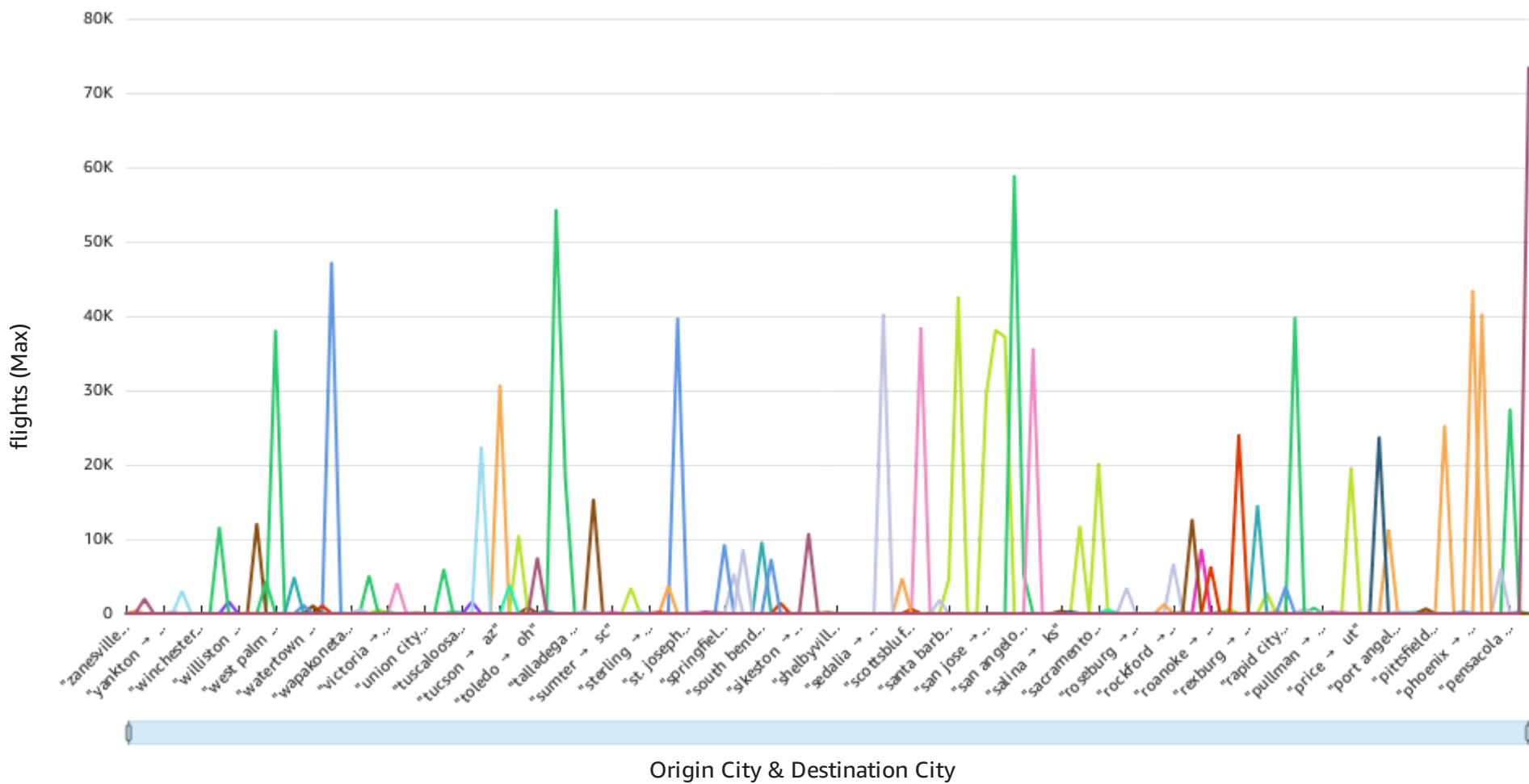
SHOWING TOP 51 IN DESTINATION_CITY AND TOP 221 IN DEST_AIRPORT_LONG



ROUTE ANALYTICS - VISUAL SECTION 1

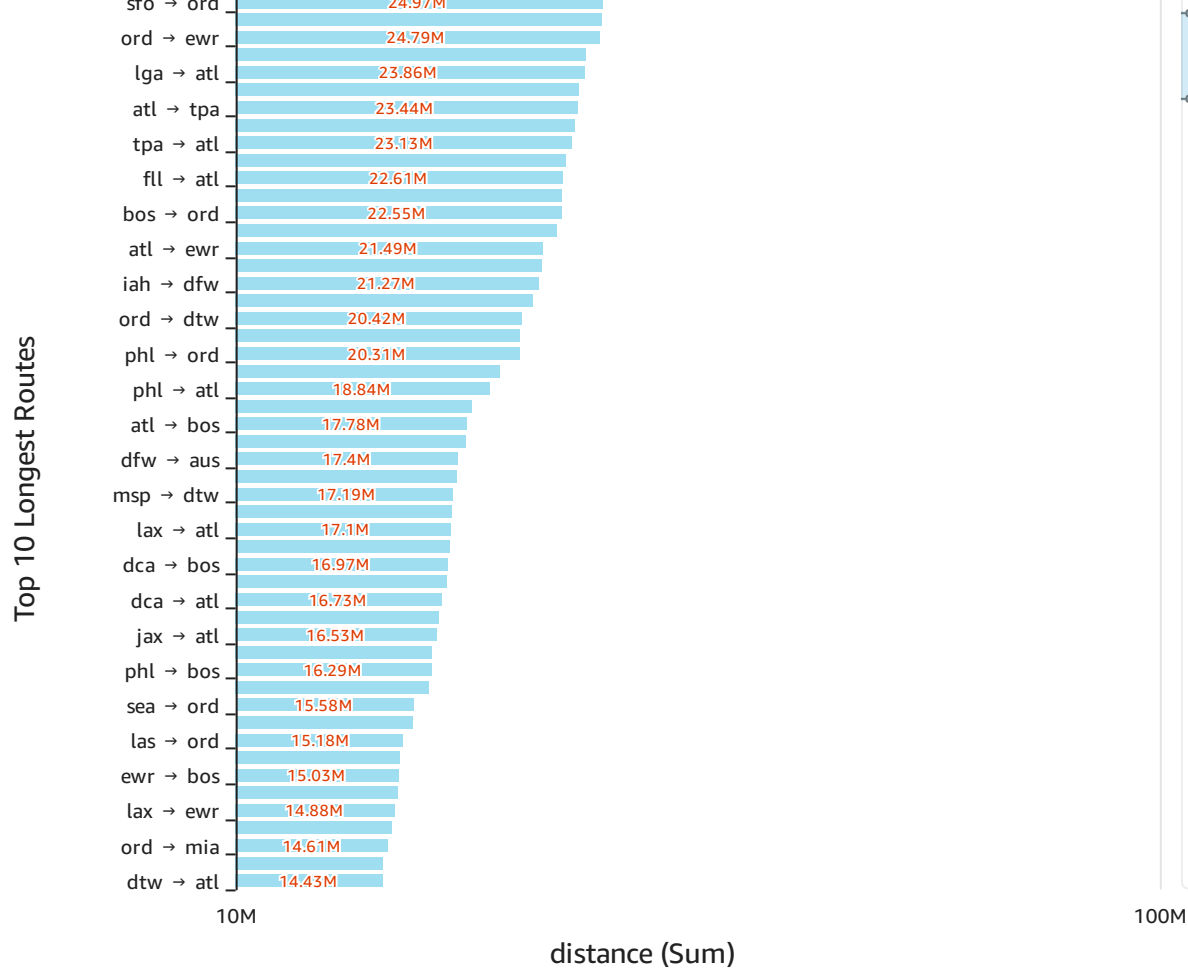
MAX NO. OF FLIGHTS FROM DEPARTURE TO ARRIVAL CITIES BY TOTAL FLIGHTS IN DESTINATION(CITY)

SHOWING TOP 150 IN ORIGIN CITY & DESTINATION CITY AND BOTTOM 25 IN DESTINATION_CITY



TOP 10 LONGEST ROUTES OF FLIGHTS BY DISTANCE

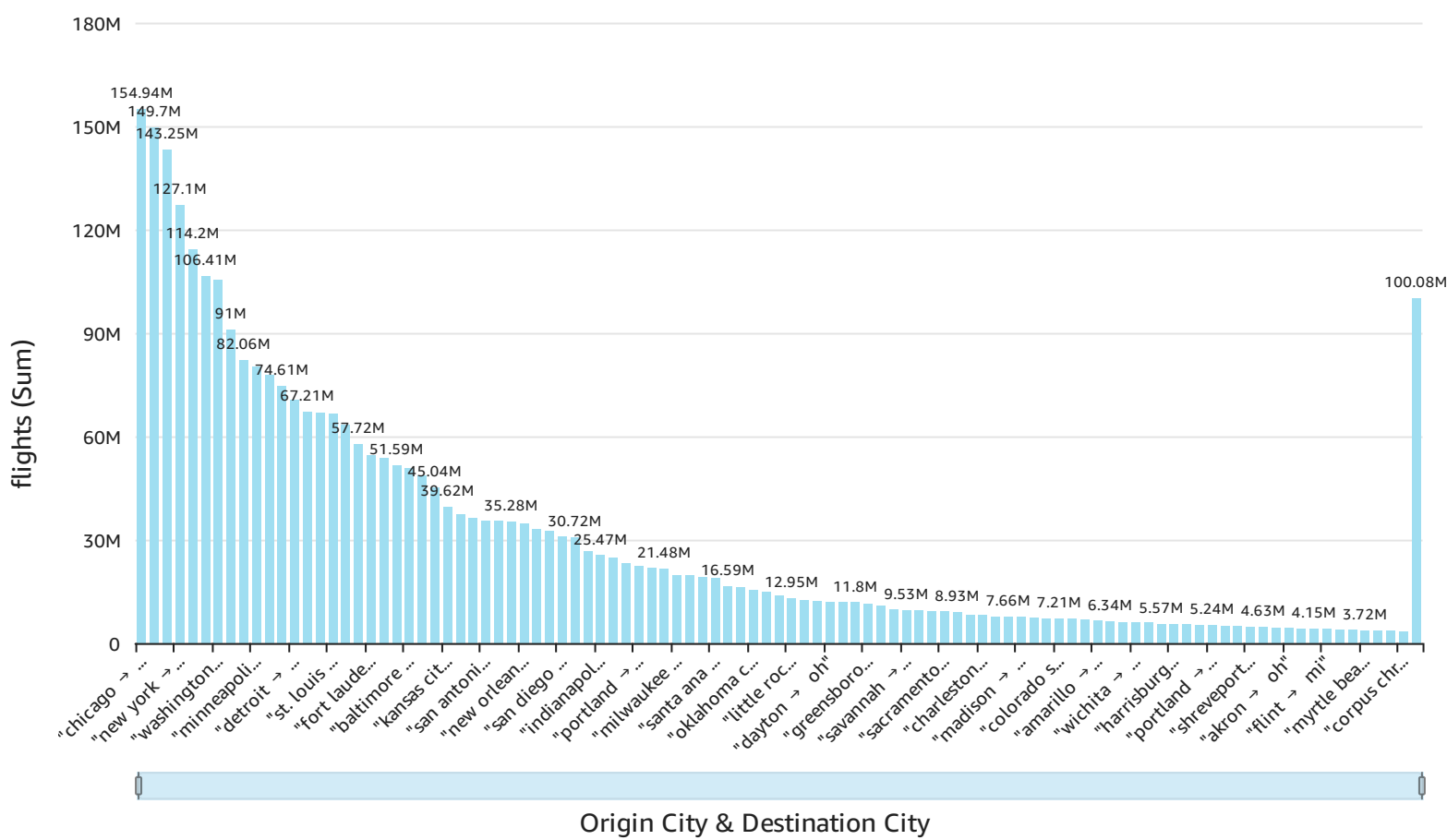
SHOWING TOP 500 IN TOP 10 LONGEST ROUTES



VOLUME KPIS - SECTION 3

FLIGHTS PER ROUTES

SHOWING TOP 100 IN ORIGIN CITY & DESTINATION CITY



HEAT MAP FOR ORIGIN AIRPORT AND DESTINATION BY TOTAL FLIGHTS

SHOWING TOP 50 IN DESTINATION_AIRPORT AND BOTTOM 50 IN ORIGIN_AIRPORT

