



ASSAM FLOODS



Legend



ORIGIN = "Image courtesy of the U.S. Geological Survey"

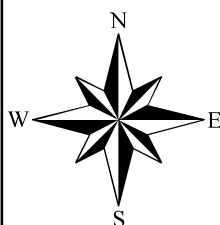
SATELLITE= landsat 8

IMAGE ACQUIRED DATE = 2020-06-02

AUTHOR = Riyaz Khan

PUBLISH DATE = 2020-07-01

**COORDINATE SYSTEM = WGS 1984 UTM
Zone 46N**



0 10 20 40 Kilometers