





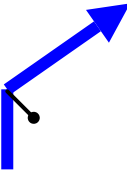
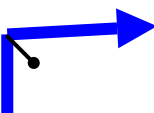
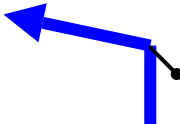


--


4 Kilometers	
8 Waypoints	
4 Fuel Range	

START 35°01.993'S 138°44.817'E	FINISH 35°00.729'S 138°44.622'E
---	--

<p style="text-align: center;">WARNING!!!</p> <p>THIS ROUTE MAY BE DANGEROUS. FOLLOW THIS ROUTE AT YOUR OWN RISK.</p> <p>Conditions change over time. Route leads to remote areas many miles from help. This is not a "closed" course. The route crosses and travels on public roads and highways where other vehicles, pedestrians, and animals may be present. Some hazards are identified here, for illustration purposes only, but most hazards are not identified or marked. Information provided is approximate, and should not be considered precise. Obey all laws and use caution at all times. If signs, maps, or other indicators suggest the route travels into closed, illegal, private property, or otherwise restricted areas, this roadbook should not be followed into such areas.</p> <p>RALLY NAVIGATOR IS NOT RESPONSIBLE FOR THE ACCURACY OR SAFETY OF THIS ROUTE.</p>
--

<p style="text-align: center;">FOR PERSONAL USE ONLY rog.sau@gmail.com NOT FOR COMMERCIAL USE</p>

PAGE 1		KM TOTAL: 4	
0,00			
0,00 ↓ 1		153°	35°01.993'S 138°44.817'E
0,13			
0,13 ↓ 2		264°	35°02.053'S 138°44.855'E
0,26			
0,13 ↓ 3		319°	35°02.061'S 138°44.769'E
0,52			
0,26 ↓ 4		46°	35°01.953'S 138°44.656'E
1,87			
1,35 ↓ 5		328°	35°01.448'S 138°45.294'E
2,74			
0,87 ↓ 6		357°	35°01.048'S 138°44.988'E
3,51			
0,77 ↓ 7		250°	35°00.631'S 138°44.958'E
PROXIMA NOTA PROCH NOTE NEXT NOTE		0,54	

PAGE 2			KM TOTAL: 4	
4,05				
0,54	8	250°		35°00.729'S 138°44.622'E

4 Km	8 Waypoints	4 Km Fuel Range
START 35°01.993'S 138°44.817'E		FINISH 35°00.729'S 138°44.622'E

POWERED BY




















































































WWW.RALLYNAVIGATOR.COM






































5.14 LEXIQUE ROAD BOOK FIA

Seuls les symboles suivants doivent être utilisés. Les symboles nouveaux ou supplémentaires doivent être approuvés par la FIA.

5.14 FIA ROAD BOOK LEXICON

Only the following symbols must be used. New or additional symbols must be approved by the FIA.

TRACKS	WAYPOINTS	ON TRACK	SYMBOLS
 Tarmac road	 Masked WP	 Bump	 Fence
 Track Piste	 Control WP	 Dip hole	 Barbed fence
 Off track (HP)	 Security WP	 Compression	 Rail road
 Low visible track / traces	 Navigation WP	 Ditch	 Hole
P Track Piste	 Precise WP	 Summit	 Collapse, ditch, ravine, etc.
PP Principal track/ piste	 Visible WP	 Above bridge	 Ruts
RO Road	 Eclipse WP	 Under bridge	 Twisty / sinuous
P// Parallel track/piste	 Waypoint number	 Step up	 Bumpy / broken
HP Off track Sight driving!	CONTROLS	 Step down	 Bumpy
HP Off track forbidden	 DSS Start Selective Section	 Up hill Down hill	 Lateral inclination
FPP Follow principal track/piste	 ASS Arrival Selective Section	 Cut danger	 Post
FRO Follow road	 CP Check point	 Right or Left over crest	 Electric pole
SA Sandy	 DN / FN Start/Finish Neutralisation	 Fence gate	 Electric line
GV Gravel	 DN Start neutralisation with speed limit	 Fence with cattle gate	 High voltage tower
SAFETY	 DT / FT Start/Finish Transfer	 Wall gate	 Antenna
 Danger Level 1	 DT Start transfer with speed limit	 Wading / water cross	 Well
 Danger Level 2	 T:25 Neut./transfer max. time allowed	 Concrete pass	 Tanks
 Danger Level 3	 Waiting for restart	CAPS	 Barrels
 Global danger in the note	 Stop for restart	 CAP Exit cap	 Notable elements
 DZ 40 Start Speed limit	 CHG/SSV Fuel zone with authorized cat.	 CAP Average cap	 Tires
 FZ 40 Finish Speed limit	 Time control	 CAP Calculated cap (only HP)	 Sign posts
 Stop	 Assistance Service	 OBLIC Cap that turns	 Restricted/protec- ted area
 Important	 Tyre marking zone		 Buildings / houses
 25.25 Red line under km = danger 2 in the note	 End zone		 Church / mosque

SYMBOLS	SYMBOLS	ABBREVIATIONS	ABBREVIATIONS
 Ruine / abandoned	 Small wadi	VG Vegetation	EFF Collapsed
 Fort / castle	 Large wadi	L/R Left and Right	ORN Ruts
 Cemetery	 Sandy wadi	R/L Right and Left	BAD Bad
 Village	 River (water)	onL On left	RP Rejoin
 Bivouac	 Lake / puddle	onR On right	BTW Between
 Tunnel	 Plain / chott	kpL Keep to the left	MODIF Modification from Opening Car
 Pipeline	 Towards / direction	kpR Keep to the right	NEW NOTE New note from Opening Car
 Wall	 Road works	kpS Keep straight	BIG SMALL FOLLOW Written as text (English)
 Native / local camp	 Reset / recal trip	-V Less visible*	
 Petrol station & type of fuel	 Distance	±V More/less visible	
 Monument	DUNES / SAND	ALT Alternance	
 Animals individual	 Sandy plain	/ During	
 Animals	 Big bowl "cuvette"	IN In / into	
 Cairn	 Sand spit	ET And / next	
 Rocks	 Dune	A At	
 Mountain	 Broken dune	CX Stone / stony	
 Tree	 Dunes	E3 Narrow*	
 Palm tree	DN Dune	Q^T Quit / leave*	
 Camel grass	DNX Many dunes	TJS Always	
 Vegetation	DNT Small dune "dunette"	NBX Many	
 Slope	L1 L2 L3 Dunes difficulty level	IMP Imperative	

* In red in the diagram box and black in the description box
* En rouge dans la case diagramme et en noir dans la case description

Road book lexicon icons are provided by rallynavigator.com