
Heritage Sites of India




— Visual language model tour —
guide

Data Collection

World Heritage Sites [\[edit \]](#)

UNESCO lists sites under [ten criteria](#); each entry must meet at least one of the criteria. Criteria i through vi are cultural, and vii through x are natural.^[7]

* Transnational site

Site	Image	Location (state)	Year listed	UNESCO data	Description
Ajanta Caves		Maharashtra	1983	242; i, ii, iii, vi (cultural)	The caves at Ajanta represent a collection of Buddhist art from two periods. The first monuments date to the 2nd and 1st centuries BCE and were created by the followers of Theravada Buddhism. Further monuments were added in the 5th and 6th centuries CE, during the Vakataka dynasty , by the followers of Mahayana Buddhism. The monuments are masterpieces of Buddhist art and exerted strong artistic influence in India and the broader region, especially in Java . ^[8]
Ellora Caves		Maharashtra	1983	243; i, iii, vi (cultural)	The Ellora Caves comprise 34 temples and monasteries that were cut into a 2 km (1.2 mi) long basalt cliff between the 7th and 11th centuries. As they were built by followers of Buddhism , Hinduism , and Jainism , they illustrate the religious tolerance of the period when they were constructed. The largest temple is the Kailasa Temple (pictured), which is elaborately decorated with sculptures and paintings. ^[9]
Agra Fort		Uttar Pradesh	1983	251; iii (cultural)	Agra Fort is a 16th-century Mughal imperial fortress in Agra . It got its present layout under the Emperor Akbar . The complex contains several palaces (Jahangiri Mahal pictured), audience halls, and two mosques. Stylistically, it

HTML Formatter

Free online tool to format an ugly HTML code, making it readable and pretty, with the proper indentation.

Autodetect

HTML

XML

CSS

JavaScript

PHP

JSON

```
1 <tr>
2   <th scope="row"><a href="/wiki/List_of_temples_in_Bishnupur" title="List of temples in Bishnupur">Temples at Bishnupur</a>, We
3   <td>
4     <span typeof="mw:File">
5       <a href="/wiki/File:Jor_Bangla_Temple_Arnab_Dutta_2011.JPG" class="mw-file-description">|
6         
20        </a>
21      </span>
22    </td>
23    <td><a href="/wiki/West_Bengal" title="West Bengal">West Bengal</a></td>
24    <td>1998</td>
25    <td>(cultural)</td>
26    <td>
27      The terracotta temples built by <a href="/wiki/Malla_(tribe)" title="Malla (tribe)">Malla</a> rulers date to the 17th cent
28      characteristic sloping roofs. The Jor Bangle temple, from 1655, is pictured.<sup id="cite_ref-56" class="reference"><a href=
29    </td>
30 </tr>
```

JSON Format of the Dataset

```
{
  "title": "Sun Temple, Kon\u00e2rak",
  "alt": "A large Hindu temple in stone",
  "src": "///upload.wikimedia.org/wikipedia/commons/thumb/4/47/Konarka_Temple.jpg/150px-Konarka_Temple.jpg",
  "image_link": "https://en.wikipedia.org/wiki/File:Konarka_Temple.jpg",
  "state": "Odisha",
  "year": "1984",
  "unesco_data": "246; i, iii, vi (cultural)",
  "description": "ThisHindutemple was built in the 13th century and is one of the finest examples ofKalinga architecture. It represents the chariot of thesolar deitySurya: on the outer sides, it has 24 wheels carved of stone and richly decorated, being pulled by six horses. Other decorative motifs include lions, musicians, dancers, and erotic scenes.[13]"
},
{
  "title": "Group of Monuments at Mahabalipuram",
  "alt": "A Hindu temple in stone",
  "src": "///upload.wikimedia.org/wikipedia/commons/thumb/7/74/Shore_Temple_-_Mamallapuram_-_Tamil_Nadu_-_N-TN-C55.jpg/150px-Shore_Temple_-_Mamallapuram_-_Tamil_Nadu_-_N-TN-C55.jpg",
  "image_link": "https://en.wikipedia.org/wiki/File:Shore_Temple_-_Mamallapuram_-_Tamil_Nadu_-_N-TN-C55.jpg",
  "state": "Tamil Nadu",
  "year": "1984",
  "unesco_data": "249; i, ii, iii, vi (cultural)",
  "description": "The monuments around the town ofMamallapuramwere built in the 7th and 8th centuries, under thePallava dynasty. There are different types of monuments: therathas, which are chariot-shaped temples (Dharmaraja Ratha); themandapas (rock-cut temples); rock reliefs, including the giantDescent of the Ganges;Shore Temple(pictured) and other temples and archaeological remains. The artistic expression of the monuments was influential in the broader region, including Cambodia, Vietnam, andJava.[14]"
},
{
  "title": "Kaziranga National Park",
  "alt": "A rhino at a water edge",
  "src": "///upload.wikimedia.org/wikipedia/commons/thumb/f/fe/Beauty_of_Kaziranga_National_Park.jpg/150px-Beauty_of_Kaziranga_National_Park.jpg",
  "image_link": "https://en.wikipedia.org/wiki/File:Beauty_of_Kaziranga_National_Park.jpg",
  "state": "Assam",
  "year": "1985",
  "unesco_data": "337; ix, x (natural)",
  "description": "Kaziranga is located in the floodplains of theBrahmaputra River. It is one of the best wildlife sanctuaries in the world, home to the world's largest population of theIndian rhinoceros(pictured), as well astigers,Asian elephants,wild water buffalo, and theGanges river dolphin. The wetlands are important for migratory bird species.[15]"
},
}
```

Flow Chart of the Project

