

Soil mapping

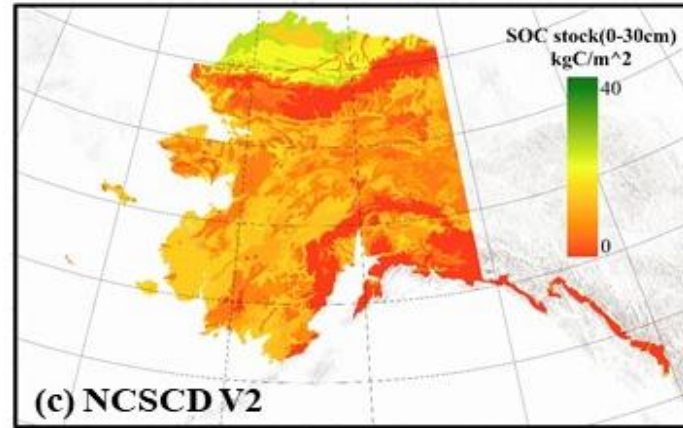
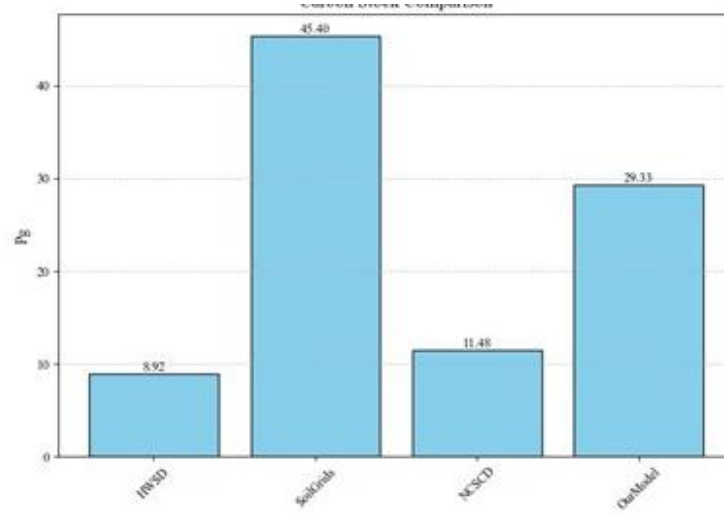
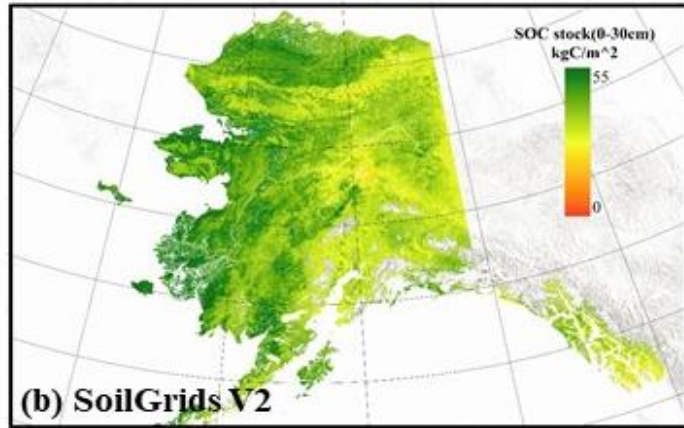
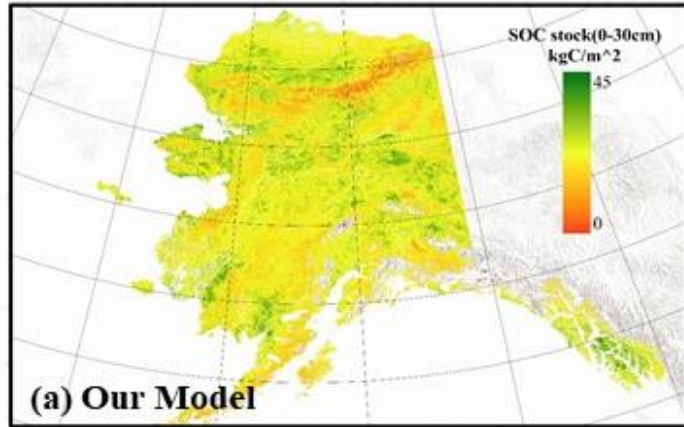


Fig. Comparison of our modelled Alaskan SOC stock for the top 30cm with SoilGrids and NCSCD v2 datasets.

Alaskan SOC stock(0-30cm)