





ANALYSIS FRAMEWORK FOR SURFACE DETECTION IN AUTONOMOUS VEHICLES

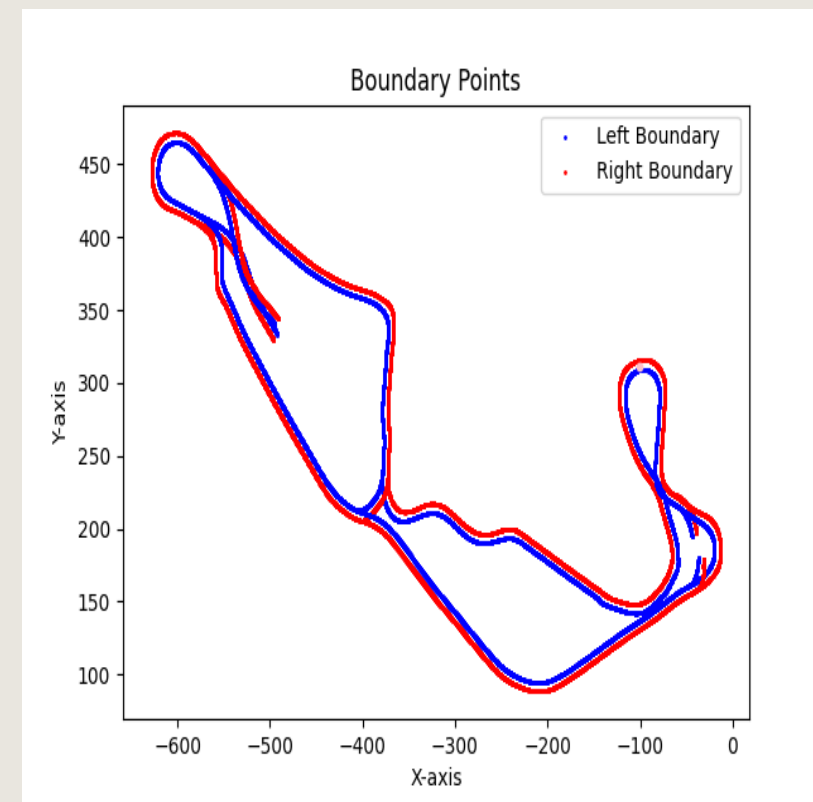
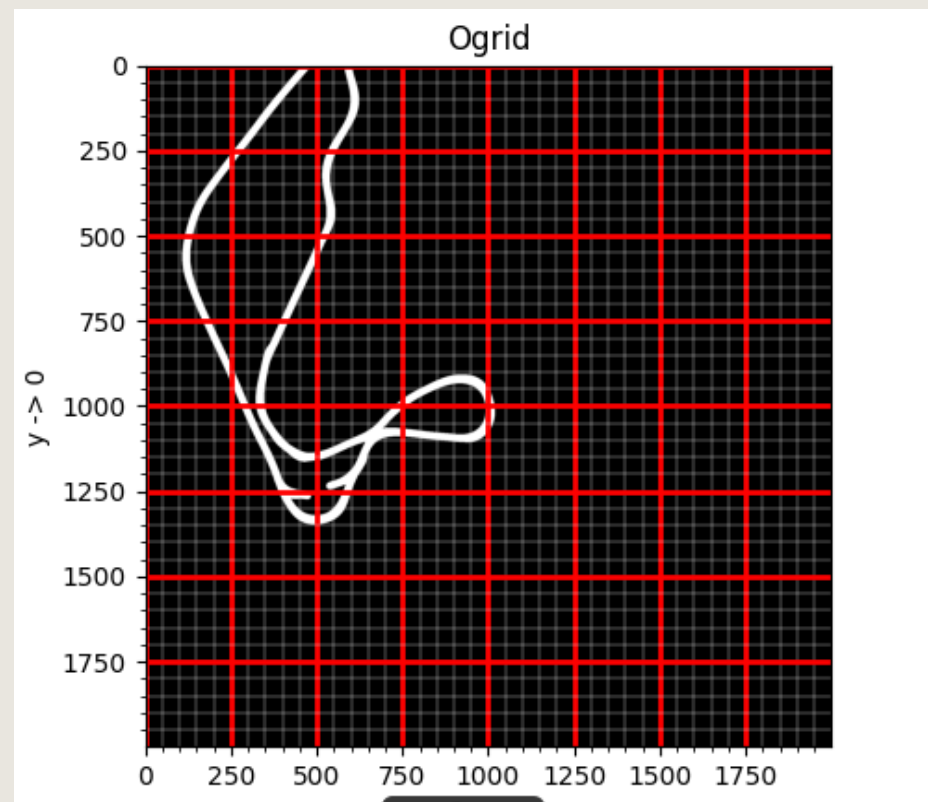
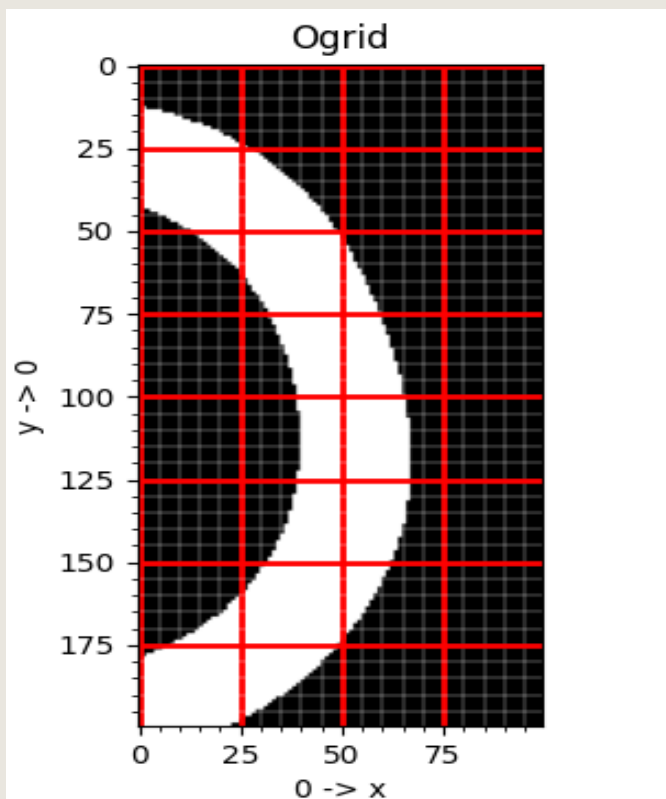
PROJECT OVERVIEW

Develop a system to efficiently store and quickly display accurate information about road surfaces in an occupancy grid.

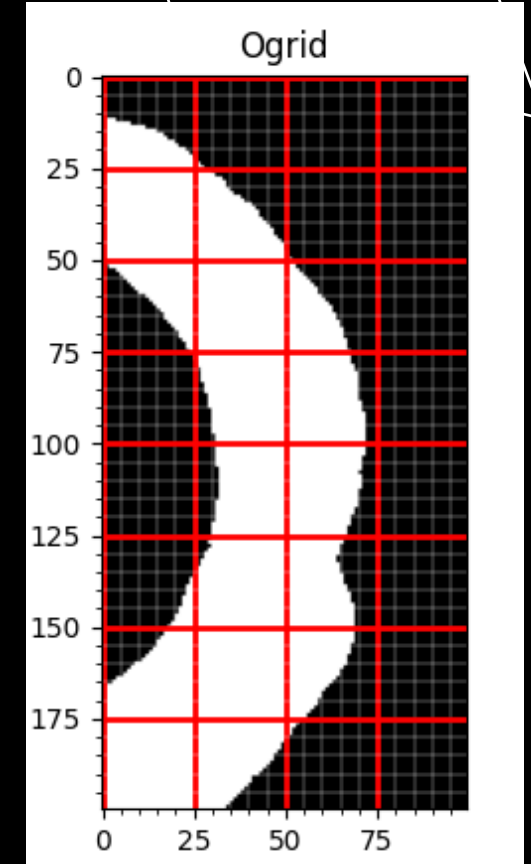
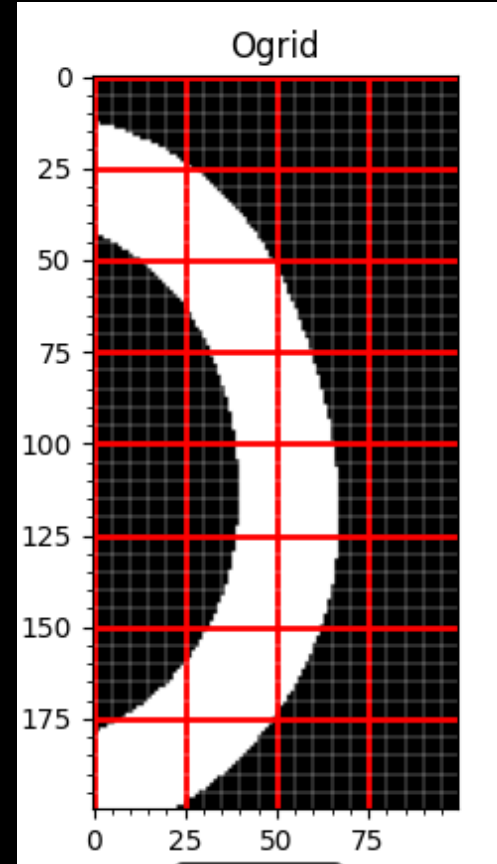
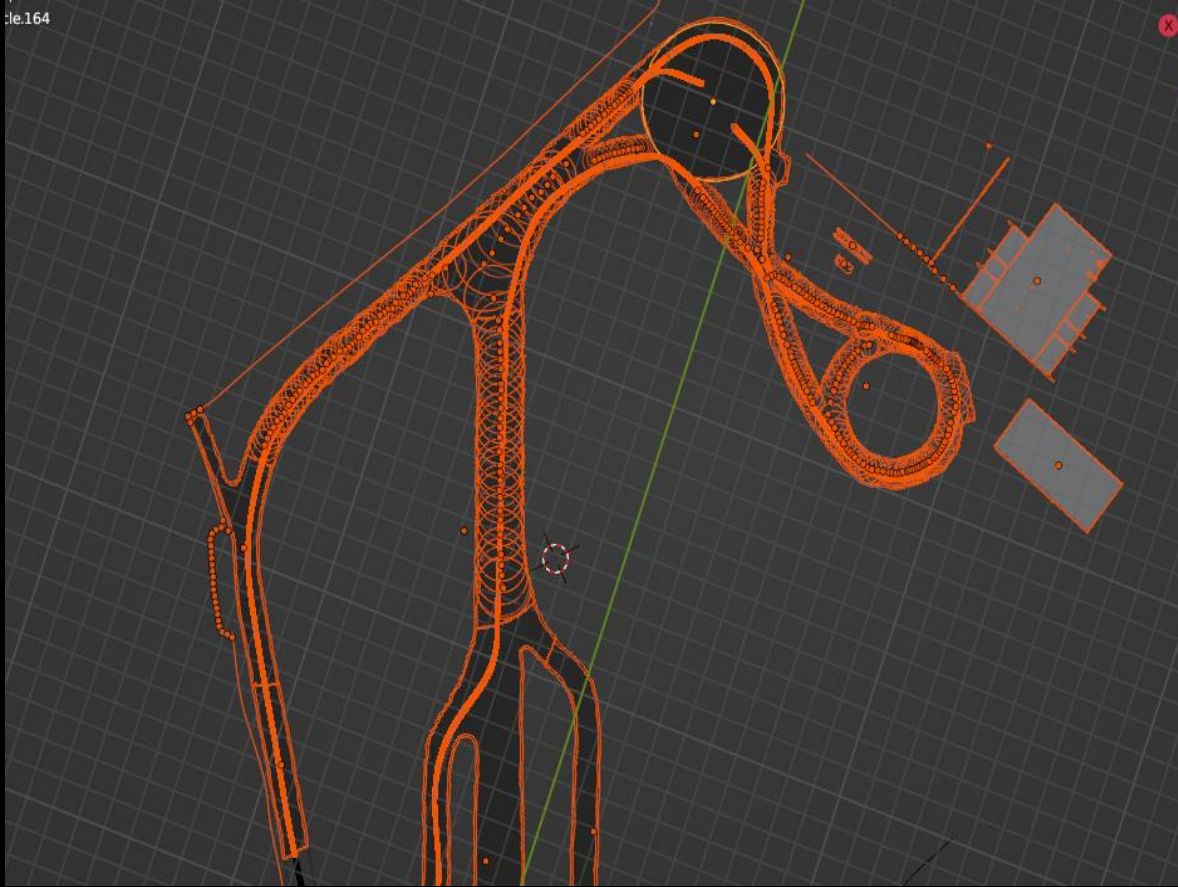


INITIAL DESIGN OF OGRID AND ROAD NETWORK

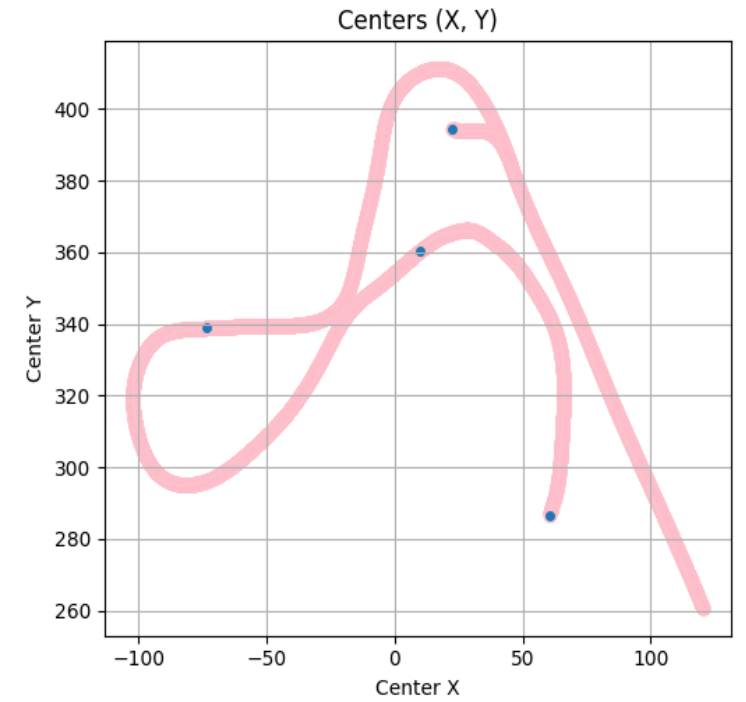
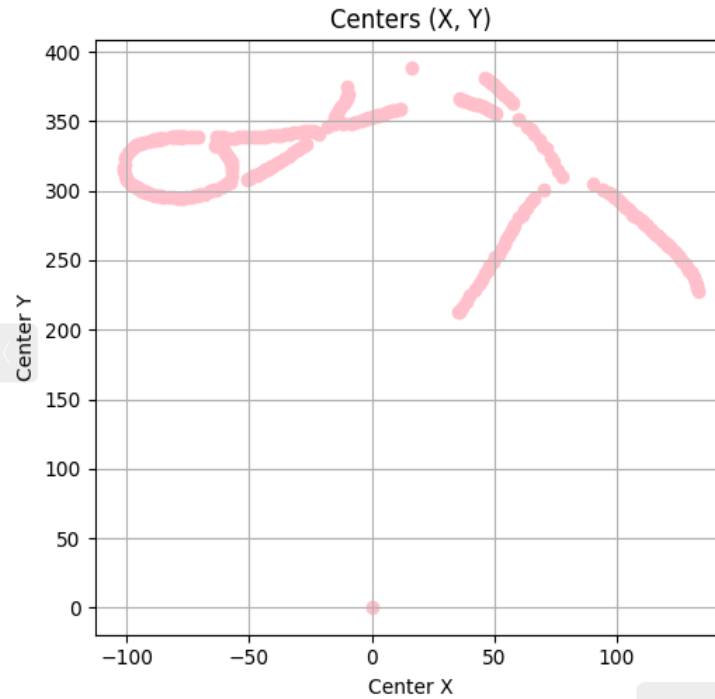






ANALYSIS OF ROAD SEGMENTS VS. DRIVABLE SURFACES



FUTURE WORK





THANK YOU!